

#### 30 REFERENCES

### 30.1 Chapter 17: Standard Responses

- California High-Speed Rail Authority (Authority). 2014. Fresno to Bakersfield Section Final Environmental Impact Report/Environmental Impact Statement. May 2014.

  \_\_\_\_\_\_. 2017a. Compensatory Mitigation Plan (CMP) for the Bakersfield to Palmdale Project Section.

  \_\_\_\_\_\_. 2017b. Fresno to Bakersfield Project Section Draft Supplemental Environmental Impact Report/Environmental Impact Statement.

  \_\_\_\_\_\_. 2018. Fresno to Bakersfield Project Section Final Supplemental Environmental Impact Report.

  \_\_\_\_\_\_. 2019. Private Property and High-Speed Rail: Your Questions Answered.

  \_\_\_\_\_\_. 2020. Bakersfield to Palmdale Project Section Draft Environmental Impact Report/Environmental Impact Statement. February 2020.
- California High-Speed Rail Authority and Federal Railroad Administration (Authority and FRA). 2005. Final Program Environmental Impact Report/Environmental Impact Statement (EIR/EIS) for the Proposed California High-Speed Train System. Vol. 1, Report. Sacramento, CA, and Washington, D.C. August 2005. <a href="https://www.hsr.ca.gov/Programs/Environmental\_Planning/EIR\_EIS/Vol1.html">www.hsr.ca.gov/Programs/Environmental\_Planning/EIR\_EIS/Vol1.html</a>.
- Council on Environmental Quality. 2011. Appropriate Use of Mitigation and Monitoring and Clarifying the Appropriate Use of Mitigated Findings of No Significant Impact. January 14, 2011.
- Federal Railroad Administration (FRA). 1999. *Procedures for Considering Environmental Impacts*. May 26, 1999.

#### 30.2 Chapter 18: Respuestas Estándar

Chapter 18 is a Spanish translation of Chapter 17. As such, references for this chapter are provided under Chapter 17.

### 30.3 Chapter 19: Response to Comments from Federal Agencies

Cesar Chavez Foundation. 2019. "National Chavez Center." https://chavezfoundation.org/national-chavez-center (accessed December 2019).

California High-Speed Rail Authority (Authority). 2017. Bakersfield to Palmdale Project Section Draft Preliminary Engineering for Project Definition Floodplain Impact Report.

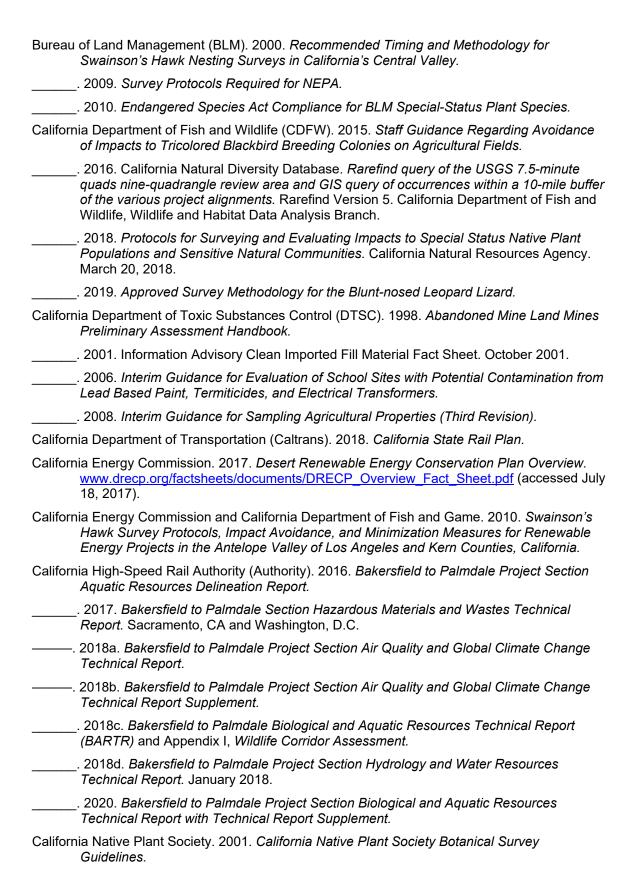
2018. Fresno to Bakersfield Pro	ject Section Fina	al Supplemental .	Environmental :	Impact
Report.				

- \_\_\_\_\_. 2019. Fresno to Bakersfield Project Section Supplemental Record of Decision and Final Supplemental Environmental Impact Statement. October 31, 2019.
- \_\_\_\_\_. 2020. Bakersfield to Palmdale Project Section: Historic Architectural Section 106 Finding of Effect (FOE). April 2020.
- \_\_\_\_\_. 2021. Bakersfield to Palmdale Project Section Archaeological Treatment Plan.

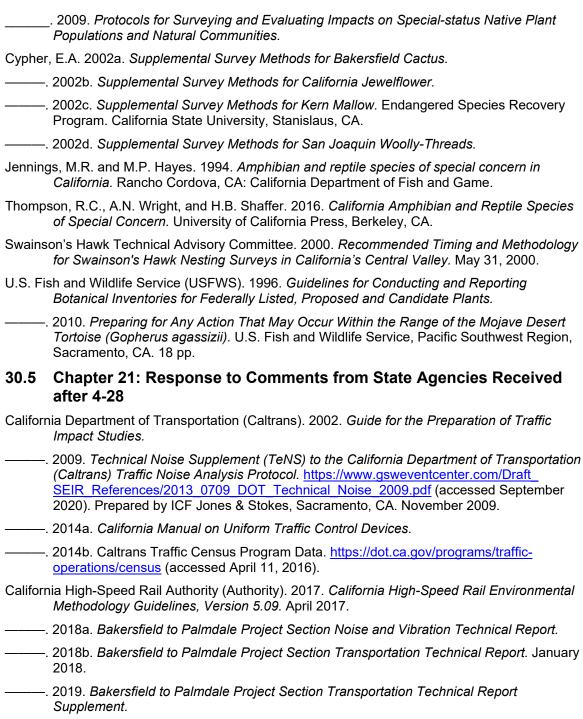
#### 30.4 Chapter 20: Response to Comments from State Agencies

APTA Standard Development Program. 2010. Crime Prevention Through Environmental Design (CPTED) for Transit Facilities. https://www.apta.com/wp-content/uploads/Standards\_Documents/APTA-SS-SIS-RP-007-10.pdf.







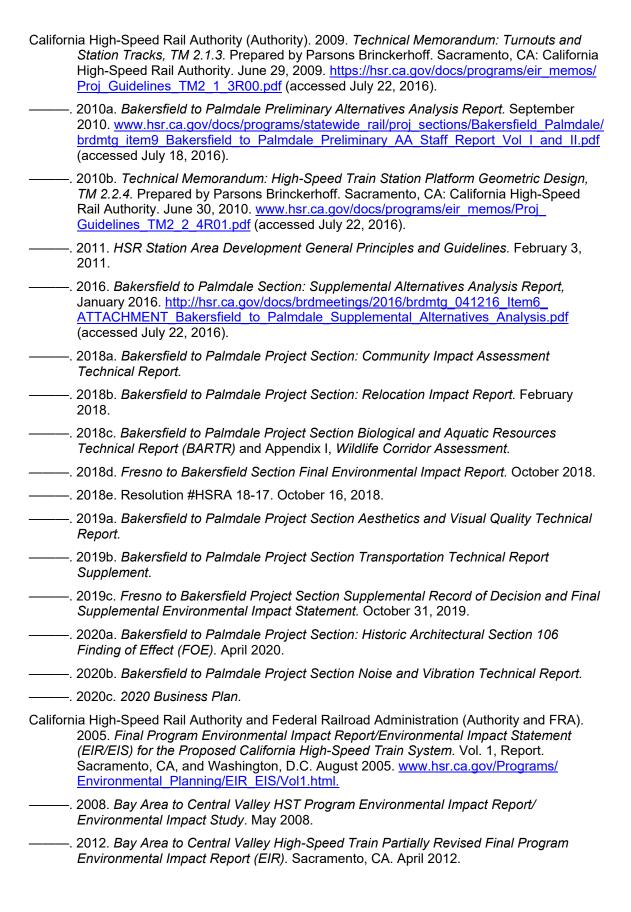


Federal Transit Administration (FTA). 2018. Transit Noise and Vibration Impact Assessment Manual.

#### 30.6 Chapter 22: Response to Comments from Local Agencies

- Arredy, James. 2011. "China Train Crash Spurs Safety Fears." *The Wall Street Journal*. September 28, 2011.
- California Department of Transportation (Caltrans). 2014. High Desert Corridor Draft
  Environmental Impact Report/ Environmental Impact Statement and Section 4(f) (De Minimis Findings).







- 2014. Fresno to Bakersfield Section Final Environmental Impact Report/Environmental Impact Statement.
   2016. UPRR Memorandum of Understanding Requirements.
   2017. Fresno to Bakersfield Section Draft Supplemental Environmental Impact Report/Environmental Impact Statement.
   2018a. Making Downtown Bakersfield Station Area Vision Plan. May 2018. <a href="http://www.bakersfieldcity.us/gov/depts/community\_development/planning\_division/making\_downtown\_bakersfield/plan\_documents.htm">http://www.bakersfieldcity.us/gov/depts/community\_development/planning\_division/making\_downtown\_bakersfield/plan\_documents.htm</a>.
   2018b. Making Downtown Bakersfield Station Area Vision Plan Environmental Impact Report. May 2018.
- City of Palmdale. 2020. Palmdale Transit Station Area Plan Initial Study.
- Clevenger, Tony and Marcel P. Huijser. 2009. *Handbook for design and evaluation of wildlife crossing structures in North America*. Western Transportation Institute, Montana State University. <a href="https://roadecology.ucdavis.edu/files/content/projects/DOT-FHWA Wildlife-Crossing Structures Handbook.pdf">https://roadecology.ucdavis.edu/files/content/projects/DOT-FHWA Wildlife-Crossing Structures Handbook.pdf</a>.
- Derkowski, P., et al. 2014. Aerodynamic Effects of High Speed Trains on Passengers, Track Workers, and Other People.
- Duann. S.W., et al. 2006. Tunnel Design in Hilly Area of Taiwan High Speed Rail Project.
- Federal Highway Administration (FHWA). 2011. Wildlife Crossing Structure Handbook Design and Evaluation in North America.
- ——. 2015. Guidelines for the Visual Impact Assessment of Highway Projects. (FHWA-HEP-15-029). Washington, D.C. 2015.
- Federal Railroad Administration (FRA). 1999. *Procedures for Considering Environmental Impacts*. May 26, 1999.
- ———. 2005. High-Speed Ground Transportation Noise and Vibration Impact Assessment Manual.
- ——. 2012. High-Speed Ground Transportation Noise and Vibration Impact Assessment. September 2012. Washington, D.C.: U.S. Department of Transportation. <a href="https://www.fra.dot.gov/eLib/Details/L04090">https://www.fra.dot.gov/eLib/Details/L04090</a> (accessed July 14, 2016).
- Ishikawa, S. et al. 2010. Development of New Tunnel Entrance Hoods.
- Los Angeles County Airport Land Use Commission. 2004. Los Angeles County Airport Land Use Plan, pg. 26 of PDF. Adopted December 19, 1991; revised December 1, 2004.
- Meese, R.J., F.M. Shilling, and J.F. Quinn. 2009. *Wildlife Crossings Guidance Manual*. California Department of Transportation, Sacramento, CA. <a href="https://roadecology.ucdavis.edu/files/content/projects/CA">https://roadecology.ucdavis.edu/files/content/projects/CA</a> Wildlife%20Crossings%20Guidance Manual.pdf.
- Neppert and Sanderson. 1977. Comparison of Modeled and Measured Results and Theory of High-Speed Train Aerodynamics. Berlin, Germany. April 1977.
- Sterling, Mark, and Chris Baker. 2010. School of Engineering, University of Birmingham, United Kingdom. Telephone communication with Mark Bennett, CH2M HILL, regarding slipstreams of high-speed trains. August 23, 2010.

### 30.7 Chapter 23: Response to Comments from Local Agencies Received after 4-28

California High-Speed Rail Authority (Authority). 2018. Bakersfield to Palmdale Project Section Air Quality and Global Climate Change Technical Report.

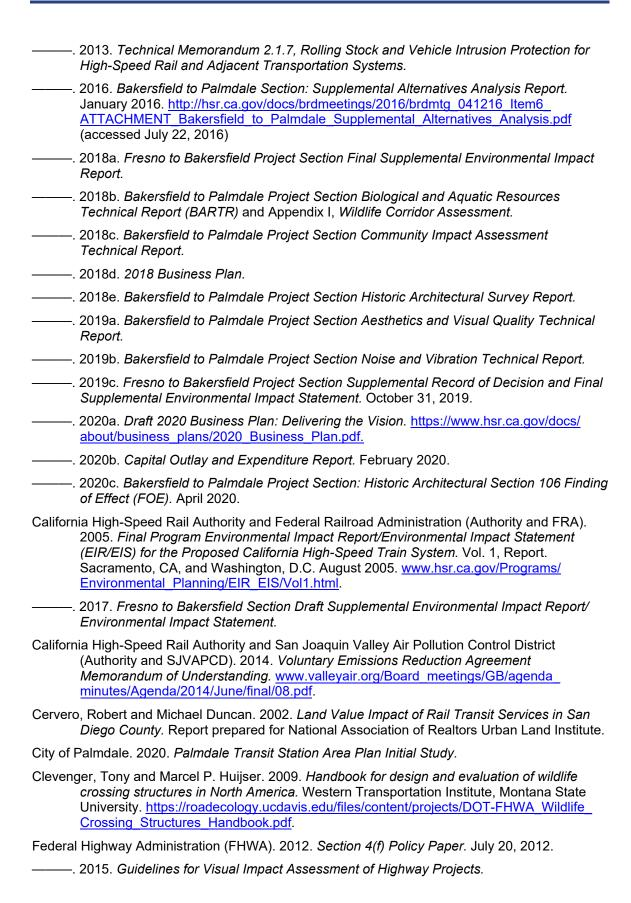


Kern Council of Governments. 2011. Grade Separation Prioritization Report. March 2011. http://www.kerncog.org/wp-content/uploads/2017/11/Grade Sep Priority Report.pdf (accessed September 2020). 2014. Kern Council of Governments Regional Transportation Plan. 2018. Kern Regional Active Transportation Plan. **Chapter 24: Response to Comments from Tribes** 30.8 California High-Speed Rail Authority (Authority). 2018. Fresno to Bakersfield Section Final Environmental Impact Report. October 2018. 2019. Fresno to Bakersfield Section Supplemental Record of Decision and Final Supplemental Environmental Impact Statement. October 31, 2019. -. 2021. Bakersfield to Palmdale Project Section Archaeological Treatment Plan. Chapter 25: Response to Comments from Businesses and/or 30.9 **Organizations** Avian Power Line Interaction Committee (APLIC). 2006. Suggested Practices for Raptor Protection on Power Lines: The State of the Art in 2006. 2012. Reducing Avian Collisions with Power Lines: State of the Art. Bay Area Air Quality Management District (BAAQMD). 2017. California Environmental Quality Act Air Quality Guidelines. May 2017. Bureau of Land Management (BLM). 2016. Record of Decision on the Desert Renewable Energy Conservation Plan. September 14, 2016. Buck-Diaz et al. 2012. Vegetation Alliances and Associations of the Great Valley Ecoregion. California. California Air Pollution Control Officers Association. 2017. California Emissions Estimator Model (CalEEMod) Users Guide. November 2017. http://www.aqmd.gov/docs/default-source/ caleemod/01 user-39-s-guide2016-3-2 15november2017.pdf?sfvrsn=4. California Air Resources Board (CARB). 2014. Annex 1D. Transport (IPCC 1A3) to the Technical Support Document for the 2000-2012 California's Greenhouse Gas Emissions Inventory. www.arb.ca.gov/cc/inventory/doc/methods 00-12/annex 1d transport.pdf (accessed November 11, 2016). California Department of Fish and Game. 1988. A Guide to Wildlife Habitats of California. California Energy Commission and California Department of Fish and Game. 2010. Swainson's Hawk Survey Protocols, Impact Avoidance, and Minimization Measures for Renewable Energy Projects in the Antelope Valley of Los Angeles and Kern Counties, California. California High-Speed Rail Authority (Authority). 2010. Bakersfield to Palmdale Preliminary Alternatives Analysis Report. September 2010. www.hsr.ca.gov/docs/programs/ statewide rail/proj sections/Bakersfield Palmdale/brdmtg item9 Bakersfield to Palmdale Preliminary AA Staff Report Vol I and II.pdf (accessed July 18, 2016). 2011. Programmatic Agreement among the Federal Railroad Administration, the Advisory Council on Historical Preservation, the California State Historic Preservation Officer, and the California High-Speed Rail Authority Regarding Compliance with Section 106 of the National Historic Preservation Act. Sacramento, CA. 2012. Bakersfield to Palmdale Section Supplemental Alternatives Analysis Report, Volume 1. February 2012. www.hsr.ca.gov/docs/programs/statewide\_rail/proj\_sections/

Bakersfield Palmdale/Agenda Item 5 Attachment AA Report Volume 1.pdf

(accessed July 18, 2016).







- Garrett, Thomas A. Light Rail Transit in America: Policy Issues and Prospects for Economic Development. Federal Reserve Bank of St. Louis. August 2004.
- Meese, R.J., F.M. Shilling, and J.F. Quinn. 2009. *Wildlife Crossings Guidance Manual*. California Department of Transportation, Sacramento, CA. <a href="https://roadecology.ucdavis.edu/files/content/projects/CA\_Wildlife%20Crossings%20Guidance\_Manual.pdf">https://roadecology.ucdavis.edu/files/content/projects/CA\_Wildlife%20Crossings%20Guidance\_Manual.pdf</a>.
- National Park Service. 2014. Cultural Landscapes Inventory, Nuestra Señora Reina De La Paz César E. Chávez National Monument.
- Penrod, K., C. Cabañero, P. Beier, C. Luke, W. Spencer, and E. Rubin. 2003. *A Linkage Design for the Tehachapi Connection*. www.scwildlands.org.
- Penrod, K., P. Beier, E. Garding, and C. Cabañero. 2012. *A Linkage Design for the California Desert.* www.scwildlands.org/reports/ALinkageNetworkForTheCaliforniaDeserts.pdf.
- Sawyer, J., T. Keeler-Wolf, and J. Evans. 2009. *A Manual of California Vegetation. Second Edition. California Native Plant Society.* Sacramento, CA: California Native Plant Society. 1,300 pp.
- Swainson's Hawk Technical Advisory Committee. 2000. Recommended Timing and Methodology for Swainson's Hawk Nesting Surveys in California's Central Valley.

### 30.10 Chapter 26: Response to Comments from Individuals

- California High-Speed Rail Authority (Authority). 2018a. Bakersfield to Palmdale Project Section Community Impact Assessment.
- ——. 2018b. Bakersfield to Palmdale Project Section Relocation Impact Report. February 2018.
- ——. 2019a. Private Property and High-Speed Rail: Your Questions Answered.
- ——. 2019b. Project Update Report to the California State Legislature.
- ———. 2020a. *Draft 2020 Business Plan: Delivering the Vision*. <a href="https://www.hsr.ca.gov/docs/">https://www.hsr.ca.gov/docs/</a> about/business plans/2020 Business Plan.pdf.

# 30.11 Chapter 27: Response to Comments from Individuals Received after 4-28

This chapter contained no references.

#### 30.12 Chapter 28: Response to Comments from Public Hearing 4-23-20

- California High-Speed Rail Authority (Authority). 2010. Bakersfield to Palmdale Preliminary Alternatives Analysis Report. September 2010. <a href="www.hsr.ca.gov/docs/programs/statewide-rail/proj-sections/Bakersfield-Palmdale/brdmtg-item9-Bakersfield-to-Palmdale-Preliminary-AA-Staff Report-Vol Land-II.pdf">www.hsr.ca.gov/docs/programs/statewide-rail/proj-sections/Bakersfield-Palmdale/brdmtg-item9-Bakersfield-to-Palmdale-Preliminary-AA-Staff Report-Vol Land-II.pdf</a> (accessed July 18, 2016).
- . 2012a. Bakersfield to Palmdale Section Supplemental Alternatives Analysis Report Volume 1. February 2012. www.hsr.ca.gov/docs/programs/statewide\_rail/proj\_sections/ Bakersfield\_Palmdale/Agenda\_Item\_5\_Attachment\_AA\_Report\_Volume\_1.pdf (accessed July 18, 2016).
- 2012b. Bakersfield to Palmdale Section Supplemental Alternatives Analysis Report Volume 2. February 2012. <a href="www.hsr.ca.gov/docs/programs/statewide\_rail/proj\_sections/Bakersfield\_Palmdale/Agenda\_Item\_5\_Attachment\_AA\_Report\_Volume\_2.pdf">Attachment\_AA\_Report\_Volume\_2.pdf</a> (accessed July 18, 2016).
- California High-Speed Rail Authority and Federal Railroad Administration (Authority and FRA). 2005. Final Program Environmental Impact Report/Environmental Impact Statement (EIR/EIS) for the Proposed California High-Speed Train System. Vol. 1, Report.



- Sacramento, CA, and Washington, D.C. August 2005. <a href="www.hsr.ca.gov/Programs/">www.hsr.ca.gov/Programs/</a> Environmental Planning/EIR EIS/Vol1.html.
- ——. 2008. Bay Area to Central Valley HST Program Environmental Impact Report/ Environmental Impact Study. May 2008.
- Federal Railroad Administration (FRA). 1999. *Procedures for Considering Environmental Impacts*. May 26, 1999.
- 30.13 Chapter 29: Response to Comments from Public Meeting 3-04-20

This chapter contained no references.

### 30.14 Chapter 31: Response to Comments from Federal Agencies on the RDEIS/SDEIS

This chapter contained no references.

# 30.15 Chapter 32: Response to Comments from State Agencies on the RDEIR/SDEIS

- California Department of Transportation (Caltrans). 2014–2015. Roadkill Data.
- California High-Speed Rail Authority (Authority). 2018b. Bakersfield to Palmdale Biological and Aquatic Resources Technical Report (BARTR) and Appendix I, Wildlife Corridor Assessment.
- California High-Speed Rail Authority (Authority). 2019. Design Criteria Manual PD-ROD-DCM Revision 4.4.2 for ADA Accessibility Compliance. September 2019.
- Federal Highway Administration (FHWA). 2011. Wildlife Crossing Structure Handbook Design and Evaluation in North America. See also Clevenger and Huijser (2009) and Meese et al. (2009).
- Penrod, K., Cabañero, C., Beier, P., Luke, C., Spencer, W., Rubin, E. 2003. *A Linkage Design for the Tehachapi Connection.* www.scwildlands.org.

# 30.16 Chapter 33: Response to Comments from Local Agencies on the RDEIR/SDEIS

- California High-Speed Rail Authority (Authority). 2018b. Bakersfield to Palmdale Biological and Aquatic Resources Technical Report (BARTR) and Appendix I, Wildlife Corridor Assessment.
- Penrod, K., Cabañero, C., Beier, P., Luke, C., Spencer, W., Rubin, E. 2003. *A Linkage Design for the Tehachapi Connection.* www.scwildlands.org.

# 30.17 Chapter 34: Response to Comments from Businesses/Orgs on the RDEIR/SDEIS

- Beier, P. 1993. Determining minimum habitat areas for cougars. Conservation Biology 6:94-108.
- California High-Speed Rail Authority (Authority). 2018b. Bakersfield to Palmdale Biological and Aquatic Resources Technical Report (BARTR) and Appendix I, Wildlife Corridor Assessment.
- Cramer. Patricia. 2013. Design Recommendations from Five Years of Wildlife Crossing Research Across Utah.
- Penrod, K., Cabañero, C., Beier, P., Luke, C., Spencer, W., Rubin, E. 2003. *A Linkage Design for the Tehachapi Connection*. www.scwildlands.org.
- The Nature Conservancy. 2019. An Inventory of Wildlife-Vehicle Collisions Along State Route 58 in the Tehachapi Mountains, California. January 2018 June 2019. July 10, 2019.



Zeller, K.A. 2017. Road-crossing and connectivity assessment for black bears in the Tehachapi region of California.

# 30.18 Chapter 35: Response to Comments from Individuals on the RDEIR/SDEIS

