

APPENDIX 3.8-A: WATERBODIES CROSSED BY THE PROJECT ALTERNATIVES



Table 1 Waterbodies Crossed by the Project Alternatives

Name	Within Alternative 1?	Within Alternative 2?	Within Alternative 3?	Within Alternative 4?
San Jose Diridon Station Approach		·		·
Los Gatos Creek	✓	✓	✓	✓
Guadalupe River	✓	✓	✓	✓
Palustrine Forested Wetland 6	✓	✓	✓	✓
Monterey Corridor	·	•	•	•
Constructed Basin 1	✓	✓	✓	
Constructed Watercourse 1	✓	✓	✓	✓
Constructed Basin 10	✓	✓	✓	✓
Morgan Hill and Gilroy				
Coyote Alamitos Canal		✓		
Coyote Creek	✓	✓	✓	✓
Coyote Creek Reservoir	✓	✓	✓	
Coyote Creek Palustrine Forested Wetlands	✓	✓	✓	√
Marsh 8		✓		✓
Constructed Watercourse 124	✓	✓	✓	
Seasonal Wetland 14	✓	✓	✓	
Fisher Creek	✓	✓	✓	✓
Coyote Canal Extension	✓	✓	✓	✓
Constructed Watercourse 125				✓
Constructed Watercourse 126				✓
Seasonal Wetland 15	✓	✓	✓	✓



Name	Within Alternative 1?	Within Alternative 2?	Within Alternative 3?	Within Alternative 4?
Coyote Canal	✓	✓	✓	✓
Coyote Creek Tributary 1	✓	✓	✓	✓
Coyote Creek Tributary 2	✓	✓	✓	✓
Coyote Creek Tributary 3	✓	✓	✓	✓
Coyote Creek Tributary 4	✓	✓	✓	✓
Coyote Creek Tributary 5	✓	✓	✓	✓
Coyote Creek Tributary 6	✓	✓	✓	✓
Coyote Creek Tributary 7	✓	✓	✓	✓
Coyote Creek Tributary 8	✓	✓	✓	✓
Seasonal Wetland 16	✓	✓	✓	✓
Constructed Watercourse 127	✓	✓	✓	✓
Constructed Watercourse 129	✓	✓	✓	✓
Constructed Watercourse 161		✓		
Coyote Canal Tributary 1	✓	✓	✓	✓
Coyote Canal Tributary 2	✓	✓	✓	✓
Constructed Watercourse 130		✓		
Cochran Channel	✓		✓	
Constructed Basin 2		✓		
Seasonal Wetland 18		✓		
Constructed Basin 3		✓		
Seasonal Wetland 17		✓		
Seasonal Wetland 1		✓		✓
Fisher Creek Tributary 1		✓		✓



Name	Within Alternative 1?	Within Alternative 2?	Within Alternative 3?	Within Alternative 4?
Seasonal Wetland 2	✓	✓	✓	✓
West Little Llagas Creek Tributary 1	✓	✓	✓	✓
West Little Llagas Creek Tributary 2	✓	✓	✓	✓
Constructed Basin 11		✓		✓
Constructed Basin 4		✓		
Madrone Channel	✓		✓	
Butterfield Channel	✓	✓	✓	✓
West Little Llagas Creek	✓	✓	✓	✓
Seasonal Wetland 19		✓		
Constructed Basin 5		✓		
Constructed Basin 6		✓		
Little Llagas Creek	✓	✓	✓	✓
Llagas Creek	✓	✓	✓	✓
Constructed Basin 7	✓	✓	✓	
West Branch Llagas Creek	✓	✓	✓	✓
West Branch Llagas Creek Tributary 1	✓	✓	✓	✓
Constructed Watercourse 3		✓		
Constructed Watercourse 131	✓	✓		✓
Constructed Watercourse 132		✓		
Upper Miller Slough	✓	✓	✓	✓
Lower Miller Slough	✓		✓	
Palustrine Forested Wetland 7			✓	
Palustrine Forested Wetland 9			✓	



Name	Within Alternative 1?	Within Alternative 2?	Within Alternative 3?	Within Alternative 4?
Princevalle Channel	✓	✓		✓
Dexter Creek			✓	
Marsh 1			✓	
Jones Creek			✓	
San Ysidro Creek			✓	
Constructed Watercourse 4			✓	
Constructed Watercourse 5			✓	
Constructed Watercourse 6			✓	
Constructed Basin 12				✓
Constructed Basin 13				✓
Constructed Watercourse 7	✓	✓		
Gilroy Wastewater Treatment Ponds	✓	✓		
Constructed Watercourse 156	✓	✓		
Constructed Watercourse 8	✓	✓	✓	✓
Constructed Watercourse 9			✓	
Constructed Watercourse 10			✓	
Constructed Watercourse 11			✓	
Constructed Watercourse 12			✓	
Pajaro River	✓	✓	✓	✓
Constructed Watercourse 133	✓	✓	✓	✓
Constructed Watercourse 13	✓	✓	✓	✓
Seasonal Wetland 4	✓	✓		
Uvas Creek ¹	✓	✓		



Name	Within Alternative 1?	Within Alternative 2?	Within Alternative 3?	Within Alternative 4?
Carnadero Creek ¹	✓	✓		
Uvas-Carnadero Creek Palustrine Forested Wetlands	✓	✓		
Constructed Watercourse 14	✓	✓		
Palustrine Forested Wetland 8	✓	✓		
Constructed Watercourse 135	✓	✓		✓
Constructed Watercourse 15	✓	✓	✓	✓
Seasonal Wetland 5				✓
Constructed Watercourse 16	✓	✓		✓
Pajaro River Palustrine Forested Wetlands	✓	✓		✓
Constructed Watercourse 157	✓	✓	✓	✓
Constructed Watercourse 158	✓	✓	✓	✓
Constructed Watercourse 159	✓	✓	✓	✓
Constructed Watercourse 17	✓	✓		✓
Constructed Watercourse 18	✓	✓		✓
Constructed Watercourse 19	✓	✓		✓
Millers Canal	✓	✓	✓	✓
Constructed Watercourse 134			✓	
Constructed Watercourse 136			✓	
Constructed Watercourse 137	✓	✓	✓	✓
Constructed Watercourse 20	✓	✓		✓
Constructed Watercourse 21	✓	✓		✓
Constructed Watercourse 22	✓	✓		✓



Name	Within Alternative 1?	Within Alternative 2?	Within Alternative 3?	Within Alternative 4?
Constructed Watercourse 23	✓	✓	✓	✓
Marsh 2			✓	
Constructed Watercourse 25			✓	
Constructed Watercourse 138			✓	
Constructed Watercourse 26	✓	✓	✓	✓
Tequisquita Slough			✓	
Tequisquita Slough Pond 1	✓	✓		✓
Tequisquita Slough Pond 2			✓	
Tequisquita Slough Marsh	✓	✓	✓	✓
Tequisquita Slough Seasonal Wetland 1				
Tequisquita Slough Seasonal Wetland 2	✓		✓	✓
Constructed Watercourse 27			✓	
Pacheco Creek ³	✓	✓	✓	✓
Pacheco Creek Tributary 1	✓	✓		✓
Seasonal Wetland 7	✓	✓		✓
Marsh 4	✓	✓	✓	✓
Seasonal Wetland 8	✓	✓	✓	✓
Constructed Watercourse 28	✓	✓	✓	✓
Palustrine Forested Wetland 10	✓	✓		✓
Palustrine Forested Wetland 2	✓		✓	
Marsh 5	✓	✓	✓	✓
Constructed Watercourse 29	✓	✓		✓
Constructed Watercourse 30	✓	✓	✓	✓



Name	Within Alternative 1?	Within Alternative 2?	Within Alternative 3?	Within Alternative 4?
Seasonal Wetland 9	✓	✓	✓	✓
Ortega Creek	✓	✓	✓	✓
Seasonal Wetland 10	✓	✓	✓	✓
Ortega Creek Tributary 1	✓	✓	✓	✓
Ortega Creek Tributary 2	✓	✓	✓	✓
Ortega Creek Tributary 3	✓	✓	✓	✓
Ortega Creek Tributary 4	✓	✓	✓	✓
Ortega Creek Tributary 5	✓	✓	✓	✓
Ortega Creek Tributary 6	✓	✓	✓	✓
Ortega Creek Tributary 7	✓	✓	✓	✓
Ortega Creek Tributary 8	✓	✓	✓	✓
Ortega Creek Tributary 9	✓	✓	✓	✓
Ortega Creek Tributary 10	✓	✓	✓	✓
Ortega Creek Tributary 11	✓	✓	✓	✓
Ortega Creek Tributary 13	✓	✓	✓	✓
Ortega Creek Tributary 14	✓	✓	✓	✓
Ortega Creek Tributary 15	✓	✓	✓	✓
Pond 2	✓	✓	✓	✓
Pond 3	✓	✓	✓	✓
Pacheco Creek Tributary 2			✓	
Pacheco Creek Tributary 3	✓	✓	✓	✓
Pacheco Creek Tributary 4	✓	✓	✓	✓
Pond 13	✓	✓	✓	✓



Name	Within Alternative 1?	Within Alternative 2?	Within Alternative 3?	Within Alternative 4?
Pond 4	✓	✓	✓	✓
Pond 5	✓	✓	✓	✓
Pacheco Creek Tributary 56	✓	✓	✓	✓
Pacheco Creek Tributary 5	✓	✓	✓	✓
Pacheco Creek Tributary 6	✓	✓	✓	✓
Pacheco Creek Tributary 31	✓	✓	✓	✓
Pacheco Creek Tributary 32	✓	✓	✓	✓
Pacheco Creek Palustrine Forested Wetlands 2	✓	✓	√	√
Constructed Watercourse 31	✓	✓	✓	✓
Pacheco Creek Tributary 7	✓	✓	✓	✓
Pacheco Creek Tributary 8	✓	✓	✓	✓
Pacheco Pass		<u> </u>	<u>'</u>	,
Pacheco Creek ²	✓	✓	✓	✓
Pond 6	✓	✓	✓	✓
Pacheco Creek Tributary 9	✓	✓	✓	✓
Pacheco Creek Tributary 10	✓	✓	✓	✓
Carmen Creek	✓	✓	✓	✓
Carmen Creek Tributary 1	✓	✓	✓	✓
Pacheco Creek Tributary 33	✓	✓	✓	✓
Pacheco Creek Tributary 34	✓	✓	✓	✓
Pacheco Creek Tributary 35	✓	✓	✓	✓
Pacheco Creek Tributary 36	✓	✓	✓	✓



Name	Within Alternative 1?	Within Alternative 2?	Within Alternative 3?	Within Alternative 4?
Pacheco Creek Tributary 37	✓	✓	✓	✓
Pacheco Creek Tributary 38	✓	✓	✓	✓
Pacheco Creek Tributary 39	✓	✓	✓	✓
Pacheco Creek Tributary 40	✓	✓	✓	✓
Pacheco Creek Tributary 41	✓	✓	✓	✓
Pond 7	✓	✓	✓	✓
Pond 8	✓	✓	✓	✓
Pacheco Creek Tributary 42	✓	✓	✓	✓
Pond 9	✓	✓	✓	✓
Pacheco Creek Tributary 11	✓	✓	✓	✓
Pacheco Creek Tributary 12	✓	✓	✓	✓
Pacheco Creek Tributary 13	✓	✓	✓	✓
Pacheco Creek Tributary 14	✓	✓	✓	✓
Pacheco Creek Tributary 15				
Pacheco Creek Tributary 16	✓	✓	✓	✓
Constructed Watercourse 139	✓	✓	✓	✓
Elephant Head Creek	✓	✓	✓	✓
Elephant Head Creek Tributary 1	✓	✓	✓	✓
Constructed Watercourse 140	✓	✓	✓	✓
Constructed Watercourse 141	✓	✓	✓	✓
Constructed Watercourse 142	✓	✓	✓	✓
Constructed Watercourse 143	✓	✓	✓	✓
Pacheco Creek Tributary 17	✓	✓	✓	✓



Name	Within Alternative 1?	Within Alternative 2?	Within Alternative 3?	Within Alternative 4?
Marsh 7	✓	✓	✓	✓
Pacheco Creek Tributary 43	✓	✓	✓	✓
Pacheco Creek Tributary 44	✓	✓	✓	✓
Harper Canyon Creek	✓	✓	✓	✓
Harper Canyon Creek Tributary 1	✓	✓	✓	✓
Harper Canyon Creek Tributary 2	✓	✓	✓	✓
Harper Canyon Creek Tributary 3	✓	✓	✓	✓
Harper Canyon Creek Tributary 4				
Pacheco Creek Tributary 19	✓	✓	✓	✓
Pond 10	✓	✓	✓	✓
Pond 11	✓	✓	✓	✓
Pacheco Creek Tributary 20	✓	✓	✓	✓
Pacheco Creek Tributary 21	✓	✓	✓	✓
Pacheco Creek Tributary 22	✓	✓	✓	✓
Pacheco Creek Tributary 45	✓	✓	✓	✓
Pacheco Creek Tributary 46	✓	✓	✓	✓
Pacheco Creek Tributary 47	✓	✓	✓	✓
Pacheco Creek Tributary 48	✓	✓	✓	✓
Pacheco Creek Tributary 49	✓	✓	✓	✓
Pacheco Creek Tributary 50	✓	✓	✓	✓
Pacheco Creek Tributary 51	✓	✓	✓	✓
Pacheco Creek Tributary 52	✓	✓	✓	✓
Pacheco Creek Tributary 53	✓	✓	✓	✓



Name	Within Alternative 1?	Within Alternative 2?	Within Alternative 3?	Within Alternative 4?
Pacheco Creek Tributary 57	✓	✓	✓	✓
Pacheco Creek Tributary 23	✓	✓	✓	✓
Pacheco Creek Tributary 24	✓	✓	✓	✓
South Fork Pacheco Creek	✓	✓	✓	✓
Pacheco Creek Tributary 25	✓	✓	✓	✓
Pacheco Creek Tributary 54	✓	✓	✓	✓
Pacheco Creek Tributary 26	✓	✓	✓	✓
Pacheco Creek Tributary 27	✓	✓	✓	✓
Pacheco Creek Tributary 28	✓	✓	✓	✓
Pacheco Creek Tributary 55	✓	✓	✓	✓
Pacheco Creek Tributary 29	✓	✓	✓	✓
Pacheco Creek Tributary 30	✓	✓	✓	✓
San Luis Reservoir Tributary 1	✓	✓	✓	✓
San Luis Reservoir Tributary 2	✓	✓	✓	✓
San Luis Reservoir Tributary 3	✓	✓	✓	✓
San Luis Reservoir Tributary 4	✓	✓	✓	✓
San Luis Reservoir Tributary 5	✓	✓	✓	✓
San Luis Reservoir Tributary 6	✓	✓	✓	✓
San Luis Reservoir Tributary 7	✓	✓	✓	✓
San Luis Reservoir Tributary 8	✓	✓	✓	✓
San Luis Reservoir Tributary 9	✓	✓	✓	✓
Cottonwood Creek Tributary 1	✓	✓	✓	✓
Cottonwood Creek Tributary 2	✓	✓	✓	✓



Name	Within Alternative 1?	Within Alternative 2?	Within Alternative 3?	Within Alternative 4?
Cottonwood Creek Tributary 3	✓	✓	✓	✓
Cottonwood Creek Tributary 4	✓	✓	✓	✓
Cottonwood Creek	✓	✓	✓	✓
Cottonwood Creek Tributary 5	✓	✓	✓	✓
Cottonwood Creek Tributary 6	✓	✓	✓	✓
Cottonwood Creek Tributary 7	✓	✓	✓	✓
Cottonwood Creek Tributary 8	✓	✓	✓	✓
Cottonwood Creek Tributary 9	✓	✓	✓	✓
Cottonwood Creek Tributary 10	✓	✓	✓	✓
Cottonwood Creek Tributary 11	✓	✓	✓	✓
Cottonwood Creek Tributary 12	✓	✓	✓	✓
Cottonwood Creek Tributary 13	✓	✓	✓	✓
Cottonwood Creek Tributary 14	✓	✓	✓	✓
Cottonwood Creek Tributary 15	✓	✓	✓	✓
Cottonwood Creek Tributary 16	✓	✓	✓	✓
Romero Creek Tributary 1	✓	✓	✓	✓
Romero Creek	✓	✓	✓	✓
Romero Creek Tributary 2	✓	✓	✓	✓
Romero Creek Tributary 3	✓	✓	✓	✓
Romero Creek Tributary 4	✓	✓	✓	✓
Romero Creek Tributary 5	✓	✓	✓	✓
Romero Creek Tributary 6	✓	✓	✓	✓
Romero Creek Tributary 7	✓	✓	✓	✓



Name	Within Alternative 1?	Within Alternative 2?	Within Alternative 3?	Within Alternative 4?
Romero Creek Tributary 8	✓	✓	✓	✓
Seasonal Wetland 20	✓	✓	✓	✓
Seasonal Wetland 21	✓	✓	✓	✓
Romero Creek Tributary 10	✓	✓	✓	✓
Romero Creek Tributary 11	✓	✓	✓	✓
Romero Creek Tributary 12	✓	✓	✓	✓
Romero Creek Tributary 13	✓	✓	✓	✓
Romero Creek Tributary 14	✓	✓	✓	✓
Romero Creek Tributary 15	✓	✓	✓	✓
Romero Creek Tributary 16	✓	✓	✓	✓
Romero Creek Tributary 17	✓	✓	✓	✓
Romero Creek Tributary 18	✓	✓	✓	✓
Romero Creek Tributary 19	✓	✓	✓	✓
Romero Creek Tributary 20	✓	✓	✓	✓
Romero Creek Tributary 21	✓	✓	✓	✓
Alkali Vernal Pool Complex 1	✓	✓	✓	✓
Seasonal Wetland 11	✓	✓	✓	✓
California Aqueduct	✓	✓	✓	✓
Seasonal Wetland 12	✓	✓	✓	✓
Delta-Mendota Canal	✓	✓	✓	✓
Constructed Watercourse 32	✓	✓	✓	✓
Constructed Watercourse 33	✓	✓	✓	✓
Outside Canal	✓	✓	✓	✓



Name	Within Alternative 1?	Within Alternative 2?	Within Alternative 3?	Within Alternative 4?
Constructed Watercourse 34	✓	✓	✓	✓
Constructed Watercourse 35	✓	✓	✓	✓
Constructed Watercourse 36	✓	✓	✓	✓
San Joaquin Valley Crossing				
Constructed Watercourse 37	✓	✓	✓	✓
Constructed Watercourse 38	✓	✓	✓	✓
Constructed Watercourse 163	✓	✓	✓	✓
Constructed Watercourse 145	✓	✓	✓	✓
Constructed Basin 14	✓	✓	✓	✓
Constructed Watercourse 39	✓	✓	✓	✓
Constructed Watercourse 162	✓	✓	✓	✓
Constructed Watercourse 40	✓	✓	✓	✓
Main Canal	✓	✓	✓	✓
Constructed Basin 9	✓	✓	✓	✓
Constructed Watercourse 41	✓	✓	✓	✓
Constructed Watercourse 43	✓	✓	✓	✓
Constructed Watercourse 44	✓	✓	✓	✓
Constructed Watercourse 160	✓	✓	✓	✓
Constructed Watercourse 45	✓	✓	✓	✓
Constructed Watercourse 146	✓	✓	✓	✓
Constructed Watercourse 47	✓	✓	✓	✓
Constructed Watercourse 48	✓	✓	✓	✓
Constructed Watercourse 165	✓	✓	✓	✓



Name	Within Alternative 1?	Within Alternative 2?	Within Alternative 3?	Within Alternative 4?
Alkali Scrub Wetland 1	✓	✓	✓	✓
Alkali Scrub Wetland 7	✓	✓	✓	✓
Natural Watercourse 2	✓	✓	✓	✓
San Luis Wasteway	✓	✓	✓	✓
Seasonal Wetland 22	✓	✓	✓	✓
Alkali Scrub Wetland 2	✓	✓	✓	✓
Alkali Scrub Wetland 3	✓	✓	✓	✓
Seasonal Wetland 23	✓	✓	✓	✓
Alkali Scrub Wetland 4	✓	✓	✓	✓
Alkali Scrub Wetland 8	✓	✓	✓	✓
Alkali Scrub Wetland 9	✓	✓	✓	✓
Constructed Watercourse 51	✓	✓	✓	✓
Constructed Watercourse 52	✓	✓	✓	✓
Constructed Watercourse 53	✓	✓	✓	✓
Constructed Watercourse 54	✓	✓	✓	✓
Constructed Watercourse 55	✓	✓	✓	✓
Constructed Watercourse 56	✓	✓	✓	✓
Constructed Watercourse 57	✓	✓	✓	✓
Constructed Watercourse 58	✓	✓	✓	✓
Constructed Watercourse 59	✓	✓	✓	✓
Constructed Watercourse 60	✓	✓	✓	✓
Constructed Watercourse 61	✓	✓	✓	✓
Constructed Watercourse 62	✓	✓	✓	✓



Name	Within Alternative 1?	Within Alternative 2?	Within Alternative 3?	Within Alternative 4?
Constructed Watercourse 63	✓	✓	✓	✓
Constructed Watercourse 64	✓	✓	✓	✓
Constructed Watercourse 65	✓	✓	✓	✓
Constructed Watercourse 66	✓	✓	✓	✓
Constructed Watercourse 67	✓	✓	✓	✓
Constructed Watercourse 68	✓	✓	✓	✓
Constructed Watercourse 147	✓	✓	✓	✓
Constructed Watercourse 148	✓	✓	✓	✓
Constructed Watercourse 149	✓	✓	✓	✓
Constructed Watercourse 163	✓	✓	✓	✓
Los Banos Creek	✓	✓	✓	✓
Los Banos Creek Tributary 1	✓	✓	✓	✓
Constructed Watercourse 69	✓	✓	✓	✓
Constructed Watercourse 70	✓	✓	✓	✓
Constructed Watercourse 71	✓	✓	✓	✓
Constructed Watercourse 72	✓	✓	✓	✓
Constructed Basin 15	✓	✓	✓	✓
Seasonal Wetland 13	✓	✓	✓	✓
Constructed Watercourse 73	✓	✓	✓	✓
Constructed Watercourse 76	✓	✓	✓	✓
Constructed Watercourse 77	✓	✓	✓	✓
Constructed Watercourse 78	✓	✓	✓	✓
Constructed Watercourse 79	✓	✓	✓	✓



Name	Within Alternative 1?	Within Alternative 2?	Within Alternative 3?	Within Alternative 4?
Constructed Watercourse 80	✓	✓	✓	✓
Constructed Watercourse 81	✓	✓	✓	✓
Constructed Watercourse 82	✓	✓	✓	✓
Santa Fe Canal	✓	✓	✓	✓
Vernal Pool 4	✓	✓	✓	✓
Constructed Watercourse 84	✓	✓	✓	✓
San Luis Drain	✓	✓	✓	✓
San Luis Canal	✓	✓	✓	✓
Porter-Blake Bypass	✓	✓	✓	✓
Constructed Watercourse 85	✓	✓	✓	✓
Constructed Watercourse 86	✓	✓	✓	✓
Mud Slough Alkali Marshes	✓	✓	✓	✓
Mud Slough	✓	✓	✓	✓
Alkali Scrub Wetland 10	✓	✓	✓	✓
Alkali Scrub Wetland 11	✓	✓	✓	✓
Alkali Scrub Wetland 12	✓	✓	✓	✓
Alkali Scrub Wetland 13	✓	✓	✓	✓
Constructed Watercourse 87	✓	✓	✓	✓
Constructed Watercourse 88	✓	✓	✓	✓
San Pedro Canal	✓	✓	✓	✓
Constructed Watercourse 89	✓	✓	✓	✓
Constructed Watercourse 90	✓	✓	✓	✓
Constructed Watercourse 164	✓	✓	✓	✓



Name	Within Alternative 1?	Within Alternative 2?	Within Alternative 3?	Within Alternative 4?
Boundary Drain	✓	✓	✓	✓
Lone Tree Canal	✓	✓	✓	✓
Devon Drain	✓	✓	✓	✓
Constructed Watercourse 92	✓	✓	✓	✓
Constructed Watercourse 93	✓	✓	✓	✓
Midway Swamp Ditch	✓	✓	✓	✓
Constructed Watercourse 94	✓	✓	✓	✓
Constructed Watercourse 95	✓	✓	✓	✓
Constructed Watercourse 96	✓	✓	✓	✓
Constructed Watercourse 97	✓	✓	✓	✓
Constructed Watercourse 98	✓	✓	✓	✓
Constructed Watercourse 150	✓	✓	✓	✓
Constructed Watercourse 99	✓	✓	✓	✓
Constructed Watercourse 100	✓	✓	✓	✓
West Delta Canal	✓	✓	✓	✓
West Delta Drain	✓	✓	✓	✓
Constructed Watercourse 151	✓	✓	✓	✓
Constructed Watercourse 152	✓	✓	✓	✓
Constructed Watercourse 101	✓	✓	✓	✓
Dambrosa Branch No. 1	✓	✓	✓	✓
Constructed Watercourse 102	✓	✓	✓	✓
Constructed Watercourse 103	✓	✓	✓	✓
Constructed Watercourse 104	✓	✓	✓	✓



Name	Within Alternative 1?	Within Alternative 2?	Within Alternative 3?	Within Alternative 4?
Delta Canal	✓	✓	✓	✓
Constructed Watercourse 105	✓	✓	✓	✓
East Delta Canal	✓	✓	✓	✓
Constructed Watercourse 107	✓	✓	✓	✓
Constructed Watercourse 108	✓	✓	✓	✓
Constructed Watercourse 109	✓	✓	✓	✓
Constructed Watercourse 110	✓	✓	✓	✓
Constructed Watercourse 111	✓	✓	✓	✓
Constructed Watercourse 112	✓	✓	✓	✓
Constructed Watercourse 113	✓	✓	✓	✓
Constructed Watercourse 114	✓	✓	✓	✓
Belmont Drain	✓	✓	✓	✓
County Road Ditch	✓	✓	✓	✓
Willis Branch	✓	✓	✓	✓
Constructed Watercourse 153	✓	✓	✓	✓
Poso Drain	✓	✓	✓	✓
Constructed Watercourse 115	✓	✓	✓	✓
Constructed Watercourse 116	✓	✓	✓	✓
Constructed Watercourse 117	✓	✓	✓	✓
Constructed Watercourse 118	✓	✓	✓	✓
Delta No. 1 Canal	✓	✓	✓	✓
Constructed Watercourse 154	✓	✓	✓	✓
Constructed Watercourse 155	✓	✓	✓	✓



Name	Within Alternative 1?	Within Alternative 2?	Within Alternative 3?	Within Alternative 4?
Constructed Watercourse 119	✓	✓	✓	✓
San Juan Drain	✓	✓	✓	✓
West San Juan No. 1 Canal	✓	✓	✓	✓
Constructed Watercourse 120	✓	✓	✓	✓
Constructed Watercourse 121	✓	✓	✓	✓
Constructed Watercourse 123	✓	✓	✓	✓
Total Quantity Within Alternatives	386	400	385	378

Uvas Creek becomes Carnadero Creek near Bloomfield Avenue and U.S. 101.
 Pacheco Creek occurs within both the Morgan Hill and Gilroy and Pacheco Pass Subsections.



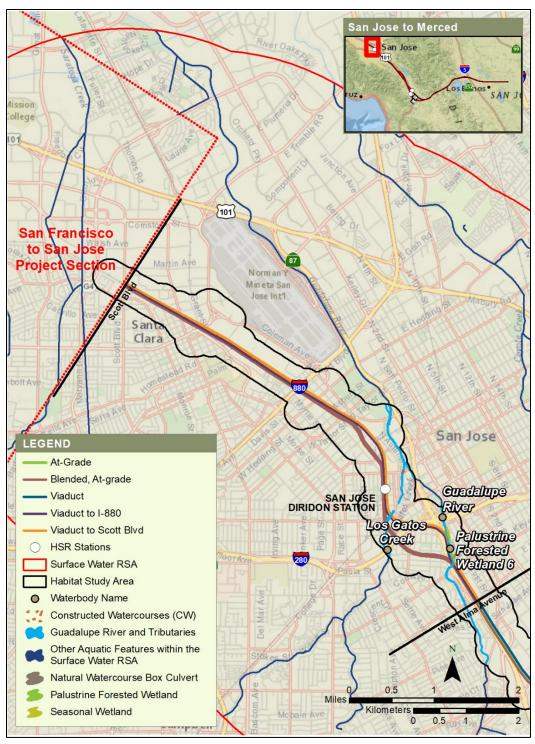


Figure 1 Waterbodies, San Jose Diridon Station Approach





Figure 2 Waterbodies, Monterey Corridor Subsection (1 of 2)



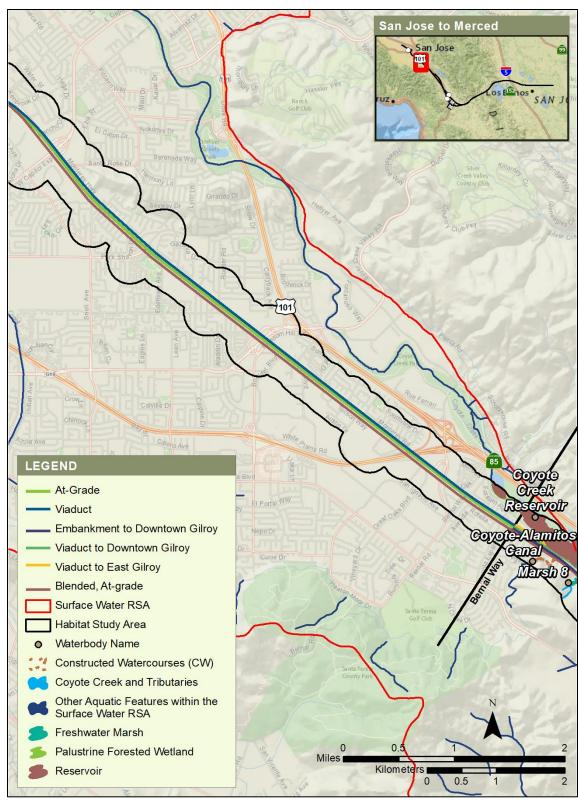


Figure 3 Waterbodies, Monterey Corridor Subsection (2 of 2)



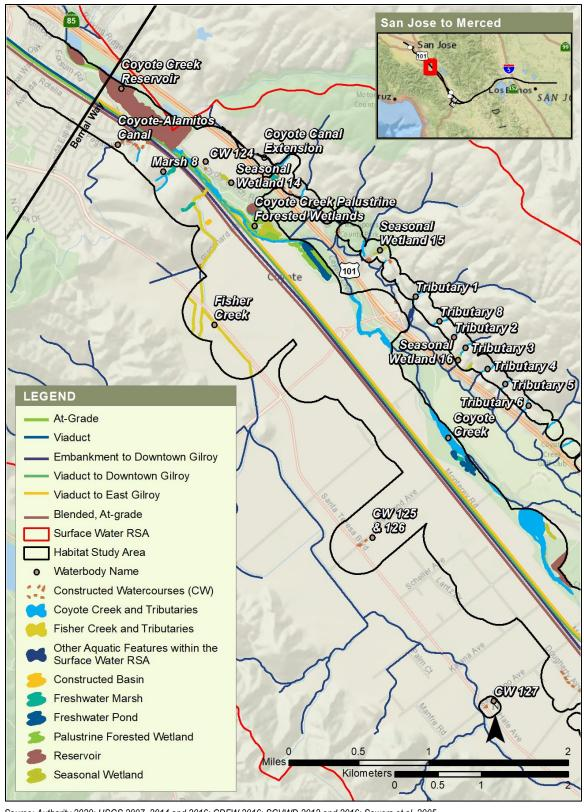


Figure 4 Waterbodies, Morgan Hill and Gilroy Subsection (1 of 10)



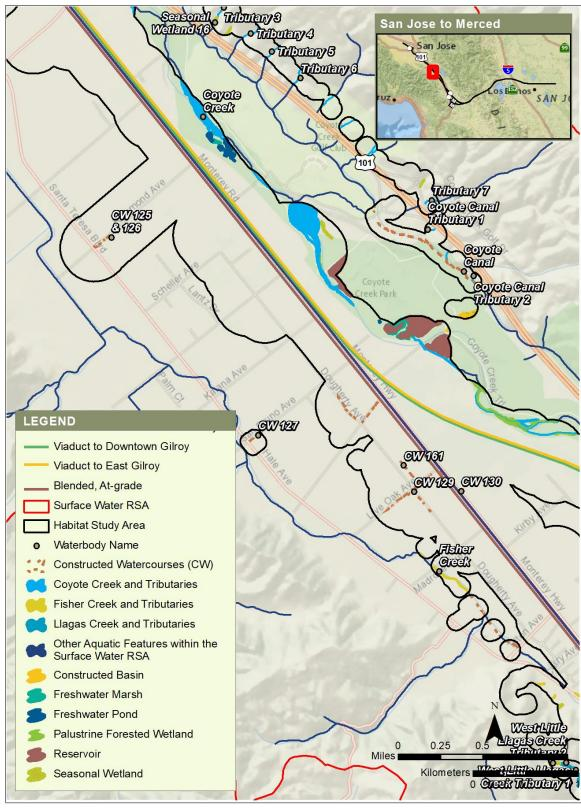


Figure 5 Waterbodies, Morgan Hill to Gilroy Subsection (2 of 10)



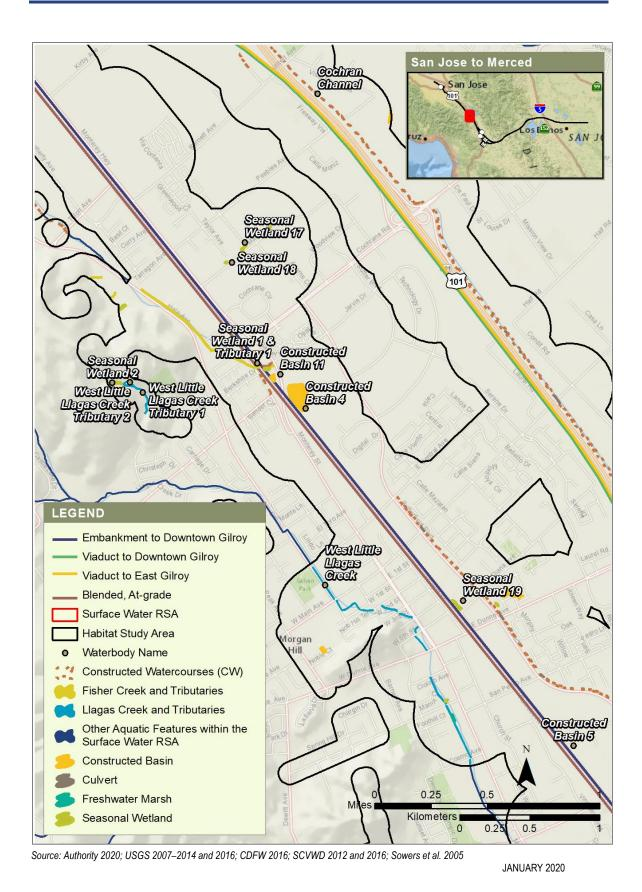


Figure 6 Waterbodies, Morgan Hill to Gilroy Subsection (3 of 10)

February 2022

California High-Speed Rail Authority



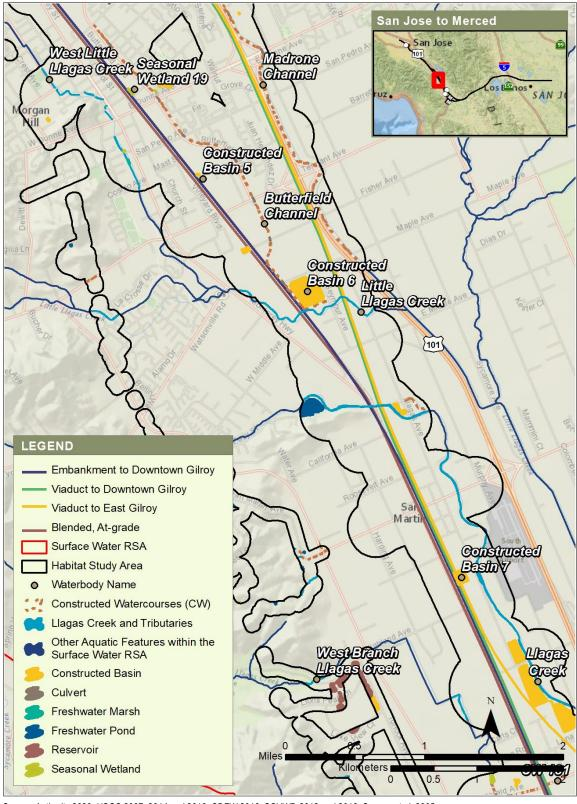


Figure 7 Waterbodies, Morgan Hill to Gilroy Subsection (4 of 10)



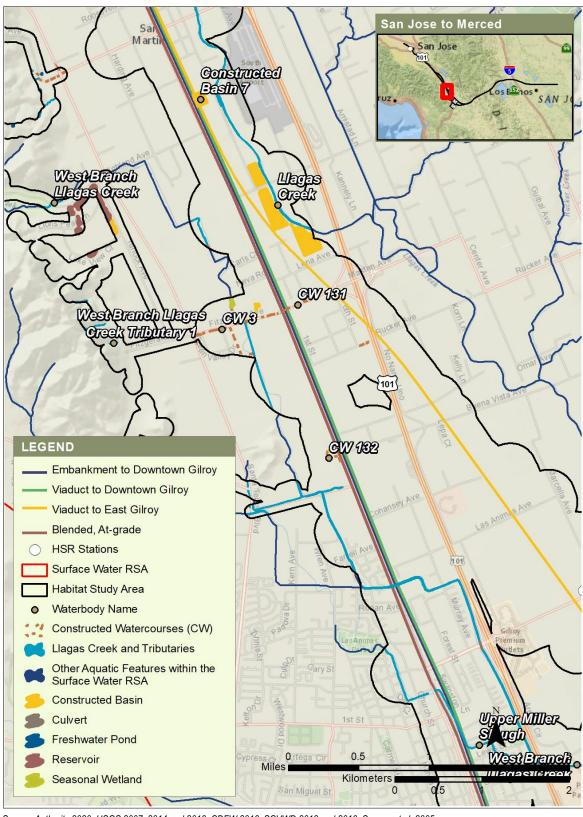


Figure 8 Waterbodies, Morgan Hill to Gilroy Subsection (5 of 10)



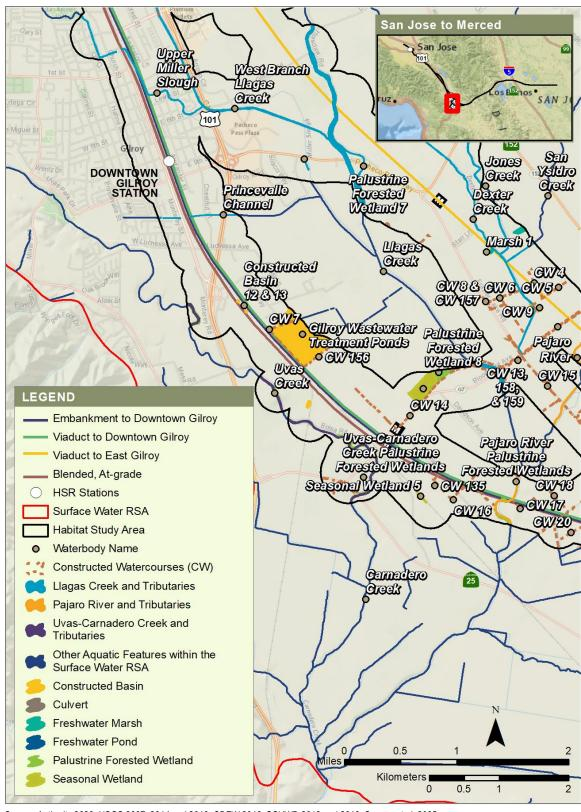
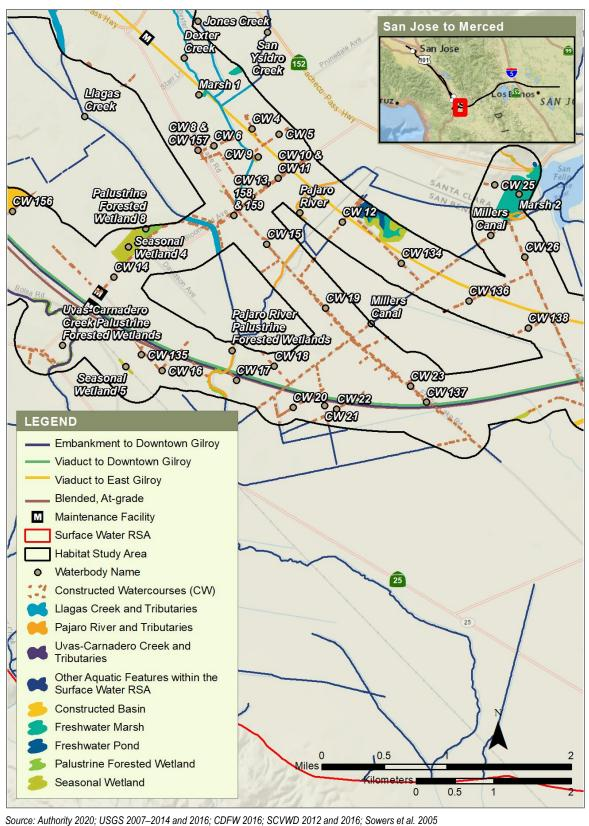


Figure 9 Waterbodies, Morgan Hill to Gilroy Subsection (6 of 10)





Source: Nationally 2020, 3000 2007 2017 and 2010, 651 W 2010, 664 W 2010, 664 W 2010, 664 W 2010, 664 W 2010,

Figure 10 Waterbodies, Morgan Hill to Gilroy Subsection (7 of 10)



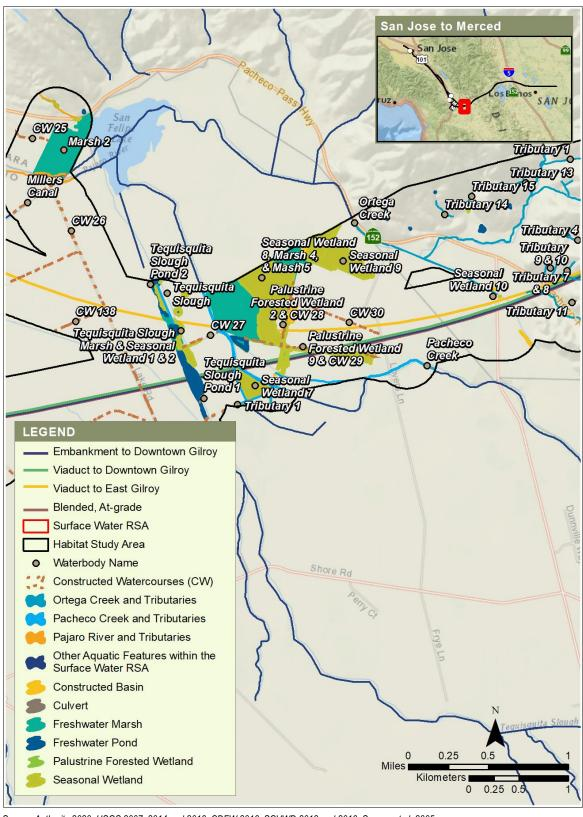


Figure 11 Waterbodies, Morgan Hill to Gilroy Subsection (8 of 10)



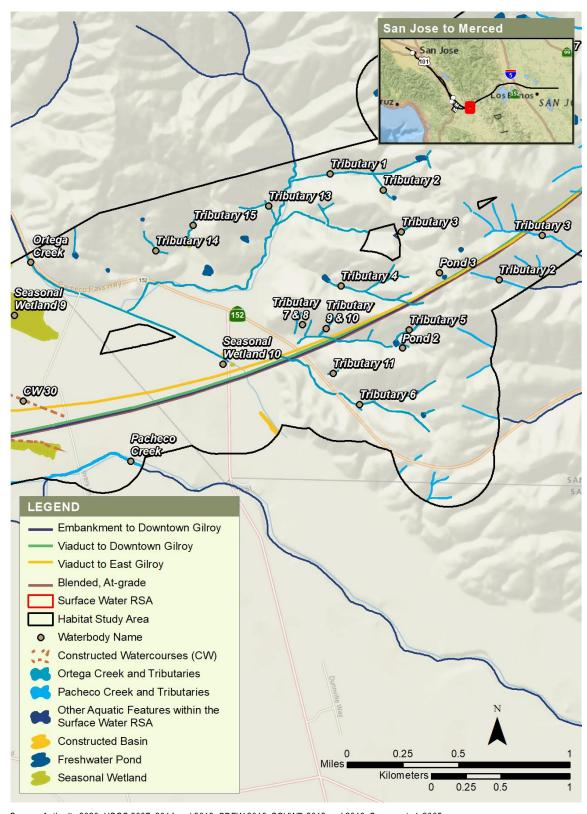


Figure 12 Waterbodies, Morgan Hill to Gilroy Subsection (9 of 10)



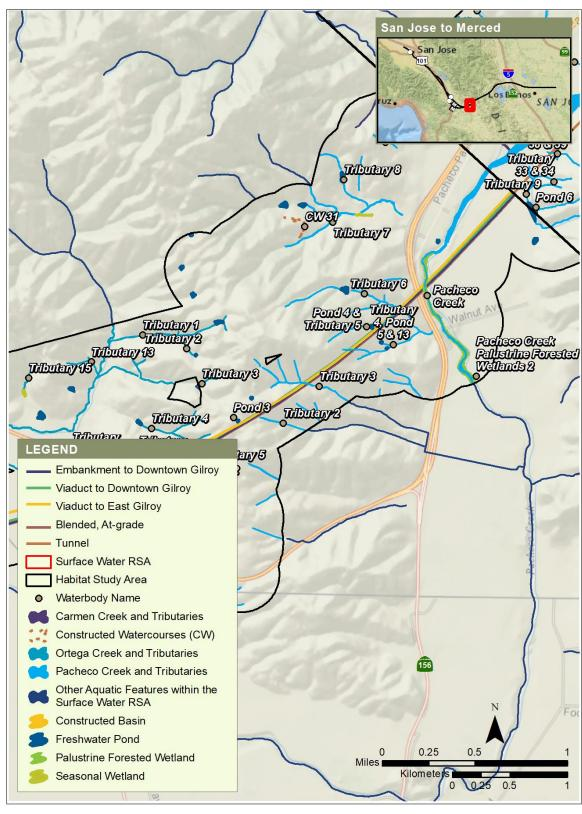


Figure 13 Waterbodies, Morgan Hill to Gilroy Subsection (10 of 10)



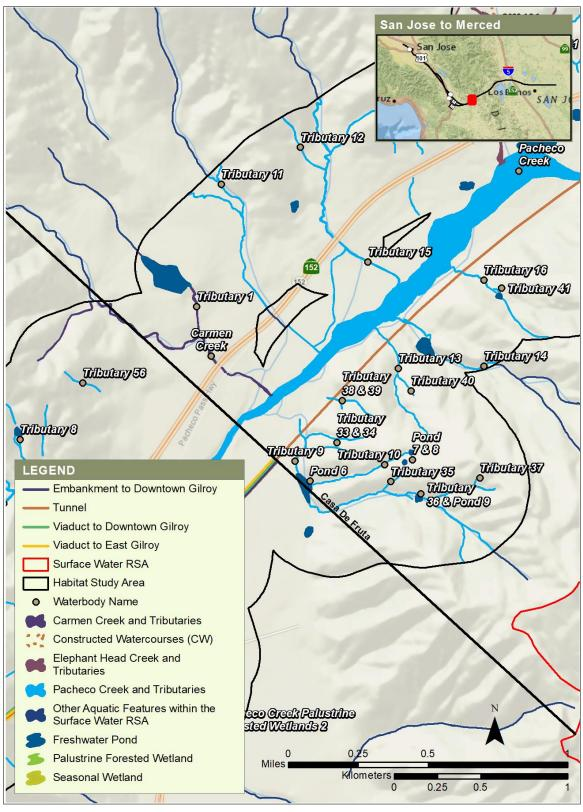


Figure 14 Waterbodies, Pacheco Pass Subsection (1 of 8)





Figure 15 Waterbodies, Pacheco Pass Subsection (2 of 8)



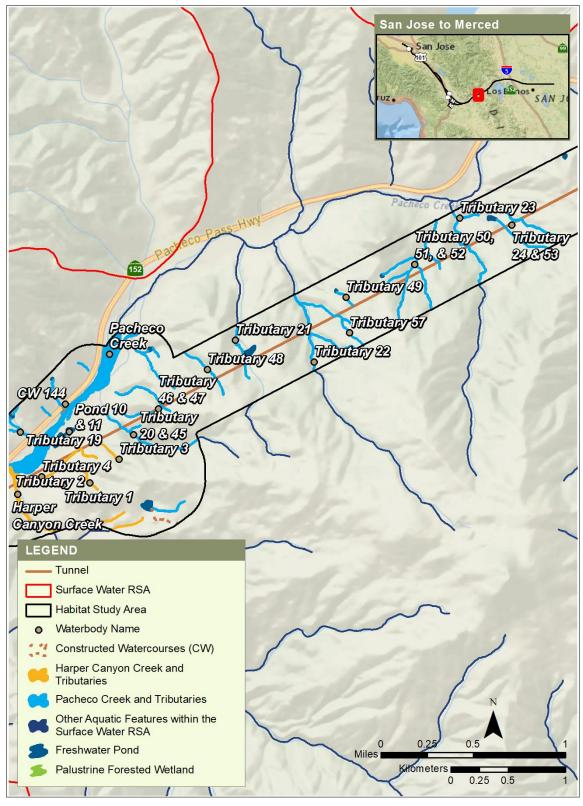


Figure 16 Waterbodies, Pacheco Pass Subsection (3 of 8)



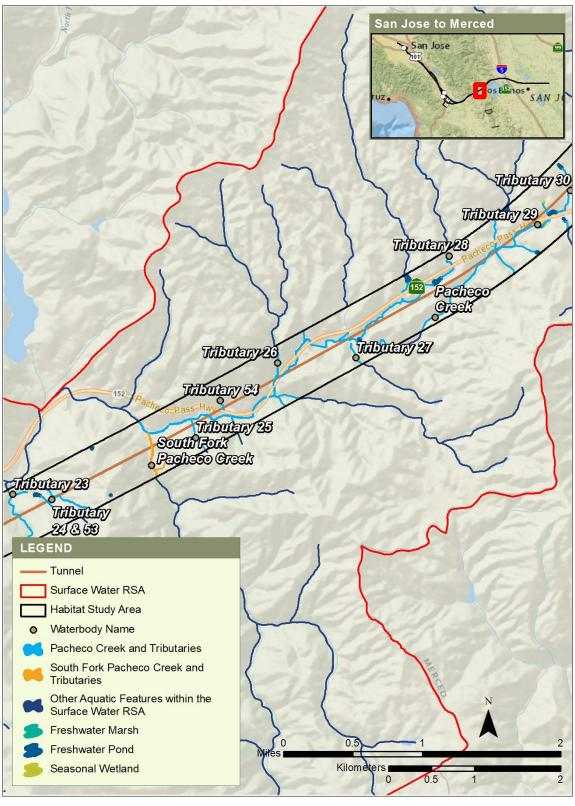


Figure 17 Waterbodies, Pacheco Pass Subsection (4 of 8)



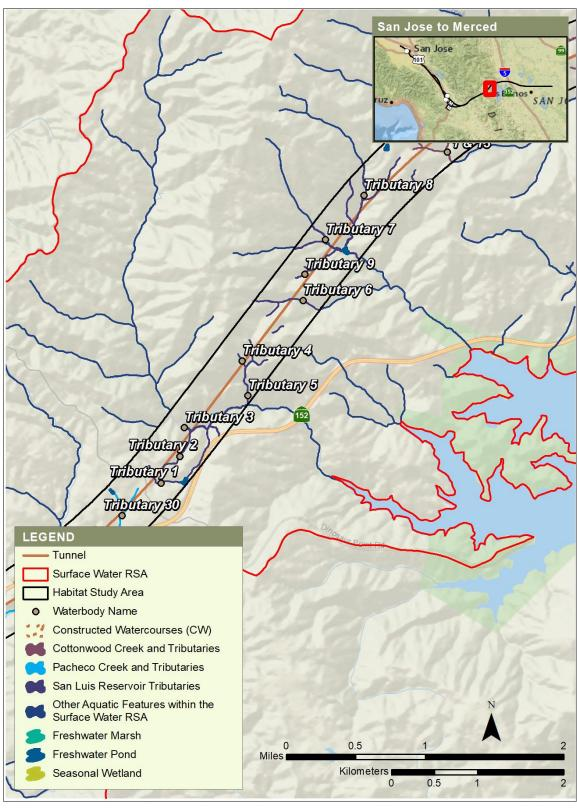


Figure 18 Waterbodies, Pacheco Pass Subsection (5 of 8)



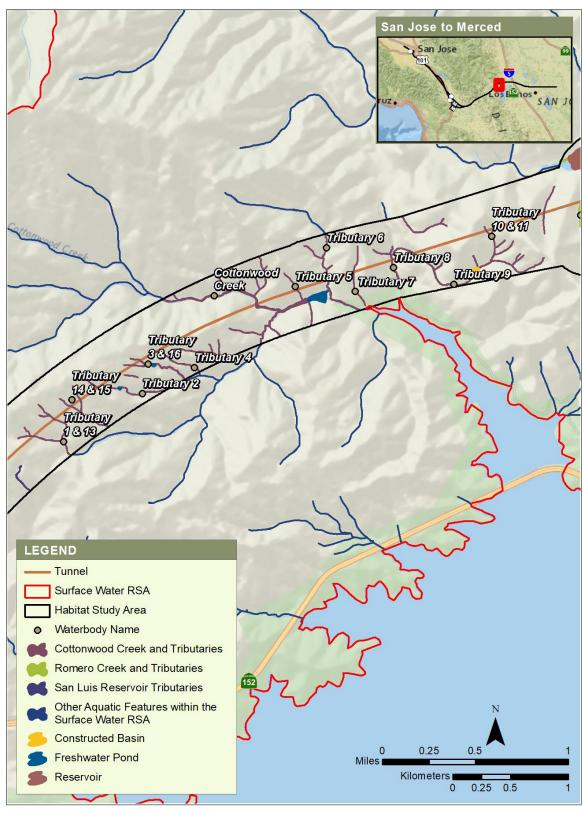


Figure 19 Waterbodies, Pacheco Pass Subsection (6 of 8)



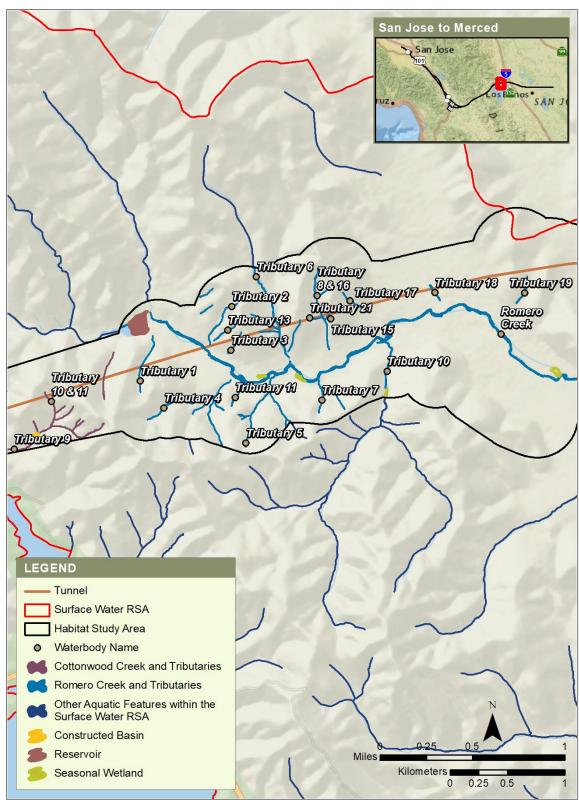


Figure 20 Waterbodies, Pacheco Pass Subsection (7 of 8)





Figure 21 Waterbodies, Pacheco Pass Subsection (8 of 8)



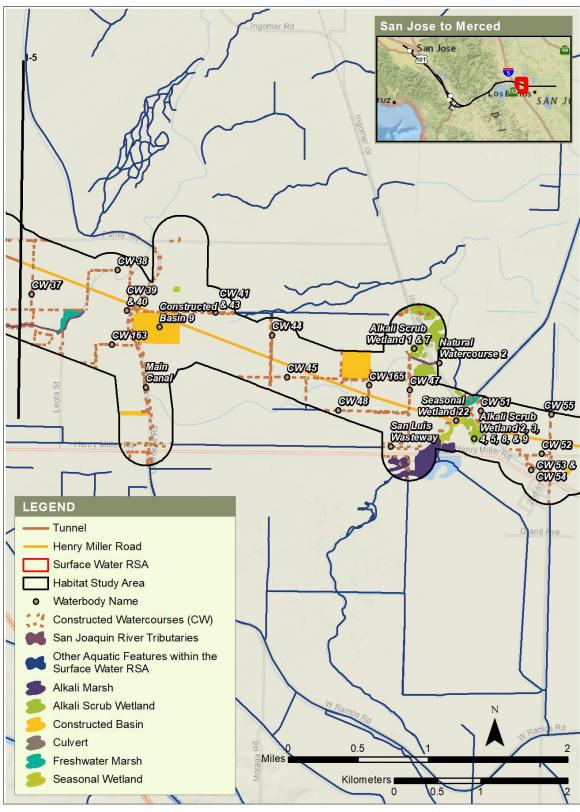


Figure 22 Waterbodies, San Joaquin Valley Subsection (1 of 6)



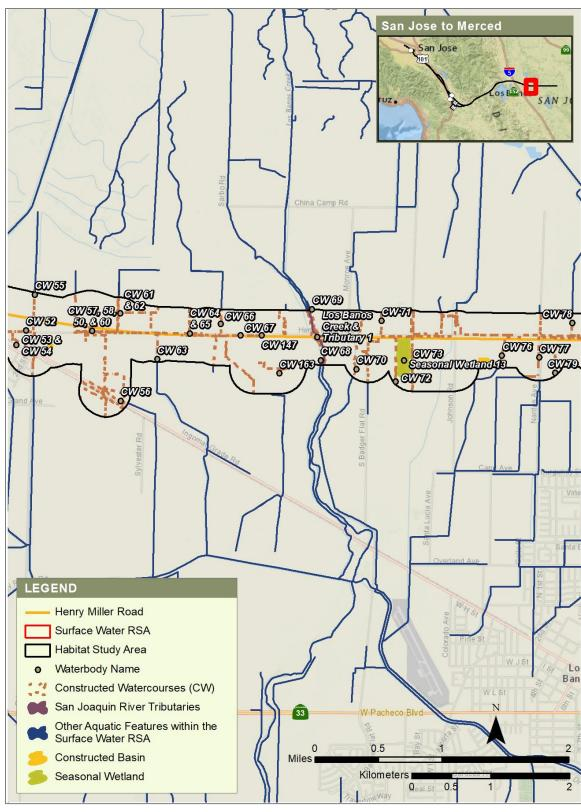


Figure 23 Waterbodies, San Joaquin Valley Subsection (2 of 6)



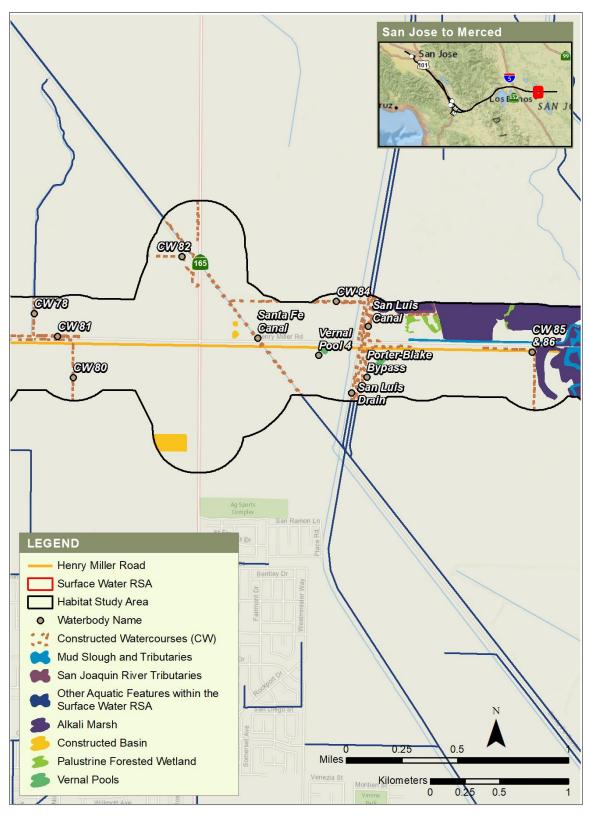


Figure 24 Waterbodies, San Joaquin Valley Subsection (3 of 6)



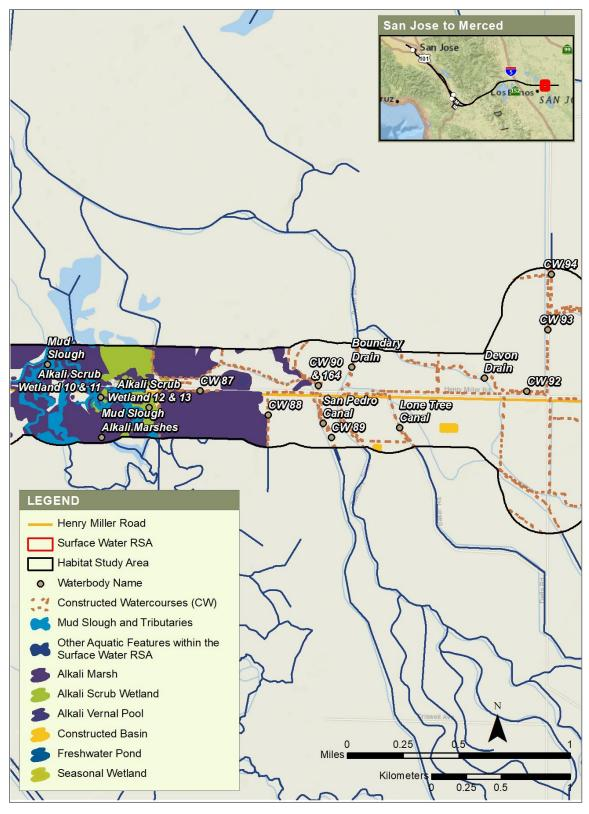


Figure 25 Waterbodies, San Joaquin Valley Subsection (4 of 6)



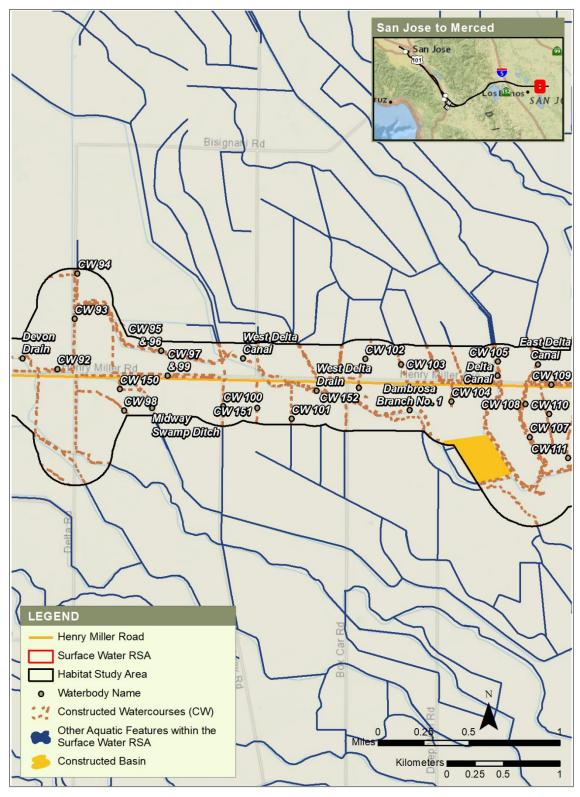


Figure 26 Waterbodies, San Joaquin Valley Subsection (5 of 6)



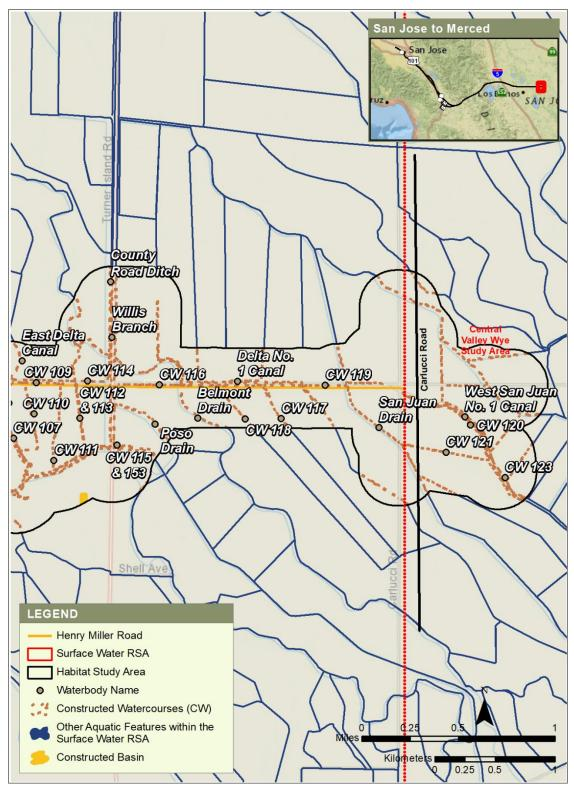


Figure 27 Waterbodies, San Joaquin Valley Subsection (6 of 6)



REFERENCES

- California Department of Fish and Wildlife (CDFW). 2016. California Streams. GIS data. www.wildlife.ca.gov/Data/GIS/Clearinghouse (accessed June 20, 2016).
- California High Speed Rail Authority (Authority). 2020. San Jose to Merced Project Section Biological and Aquatic Resources Technical Report.
- HNTB. 2017. California High-Speed Train Project, San Jose to Merced, Composite Plans, Profiles, and Cross Sections, Draft PEPD Submittal. April 6, 2017.
- Sowers, J. M., R. W. Givler, and S. C. Thompson (Sowers et al.). 2005. Creek & Watershed Map of the Santa Clara Basin. Digital database, Version 1.1. William Lettis and Associates, Inc., Walnut Creek, CA, 1:24,000 scale.

 www.explore.museumca.org/creeks/WholeMaps/15_Morgan%20Hill%20Creek.pdf (accessed March 22, 2016).
- U.S. Geological Survey (USGS). 2007–2014. National Hydrography Dataset available on the World Wide Web (http://nhd.usgs.gov), accessed October 20, 2016.
- ——. 2016. The National Map Viewer. https://viewer.nationalmap.gov/advanced-viewer/ Accessed October 20, 2016.
- Santa Clara Valley Water District (SCVWD). 2012. Watching Our Watersheds Interactive Map Layers, Central Santa Clara County. www.valleywater.org/WOW.aspx (accessed May 11, 2016).
- ——. 2016. Creeks and Canals in Santa Clara County. GIS database. Accessed May 18, 2016.