

APPENDIX 3.4-A, APPENDIX A: MEASUREMENT SITE PHOTOGRAPHS



NOISE MEASUREMENT SITE PHOTOGRAPHS



FERRIJARY 201

Figure A-1 Site N01: 370 Townsend Street, San Francisco, CA



FEBRUARY 2017


Figure A-2 Site N02: 469 Berry Street, San Francisco, CA





NOVEMBER 2009

Figure A-3 Site N03: 431 Pennsylvania Avenue, San Francisco, CA



NOVEMBER 2009


Figure A-4 Site N04: 1174 22nd Street, San Francisco, CA





NOVEMBER 2009

Figure A-5 Site N05: 48 Reddy Street, San Francisco, CA



Source: Google Earth 2018 (meter installed on metal pole)

Figure A-6 Site N06: 2403 Mendell Street, San Francisco, CA






Source: Google Earth 2018 (meter installed on metal pole)

Figure A-7 Site N07: 88 Kalmanovitz, San Francisco, CA



Figure A-8 Site N08: 48 Gould Street, San Francisco, CA





Source: Google Earth 2018 (meter installed on pole)

Figure A-9 Site N09: 327 Tunnel Avenue, CA



Source: Google Earth 2018 (meter installed on pole)

Figure A-10 Site N10: 18 McDonald Avenue, Daly City, CA





Source: Google Earth 2018 (meter installed on metal pole)

Figure A-11 Site N11: 104 Main Street, Daly City, CA



Source: Google Earth 2018 (meter installed on metal pole)

Figure A-12 Site N12: 163 Mission Blue Drive, Brisbane, CA





Figure A-13 Site N13: 42 San Francisco Avenue, Brisbane, CA



NOVEMBER 2009

Figure A-14 Site N14: 50 Joy Avenue, Brisbane, CA





Source: Google Earth 2018

Figure A-15 Site N15: 1300 Veterans Boulevard, South San Francisco, CA



NOVEMBER 2009

Figure A-16 Site N16: 242 Village Way, South San Francisco, CA





Figure A-17 Site N17: 111 Mitchell Avenue, South San Francisco, CA



Figure A-18 Site N18: 1289 Herman Street, San Bruno, CA





NOVEMBER 2009

Figure A-19 Site N19: 1209 Herman Street, San Bruno, CA



Figure A-20 Site N20: 847 Huntington Avenue, San Bruno, CA





MARCH 2010

Figure A-21 Site N21: 576 First Avenue, San Bruno, CA



Figure A-22 Site N22: 265 San Luis Avenue, San Bruno, CA





MARCH 2010

Figure A-23 Site N23: 1036 San Antonio Avenue, Millbrae, CA



NOVEMBER 2009

Figure A-24 Site N24: 254 Monterey Street, Millbrae, CA





Figure A-25 Site N25: 20 Hillcrest Boulevard, Millbrae, CA



Figure A-26 Site N26: 267 Aviador Avenue, Millbrae, CA





MARCH 2010

Figure A-27 Site N27: 150 Serra Avenue, Millbrae, CA



Figure A-28 Site N28: 1710 California Drive, Burlingame, CA





Figure A-29 Site N29: 1457 California Drive, Burlingame, CA



Figure A-30 Site N30: 1279 California Drive, Burlingame, CA





MARCH 2010

Figure A-31 Site N31: 966 California Drive, Burlingame, CA



Figure A-32 Site N32: 815 Carolan Avenue, Burlingame, CA





FEBRUARY 2017

Figure A-33 Site N33: 112 Myrtle Road, Burlingame, CA



FEBRUARY 2017

Figure A-34 Site N34: 362 Villa Terrace, San Mateo, CA





Figure A-35 Site N35: 142 North Railroad Avenue, San Mateo, CA



Figure A-36 Site N36: 396 Catalpa Street, San Mateo, CA





Figure A-37 Site N37: 200 12th Avenue, San Mateo, CA



Figure A-38 Site N38: 1416 South Railroad Avenue, San Mateo, CA





Figure A-39 Site N39: 2600 South Delaware Street, San Mateo, CA



Figure A-40 Site N40: 8 Antioch Drive, San Mateo, CA





Figure A-41 Site N41: 102 Blossom Circle, San Mateo, CA



Figure A-42 Site N42: 792 Old Country Road, Belmont, CA





Figure A-43 Site N43: 1088 Sylvan Drive, San Carlos, CA



Figure A-44 Site N44: 1552 West El Camino Real, San Carlos, CA



OCTOBER 2009

Figure A-45 Site N45: 1840 Stafford Street, San Carlos, CA



Figure A-46 Site N46: 100-198 Winklebleck Street, Redwood City, CA





Figure A-47 Site N47: 300 Cedar Street, Redwood City, CA



Figure A-48 Site N48: 198 Buckingham Avenue, Redwood City, CA



Figure A-49 Site N49: 200 Berkshire Avenue, Redwood City, CA



Figure A-50 Site N50: 3390 Glendale Avenue, Menlo Park, CA





OCTOBER 2009

Figure A-51 Site N51: 1601 Stone Pine Lane, Menlo Park, CA



Figure A-52 Site N52: 1128 Merrill Street, Menlo Park, CA



MARCH 2010

Figure A-53 Site N53: 638 Alma Street, Menlo Park, CA



Figure A-54 Site N54: 248 Alma Street, Menlo Park, CA





Figure A-55 Site N55: 118 West El Camino Real, Menlo Park, CA



Figure A-56 Site N56: Lucas Lane and Encina Avenue, Palo Alto, CA





MARCH 2010

Figure A-57 Site N57: Lucas Lane and Embarcadero Road, Palo Alto, CA



Figure A-58 Site N58: 1528 Mariposa Avenue, Palo Alto, CA





Figure A-59 Site N59: Peers Park, Palo Alto, CA



Figure A-60 Site N60: 195 Page Mill Road, Palo Alto, CA



Figure A-61 Site N61: 3040 Alma Street, Palo Alto, CA



Figure A-62 Site N62: 4116 Park Boulevard, Palo Alto, CA





Figure A-63 Site N63: 4201 Park Boulevard, Palo Alto, CA



Figure A-64 Site N64: 4243 Alma Street, Palo Alto, CA





Figure A-65 Site N65: 2358 Central Expressway, Mountain View, CA




Figure A-66 Site N66: 1929 Crisanto Avenue, Mountain View, CA





OCTOBER 2009

Figure A-67 Site N67: 112 Horizon Avenue, Mountain View, CA



Figure A-68 Site N68: Central Expressway and Whisman Station Drive, Mountain View, CA





Figure A-69 Site N69: 981 Asilomar Terrace, Sunnyvale, CA



JUNE 2016

Figure A-70 Site N70: 110 Waverly Street, Sunnyvale, CA





Figure A-71 Site N71: 111 West Evelyn Avenue, Sunnyvale, CA



Figure A-72 Site N72: Evelyn Terrace, Santa Clara, CA





MAY 201

Figure A-73 Site N73: 3585 Agate Street, Santa Clara, CA



Source: Google Earth 2018 (meter installed on metal pole)

Figure A-74 Site N74: 2790 Agate Drive, Santa Clara, CA






Figure A-75 Site N75: 2400 Walsh Avenue, Santa Clara, CA



VIBRATION MEASUREMENT SITE PHOTOGRAPHS



NOVEMBER 2009

Figure A-76 Site V1: 391 Pennsylvania Avenue, San Francisco, CA



FEBRUARY 2010

Figure A-77 Site V2: Williams Avenue and Diana Street, San Francisco, CA





NOVEMBER 2009

Figure A-78 Site V3: 1700 Egbert Avenue, San Francisco, CA



Figure A-79 Site V4: Bayshore Boulevard and Old County Road, Brisbane, CA





NOVEMBER 2009

Figure A-80 Site V5: 29 San Francisco Avenue, Brisbane, CA



NOVEMBER 2009

Figure A-81 Site V6: 257 Village Way, South San Francisco, CA





Figure A-82 Site V7: 1st Avenue and Pine Street, San Bruno, CA

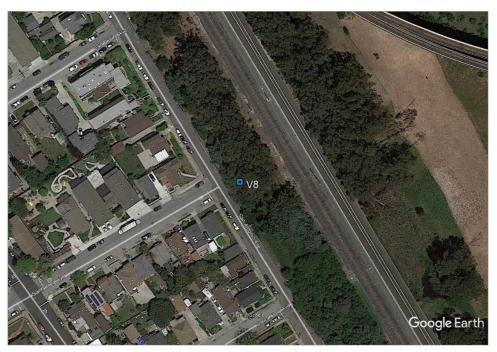


Figure A-83 Site V8: San Antonio Avenue and Santa Ines Avenue, San Bruno, CA





JUNE 2016

Figure A-84 Site V9: Center Street and Oak Street, Millbrae, CA




Figure A-85 Site V10: California Drive and Oxford Road, Burlingame, CA





NOVEMBER 2009

Figure A-86 Site V11: Carolan Avenue and Park Avenue, Burlingame, CA



Figure A-87 Site V12: 360 – 398 Villa Terrace, San Mateo, CA





AUGUST 2016

Figure A-88 Site V13: Catalpa Street and North Railroad Avenue, San Mateo, CA



Figure A-89 Site V14: Railroad Avenue and 10th Avenue, San Mateo, CA





Figure A-90 Site V15: Pacific Boulevard and East 40th Avenue, San Mateo, CA




Figure A-91 Site V16: 1090 Riverton Drive, San Carlos, CA






Figure A-92 Site V17: Pennsylvania Avenue and Beech Street, Redwood City, CA



JUNE 2016

Figure A-93 Site V18: Westmoreland Avenue and Berkshire Avenue, Redwood City, CA





Figure A-94 Site V19: 418 Encinal Avenue, Menlo Park, CA



Figure A-95 Site V20: 96 Churchill Avenue, Palo Alto, CA





Figure A-96 Site V21: Peers Park, Palo Alto, CA



Figure A-97 Site V22: 100 - 139 West Meadow Drive, Palo Alto, CA





Figure A-98 Site V23: 240 Monroe Drive, Mountain View, CA



Figure A-99 Site V24: 40 South Rengstorff Avenue, Mountain View, CA





Figure A-100 Site V25: 1929 Crisanto Avenue, Mountain View, CA



JUNE 2010

Figure A-101 Site V26: 200 – 216 North Mary Avenue, Sunnyvale, CA





JUNE 2016

Figure A-102 Site V27: 102 South Sunnyvale Avenue, Sunnyvale, CA



Figure A-103 Site V28: West Evelyn Terrace, Sunnyvale, CA





JUNE 2016

Figure A-104 Site V29: Bracher Park, Santa Clara, CA



Figure A-105 Site V30: 2419 - 2429 South Drive, Santa Clara, CA






Figure A-106 Site VP1: Diana Street and Williams Avenue, San Francisco



DECEMBER 2009

Figure A-107 Site VP2: 1st Avenue and Pine Street, San Bruno






Figure A-108 Site VP3: California Drive and South Irwin Place, Millbrae



AUGUST 2016

Figure A-109 Site VP4: Catalpa and North Railroad Avenue, San Mateo





Figure A-110 Site VP5: Railroad Avenue and 10th Avenue, San Mateo





Figure A-111 Site VP6: Pacific Boulevard and East 38th Avenue, San Mateo





Figure A-112 Site VP7: Old Country Road and Inverness Drive, San Carlos



DECEMBER 2009

Figure A-113 Site VP8: Pennsylvania Avenue and Cedar Street, Redwood City





Figure A-114 Site VP9: Stone Pine Lane and Forest Lane, Menlo Park



Figure A-115 Site VP10: Menlo Park Caltrain Station, Menlo Park





APRII 201

Figure A-116 Site VP11: Alma Street and Willow Road, Menlo Park



Figure A-117 Site VP12: Park Boulevard and South California Avenue, Palo Alto





DECEMBER 2009

Figure A-118 Site VP13: 195 Page Mill Road, Palo Alto




Figure A-119 Site VP14: 240 Monroe Drive, Mountain View





Figure A-120 Site VP15: 1710 Villa Street, Mountain View



Figure A-121 Site VP16: West Evelyn Avenue and Franklin Street, Mountain View





DECEMBER 2009

Figure A-122 Site VP17: 840 West California Avenue, Sunnyvale



Figure A-123 Site VP18: South Drive and Palmdale Court, Santa Clara




Figure A-124 Site VP19: Main Street and Washington Street, Santa Clara



Figure A-125 Site VP20: 855 McKendrie Street, San Jose



REFERENCES

Google, Inc. 2018. Google Earth Pro, Version 4.2, Mountain View, CA.