

## **APPENDIX 3.13-A: GENERAL PLAN LAND USE MAPS**



Since publication of the Draft Environmental Impact Report/Environmental Impact Statement, the following substantive changes have been made to this appendix:

- Figure 1 has been updated to reflect the planned development land use designations from the City of Brisbane General Plan adopted in 2020. Corresponding references have been updated accordingly.
- References to the *Sunnyvale General Plan* were corrected to reflect that the land use mapping is consistent with the 2017 version of the plan.

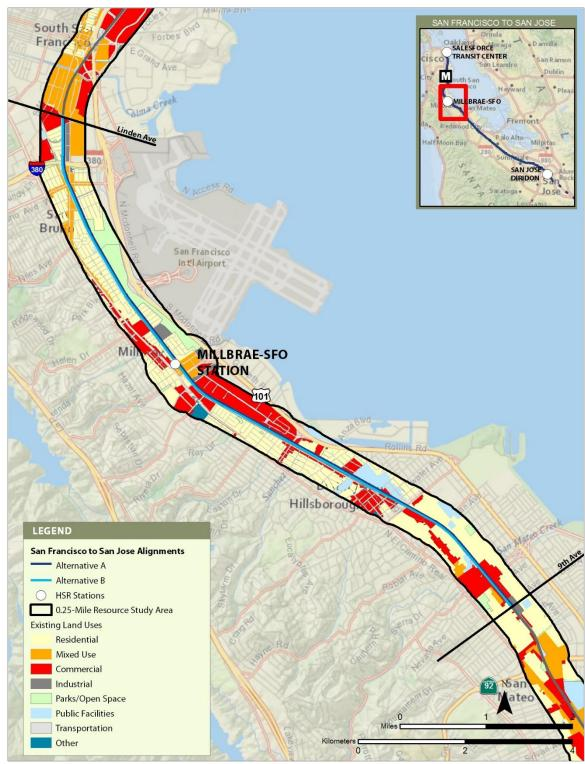




Figure 4 Company Diam Land Line Designations - Con Francisco to Courth Comp

Figure 1 General Plan Land Use Designations—San Francisco to South San Francisco Subsection

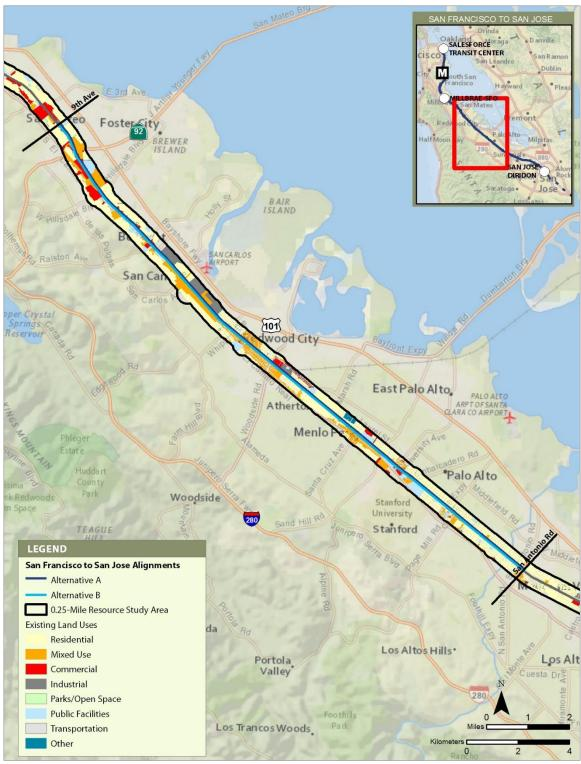




Sources: Authority 2019a; City of Belmont 2016; City of Burlingame 2015; City of Millbrae 2009; City of Redwood City 2010; City of San Bruno 2009; City of San Carlos 2009; City of San Mateo 2010

Figure 2 General Plan Land Use Designations—San Bruno to San Mateo Subsection





Sources: Authority 2019a; City of Menlo Park 2016; City of Palo Alto 2016, 2017; County of San Mateo 2011

MAY 2020

Figure 3 General Plan Land Use Designations—San Mateo to Palo Alto Subsection





Figure 4 General Plan Land Use Designations—Mountain View to Santa Clara Subsection



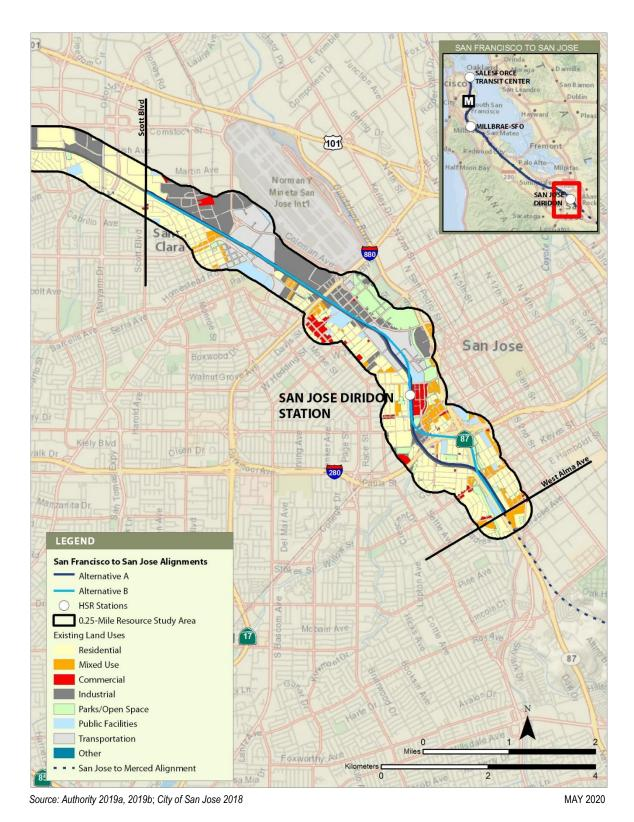


Figure 5 General Plan Land Use Designations—San Jose Diridon Station Approach
Subsection



## References

- California High-Speed Rail Authority (Authority). 2019a. San Francisco to San Jose Project Section Record Preliminary Engineering for Project Definition. April 2019.
- ——. 2019b. San Jose to Merced Project Section Record Preliminary Engineering for Project Definition. May 2019.
- City and County of San Francisco. 2015. Land Use Data. <a href="https://data.sfgov.org/Housing-and-Buildings/Land-Use/us3s-fp9g/data">https://data.sfgov.org/Housing-and-Buildings/Land-Use/us3s-fp9g/data</a> (accessed November 22, 2016).
- 2016. SF Open Data. <a href="https://data.sfgov.org/Housing-and-Buildings/Land-Use/us3s-fp9q">https://data.sfgov.org/Housing-and-Buildings/Land-Use/us3s-fp9q</a> (accessed November 3, 2016).
- City of Belmont. 2016. Land Use Element Public Review Draft Belmont General Plan. April 2016. www.belmont-2035generalplan.com/library.html (accessed November 22, 2016).
- City of Brisbane. 2020. "Chapter V: Land Use." In *The 1994 General Plan: City of Brisbane*. Adopted January 16, 2020. <a href="www.brisbaneca.org/cd/page/brisbane-general-plan">www.brisbaneca.org/cd/page/brisbane-general-plan</a> (accessed April 23, 2020).
- City of Burlingame. 2015. *Burlingame General Plan*. February 2015. <a href="https://www.burlingame.org/index.aspx?page=151">www.burlingame.org/index.aspx?page=151</a> (accessed November 3, 2016).
- City of Menlo Park. 2016. City of Menlo Park Zoning Map and General Plan Land Use Diagram Sheet Layout and Legend. April 2015. <a href="http://menlopark.org/DocumentCenter/View/187">http://menlopark.org/DocumentCenter/View/187</a> (accessed November 22, 2016).
- City of Millbrae. 2009. City of Millbrae Land Use Plan. September 22, 2009. <a href="https://www.ci.millbrae.ca.us/home/showdocument?id=5706">www.ci.millbrae.ca.us/home/showdocument?id=5706</a> (accessed November 22, 2016).
- City of Mountain View. 2012. *Mountain View 2030 General Plan*. Adopted July 10, 2012. <a href="https://www.mountainview.gov/civicax/filebank/blobdload.aspx?blobid=10702">www.mountainview.gov/civicax/filebank/blobdload.aspx?blobid=10702</a> (accessed November 4, 2016).
- 2016. City of Mountain View OpenGIS.
   <a href="http://data.mountainview.opendata.arcgis.com/datasets">http://data.mountainview.opendata.arcgis.com/datasets</a> (accessed November 4, 2016).
- City of Palo Alto. 2016. Geospatial Information Systems. October 18, 2016. www.cityofpaloalto.org/gov/depts/it/innovation/gis.asp (accessed November 4, 2016).
- ———. 2017. City of Palo Alto Comprehensive Plan Land Use Designation Map. <a href="https://www.cityofpaloalto.org/civicax/filebank/documents/8188">https://www.cityofpaloalto.org/civicax/filebank/documents/8188</a>
- City of Redwood City. 2010. Redwood City General Plan. October 11, 2010.

  www.redwoodcity.org/departments/community-development-department/planninghousing/planning-services/general-plan-precise-plans/general-plan (accessed November 3, 2016).
- City of San Bruno. 2009. San Bruno General Plan. Prepared by Dyett and Bhatia. Adopted March 24, 2009. <a href="https://sanbruno.ca.gov/civicax/filebank/blobdload.aspx?BlobID=24024">https://sanbruno.ca.gov/civicax/filebank/blobdload.aspx?BlobID=24024</a> (accessed November 2, 2016).
- City of San Carlos. 2009. San Carlos 2030 General Plan. Adopted October 12, 2009. <a href="http://cityofsancarlos.org/generalplanupdate/whats\_new\_/san\_carlos\_2030\_general\_planupdate/whats\_new\_/san\_carlos\_20
- City of San Jose. 2018. *Envision: San José 2040 General Plan*. Amended February 27, 2018. <a href="https://www.sanjoseca.gov/your-government/departments/planning-building-code-enforcement/planning-division/citywide-planning/envision-san-jos-2040-general-plan">https://www.sanjoseca.gov/your-government/departments/planning-building-code-enforcement/planning-division/citywide-planning/envision-san-jos-2040-general-plan</a>
- City of San Mateo. 2010. *City of San Mateo Land Use Plan (Figure LU-3)*. October 2010. <a href="https://www.cityofsanmateo.org/DocumentCenter/Home/View/7206">www.cityofsanmateo.org/DocumentCenter/Home/View/7206</a> (accessed November 22, 2016).



- City of Santa Clara. 2010. Celebrating Our Past, Present, and Future: City of Santa Clara 2010–2035 General Plan. Adopted November 16, 2010. <a href="http://santaclaraca.gov/government/departments/community-development/planning-division/general-plan">http://santaclaraca.gov/government/departments/community-development/planning-division/general-plan</a> (accessed November 4, 2016).
- ——. 2016. Santa Clara Public Data Portal. https://map.santaclaraca.gov/portalhelp/opendata.html (accessed July 1, 2016).
- City of South San Francisco. 1999. South San Francisco General Plan. Adopted October 1999. www.ssf.net/360/Read-the-Plan (accessed November 2, 2016).
- City of Sunnyvale. 2017. Sunnyvale General Plan. Land Use and Transportation. Updated April 2017. <a href="https://sunnyvale.ca.gov/government/codes/plan.htm">https://sunnyvale.ca.gov/government/codes/plan.htm</a>. (accessed June 9, 2021).
- County of San Mateo. 2011. *North Fair Oaks Community Plan.* Adopted November 15, 2011. <a href="http://planning.smcgov.org/north-fair-oaks-community-plan">http://planning.smcgov.org/north-fair-oaks-community-plan</a> (accessed November 3, 2016).