California High-Speed Rail Authority

Palmdale to Burbank Project Section

Draft Environmental Impact Report/ Environmental Impact Statement

Appendix 3.8-A Hydrology and Water Resources Figures

August 2022





The environmental review, consultation, and other actions required by applicable federal environmental laws for this project are being or have been carried out by the State of California pursuant to 23 U.S.C. 327 and a Memorandum of Understanding dated July 23, 2019, and executed by the Federal Railroad Administration and the State of California.



This page intentionally left blank



Appendix 3.8-A Hydrology and Water Resources Figures Part II TABLE OF CONTENTS

Figures

Figure 3.8-	A-55 E1 Palmdale/Central Subsections Surface Waters Overview (Map 1 of 4)	1
Figure 3.8-	A-56 E1 Palmdale/Central Subsections Surface Waters Callout (Map 2 of 4)	2
Figure 3.8-	A-57 E1 Palmdale/Central Subsections Surface Waters Callout (Map 3 of 4)	3
Figure 3.8-	A-58 E1 Palmdale/Central Subsections Surface Waters Callout (Map 4 of 4)	4
Figure 3.8-	A-59 E1 Central Subsection Surface Waters Overview Map	5
Figure 3.8-	A-60 E1 Central Subsection (South) Surface Waters Overview (Map 1 of 3)	6
Figure 3.8-	A-61 E1 Central Subsection (South) Surface Waters Callout (Map 2 of 3)	7
Figure 3.8-	A-62 E1 Central Subsection (South) Surface Waters Callout (Map 3 of 3)	8
Figure 3.8-	A-63 E1 Central/Burbank Subsections Surface Waters Overview (Map 1 of 3)	9
Figure 3.8-	A-64 E1 Central/Burbank Subsections Surface Waters Callout (Map 2 of 3)	10
Figure 3.8-	A-65 E1 Central/Burbank Subsections Surface Waters Callout (Map 3 of 3)	11
Figure 3.8-	A-66 E1A Palmdale/Central Subsections Surface Waters Overview (Map 1 of	
4)		12
Figure 3.8-	A-67 E1A Palmdale/Central Subsections Surface Waters Callout (Map 2 of 4)	13
Figure 3.8-	A-68 E1A Palmdale/Central Subsections Surface Waters Callout (Map 3 of 4)	14
Figure 3.8-	A-69 E1A Palmdale/Central Subsections Surface Waters Callout (Map 4 of 4)	15
Figure 3.8-	A-70 E1A Central Subsection Surface Waters Overview Map	16
Figure 3.8-	A-71 E1A Central Subsection (South) Surface Waters Overview (Map 1 of 3)	17
Figure 3.8-	A-72 E1A Central Subsection (South) Surface Waters Callout (Map 2 of 3)	18
Figure 3.8-	A-73 E1A Central Subsection (South) Surface Waters Callout (Map 3 of 3)	19
Figure 3.8-	A-74 E1A Central/Burbank Subsections Surface Waters Overview (Map 1 of 3)	20
Figure 3.8-	A-75 E1A Central Subsection (South) Surface Waters Callout (Map 2 of 3)	21
Figure 3.8-	A-76 E1A Central Subsection (South) Surface Waters Callout (Map 3 of 3)	22
Figure 3.8-	A-77 E2 Palmdale/Central Subsections Surface Waters Overview (Map 1 of 4)	23
Figure 3.8-	A-78 E2 Palmdale/Central Subsections Surface Waters Callout (Map 2 of 4)	24
Figure 3.8-	A-79 E2 Palmdale/Central Subsections Surface Waters Callout (Map 3 of 4)	25
Figure 3.8-	A-80 E2 Palmdale/Central Subsections Surface Waters Callout (Map 4 of 4)	26
Figure 3.8-	A-81 E2 Central Subsection Surface Waters Overview (Map 1 of 1)	27
Figure 3.8-	A-82 E2 Central Subsection (South) Surface Waters Overview (Map 1 of 3)	28
Figure 3.8-	A-83 E2 Central Subsection (South) Surface Waters Callout (Map 2 of 3)	29
Figure 3.8-	A-84 E2 Central Subsection (South) Surface Waters Callout (Map 3 of 3)	30
Figure 3.8-	A-85 E2 Central/Burbank Subsections Surface Waters Overview (Map 1 of 2)	31



Figure 3.8-A-86 E2 Central/Burbank Subsections Surface Waters Overview (Map 2 of 2) 32
Figure 3.8-A-87 E2A Palmdale/Central Subsections Surface Waters Overview (Map 1 of
4)
Figure 3.8-A-88 E2A Palmdale/Central Subsections Surface Waters Callout (Map 2 of 4)34
Figure 3.8-A-89 E2A Palmdale/Central Subsections Surface Waters Callout (Map 3 of 4) 35
Figure 3.8-A-90 E2A Palmdale/Central Subsections Surface Waters Callout (Map 4 of 4) 36
Figure 3.8-A-91 E2A Central Subsection Surface Waters Overview (Map 1 of 1)37
Figure 3.8-A-92 E2A Central Subsection (South) Surface Waters Overview (Map 1 of 3) 38
Figure 3.8-A-93 E2A Central Subsection (South) Surface Waters Callout (Map 2 of 3)39
Figure 3.8-A-94 E2A Central Subsection (South) Surface Waters Callout (Map 3 of 3)40
Figure 3.8-A-95 E2A Central/Burbank Subsections Surface Waters Overview (Map 1 of 2)41
Figure 3.8-A-96 E2A Central/Burbank Subsections Surface Waters Callout (Map 2 of 2)



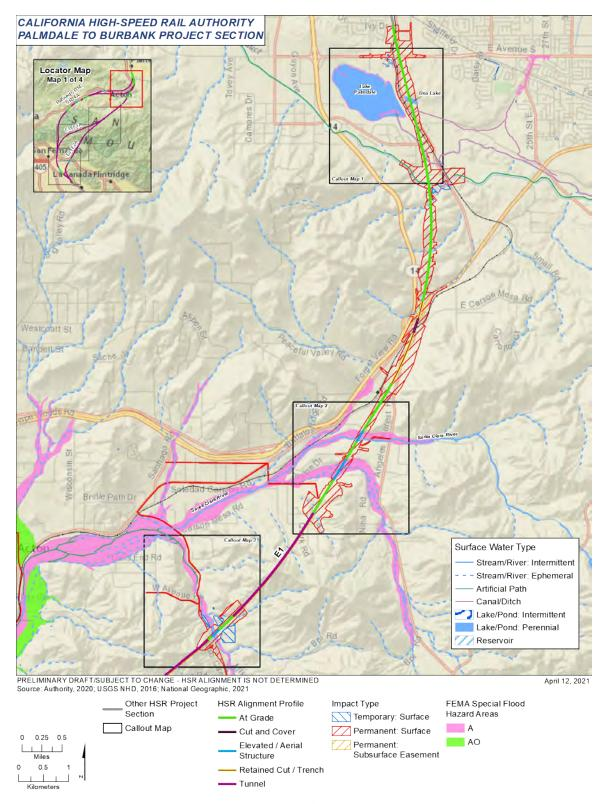


Figure 3.8-A-55 E1 Palmdale/Central Subsections Surface Waters Overview (Map 1 of 4)



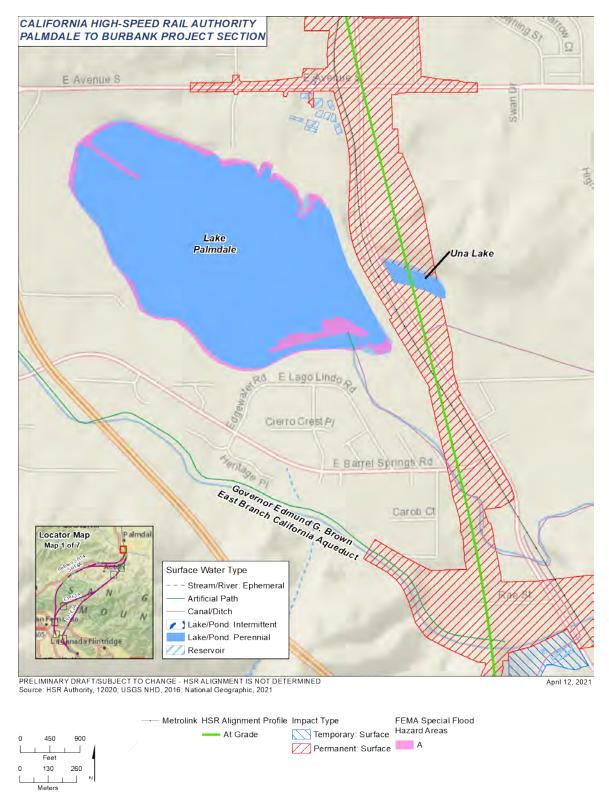


Figure 3.8-A-56 E1 Palmdale/Central Subsections Surface Waters Callout (Map 2 of 4)



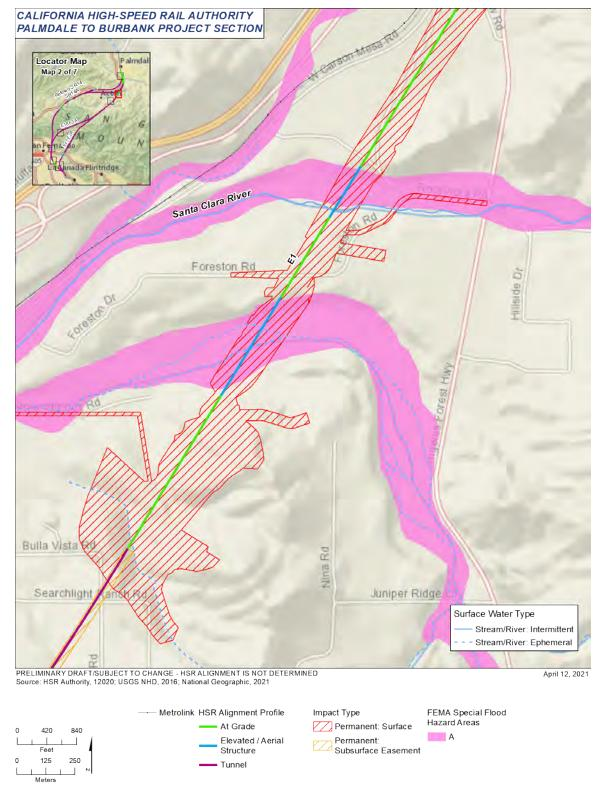


Figure 3.8-A-57 E1 Palmdale/Central Subsections Surface Waters Callout (Map 3 of 4)



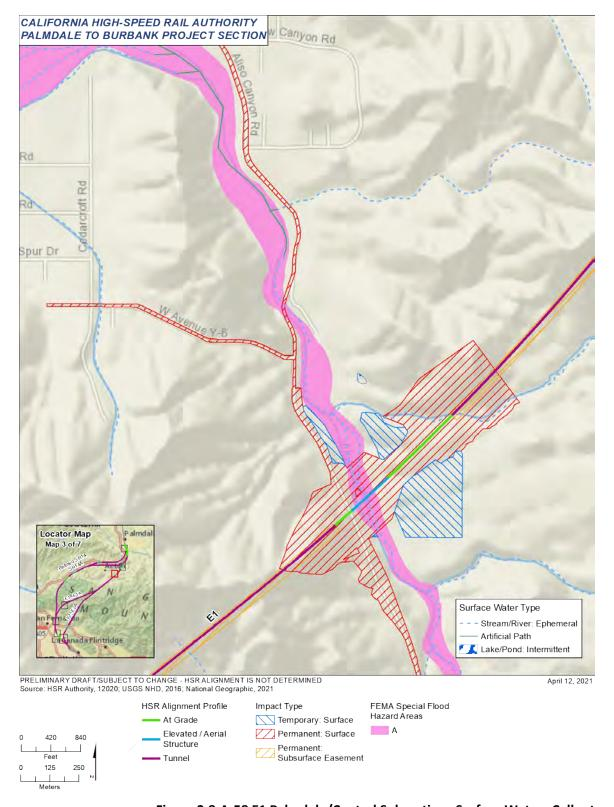


Figure 3.8-A-58 E1 Palmdale/Central Subsections Surface Waters Callout (Map 4 of 4)



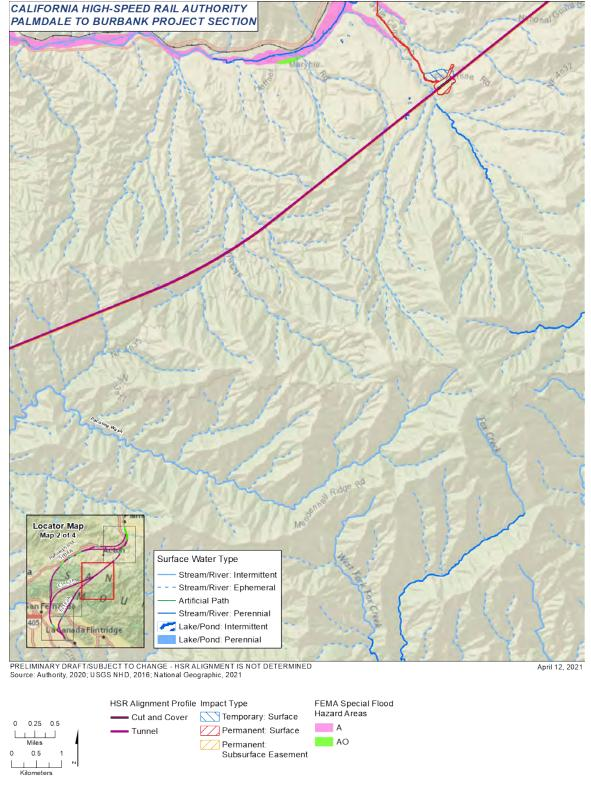


Figure 3.8-A-59 E1 Central Subsection Surface Waters Overview Map



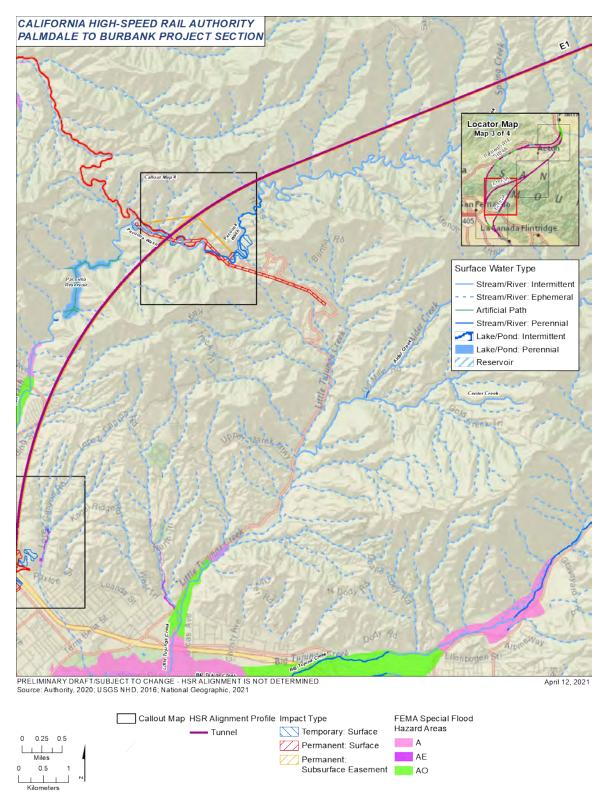


Figure 3.8-A-60 E1 Central Subsection (South) Surface Waters Overview (Map 1 of 3)



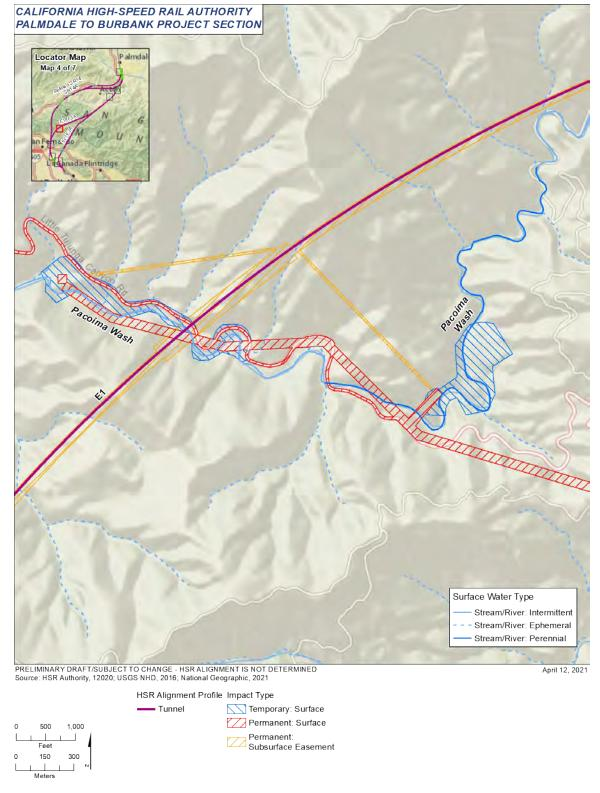


Figure 3.8-A-61 E1 Central Subsection (South) Surface Waters Callout (Map 2 of 3)



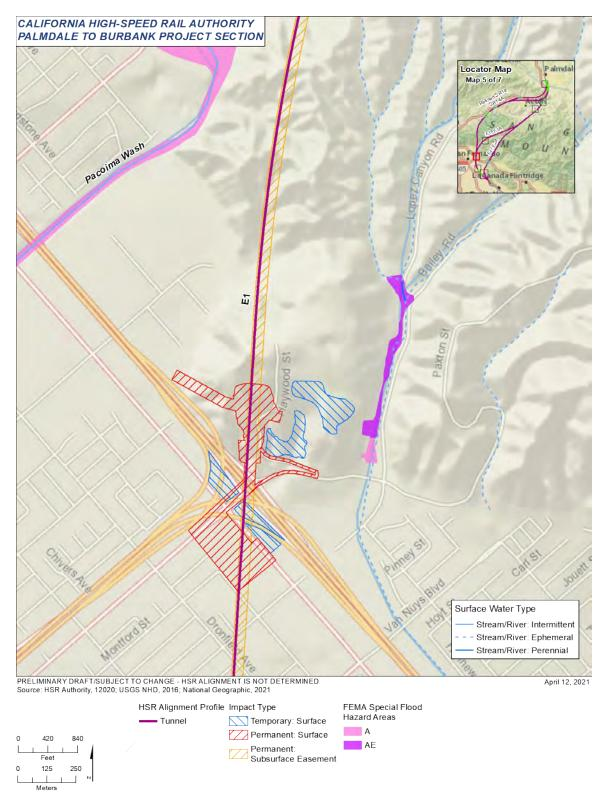


Figure 3.8-A-62 E1 Central Subsection (South) Surface Waters Callout (Map 3 of 3)



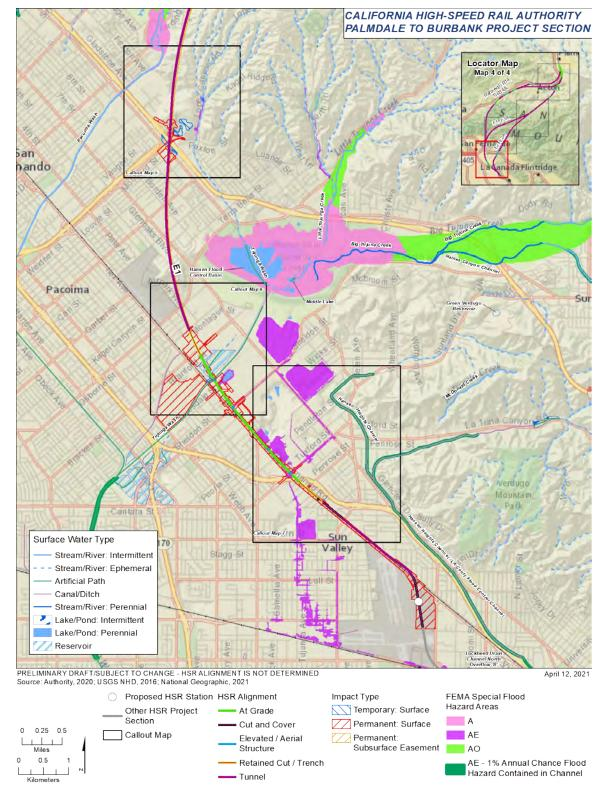


Figure 3.8-A-63 E1 Central/Burbank Subsections Surface Waters Overview (Map 1 of 3)



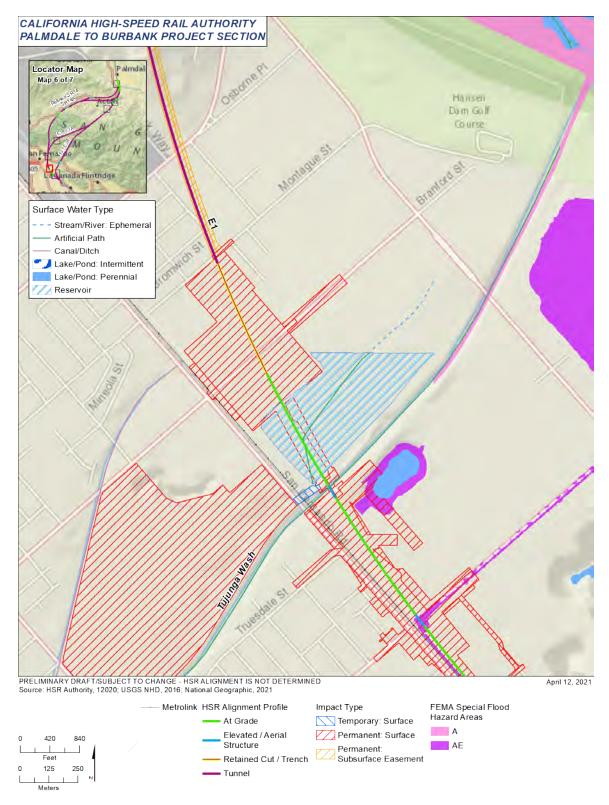


Figure 3.8-A-64 E1 Central/Burbank Subsections Surface Waters Callout (Map 2 of 3)



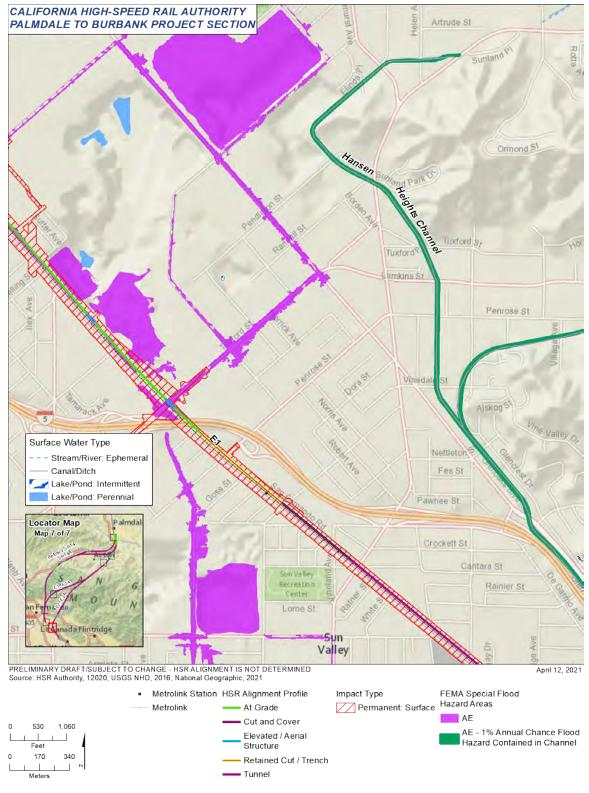


Figure 3.8-A-65 E1 Central/Burbank Subsections Surface Waters Callout (Map 3 of 3)



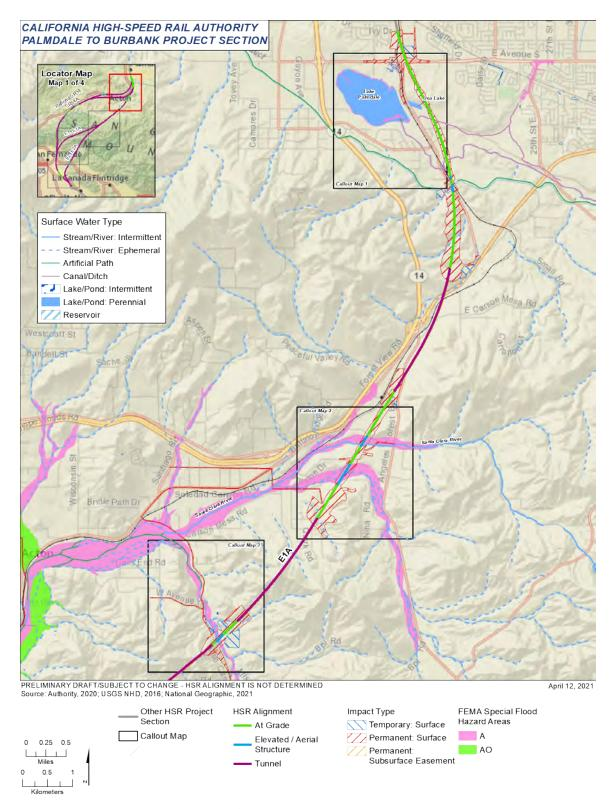


Figure 3.8-A-66 E1A Palmdale/Central Subsections Surface Waters Overview (Map 1 of 4)



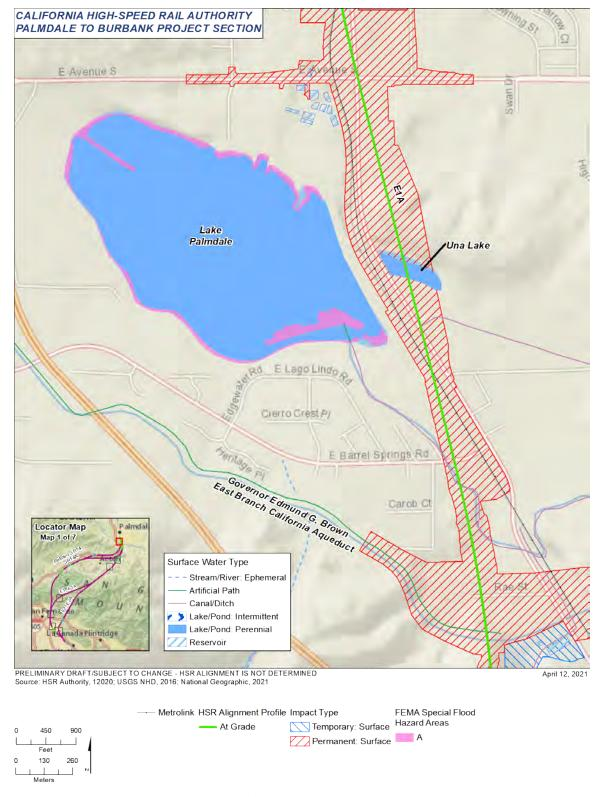


Figure 3.8-A-67 E1A Palmdale/Central Subsections Surface Waters Callout (Map 2 of 4)



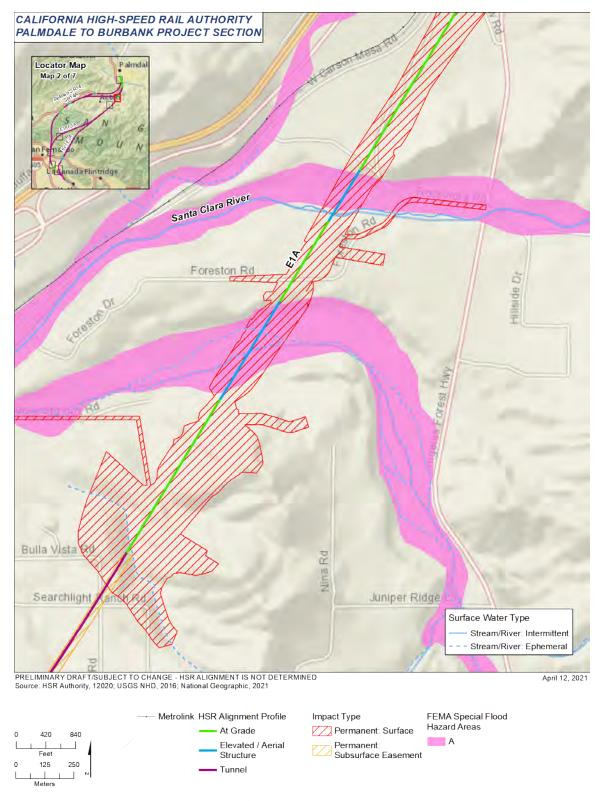


Figure 3.8-A-68 E1A Palmdale/Central Subsections Surface Waters Callout (Map 3 of 4)



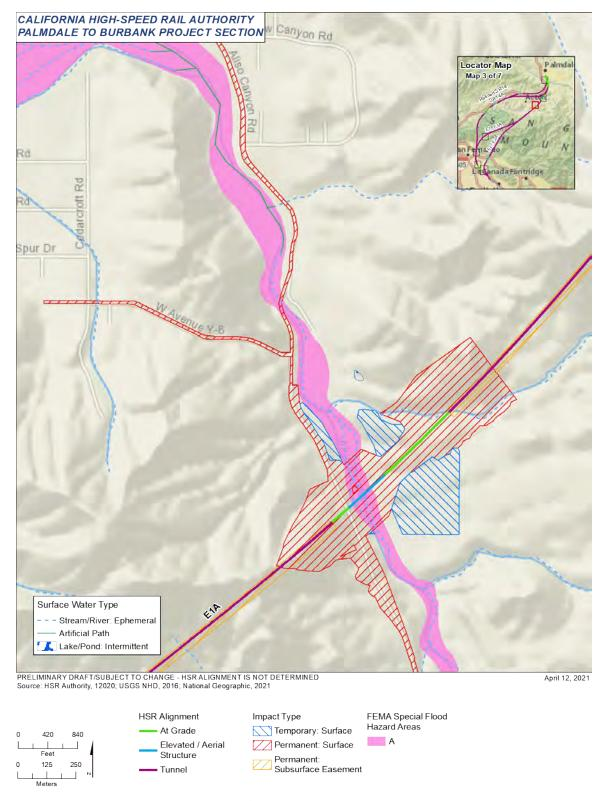


Figure 3.8-A-69 E1A Palmdale/Central Subsections Surface Waters Callout (Map 4 of 4)



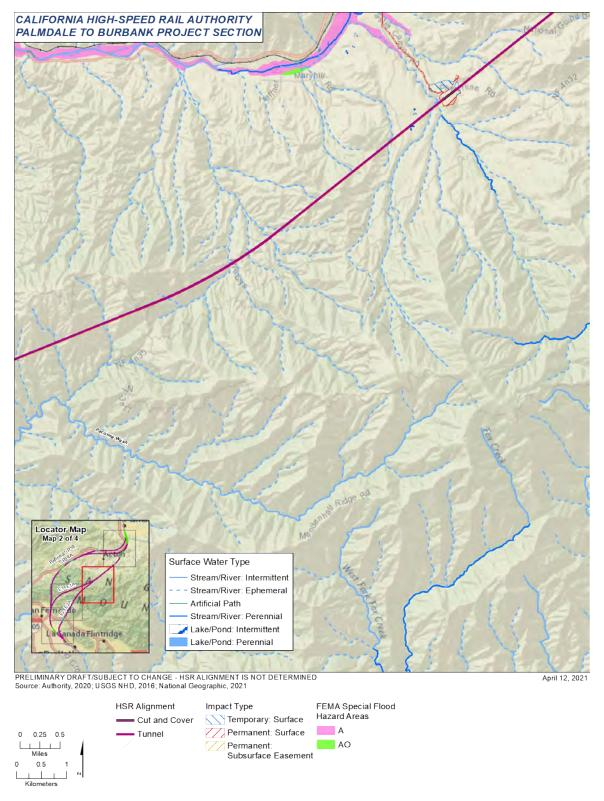


Figure 3.8-A-70 E1A Central Subsection Surface Waters Overview Map



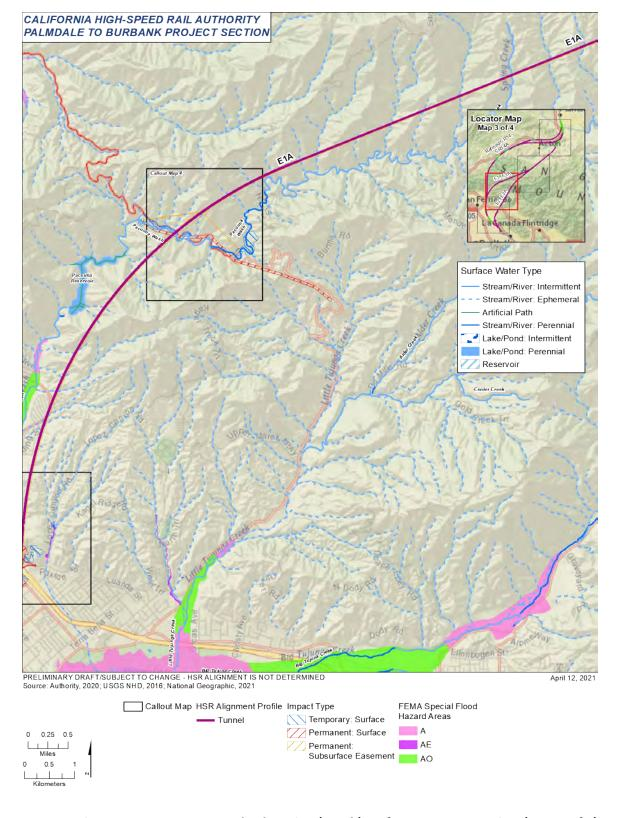


Figure 3.8-A-71 E1A Central Subsection (South) Surface Waters Overview (Map 1 of 3)



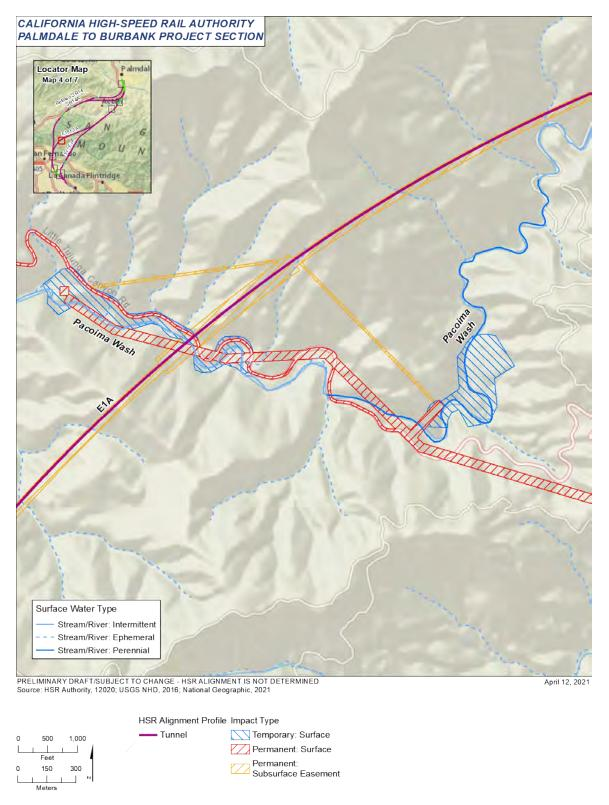


Figure 3.8-A-72 E1A Central Subsection (South) Surface Waters Callout (Map 2 of 3)



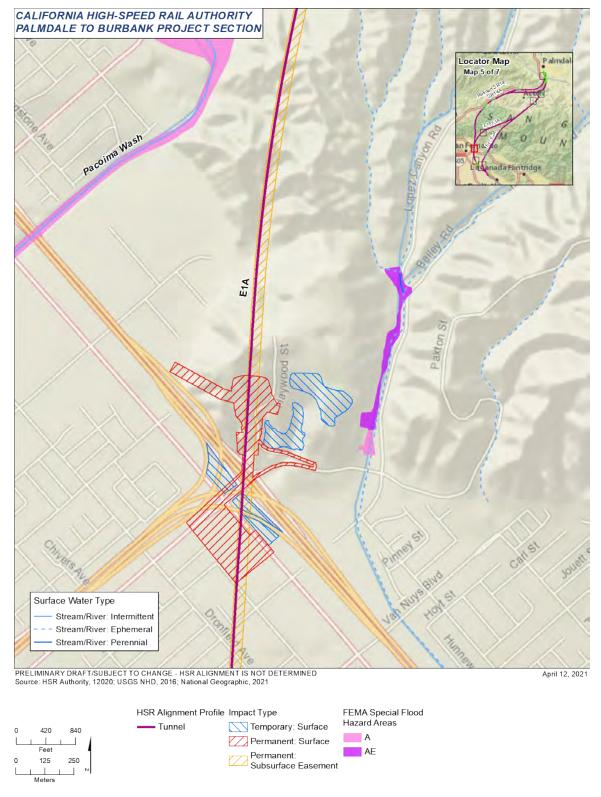


Figure 3.8-A-73 E1A Central Subsection (South) Surface Waters Callout (Map 3 of 3)



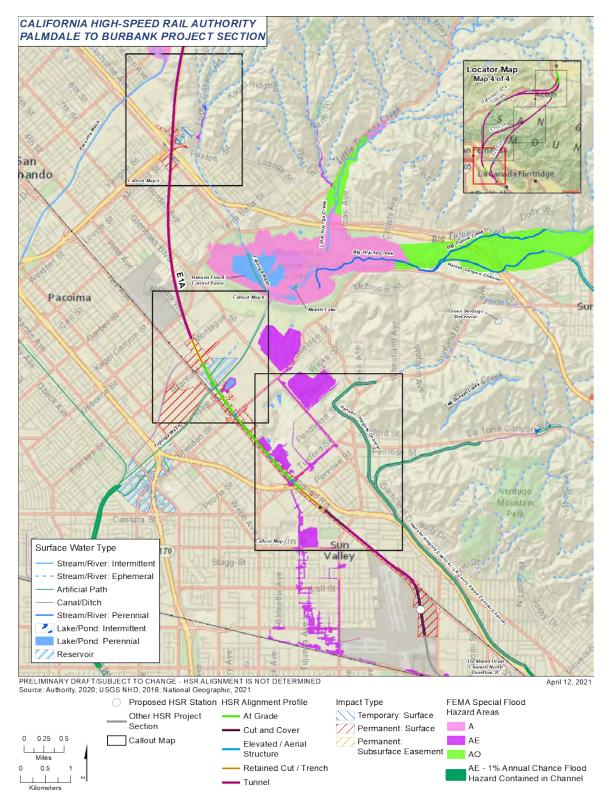


Figure 3.8-A-74 E1A Central/Burbank Subsections Surface Waters Overview (Map 1 of 3)



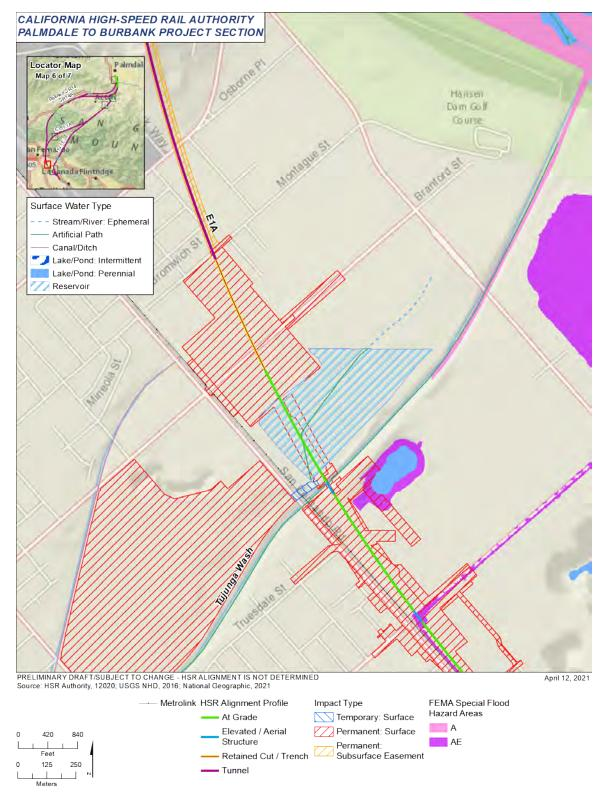


Figure 3.8-A-75 E1A Central Subsection (South) Surface Waters Callout (Map 2 of 3)



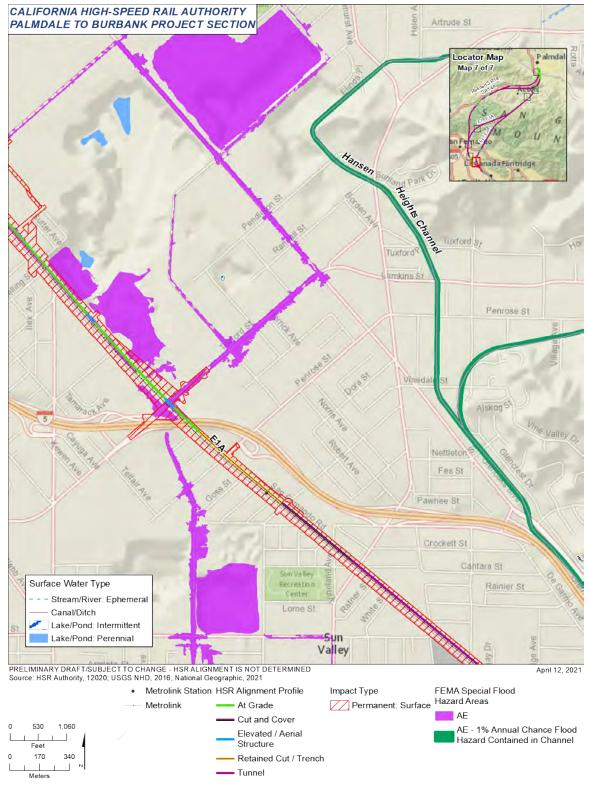


Figure 3.8-A-76 E1A Central Subsection (South) Surface Waters Callout (Map 3 of 3)



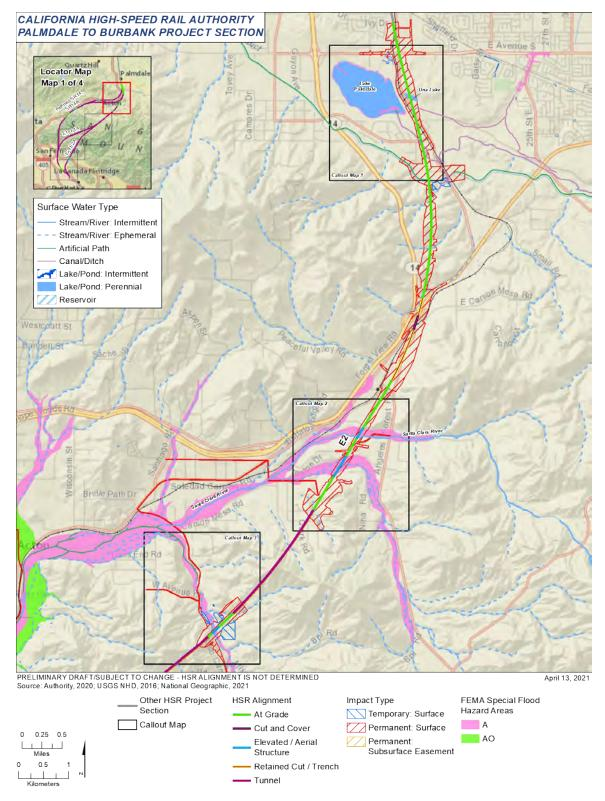


Figure 3.8-A-77 E2 Palmdale/Central Subsections Surface Waters Overview (Map 1 of 4)



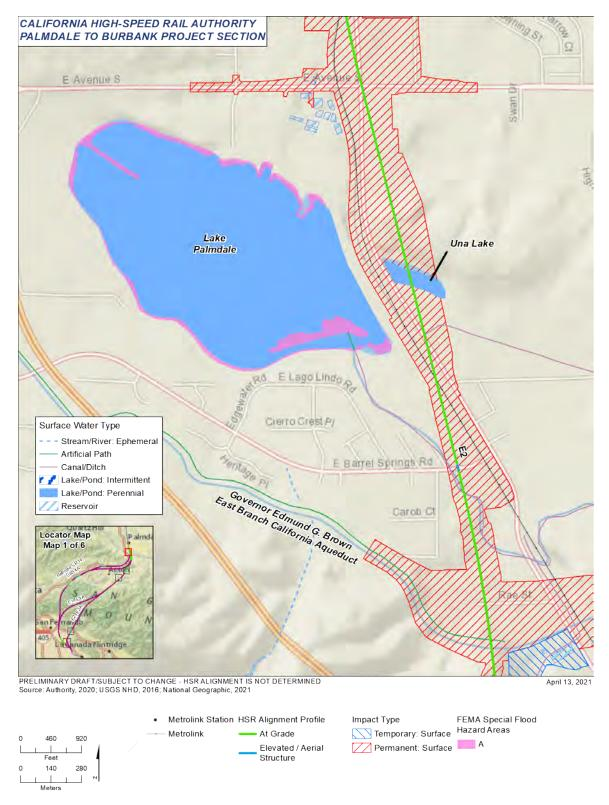


Figure 3.8-A-78 E2 Palmdale/Central Subsections Surface Waters Callout (Map 2 of 4)



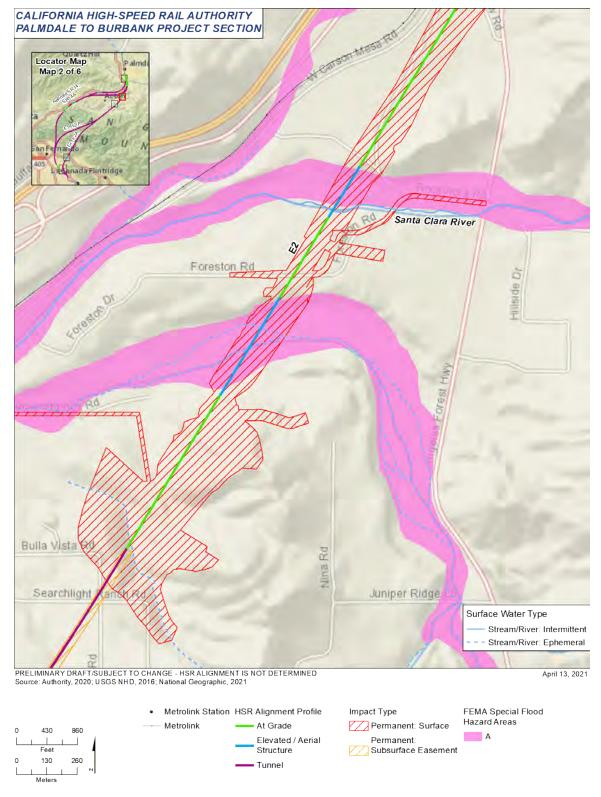


Figure 3.8-A-79 E2 Palmdale/Central Subsections Surface Waters Callout (Map 3 of 4)



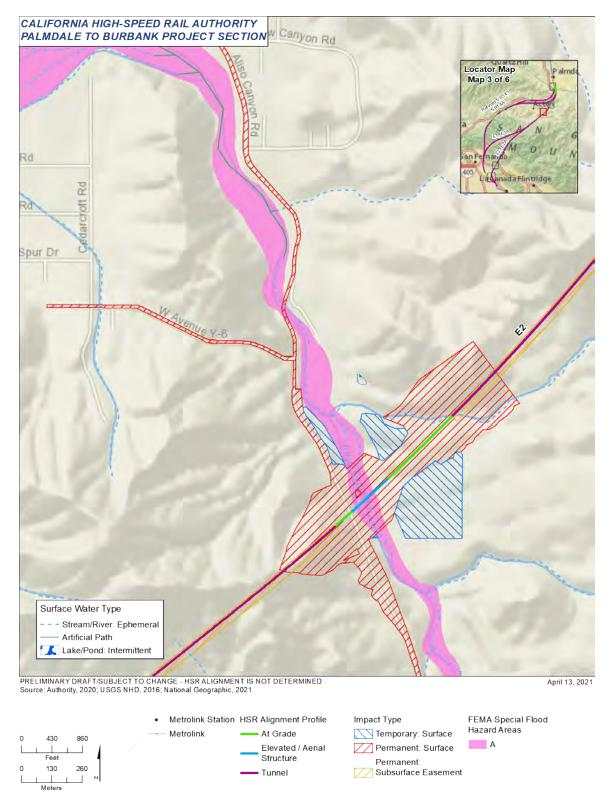


Figure 3.8-A-80 E2 Palmdale/Central Subsections Surface Waters Callout (Map 4 of 4)



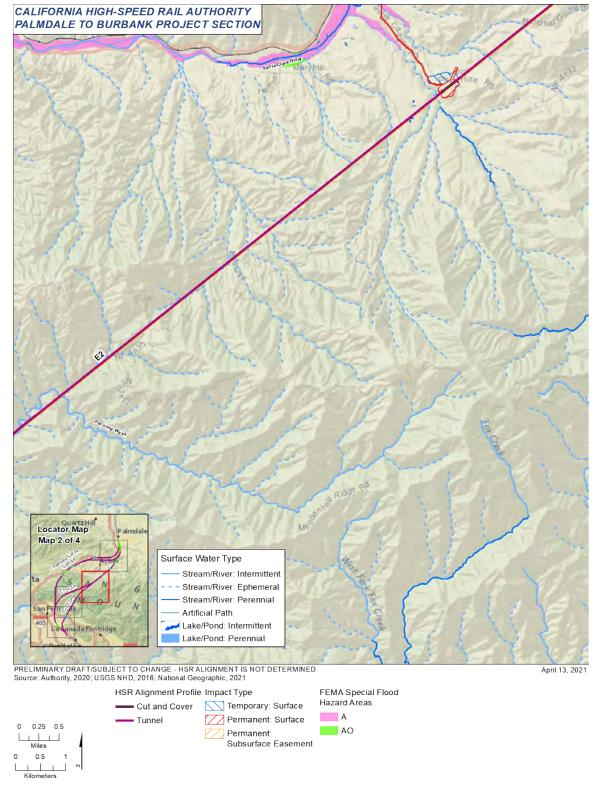


Figure 3.8-A-81 E2 Central Subsection Surface Waters Overview (Map 1 of 1)



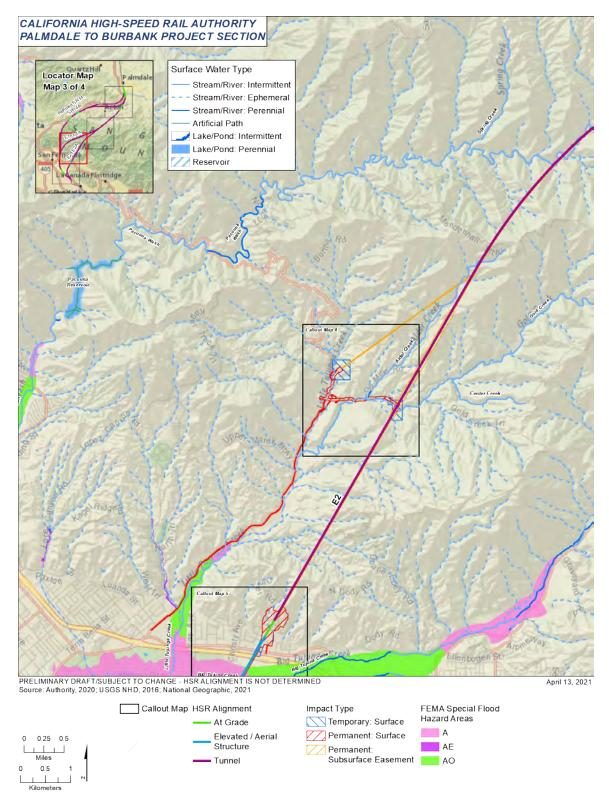


Figure 3.8-A-82 E2 Central Subsection (South) Surface Waters Overview (Map 1 of 3)



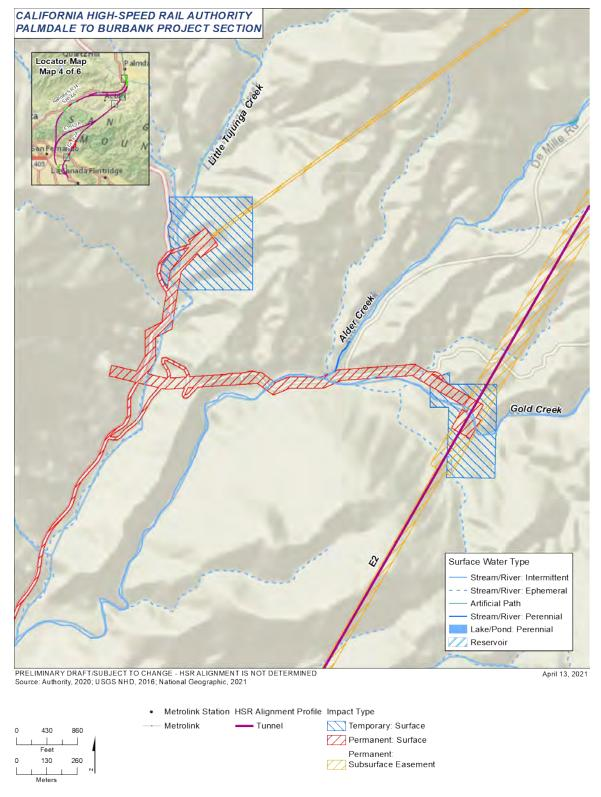


Figure 3.8-A-83 E2 Central Subsection (South) Surface Waters Callout (Map 2 of 3)



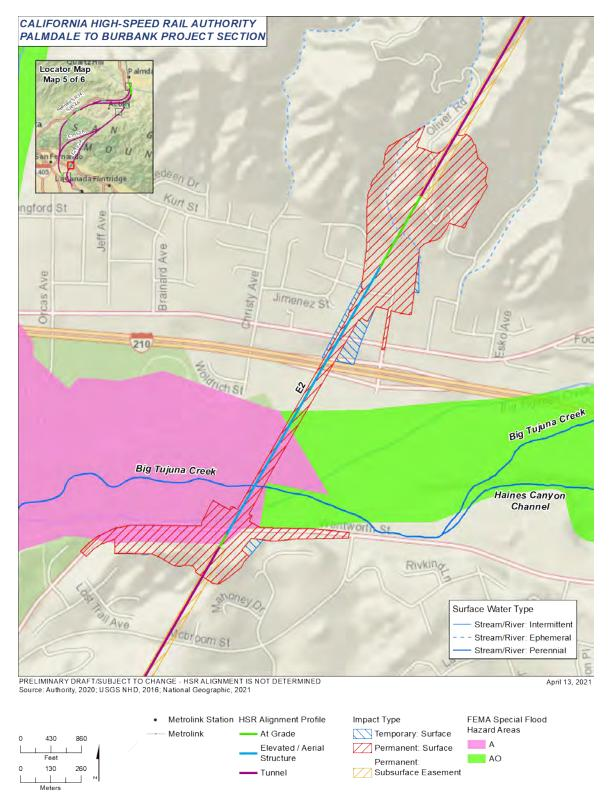


Figure 3.8-A-84 E2 Central Subsection (South) Surface Waters Callout (Map 3 of 3)



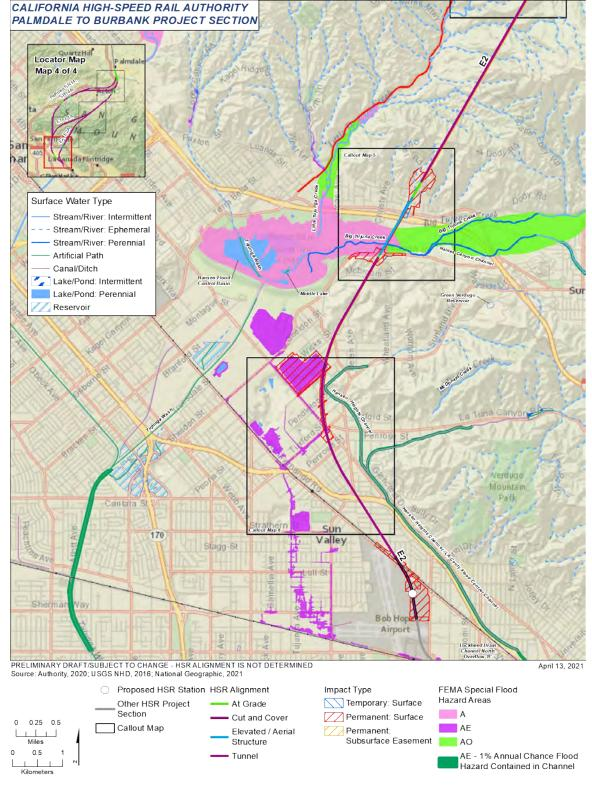


Figure 3.8-A-85 E2 Central/Burbank Subsections Surface Waters Overview (Map 1 of 2)



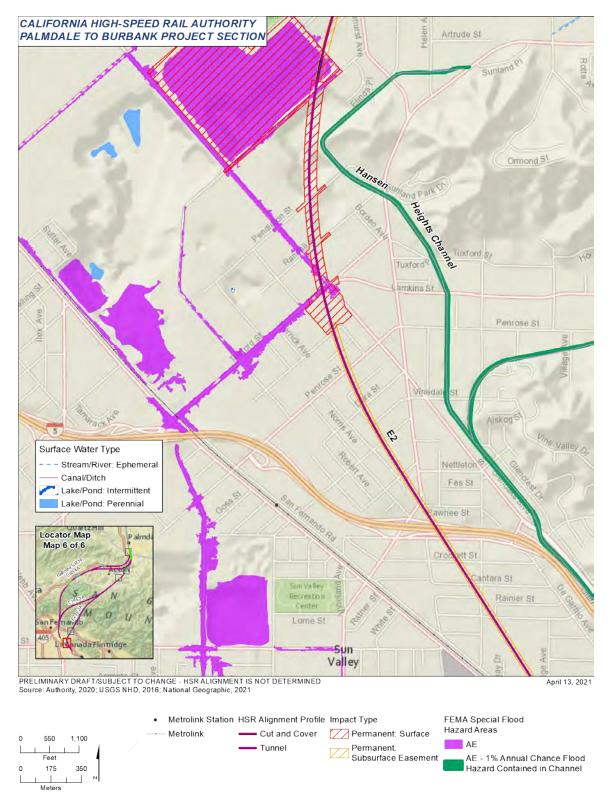


Figure 3.8-A-86 E2 Central/Burbank Subsections Surface Waters Overview (Map 2 of 2)



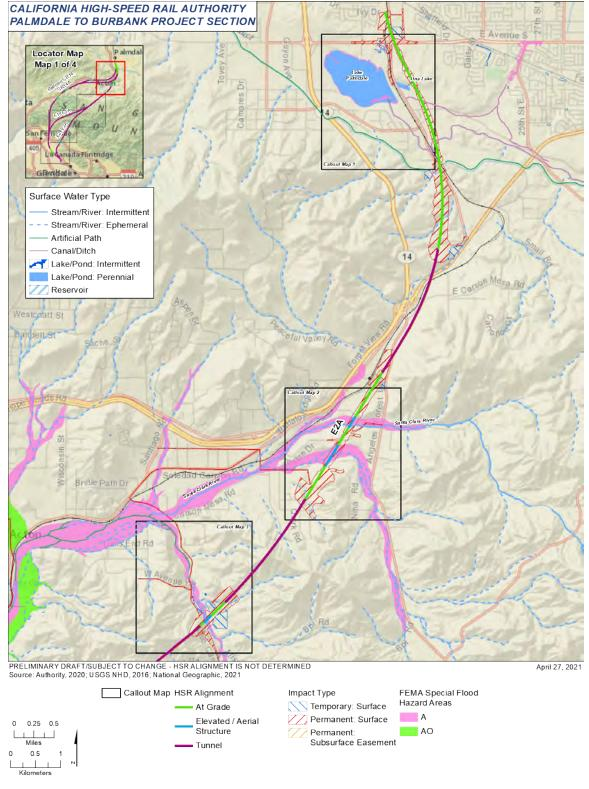


Figure 3.8-A-87 E2A Palmdale/Central Subsections Surface Waters Overview (Map 1 of 4)



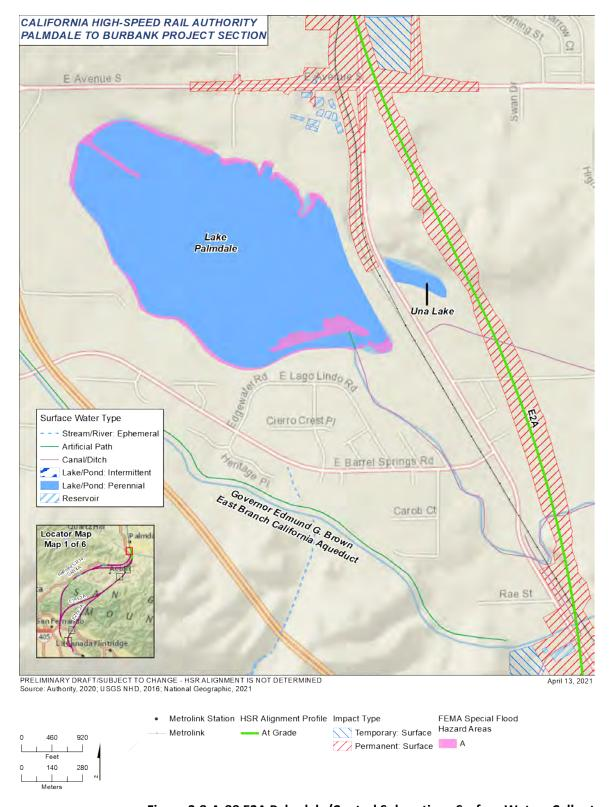


Figure 3.8-A-88 E2A Palmdale/Central Subsections Surface Waters Callout (Map 2 of 4)



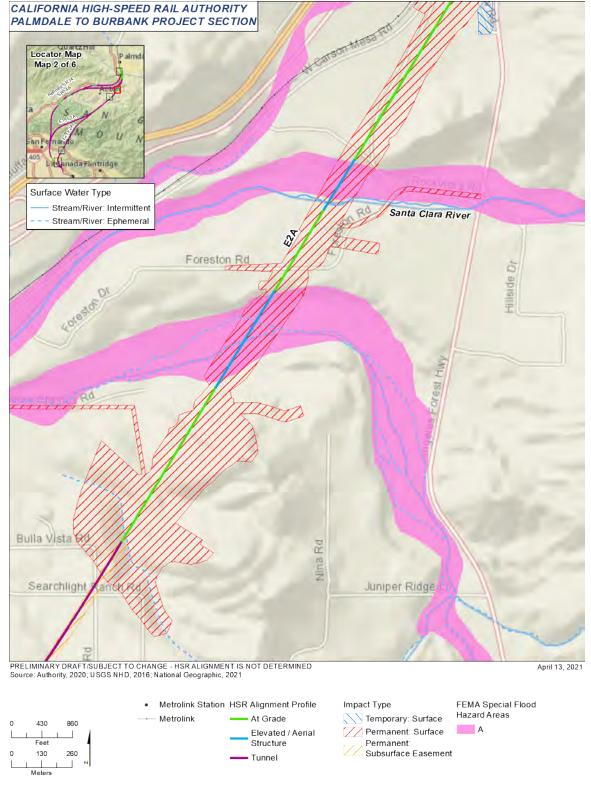


Figure 3.8-A-89 E2A Palmdale/Central Subsections Surface Waters Callout (Map 3 of 4)



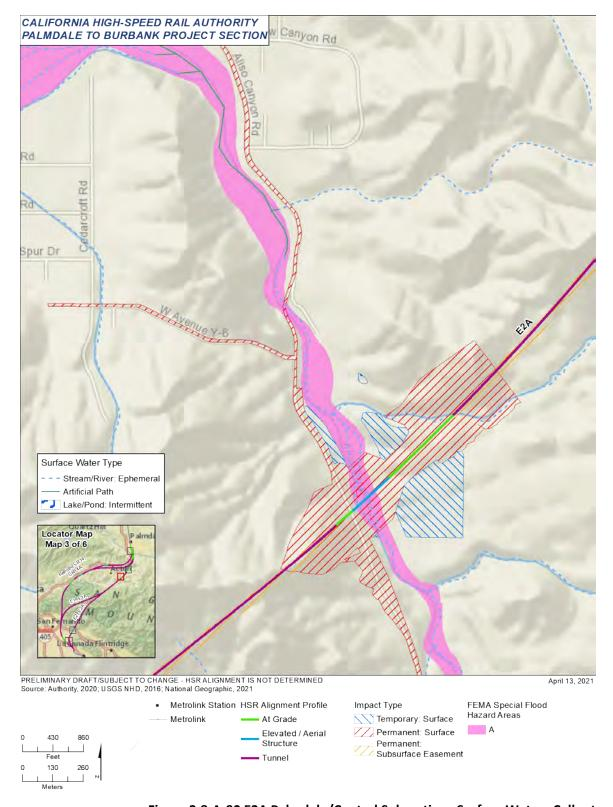


Figure 3.8-A-90 E2A Palmdale/Central Subsections Surface Waters Callout (Map 4 of 4)



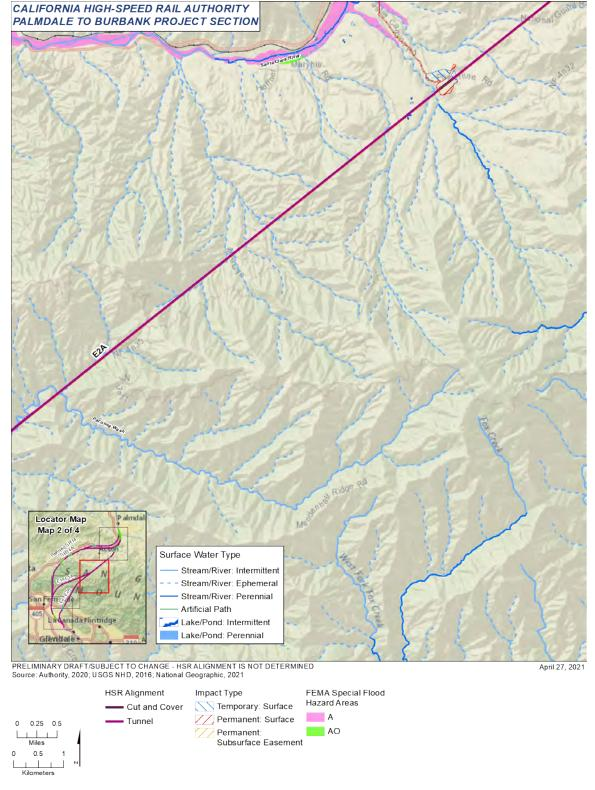


Figure 3.8-A-91 E2A Central Subsection Surface Waters Overview (Map 1 of 1)



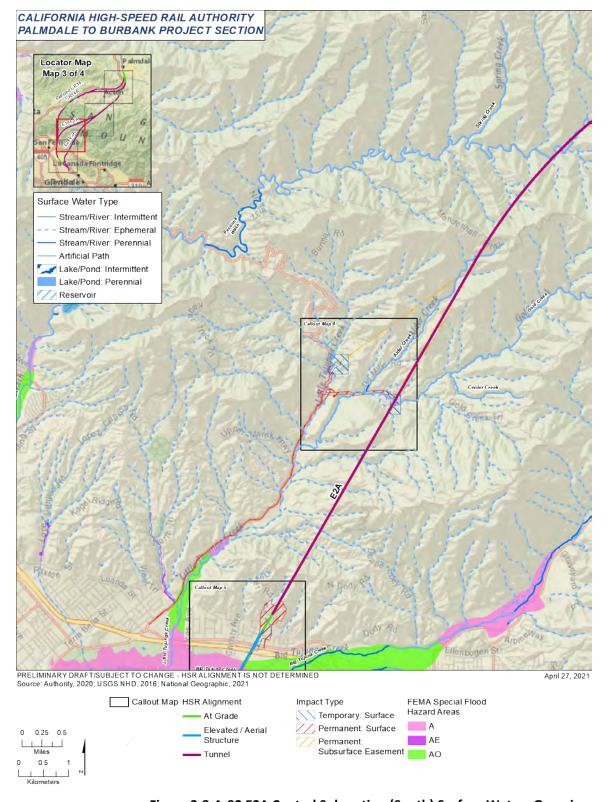


Figure 3.8-A-92 E2A Central Subsection (South) Surface Waters Overview (Map 1 of 3)



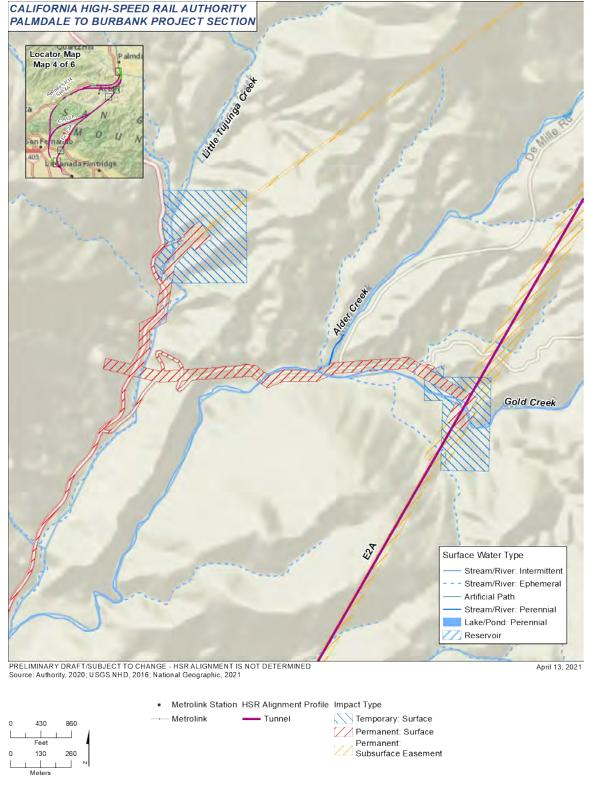


Figure 3.8-A-93 E2A Central Subsection (South) Surface Waters Callout (Map 2 of 3)



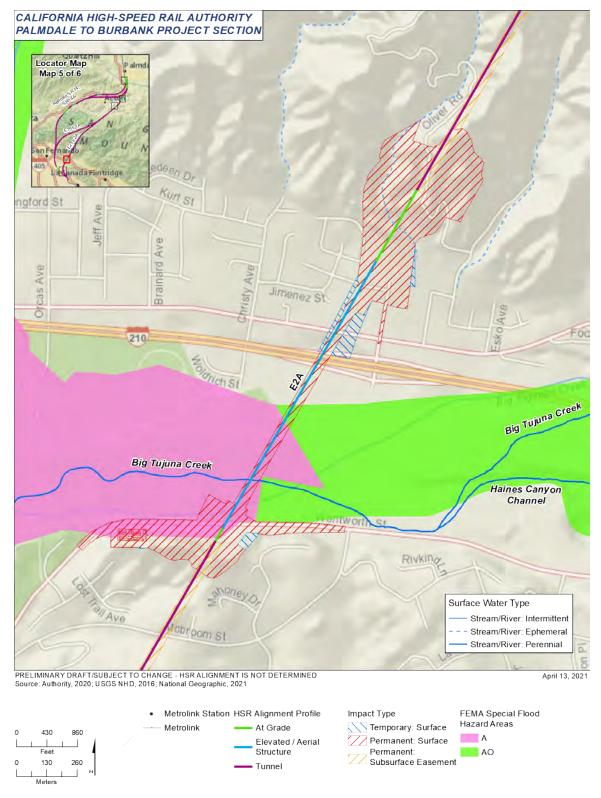


Figure 3.8-A-94 E2A Central Subsection (South) Surface Waters Callout (Map 3 of 3)



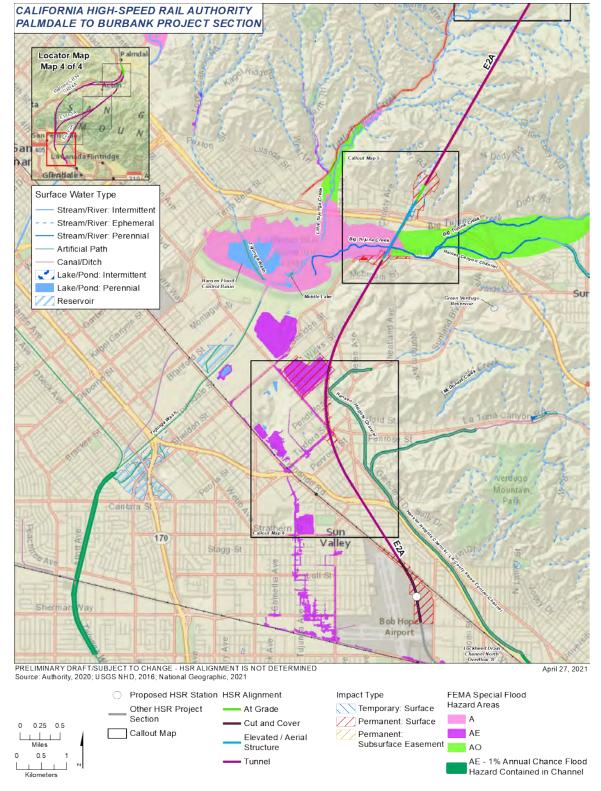


Figure 3.8-A-95 E2A Central/Burbank Subsections Surface Waters Overview (Map 1 of 2)



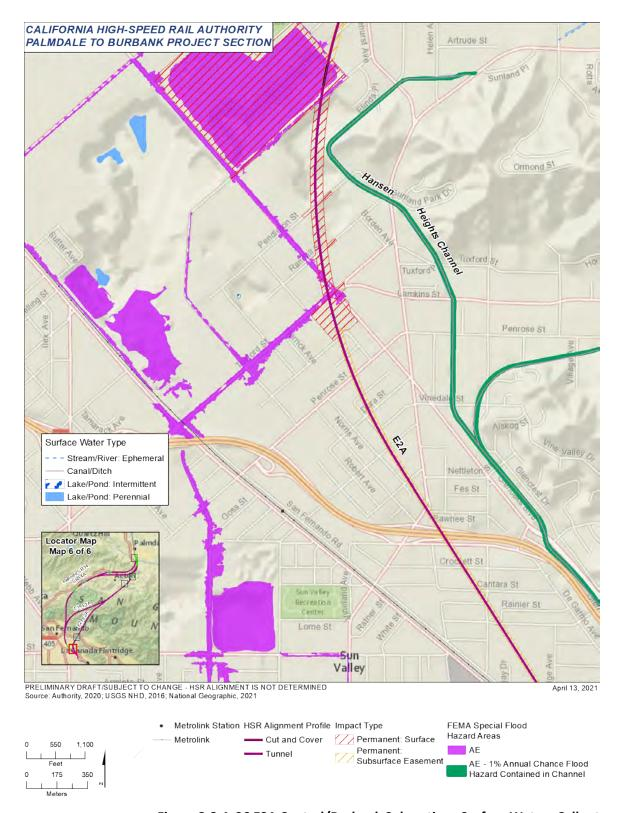


Figure 3.8-A-96 E2A Central/Burbank Subsections Surface Waters Callout (Map 2 of 2)