# Update on San Jose Diridon Integrated Station Concept and Upcoming Northern California Program Milestones

Board of Directors Meeting, Agenda Item 4 Tuesday, June 18, 2019 Sacramento, CA





#### **Cooperative Agreement**

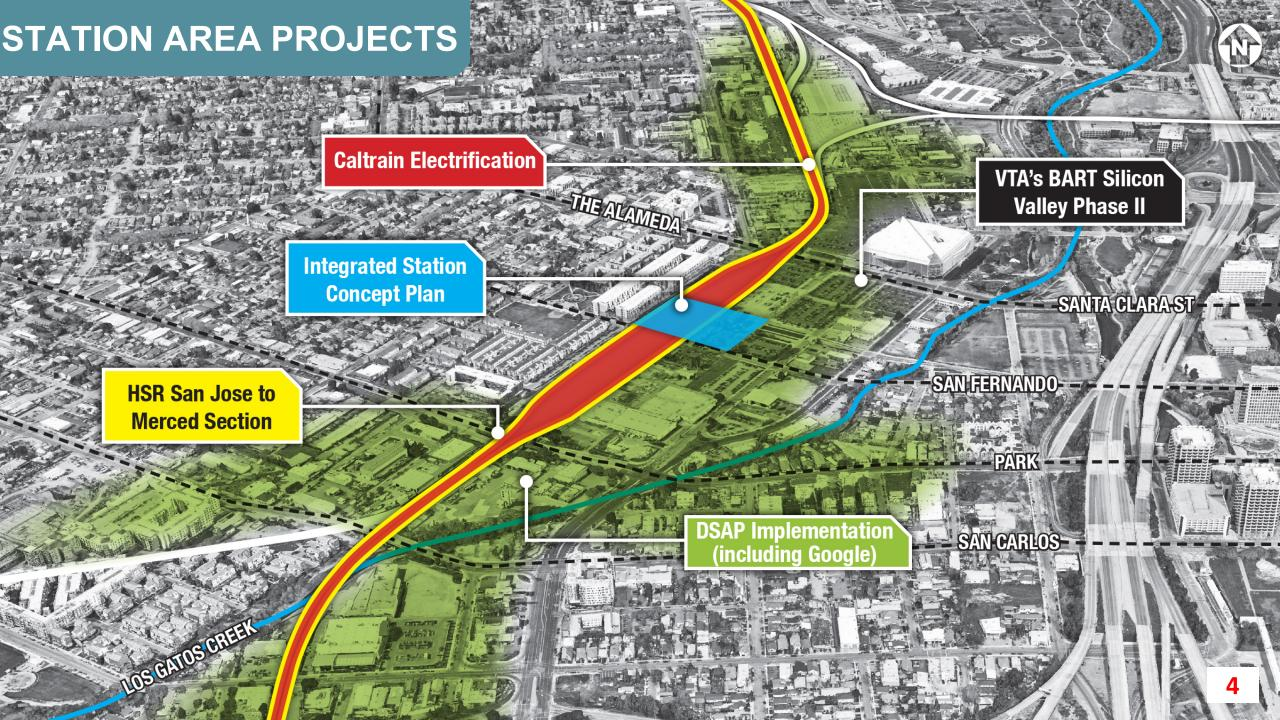
- Work as a cohesive group
- Shared vision for a fresh, bold look
- Co-create an *integrated* project (i.e., tracks, station, development)
- Partner resources & commitments (funding, grants, etc.)
- "You won't get everything you want, but you will get more than you expected!"











#### Philosophy for the Future Station

The vision is to deliver a world-class transportation hub that provides seamless customer experience for movement between transit modes within the station and into the surrounding neighborhoods and Downtown

#### **Key Objectives**



A Multi-modal, Integrated, and Human-centered Station



The Station as Catalyst for the Urban Environment



The Station as a Destination



A Compelling Vision for the Future of the Diridon Station



A Futureproof, Flexible, Adaptive, and Innovative Station



**Partnership Organization** 



Internal & External Stakeholder



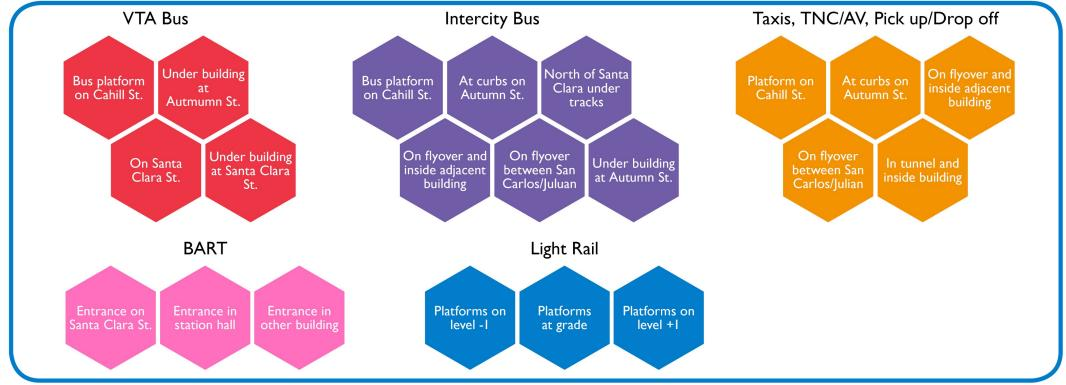
**Funding Objectives and Risk Management** 

#### MIXING AND MATCHING

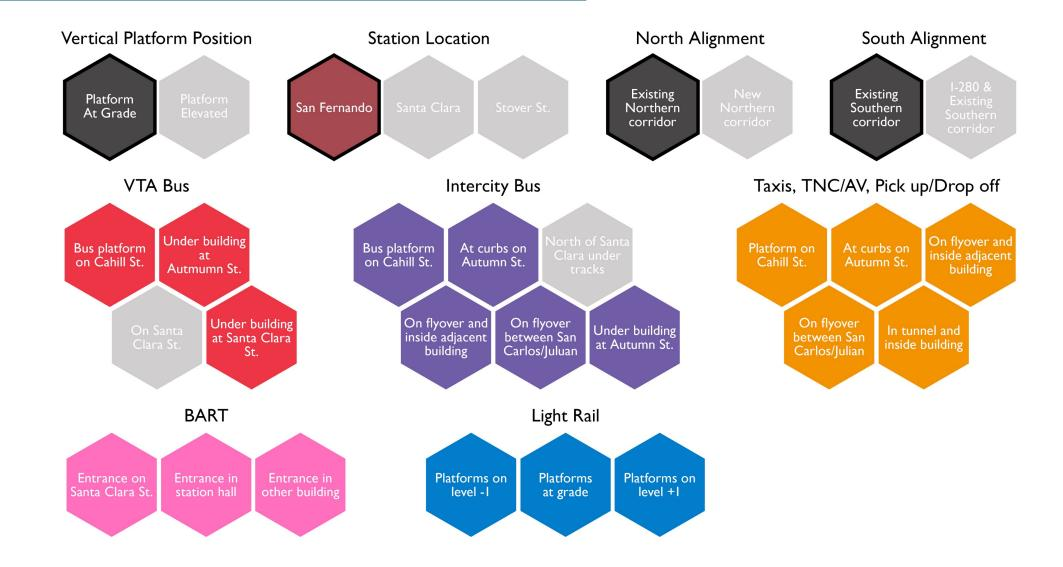




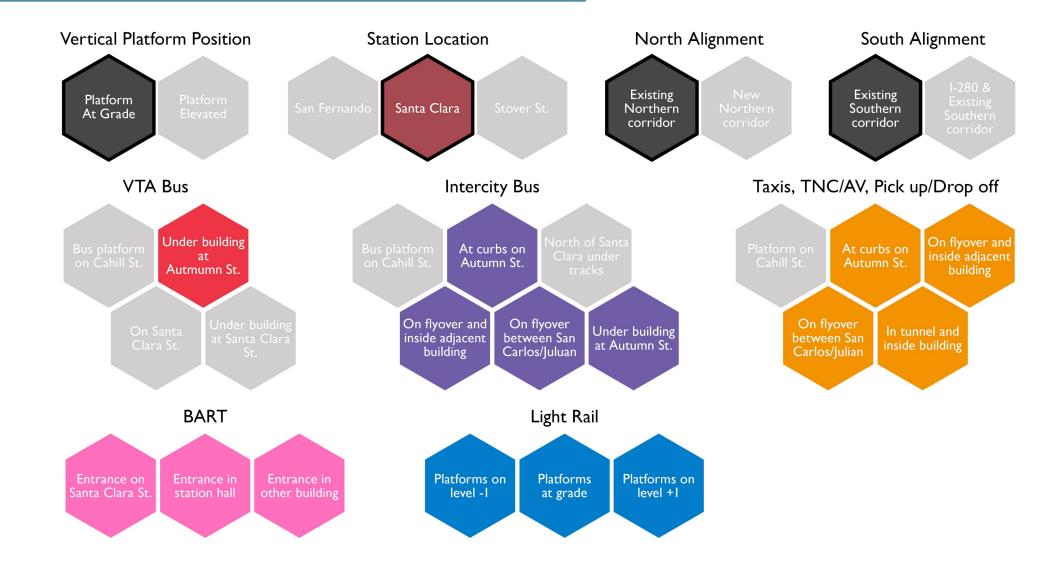




## MIXING AND MATCHING HOW IT WORKS: STATION + BUS

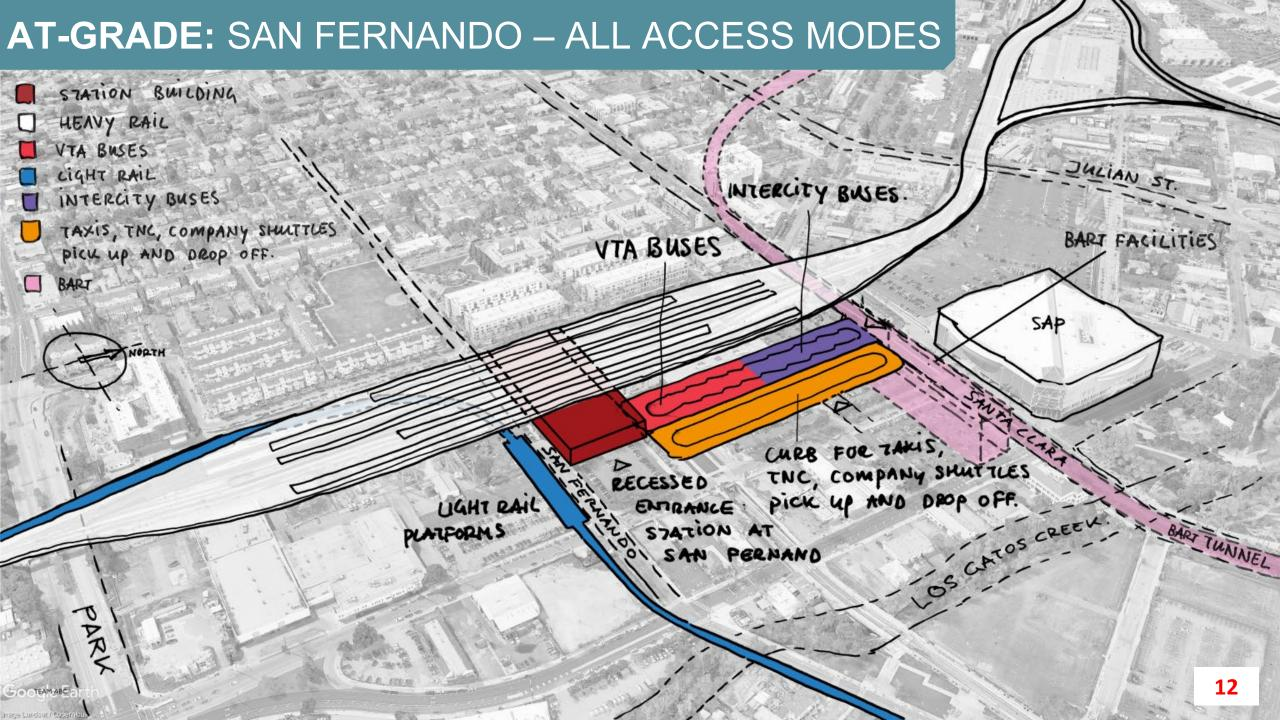


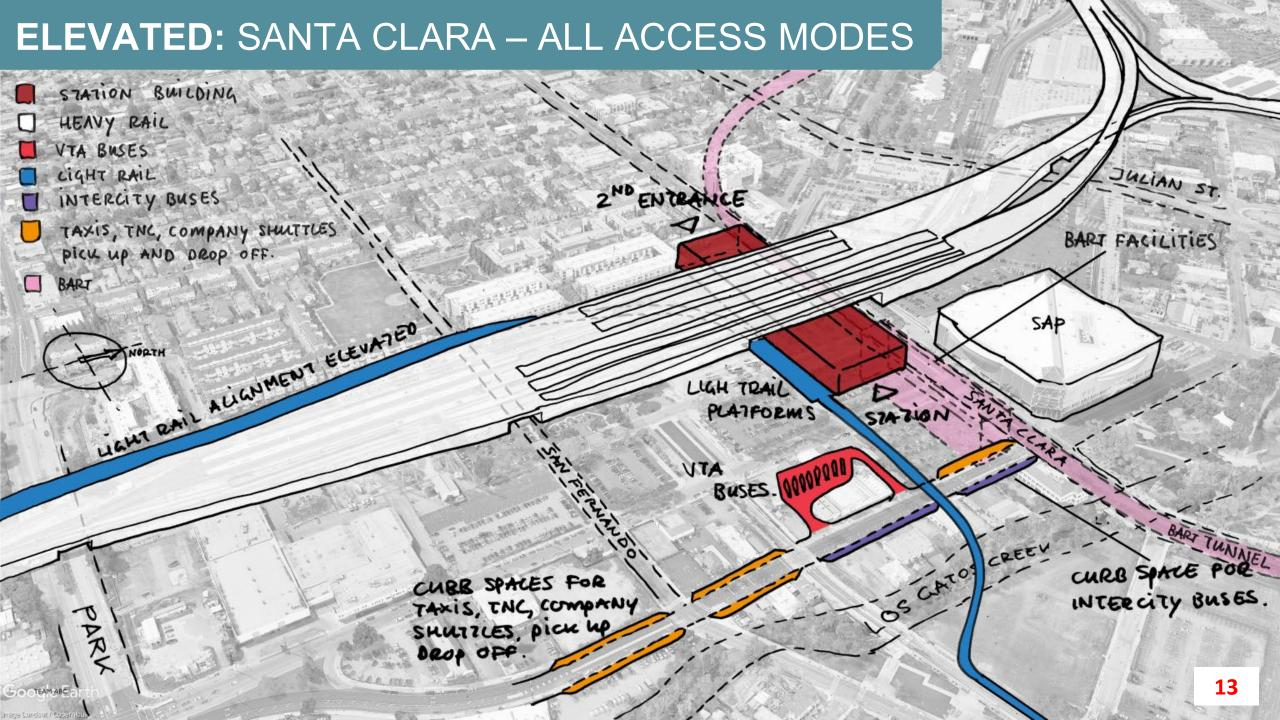
## MIXING AND MATCHING HOW IT WORKS: STATION + BUS

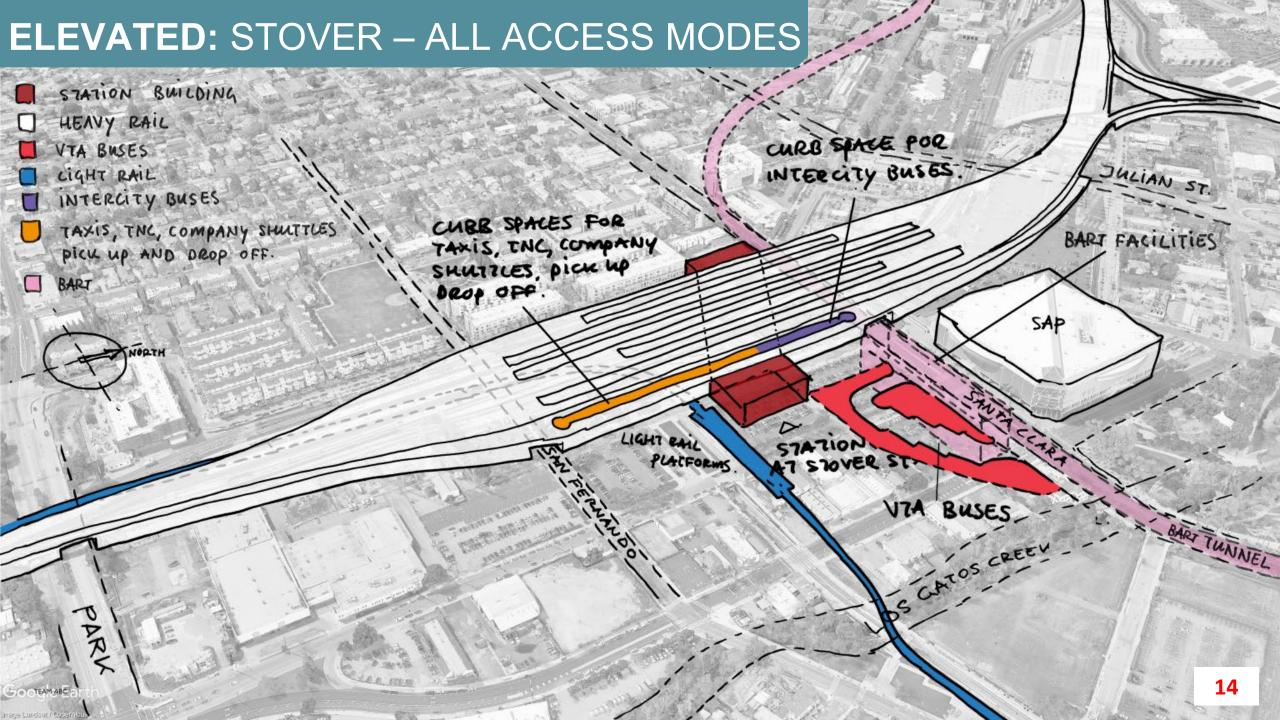




#### **3 LAYOUTS UNDER EVALUATION**







#### **Comparing Layouts**

	Layout 1: San Fernando St.	Layout 2: Santa Clara St.	Layout 3: Stover St.	
<b>Vertical Platform Position</b>	At Grade	Elevated	Elevated	
North Alignment	Existing corridor	Northern corridor	Northern corridor	
South Alignment	Existing corridor	I-280 & existing	Existing corridor	
Concourse	In tunnel	At grade	At grade	
City Bus		Under building at Autumn St.	Under tracks and building at W Santa Clara St.	
Intercity buses	On platforms		On flyover in between San Carlos / Julian	
Taxis	on Cahill St.	At curbs on Autumn St		
TNC and AV				
Pick up/drop off				

#### **Next Steps: Layout Optimization**

- Partner agencies evaluate layouts
- Incorporate public input into mixing and matching
- Identify opportunities for mixing and matching
- Develop Draft Vision
- Seek additional public feedback
- Present to the Partner Agency Policy boards

# UPCOMING NORTHERN CALIFORNIA MILESTONES

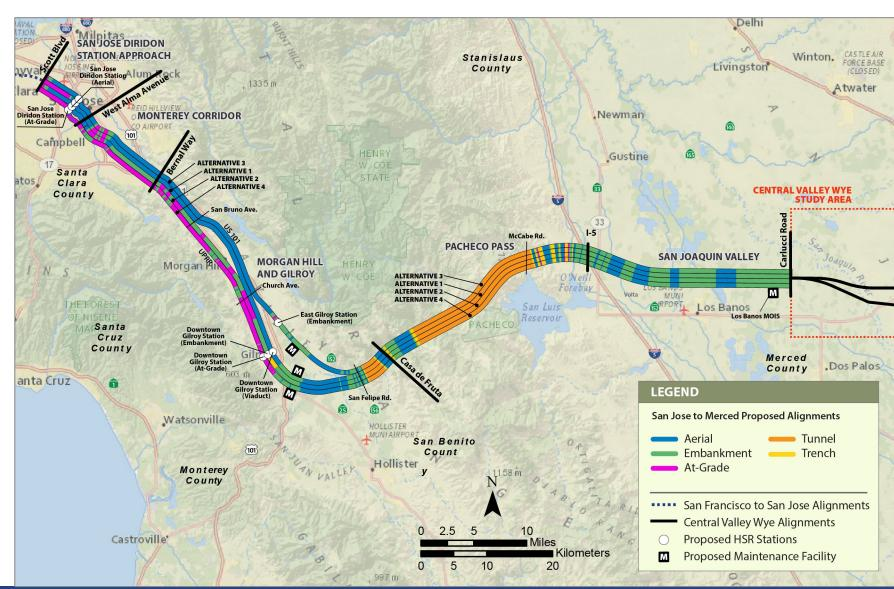


#### PROGRAM DEVELOPMENT AND STATUS

Project	1970's-1990's	1999-2005	2003-09, 2010-15	2000–04, 2015	2010 – 2018
Transbay Terminal	Conceptual Planning	Program Planning	Project Planning	EIR/EIS	Construction
	1999 - 2004	2002-2004	2004-2008	2009 – 2015	2017 – 2022
Caltrain Electrification	Conceptual Planning	Program Planning	Project Planning	EIR/EIS	Construction
	1984 – 2000	2000 – 2012	2009-12, 2016-18	2004-11, 2016-18	2020 – 2024
BART Extension to San  Jose	Conceptual Planning	Program Planning	Project Planning	EIR/EIS	Construction
	1980s – 1996	1996 – 2005	2005 – 2009	2009 – 2020	
Introduction of High-	Conceptual	Program Planning	Duciost Dlanning	FID /FIC	Canadanasian
Speed Rail	Planning	Program Planning	Project Planning	EIR/EIS	Construction
Speed Rail	Planning 2018 – 2019	Frogram Flamling	Project Flaming	EIR/EIS	Construction
Speed Rail  Caltrain Business Plan		Program Planning	Project Planning	EIR/EIS  EIR/EIS	Construction
	2018 – 2019				

#### SAN JOSE TO MERCED ALTERNATIVES

- San Jose to Merced Project Section
- 4 end-to-end alternatives
- Some alternatives are the same for a part of the route



#### SAN JOSE DIRIDON STATION APPROACH

- Alternative 1
- » Short Viaduct to I-880
- » Aerial Diridon Station
- Alternatives 2 and 3
- » Long Viaduct to Scott Blvd.
- » Aerial Diridon Station
- Alternative 4
  - » At-grade alignment predominantly in existing railroad right-of-way
  - » At-grade Diridon Station



#### STATE'S PREFERRED ALTERNATIVE



#### NORTHERN CALIFORNIA MILESTONES AND DISC TIMELINE

