

12 REFERENCES/SOURCES USED IN DOCUMENT PREPARATION

12.1 General

Federal and state legislation, executive orders, agencies, and local codes and regulations are listed in the body of the document following their first use in each chapter (e.g., Department of Transportation Act of 1966 (U.S. Code, Title 49, § 1653(f)). These public documents are not included in this section but can easily be found online. Following is a list of agency codes, regulations, bills, and orders, and their abbreviations (as used in this environmental impact report/environmental impact statement (EIR/EIS):

- California Assembly Bill (AB)
- California Code of Regulations (Cal. Code Regs.)
- California Executive Order (EO)
- California Fish and Game Code (Cal. Fish and Game Code)
- California Government Code
- California Health and Safety Code (Cal. Health and Safety Code)
- California Public Resources Code (Cal. Public Res. Code)
- California Senate Bill (SB)
- California Water Code (Cal. Water Code)
- Code of Federal Regulations (C.F.R.)
- Federal Register (Fed. Reg.)
- U.S. Presidential Executive Order (USEO)
- United States Code (U.S.C.)

12.2 References/Sources by Chapter

The references identified in the EIR/EIS are listed below.

Statement. Sacramento, CA. October 2019.

Executive Summary

- California Department of Finance. 2014. Population Projections by Race/Ethnicity for California and Its Counties 2010–2060. Sacramento, CA. December 2014.
- California Department of Transportation. 2013. *Draft California State Rail Plan 2013*. Sacramento, CA. February 2013.

California High-Speed Rail Authority (Authority). 2018. Fresno to Bakersfield Section Final

- Supplemental Environmental Impact Report. Sacramento, CA. October 2018.
 ——. 2019a. Design Options Screening Report for the César E. Chávez/Nuestra Señora Reina de la Paz National Historic Landmark.
 ——. 2019b. Addendum to the Design Options Screening Report for the César E. Chávez/Nuestra Señora Reina de la Paz National Historic Landmark.
 ——. 2019c. Fresno to Bakersfield Section Final Supplemental Environmental Impact
- California High-Speed Rail Authority and Federal Railroad Administration (Authority and FRA). 2005. Final Program Environmental Impact Report/Environmental Impact Statement (EIR/EIS) for the Proposed California High-Speed Train System. Vol. 1, Report. Sacramento, CA, and Washington, D.C. August 2005. www.hsr.ca.gov/Programs/Environmental Planning/EIR EIS/Vol1.html (accessed January 16, 2017).
- ——. 2008. Bay Area to Central Valley HST Program Environmental Impact Report/ Environmental Impact Study. May 2008.
- ———. 2012. Bay Area to Central Valley High-Speed Train Partially Revised Final Program Environmental Impact Report (EIR). Sacramento, CA. April 2012.

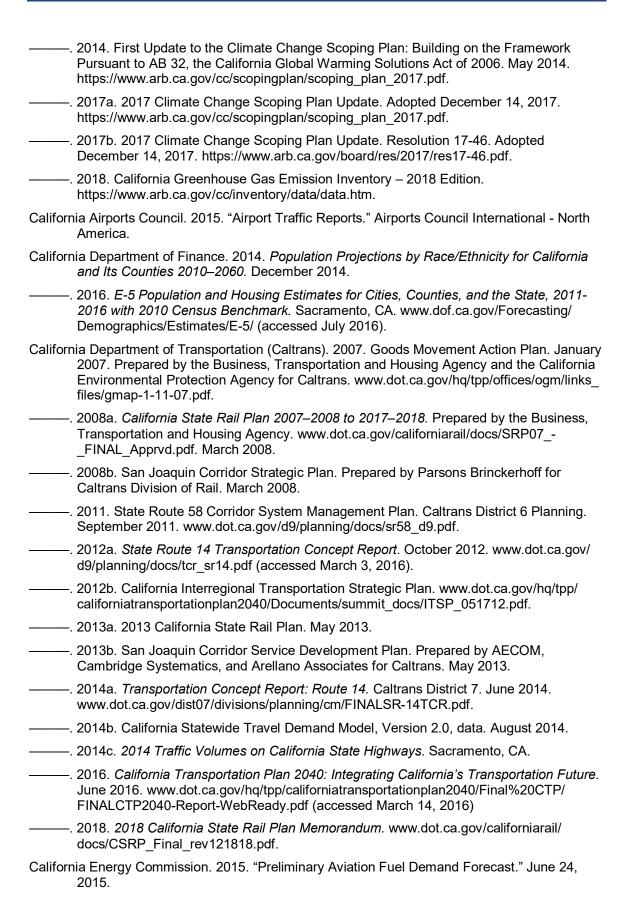


- ——. 2017. Fresno to Bakersfield Section Draft Supplemental Environmental Impact Report/Environmental Impact Statement (EIR/EIS). Sacramento, CA and Washington, D.C. November 2017.
- ———. 2018. Avoidance and Minimization Options Screening Memorandum for the César E. Chávez/Nuestra Señora Reina de la Paz National Historic Landmark.
- Cambridge Systematics, Inc. 2007. Economic Growth Effects Analysis for the Bay Area to Central Valley Program-Level Environmental Impact Report and Tier 1 Environmental Impact Statement. Prepared for the California High-Speed Rail Authority with Economic Development Research Group. Oakland, CA. July 2007.
- City of Bakersfield and County of Kern. 2016. Metropolitan Bakersfield General Plan. Bakersfield, CA. Bakersfield, CA. Originally adopted 2002. Amended January 20, 2016 (Safety Element and revision to Land Use Element).
- City of Lancaster. 2009. *City of Lancaster General Plan 2030.* Development Services Department. Lancaster, CA. July 14, 2009.
- City of Palmdale. 1993. *Palmdale General Plan.* Development Services Department. Palmdale, CA. January 25, 1993.
- City of Tehachapi. 2012. *City of Tehachapi General Plan.* Development Services Department. Tehachapi, CA. January 2012.
- County of Kern. 2007. *Metropolitan Bakersfield General Plan (Unincorporated Planning Area).*Bakersfield, CA. December 11, 2007.
- County of Los Angeles. 2015. Los Angeles County General Plan 2035. Los Angeles County Department of Regional Planning. Los Angeles, CA. October 6, 2015.
- Kern Council of Governments (Kern COG). 2014. Regional Transportation Plan/Sustainable Communities Strategy. Bakersfield, CA. June 19, 2014.
- Simon, Rick, California High-Speed Rail Authority. Email correspondence with Steven Landolt, TY Lin, regarding Refined CCNM Design Option costs. February 5, 2020.
- Southern California Association of Governments (SCAG). 2016. The 2016–2040 Regional Transportation Plan/Sustainable Communities Strategy. Diamond Bar, CA. April 2016.
- U.S. Department of Transportation. 2014. Record of Decision California High-Speed Train Fresno to Bakersfield Section. Washington, D.C. June 27, 2014.

Chapter 1: Project Purpose, Need, and Objectives

- Amtrak. 2016. Amtrak San Joaquins Add A Daily Round Trip. https://media.amtrak.com/2016/06/amtrak-san-joaquins-add-a-daily-round-trip/ (accessed March 18, 2019).
- Bankert, Adrienne. 2015. "10-mile Stretch of Cars Stuck on SR-58 in Tehachapi." ABC7 Los Angeles. October 16, 2015. https://abc7.com/weather/10-mile-stretch-of-cars-stuck-on-sr-58-in-tehachapi/1036201/ (accessed May 17, 2016).
- Bertaut, Carol, and Laurie Pounder. 2009. "The Financial Crisis and U.S. Cross-Border Financial Flows." *Federal Reserve Bulletin*. November 2009. A147–A167. www.federalreserve.gov/pubs/bulletin/2009/pdf/bulletin article november 2009a1.pdf (accessed August 4, 2014).
- Bureau of Transportation Statistics (BTS). No date. *Insurance Institute for Highway Safety, Highway Loss Data Institute: State by State Fatal Crash Totals 2014.*
- California Air Resources Board (CARB). 2008. Climate Change Scoping Plan: A Framework for Change. Pursuant to AB 32, the California Global Warming Solutions Act of 2006. December 2008. https://www.arb.ca.gov/cc/scopingplan/document/adopted_scoping_plan.pdf.







California Employment Development Department. 2014. County Unemployment Rates, 2014 Annual Average. www.labormarketinfo.edd.ca.gov/file/Maps/County UR 2014BM2014.pdf. California High-Speed Rail Authority (Authority). 2012a. Bay Area to Central Valley High-Speed Train Partially Revised Final Program Environmental Impact Report (EIR). Sacramento, CA. April 2012. www.hsr.ca.gov/Programs/Environmental Planning/bay area.html. 2012b. California High-Speed Rail 2012 Business Plan. 2014. California High-Speed Rail 2014 Business Plan: Connecting California. Sacramento, CA: California High-Speed Rail Authority. April 30, 2014. www.hsr.ca.gov/ About/Business Plans/2014 Business Plan.html (accessed May 11, 2016). —. 2016a. California High-Speed Rail 2016 Business Plan: Ridership and Revenue Forecasting: Technical Support Document. Prepared by Cambridge Systematics, Inc. for Parsons Brinckerhoff, Sacramento, CA: California High-Speed Rail Authority, April 8, 2016. www.hsr.ca.gov/docs/about/business_plans/2016_Business_Plan_Ridersihp_ Revenue_Forecast.pdf (accessed July 22, 2016). 2016b. Intercity Trips in California (in millions) (figure). 2016c. Statewide High-Speed Rail System—Implementation Phase (figure). 2016d. Statewide High-Speed Rail System, Phase 1 and Phase 2—Project Sections (figure). —. 2018a. Authority Board Meeting Resolution #HSRA 18-08 Adoption of the Final 2018 Business Plan. May 15, 2018. https://www.hsr.ca.gov/docs/brdmeetings/2018/brdmtg 051518 Item2 Final Resolution HSRA18 08.pdf. 2018b. California High-Speed Rail 2018 Business Plan. Sacramento, CA: California High-Speed Rail Authority. June 1, 2018. www.hsr.ca.gov/docs/about/business_plans/2018_ BusinessPlan.pdf (accessed June 6, 2018). —. 2018c. Bakersfield to Palmdale Project Section Transportation Technical Report. January 2018. 2018d. Bakersfield to Palmdale Project Section Biological and Aquatic Resources Technical Report. November 2018. 2020. Draft 2020 Business Plan. California High-Speed Rail Authority and Federal Railroad Administration (Authority and FRA). 2005a. Final Program Environmental Impact Report/Environmental Impact Statement (EIR/EIS) for the Proposed California High-Speed Train System. Vol. 1, Report. Sacramento, CA, and Washington, D.C.: California High-Speed Rail Authority and U.S. Department of Transportation, Federal Railroad Administration, August 2005. www.hsr.ca.gov/Programs/Environmental Planning/EIR EIS/Vol1.html (accessed January 16, 2017). 2005b. Record of Decision – California High-Speed Train System. November 18, 2005. U.S. Department of Transportation, Federal Railroad Administration. www.hsr.ca.gov/ docs/programs/eir-eis/Federal%20Railroad%20Administration%20Record%20of%20 Decision%20for%20Final%20Program%20EIR_EIS.pdf (accessed January 16, 2017). 2008a. Bay Area to Central Valley HST Program Environmental Impact Report/ Environmental Impact Statement. May 2008. -. 2008b. Resolution # HSRA 12-17, Certification of the Bay Area to Central Valley High-Speed Train Partially Revised Final Program Environmental Impact Report (EIR) for Compliance with the California Environmental Quality Act (CEQA). December 2, 2008. www.hsr.ca.gov/docs/programs/bay_area_eir/BayCValley12_EIR_12-17Final.pdf

(accessed January 16, 2017).



- California Highway Patrol. 2012. Internet Statewide Integrated Traffic Records System (SWITRS) 2012 Report: 2012 Annual Report of Fatal and Injury Motor Vehicle Traffic Collisions.
- California Office of the Governor. 2007. The Role of a Low Carbon Fuel Standard in Reducing Greenhouse Gas Emissions and Protecting Our Economy. January 9, 2007.
- Cambridge Systematics, Inc. 2007. Economic Growth Effects Analysis for the Bay Area to Central Valley Program-Level Environmental Impact Report and Tier 1 Environmental Impact Statement. Prepared for the California High-Speed Rail Authority with Economic Development Research Group. Oakland, CA. July 2007.
- ——. 2013. San Joaquin Valley Interregional Goods Movement Plan. August 2013.
- City of Lancaster. 1991. Lancaster Business Park Phase III Specific Plan. January 1991.
- ——. 2013. General Plan 2030, Housing Element 2014–2021. October 2013
- City of Palmdale. 1993. Planning Department. Palmdale General Plan. Palmdale, CA: City of Palmdale. January 25, 1993.
- City of Tehachapi. Development Services. 2012. City of Tehachapi General Plan. City of Tehachapi Development Services. http://ca-tehachapicityhall.civicplus.com/DocumentCenter/View/3184.
- County of Kern. 2000. Kern County Agricultural Crop Report. Kern County Department of Agriculture and Measurement Standards. www.kernag.com/caap/crop-reports/crop10_19/crop2014.pdf (accessed May 17, 2016).
- ——. 2005. Kern County Agricultural Crop Report. Kern County Department of Agriculture and Measurement Standards. www.kernag.com/caap/crop-reports/crop10_19/crop2014.pdf (accessed May 17, 2016).
- ——. 2009. Metropolitan Bakersfield General Plan (Unincorporated Planning Area).
- ——. 2010. Kern County Agricultural Crop Report. Kern County Department of Agriculture and Measurement Standards. www.kernag.com/caap/crop-reports/crop10_19/crop2014.pdf (accessed May 17, 2016).
- ——. 2014. Kern County Agricultural Crop Report. Kern County Department of Agriculture and Measurement Standards. www.kernag.com/caap/crop-reports/crop10_19/crop2014.pdf (accessed May 17, 2016).
- County of Los Angeles. 2015. Los Angeles County General Plan 2035. Los Angeles County Department of Regional Planning. October 6, 2015. http://planning.lacounty.gov/generalplan.
- Cowan, Tadlock. 2005. *California's San Joaquin Valley: A Region in Transition*. Washington, D.C.: Congressional Research Service Report for Congress, Order Code RL33184. December 12, 2005.
- Federal Aviation Administration (FAA). 2007. Capacity Needs in the National Airspace System. May 2007. https://www.faa.gov/airports/resources/publications/reports/media/fact_2.pdf (accessed April 22, 2016)
- ———. 2009. A Vision for High-Speed Rail in America. April 16, 2009. https://www.codot.gov/programs/transitandrail/resource-materials-new/TRACdocument-VisionForHSR (accessed May 10, 2016).
- ——. 2014. Air Carrier Activity Information System (ACAIS) database. Calendar Year 2014 Air Carrier Activity Information System; Calendar Year 2014 Passenger Boardings at Commercial Service Airports.



—. 2016a. CY 2015 Enplanements by State. October 31, 2016. https://www.faa.gov/airports/ planning capacity/passenger allcargo stats/passenger/media/cy15-allenplanements.pdf. —. 2016b. "FAA Terminal Area Forecast Summary Fiscal Years 2015-2040." https://www.faa.gov/data_research/aviation/taf/media/TAF_Summary_FY_2015-2040.pdf (accessed August 10, 2016). Federal Railroad Administration (FRA). 2009. A Vision for High-Speed Rail in America. Federal Railroad Administration and State of California. 2019. Memorandum of Understanding between the Federal Railroad Administration and the State of California, Acting Through Its California State Transportation Agency and Its California High-Speed Rail Authority, for the State of California's Participation in the Surface Transposition Project Delivery Program Pursuant to 23 U.S.C. 327. July 23, 2019. Fresno Yosemite National Airport. Non-Stop Destinations. https://flyfresno.com/non-stopdestinations/ (accessed August 10, 2016). Google Flights. 2016. "Bakersfield Airport to Burbank Airport Flights. https://www.google.com/ flights/ (accessed May 19, 2016). Google Maps. 2016. https://www.google.com/maps. April 2016. Greater Antelope Valley Economic Alliance. 2011. 2011 Economic Roundtable Report. Hollywood Burbank Airport. Airport Departures. www.bobhopeairport.com (accessed August 10, 2016). . 2014. Regional Transportation Plan/Sustainable Communities Strategy. June 19, 2014. www.arb.ca.gov/cc/sb375/kerncog 2014 rtp.pdf (accessed May 2015 and February 2016). Kern Council of Governments (Kern COG). 2011. Regional Transportation Plan. July 15, 2010. https://www.kerncog.org/wp-content/uploads/2017/08/2011 RTP amnds 1 4.pdf. 2014. Regional Transportation Plan/Sustainable Communities Strategy. Table 4-6. Bakersfield, CA: Kern COG. June 19, 2014. www.kerncog.org/regional-transportationplan (accessed May 17, 2016). Los Angeles World Airports. Departures. www.lawa.org (accessed August 10, 2016). Meadows Field Airport. Flight Schedule. https://www.meadowsfield.com/flight-schedule/ (accessed August 10, 2016). National Highway Safety Administration. 2015. Fatality Analysis Reporting System (FARS) Encyclopedia. https://www-fars.nhtsa.dot.gov/Main/index.aspx (accessed February 2019). San Joaquin Valley Regional Planning Agencies' Policy Council. 2010. San Joaquin Valley Blueprint. South Coast Wildlands. No date. South Coast Missing Linkages: A Wildland Network for the South Coast Ecoregion. Southern California Association of Governments. 2012. 2012–2035 Regional Transportation Plan/ Sustainable Communities Strategy. April 2012.

—. 2016. 2016–2040 Regional Transportation Plan/Sustainable Communities Strategy. April

Southern California Regional Rail Authority (SCRRA). 2015a. Metrolink 5-Year Short-Range

February 2020

2016.

Transit Plan.

—. 2015b. Metrolink 10-Year Strategic Plan.



- Tietz, Michael B., Charles Dietzel, and William Fulton. 2005. *Urban Development Futures in the San Joaquin Valley*. Public Policy Institute of California.
- Thompson, E. 2007. Paving Paradise: A New Perspective on California Farmland Conversion. American Farmland Trust: Washington, D.C. www.farmland.org/california (accessed March 2, 2016).
- Thompson, Jr., E. 2009. *California Agricultural Land Loss & Conservation: The Basic Facts.*American Farmland Trust: Washington, D.C.
- U.S. Census Bureau. 2000. 2000 Census data. www.census.gov/.
- ——. 2010. 2010 Census data. www.census.gov/.
- ——. 2001–2005. American Community Survey. www.census.gov/ (accessed May 17, 2016).
- ——. 2006–2010. American Community Survey. www.census.gov/ (accessed May 17, 2016).
- -----. 2010–2014. American Community Survey. www.census.gov/ (accessed May 17, 2016).
- U.S. Department of Commerce. 2015. "Local Area Personal Income." https://www.bea.gov/newsreleases/regional/lapi/2015/pdf/lapi1115.pdf.
- Victor Valley News Group. 2015. "80 MPH Winds Topple Over More Than A Dozen Big Rigs." December 23, 2015. https://www.vvng.com/80-mph-winds-topple-over-more-than-adozen-big-rigs/ (accessed February 21, 2019).

Chapter 2: Alternatives

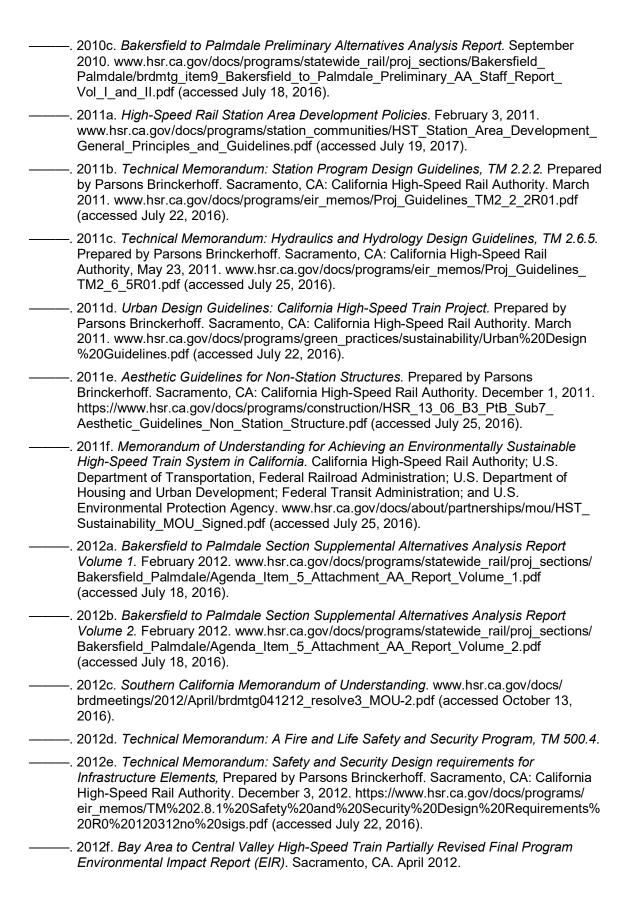
- Amtrak. 2016. "Amtrak System Timetable." January 11, 2016. https://www.amtrak.com/ccurl/294/1015/Amtrak-System-Timetable-Winter-Spring-2016-rev,0.pdf (accessed January 18, 2017).
- ——. 2017a. "Amtrak Train Schedule." https://www.amtrak.com/train-schedules-timetables (accessed January 11, 2017).
- ——. 2017b. "About Amtrak California." 2017. http://amtrakcalifornia.com/about/ (accessed February 9, 2017)
- Antelope Valley Transit Authority. 2015. Route 785 Downtown Los Angeles. September 1, 2015. www.avta.com/index.aspx?page=69 (accessed January 18, 2017).
- ——. 2016. North County Transporter. Fall 2016. www.avta.com/index.aspx?page=407 (accessed January 18, 2017).
- Bureau of Land Management (BLM). 2016. Land Use Plan Amendment: Desert Energy Renewable Conservation Plan. September 2016. www.drecp.org/finaldrecp/lupa/DRECP_BLM_LUPA.pdf. September 13, 2017.
- California Department of Finance. 2016. E-5 Population and Housing Estimates for Cities, Counties, and the State, 2011-2016 with 2010 Census Benchmark. Sacramento, CA. www.dof.ca.gov/Forecasting/Demographics/Estimates/E-5/ (accessed July 2016).
- California Department of Transportation (Caltrans). 2008. *California State Rail Plan 2007-08 to 2017-18*. March 2008. www.dot.ca.gov/hq/rail/rail_plans/2007-08_to_2017-18.pdf (accessed January 18, 2017).
- ———. 2012. BNSF Railway/UPRR Mojave Subdivision Tehachapi Rail Improvement Project Draft Environmental Impact Report. August 2012. www.dot.ca.gov/dist6/environmental/ envdocs/d6/bnsf_track_eir081713final_draft_august2012.pdf (accessed February 6, 2017).
- ——. 2013. California State Rail Plan. May 2013. www.dot.ca.gov/californiarail/docs/Final_ Copy 2013 CSRP.pdf (accessed February 3, 2017).



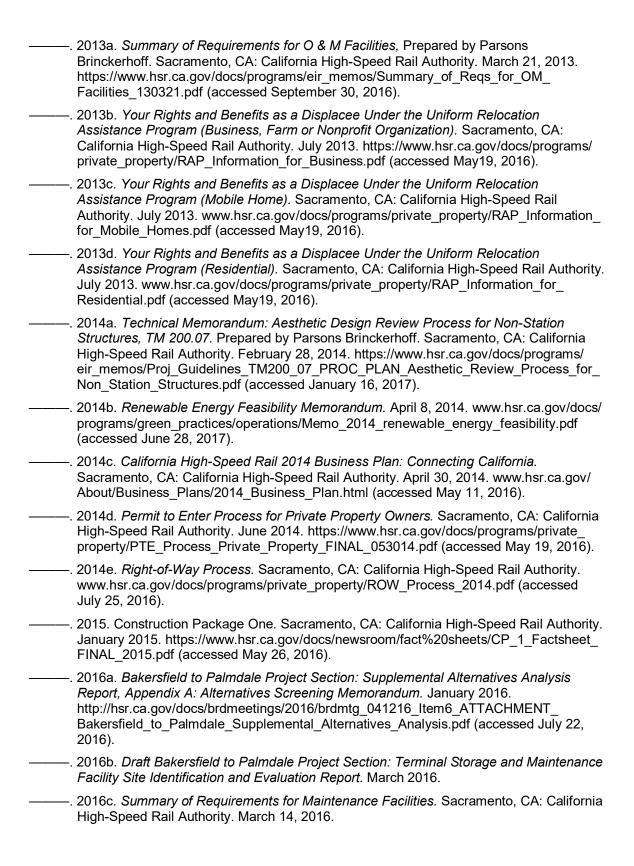
- ———. 2014. High Desert Corridor Draft Environmental Impact Report/Environmental Impact Statement and Section 4(f) (De Minimis Findings). Sacramento, CA: Caltrans, September 2014. www.dot.ca.gov/dist07/HDC/HDC_Draft_EIR-EIS/docs/HDC%20Draft%20 Environmental%20Document--Vol%201.pdf (accessed July 22, 2016).
- California Department of Transportation and Los Angeles County Metropolitan Transportation Authority. 2016. Northwest State Route 138 Corridor Improvement Project Draft Environmental Impact Report/Environmental Impact Statement and Section 4(f) Evaluation. July 2016. https://media.metro.net/projects_studies/nw138/images/01_NW138_DraftEIR-EIS_CoverExecutiveSummary.pdf.
- California Employment Development Department (EDD). 2016. Unemployment Rate and Labor Force Data Tables Not Seasonally Adjusted. Sacramento, CA. www.labormarketinfo.edd.ca.gov/data/unemployment-and-labor-force.html (accessed June 13, 2016).
- California Energy Commission. 2017. Desert Renewable Energy Conservation Plan Overview. www.drecp.org/factsheets/documents/DRECP_Overview_Fact_Sheet.pdf (accessed July18, 2017).
- California High-Speed Rail Authority (Authority). 2005. Resolution No. 05-01, Certification of Final Program EIR and Approval of High Speed Train System Program for California.

 November 2, 2005.
- ——. 2008. HST Station Area Development Policies. May 14, 2008. www.hsr.ca.gov/docs/brdmeetings/2011/February/brdmtg0211_2008dev5.pdf (accessed September 12, 2017).
- ——. 2009a. Independent Utility Memorandum. February 10, 2009.
- ——. 2009b. Technical Memorandum: Alignment Design Standards for High-Speed Train Operation, TM 2.1.2. Prepared by Parsons Brinckerhoff. Sacramento, CA: California High-Speed Rail Authority. April 4, 2009. www.hsr.ca.gov/docs/programseir_memos/ Proj_Guidelines_TM2_1_2R00.pdf (accessed December 5, 2016).
- ——. 2009c. Notice of Intent and Notice of Preparation. Sacramento, CA: California High-Speed Rail Authority. September 4, 2009. www.hsr.ca.gov/Programs/Statewide_Rail_Modernization/Project Sections/bakersfield palmdale.html (accessed January 6, 2017).
- ———. 2009d. Summary Description of Requirements and Guidelines for: Heavy Maintenance Facility (HMF), Terminal Layup/Storage & Maintenance Facilities & Right-of-Way Maintenance Facilities TM 5.3. September 23, 2009. www.hsr.ca.gov/docs/programs/eir_memos/Proj_Guidelines_TM5_3R00.pdf (accessed July 18, 2017).
- ——. 2009e. Merced to Bakersfield Heavy Maintenance Facility Concept Plan, TM 5.1A. September 23, 2009.
- ——. 2009f. Bakersfield to Palmdale Draft Scoping Report. California High-Speed Rail Authority and U.S. Department of Transportation, Federal Railroad Administration. Prepared by URS/HMM/Arup Joint Venture and JRP Historical Consulting, LLC. Sacramento, CA. December 2009. www.hsr.ca.gov/docs/programs/statewide_rail/proj_sections/Bakersfield_Palmdale/Bakersfield_to_Palmdale_Draft_Scoping_Report_6_18_10.pdf (accessed July 17, 2017).
- ———. 2010a. Technical Memorandum: High-Speed Train Station Platform Geometric Design, TM 2.2.4. Prepared by Parsons Brinckerhoff. Sacramento, CA: California High-Speed Rail Authority. June 30, 2010. www.hsr.ca.gov/docs/programs/eir_memos/Proj_ Guidelines TM2 2 4R01.pdf (accessed July 22, 2016).
- ———. 2010b. Technical Memorandum: High-Speed Train Tunnel Portal Facilities, TM 2.4.6.

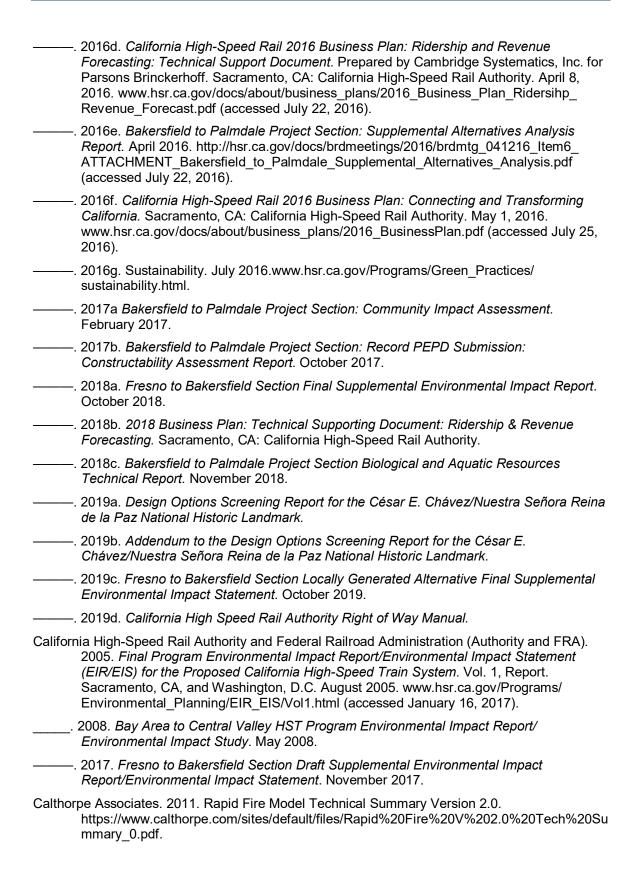














- Cambridge Systematics, Inc. 2007. Economic Growth Effects Analysis for the Bay Area to Central Valley Program-Level Environmental Impact Report and Tier 1 Environmental Impact Statement. Prepared for the California High-Speed Rail Authority with Economic Development Research Group. Oakland, CA. July 2007.
- ———. 2012. San Joaquin Valley Interregional Goods Movement Plan, Task 4: Commodity Flow Profile (Technical Memorandum).
- City of Bakersfield. 2009. Draft Metropolitan Bakersfield General Plan Update Existing Conditions, Constraints and Opportunities Report. April 2009. http://docs.bakersfieldcity.us/weblink/0/edoc/787358/Draft%20Existing%20Conditions,%2 0Constraints%20and%20Opportunities%20Report%20-%20Full%20Report.pdf (accessed January 10, 2017).
- City of Bakersfield and County of Kern. 2007. Metropolitan Bakersfield General Plan. Updated December 11, 2007.
- City of Lancaster. 2013. General Plan Housing Element (2014 to 2021). December 31, 2013. www.cityoflancasterca.org/home/showdocument?id=16573 (accessed January 24, 2017)
- City of Palmdale. 1993. Palmdale General Plan. January 25, 1993 (updated 2012). https://www.cityofpalmdale.org/Portals/0/Documents/Business/Planning/General% 20Plan/general_plan.pdf (accessed January 18, 2017).
- ———. 2009. Municipal Code Chapter 2.52: Palmdale Airport. 2009. www.codepublishing.com/ CA/Palmdale/html/Palmdale02/Palmdale0252.html#2.52.010 (accessed January 31, 2017).
- City of Tehachapi. 2012. Tehachapi General Plan. January 2012. www.liveuptehachapi.com/index.aspx?NID=272 (accessed May 22, 2015).
- County of Los Angeles. 2015. Los Angeles County General Plan 2035. Los Angeles County Department of Regional Planning. October 6, 2015. http://planning.lacounty.gov/generalplan (accessed January 10, 2017).
- Clevenger, Tony and Huijser, Marcel P. 2009. *Handbook for design and evaluation of wildlife crossing structures in North America*. Western Transportation Institute, Montana State University. https://roadecology.ucdavis.edu/files/content/projects/DOT-FHWA_Wildlife_Crossing_Structures_Handbook.pdf. 2009.
- Golden Empire Transit District and Kern Council of Governments. 2012. Metropolitan Bakersfield Transit System Long-Range Plan. April 2012. https://www.kerncog.org/images/docs/pubtrans/Bakersfield_Transit_LRP.pdf (accessed January 11, 2017).
- Federal Aviation Administration (FAA). 2016. Passenger Boarding (Emplanement) and All Cargo Data for U.S. Airports. https://www.faa.gov/airports/planning_capacity/passenger_allcargo_stats/passenger/ (accessed January 11, 2017).
- Federal Highway Administration (FHWA). 1993. 23 CFR § 771.111 Early Coordination, Public Involvement, and Project Development. https://www.law.cornell.edu/cfr/text/23/771.111.
- Federal Railroad Administration (FRA). 1999. Procedures for Considering Environmental Impacts.
- ——. 2005. Record of Decision for High Speed Train System. November 18, 2005.
- ———. 2012. High-Speed Ground Transportation Noise and Vibration Impact Assessment. September 2012. Washington, D.C.: U.S. Department of Transportation.
- ——. 2017. Collison Hazard Analysis Guide: Commuter and Intercity Passenger Service.
- Golden Empire Transit District and Kern Council of Governments. 2012. Metropolitan Bakersfield Transit System Long-Range Plan. April 2012. https://www.kerncog.org/images/docs/pubtrans/Bakersfield_Transit_LRP.pdf (accessed January 11, 2017).



Greyhound. 2017a. All Routes From Bakersfield, CA. 2017. http://locations.greyhound.com/busroutes/all-destinations/bakersfield/ca (accessed February 6, 2017). -. 2017b. All Routes From Palmdale, CA. 2017. http://locations.greyhound.com/bus-routes/ all-destinations/palmdale/ca (accessed February 6, 2017). Kern Council of Governments (Kern COG). 2014. Regional Transportation Plan/Sustainable Communities Strategy. Table 4-6. Bakersfield, CA: Kern COG. June 19, 2014. www.kerncog.org/regional-transportation-plan (accessed May 17, 2016). -. 2015. 2015-2050 Growth Forecast Update. Bakersfield, CA. August 7, 2015; adopted November 19, 2015. www.kerncog.org/census (accessed December 2016). Kern Transit. 2017. Routes and Schedules. http://kerntransit.org/routes-and-schedules/ (accessed January 11, 2017). Los Angeles World Airports. 2003. The Heritage of Los Angeles World Airports. March 2003 www.lawa.org/75thanniv/pdf/mainDoc.pdf (accessed January 18, 2017). 2005. LAX Master Plan Final Environmental Impact Report/Environmental Impact Statement. May 20, 2005. www.lawa.org/ourLAX/PastProjects.aspx?id=8844 (accessed January 18, 2017). -. 2009. From Planning to Building 2008 Year in Review. www.lawa.org/uploadedFiles/ pdf/2008%20Year%20In%20Review.pdf (accessed January 18, 2017). Meadows Field Airport (BFL), 2013. Meadows Field Airport, www.meadowsfield.com/ (accessed January 11, 2017). Metrolink. 2017. Palmdale Station. 2017. www.metrolinktrains.com/stations/detail/station_id/ 114.html (accessed January 18, 2017). Murphy, Craig. 2016. Planning Department, Kern County, CA. Personal communication via email. March 22, 2016. Navigant Consulting, Inc. 2008. The Use of Renewable Energy Sources to Provide Power to California's High Speed Rail. Prepared for the California High-Speed Rail Authority. Rancho Cordova, CA: Navigant Consulting, September 3, 2008. http://webcache.googleusercontent.com/search?g=cache:kE1zxNUeL wJ:www.hsr.ca.gov/Programs/Green Practices/operations.html+&cd=1&hl=en&ct= clnk&gl=us (accessed January 2011). Ng, Chuen. 2016. Principal Planner, City of Lancaster, CA. Personal communication via email coordinating a Development Summary Report for the City of Lancaster, April 6, 2016. Ortiz, Martin. 2016. Principal Planner, City of Bakersfield, CA. Personal communication via email regarding a cumulative project list within the City of Bakersfield. April 4, 2016. Schlosser, Jay. 2016. Development Services Director, City of Tehachapi, CA. Personal communication via email regarding cumulative projects within the City of Tehachapi. May 13, 2016. Southern California Association of Governments. 2014. Final Federal Transportation

Improvement Program 2015. September 2014. http://ftip.scag.ca.gov/Documents/

2015. 2012–2035 Regional Transportation Plan/Sustainable Communities Strategy.

2016. http://scagrtpscs.net/Documents/2016/final/f2016RTPSCS.pdf (accessed

2016. 2016–2040 Regional Transportation Plan/Sustainable Communities Strategy. April

Final2015FTIP ProjectListing.pdf (accessed January 11, 2016).

December 12, 2016).



U.S. Census Bureau. 2010. 2010 Census Summary File 1. G001: Geographic Identifiers. https://factfinder.census.gov/faces/nav/jsf/pages/index.xhtml (accessed December 12, 2016).

Chapter 3: Affected Environment, Environmental Consequences, and Mitigation Measures

Section 3.1: Introduction

| Califor | rnia High-Speed Rail Authority (Authority). 2012. Bay Area to Central Valley High-Speed Train Partially Revised Final Program Environmental Impact Report (EIR). Sacramento, CA. April 2012. www.hsr.ca.gov/Programs/Environmental_Planning/bay_area.html. |
|---------|---|
| | . 2014. Bay Area to Central Valley Partially Revised Final Program Environmental Impact Report/Environmental Impact Study. |
| | . 2016a. 2016 Business Plan: Ridership and Revenue Forecasting Technical Supporting Document. |
| | . 2016b. Exhibit 7.1 Ridership: San Jose-North of Bakersfield (Silicon Valley to Central Valley Line) Through Phase 1 (in Millions of Riders). California High-Speed Rail Authority 2016 Business Plan: Ridership and Revenue Forecasting Technical Supporting Document. |
| | . 2018a. Fresno to Bakersfield Section Final Supplemental Environmental Impact Report. Sacramento, CA. October 2018. |
| | . 2018b. 2018 Business Plan: Technical Supporting Document: Ridership & Revenue Forecasting. |
| | . 2018c. Exhibit 7.1 Ridership: Silicon Valley to Central Valley Line Through Phase 1 (in Millions of Riders). California High-Speed Rail Authority 2018 Business Plan: Technical Supporting Document: Ridership & Revenue Forecasting. |
| · | 2019. Fresno to Bakersfield Section Locally Generated Alternative Final Supplemental EIS. October 2019. |
| | . 2020. Draft 2020 Business Plan. |
| Califor | rnia High-Speed Rail Authority and Federal Railroad Administration (Authority and FRA). 2005. Final Program Environmental Impact Report/Environmental Impact Statement (EIR/EIS) for the Proposed California High-Speed Train System. Vol. 1, Report. Sacramento, CA, and Washington, D.C.: California High-Speed Rail Authority and U.S. Department of Transportation, Federal Railroad Administration. August 2005. www.hsr.ca.gov/Programs/Environmental_Planning/EIR_EIS/Vol1.html (accessed January 16, 2017). |
| | . 2008. Bay Area to Central Valley HST Program Environmental Impact Report/ Environmental Impact Study. May 2008. |
| | 2012. Bay Area to Central Valley High-Speed Train Partially Revised Final Program Environmental Impact Report (EIR). Sacramento, CA. April 2012. |
| | . 2014. Fresno to Bakersfield Section Final Environmental Impact Report/Environmental Impact Statement (EIR/EIS). Sacramento, CA and Washington, D.C. May 2014. |
| | . 2017. Fresno to Bakersfield Section Supplemental Environmental Impact Report/Environmental Impact Statement. |

Section 3.2: Transportation

Amtrak. 2016. "Train & Bus Tickets." www.amtrak.com/home (accessed April 12, 2016).

Antelope Valley Transit Authority. 2016. Service maps and schedules. www.avta.com (accessed August 24, 2016).



- California Department of Transportation (Caltrans). 2002. Guide for the Preparation of Traffic Impact Studies. . 2014. California Manual on Uniform Traffic Control Devices. 2014 Edition, Revision 3. March 9, 2018. www.dot.ca.gov/trafficops/camutcd/docs/2014r3/CAMUTCD2014 rev3.pdf. . 2016. California Transportation Plan 2040: Integrating California's Transportation Future. www.dot.ca.gov/hg/tpp/californiatransportationplan2040/Final%20CTP/FINALCTP2040-Report-WebReady.pdf (accessed March 14, 2016). -. 2018. 2018 State Rail Plan: Connecting California. September 2018. California High-Speed Rail Authority (Authority). 2016. California High-Speed Rail 2016 Business Plan: Connecting and Transforming California. Sacramento, CA: California High-Speed Rail Authority. May 1, 2016. www.hsr.ca.gov/docs/about/business_plans/2016 BusinessPlan.pdf. 2018a. Bakersfield to Palmdale Project Section Transportation Technical Report. January 2018. 2018b. Fresno to Bakersfield Section Supplemental Environmental Impact Report/Environmental Impact Statement. -. 2019. Fresno to Bakersfield Section Locally Generated Alternative Final Supplemental EIS. October 2019. California High-Speed Rail Authority and Federal Railroad Administration (Authority and FRA). 2005. Final Program Environmental Impact Report/Environmental Impact Statement (EIR/EIS) for the Proposed California High-Speed Train System. Vol. 1, Report. Sacramento, CA, and Washington, D.C.: California High-Speed Rail Authority and U.S. Department of Transportation, Federal Railroad Administration. August 2005. www.hsr.ca.gov/Programs/Environmental Planning/EIR EIS/Vol1.html (accessed January 16, 2017). . 2014. Fresno to Bakersfield Section Final Environmental Impact Report/Environmental Impact Statement (EIR/EIS). Sacramento, CA and Washington, D.C. May 2014. -. 2017a. Fresno to Bakersfield Section Draft Supplemental Environmental Impact Report/Environmental Impact Statement. November 2017. . 2017b. Constructability Assessment Report. California Natural Resources Agency. 2018. Final Statement of Reasons for Regulatory Action: Amendments to the State CEQA Guidelines. November 2018. http://resources.ca.gov/ cega/docs/2018 CEQA Final Statement of%20Reasons 111218.pdf Cambridge Systematics, Inc. 2020. California High-Speed Rail Environmental Analysis: Method for Forecasting Vehicle-Miles of Travel Reduction. City of Bakersfield. 2007. Metropolitan Bakersfield General Plan. Bakersfield, CA. December 11, 2007. City of Lancaster. 2009. General Plan 2030. July 14, 2009. City of Palmdale. 1993. Circulation Element. Adopted January 25, 1993. www.cityofpalmdale.org/ Portals/0/Documents/Business/Planning/General%20Plan/04-Circulation.pdf (accessed April 12, 2016). City of Santa Clarita Transit. 2016. "Bus Finder Map." http://santaclaritatransit.com/routes-
- www.liveuptehachapi.com/DocumentCenter/View/2959 (accessed April 12, 2016).

City of Tehachapi. 2012. Tehachapi General Plan. Adopted January 2012.

schedules/bus-finder-map/



- County of Kern. 2007. Kern County General Plan Land Use, Open Space, and Conservation Element. Kern County Planning & Development.
- County of Los Angeles. 2015. Los Angeles County General Plan 2035. Los Angeles County Department of Regional Planning. October 6, 2015.
- Federal Aviation Administration (FAA). 2016. Passenger Boarding (Emplanement) and All Cargo Data for U.S. Airports. https://www.faa.gov/airports/planning_capacity/passenger_allcargo_stats/passenger/ (accessed January 11, 2017).
- Fresno Yosemite National Airport. Non-Stop Destinations. https://flyfresno.com/non-stop-destinations/ (accessed August 10, 2016).
- Governor's Office of Planning and Research. 2018a. *Technical Advisory on Evaluating Transportation Impacts in CEQA*. December 2018. http://opr.ca.gov/docs/20190122-743 Technical Advisory.pdf (accessed January 2020).
- ——. 2019. "Updating the Metric of Transportation Impact: Problems with LOS." Youtube video. February 26, 2019. https://www.youtube.com/watch?v=tM3rdWOkbwA
- Hollywood Burbank Airport. Airport Departures. www.bobhopeairport.com (accessed August 10, 2016).
- Kern Council of Governments (Kern COG). 2014a. 2014 Regional Transportation Plan/ Sustainable Communities Strategy. www.kerncog.org/images/docs/rtp/2014_RTP.pdf (accessed April 2015).
- Los Angeles County Metropolitan Transportation Authority. 2010. Los Angeles County Metropolitan Transportation Authority 2010 Congestion Management Program.
- Los Angeles World Airports. 2016. Departures. www.lawa.org (accessed August 10, 2016).
- Metrolink. 2016. "Plan a Trip." www.Metrolinktrains.com (accessed on April 12, 2016).
- Southern California Association of Governments. 2012. 2012-2035 Regional Transportation Plan/Sustainable Communities Strategy: Towards a Sustainable Future. http://rtpscs.scag.ca.gov/Documents/2012/final/f2012RTPSCS.pdf (accessed April 2015).
- ——. 2016. 2016–2040 Regional Transportation Plan/Sustainable Communities Strategy. April 2016. http://scagrtpscs.net/Pages/FINAL2016RTPSCS.aspx (accessed June 14, 2016).
- Transportation Research Board (TRB). 2010. Highway Capacity Manual 2010. National Research Council (accessed April 12, 2016).
- United States Census Bureau. 2012. 2012 Economic Census, Transportation, 2012 Commodity Flow Survey, Issued February 2015. www.census.gov/econ/cfs/2012/ec12tcf-us.pdf (accessed April 12, 2016).

Section 3.3: Air Quality and Global Climate Change

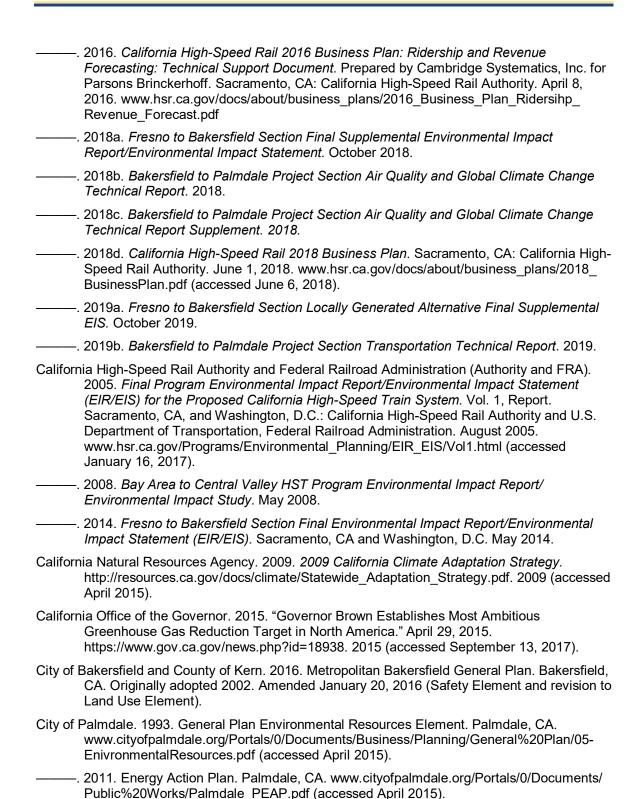
- Antelope Valley Air Quality Management District (AVAQMD). 2004. 2004 Ozone Attainment Plan. April 20, 2004.
 ————. 2008. Western Mojave Desert Ozone Attainment Plan. www.arb.ca.gov/planning/sip/planarea/mojavesedsip.htm (accessed May 14, 2015).
 ————. 2010. AVAPCD Rule 109 Recordkeeping for VOC Emissions. April 20, 2010. www.avaqmd.ca.gov/Modules/ShowDocument.aspx?documentid=906 (accessed June 4, 2015).
- ——. 2011. CEQA and Federal Conformity Guidelines. www.avaqmd.ca.gov/Modules/ ShowDocument.aspx?documentid=2908 (accessed April 2015).
- ——. 2014. Attainment Status: AVAQMD Designations and Classifications. www.avaqmd.ca.gov/index.aspx?page=289 (accessed May 2015).



- -. 2016. CEQA and Federal Conformity Guidelines. August 2016. www.avaqmd.ca.gov/files/ e5b34d385/AV%20CEQA%20Guides%202016.pdf (accessed December 2016). Antelope Valley Transit Authority (AVTA). 2010. Antelope Valley Transit Authority Comprehensive Long-Range Transit Plan. California Air Resources Board (CARB). 2004. California State Implementation Plan (SIP): 2004 Revisions to the Carbon Monoxide Maintenance Plan. July 2004. -. 2005a. Air Quality and Land Use Handbook: A Community Health Perspective. —. 2005b. Statewide Program Environmental Impact Report/Environmental Impact Statement. —. 2008. Climate Change Scoping Plan: A Framework for Change. Pursuant to AB 32, the California Global Warming Solutions Act of 2006. December 2008. www.arb.ca.gov/cc/ scopingplan/document/adopted scoping plan.pdf. 2012. California State Implementation Plans. www.arb.ca.gov/planning/sip/sip.htm (accessed May 14, 2015). —. 2014. Annex 1D. Transport (IPCC 1A3) to the Technical Support Document for the 2000– 2012 California's Greenhouse Gas Emissions Inventory. www.arb.ca.gov/cc/inventory/ doc/methods 00-12/annex 1d transport.pdf (accessed November 11, 2016). 2015. California Air Basins. www.arb.ca.gov/knowzone/basin/basin.swf (accessed May 14, 2015). -. 2016a. Ambient Air Quality Standards. May 2016. www.arb.ca.gov/research/aags/ aaqs2.pdf (accessed December 15, 2016). -. 2016b. California Greenhouse Gas Emissions for 2000 to 2014 – Trends of Emissions and Other Indicators. 2016 Edition. California Department of Conservation, Division of Mines and Geology (CDMG). 2000. A General Location Guide for Ultramafic Rocks in California Areas More Likely to Contain Naturally Occurring Asbestos. August 2000. ftp://ftp.consrv.ca.gov/pub/dmg/pubs/ofr/ofr 2000-
- 019.pdf (accessed July 2016).

 California Department of Conservation, Office of Mine Reclamation. 2016. Mines on Line Interactive Map. http://maps.conservation.ca.gov/mol/mol-app.html (accessed August 8, 2016).
- California Department of Transportation (Caltrans). 1989. CALINE4 A Dispersion Model for Predicting Air Pollutant Concentration near Roadways.
- ____. 1997. Transportation Project-Level Carbon Monoxide Protocol. December 1997. www.dot.ca.gov/hq/env/air/documents/co_protocol1997_wLetters.pdf (accessed July 2016).
- California Energy Commission (CEC). 2006. Refining Estimates of Water-Related Energy Use in California. December 2006.
- California Environmental Protection Agency (Cal-EPA). 2010. Climate Action Team Report to Governor Schwarzenegger and the California Legislature. Final Report. December 2010. www.energy.ca.gov/2010publications/CAT-1000-2010-005/CAT-1000-2010-005.PDF (accessed April 2015).
- California High-Speed Rail Authority (Authority). 2014. *California High-Speed Rail 2014 Business Plan: Connecting California*. Sacramento, CA: California High-Speed Rail Authority. April 30, 2014. www.hsr.ca.gov/About/Business_Plans/2014_Business_Plan.html (accessed May 11, 2016).



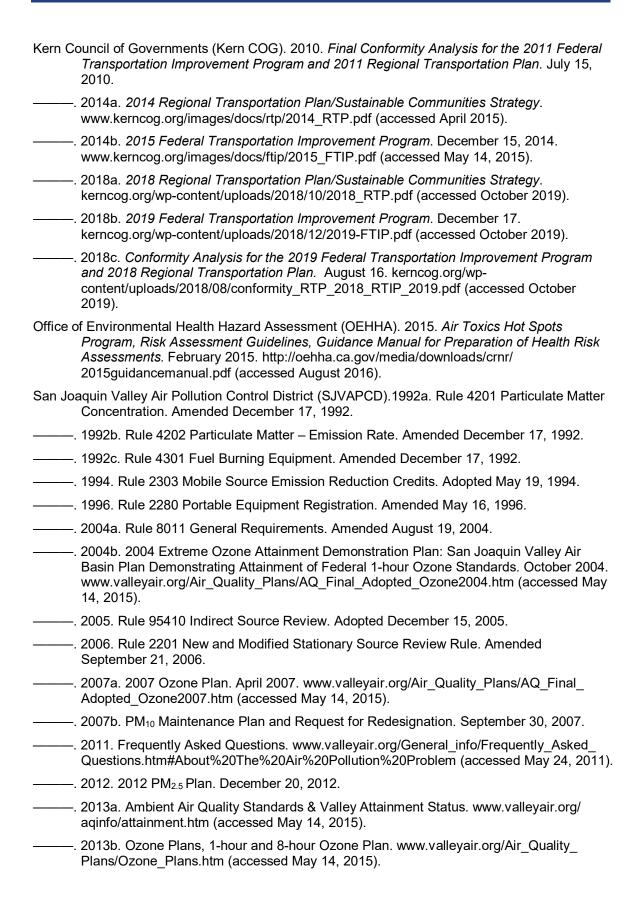


City of Tehachapi. 2012. Tehachapi General Plan Town Form Element. Tehachapi, CA. January 2012. www.liveuptehachapi.com/DocumentCenter/View/2190 (accessed April 2015).

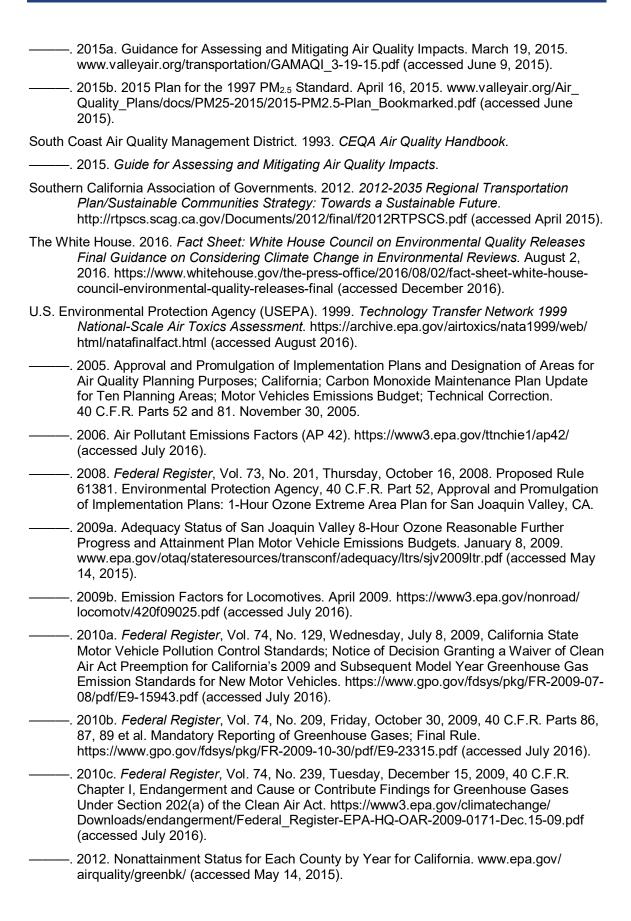


- Council on Environmental Quality (CEQ). 2016. Final Guidance for Federal Departments and Agencies on Consideration of the Greenhouse Gas Emissions and the Effects of Climate Change in NEPA Reviews. August 1, 2016. https://www.whitehouse.gov/sites/whitehouse.gov/files/documents/nepa_final_ghg_guidance.pdf (accessed September 2016).
- Eastern Kern Air Pollution Control District (EKAPCD). 2003. Eastern Kern County Ozone
 Attainment Demonstration, Maintenance Plan and Redesignation Request.
 www.arb.ca.gov/planning/sip/planarea/easternkern/arbsubltr.pdf (accessed May 14, 2015).
- ——. 2012a. Addendum to CEQA Guidelines Addressing GHG Emission Impacts for Stationary Source Projects When Serving As Lead CEQA Agency. February 2012. www.kernair.org/ Documents/CEQA/EKAPCD%20CEQA%20GHG%20Policy%20Adopted%203-8-12.pdf (accessed April 2015).
- ——. 2012b. Suggested Air Pollutant Mitigation Measures for Construction Sites for Eastern Kern APCD. March 14, 2012. www.kernair.org/Documents/CEQA/Construction_ Mitigation%2005-06.pdf (accessed July 2016).
- ———. 2012c. Guidelines for Implementation of the California Environmental Quality Act (CEQA) of 1970, As Amended. Amended July 8, 2012. www.kernair.org/Documents/CEQA/CEQA_Guidelines%20&%20Charts.pdf (accessed October 2016).
- ——. 2012d. *Attainment Status*. July 31, 2012. www.kernair.org/Documents/EKAPCD%20 Attainment%20Info%207-31-12.pdf (accessed May 14, 2015).
- ——. 2014. Rule 402 Fugitive Dust. September 10, 2014. www.kernair.org/Documents/Rules/Rules%20Sept%202014/402%20Fugitive%20Dust%20Staff%20Report%209-10-14.pdf (accessed June 4, 2014).
- Federal Highway Administration (FHWA). 2006. *Interim Guidance on Air Toxic Analysis in NEPA Documents*.
- ———. 2010. A Methodology for Evaluating Mobile Source Air Toxic Emissions Among Transportation Project Alternatives. https://www.fhwa.dot.gov/environment/air_quality/air_toxics/research_and_analysis/mobile_source_air_toxics/msatemissions.cfm (accessed September 2016).
- ———. 2012. Interim Guidance Update on Mobile Source Air Toxic Analysis in NEPA Documents. December 2012. www.fhwa.dot.gov/environment/air_quality/air_toxics/policy and guidance/aqintguidmem.pdf (accessed July 2016).
- ——. 2016. Updated Interim Guidance on Mobile Source Air Toxic Analysis in NEPA Documents. October 2012. www.fhwa.dot.gov/environment/air_quality/air_toxics/policy_ and guidance/agintquidmem.cfm (accessed December 2016).
- Federal Railroad Administration (FRA). 1999. *Procedures for Considering Environmental Impacts*. May 26, 1999.
- ——. 2012. Categorical Exclusion Substantiation. May 2012.
- Golden Empire Transit. 2010. Short Range Transit Plan FY 16/17–20/21. June 2010. http://getbus.org/srtp.pdf (accessed July 2016).
- Intergovernmental Panel on Climate Change. 1997: Summary for Policymakers. In: Climate Change 2007: The Physical Science Basis. Contribution of Working Group I to the Fourth Assessment Report of the Intergovernmental Panel on Climate Change [Solomon, S., D. Qin, M. Manning, Z. Chen, M. Marquis, K.B. Averyt, M.Tignor, and H.L. Miller (eds.)]. Cambridge University Press, Cambridge, United Kingdom and New York, NY, USA. www.ipcc.ch/pdf/assessment-report/ar4/wg1/ar4-wg1-spm.pdf (accessed August 2016).

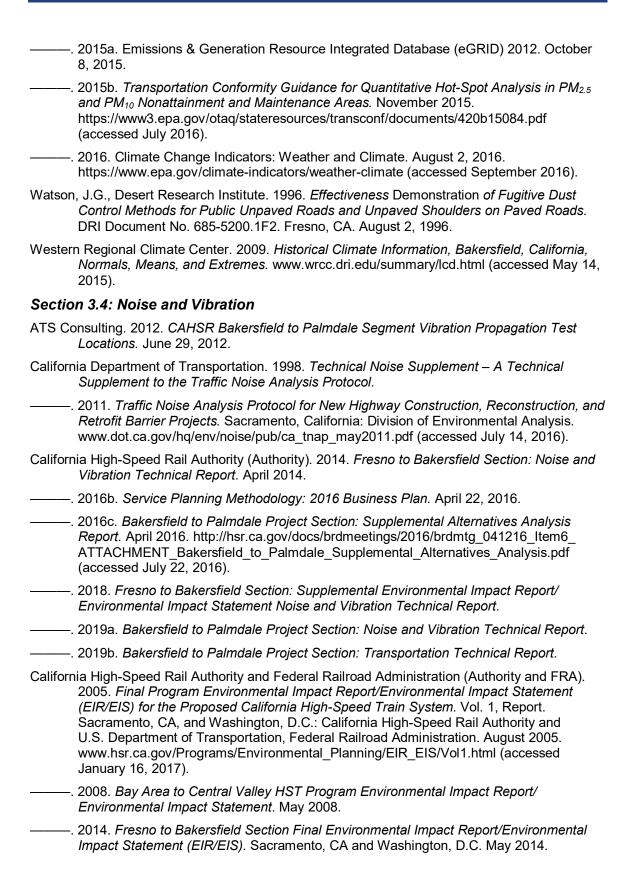














- City of Bakersfield. 2007. Metropolitan Bakersfield General Plan, Chapter VII, Noise Element. https://www.co.kern.ca.us/planning/pdfs/mbgp/MBGPChapterVII.pdf (accessed July 14, 2016).
- City of Lancaster. 2009. City of Lancaster General Plan 2030, Chapter 3, Noise. www.cityoflancasterca.org/home/showdocument?id=9323 (accessed July 14, 2016).
- City of Palmdale. 1993. City of Palmdale General Plan, Noise Element. https://www.cityofpalmdale.org/Portals/0/Documents/General%20Plan/08-Noise.pdf (accessed July 14, 2016).
- City of Tehachapi. 2012. City of Tehachapi General Plan, Section 2.2, Community Safety Elements. www.liveuptehachapi.com/DocumentCenter/View/3184 (accessed July 14, 2016).
- County of Kern. 2008. Rosamond Specific Plan, Chapter 6, Noise Element. www.co.kern.ca.us/planning/pdfs/SPs/RosamondSP_102610.pdf (accessed July 14, 2016).
- ——. 2009. Kern County General Plan, Chapter 3, Noise Element. www.co.kern.ca.us/planning/pdfs/kcgp/KCGPChapter3.pdf (accessed July 14, 2016).
- County of Los Angeles. 1975. Los Angeles County General Plan, Noise Element. http://planning.lacounty.gov/assets/upl/project/gp_web80-noise-element.pdf (accessed July 14, 2016).
- Federal Highway Administration (FHWA). 2006. Roadway Construction Noise Model. February 15, 2006. www.fhwa.dot.gov/environment/noise/construction_noise/rcnm/ (accessed July 14, 2016).
- ——. 2011. Highway Traffic Noise: Analysis and Abatement Guidance.
- Federal Railroad Administration (FRA). 2012. *High-Speed Ground Transportation Noise and Vibration Impact Assessment*. September 2012. Washington, D.C.: U.S. Department of Transportation. https://www.fra.dot.gov/eLib/Details/L04090 (accessed July 14, 2016).
- Federal Transit Administration (FTA). 2018. Transit Noise and Vibration Impact Assessment Manual.
- Governor's Office of Planning and Research. 2003. *California General Plan Guidelines*. Sacramento, CA. http://opr.ca.gov/planning/general-plan/ (accessed July 14, 2016).
- International Organization for Standardization. ISO 9613-2:1996, Acoustics Attenuation of Sound during Propagation Outdoors Part 2: General Method of Calculation, Ed.: ISO Geneva, Switzerland.
- Plotkin, K.J., K.W. Bradley, J.A. Molino, K.G. Helbing, and D.A. Fisher. 1992. *The Effect of Onset Rate on Aircraft Noise Annoyance*, Volume. 1: Laboratory Experiments, U.S. Air Force Systems Command, Report No. AL-TR-1992-0093. May 1992.
- U.S. Department of Transportation and Federal Highway Administration. 2010. *Highway Traffic Noise Analysis and Abatement Policy and Guidance*. Washington, D.C.: Office of Environment and Planning, Noise and Air Quality Branch. December 2010. https://www.fhwa.dot.gov/environment/noise/regulations_and_guidance/analysis_and_abatement_guidance/revguidance.pdf (accessed July14, 2016).
- U.S. Environmental Protection Agency (USEPA). 1971. Noise from Construction Equipment and Operations, Building Equipment, and Home Appliances. December 1971.
- URS. 2014. BNSF Railway/UPRR Mojave Subdivision Tehachapi Rail Improvement Project. www.dot.ca.gov/dist6/environmental/envdocs/d6/bnsf_track_eir081713final_draft_august2012.pdf. 2014 (accessed July 14, 2016).



Section 3.5: Electromagnetic Fields and Electromagnetic Interference

- Association Advancing Occupational and Environmental Health (ACGIH). 1996. 1996 TLV Handbook.
- California High-Speed Rail Authority (Authority). 2010a. *Technical Memorandum, Measurement Procedure for Assessment of CHSTP Alignment EMI Footprint, TM 3.4.11.* March 3, 2010.
- ———. 2010b. Technical Memorandum, Traction Electrification System Requirements for Grounding and Bonding and Protection against Electric Shock, TM 3.2.6. Revision 0. June 11, 2010.
- ——. 2010c. *Technical Memorandum, Traction Power Facilities General Standardization Requirements, TM 3.1.1.3.* Revision 2. June 10, 2010.
- ——. 2010d. Technical Memorandum, Traction Power 2x25kV Autotransformer Feed Type Electrification System and System Voltages, TM 3.1.1.1. Revision 2. March 2, 2010.
- ———. 2011a. Technical Memorandum, EMT Radio Frequency (RF) Spectrum Acquisition Strategy, TM 300.03. Revision 0. May 4, 2011.
- ———. 2011b. *Technical Memorandum, Radio frequency Propagation Simulations, TM300.06.* Revision 0. August 1, 2011.
- ———. 2011c. Technical Memorandum, CHSTP Planning Stage Electromagnetic Compatibility Program Plan, TM 300.02. Revision 0. August 15, 2011.
- ——. 2012. Technical Memorandum, EIR/EIS Assessment of CHST Alignment EMF Footprint, TM 300.07. Revision 0. February 27, 2012.
- ——. 2014a. CHSTP Implementation Stage EMC Program Plan (ISEP). Revision 0, January 26, 2014.
- . 2014b. AC Traction Return Current Study. Revision 0. September 16, 2014.
- ——. 2018. Fresno to Bakersfield Section Final Supplemental Environmental Impact Report. October 2018.
- California High-Speed Rail Authority and Federal Railroad Administration (Authority and FRA). 2005. Final Program Environmental Impact Report/Environmental Impact Statement (EIR/EIS) for the Proposed California High-Speed Train System. Vol. 1, Report. Sacramento, CA, and Washington, D.C.: California High-Speed Rail Authority and U.S. Department of Transportation, Federal Railroad Administration. August 2005. www.hsr.ca.gov/Programs/Environmental_Planning/EIR_EIS/Vol1.html (accessed January 16, 2017).
- ———. 2017. Fresno to Bakersfield Section California High-Speed Rail Supplemental Environmental Impact Report/Environmental Impact Statement. November 2017.
- Committee for Electrotechnical Standardization. 2006. *EN 50121-4 Electromagnetic Compatibility Part 4: Emission and Immunity of Signaling and Telecommunications Apparatus*.

 European Committee for Electrotechnical Standardization.
- Electric Research & Management, Inc. (ERM). 2007. Magnetic Field Assessment of Construction Equipment DC (Static) Magnetic Field Shifts for Proposed CCNY/ASRC Project. November 28, 2007.
- EPRI. 2004. Electromagnetic Interference with Implanted Medical Devices, March 23, 2004.
- ——. 2006. Power System and Railroad Electromagnetic Compatibility Handbook, November 29, 2006.
- Exponent. 2014. Review of Research on Livestock and Crops in Relation to Electric and Magnetic Fields from High Voltage Transmission Lines. December 17, 2014.



- Federal Communications Commission (FCC). 1997. Evaluating Compliance with FCC Guidelines for Human Exposure to Radiofrequency Electromagnetic Fields. OET Bulletin 65, Edition 97-01. Federal Communications Commission, Office of Engineering and Technology. August 1997. 2002. Federal Communications Commission, 47 C.F.R. Part 1.1310, Radiofrequency Radiation Exposure Limits, Title 47 C.F.R., Chapter 1, Subchapter A, Part 1, Section 1.1310. 2010a. 47 C.F.R. Part 15, Federal Communications Commission, Radio Frequency Devices, Title 47 C.F.R., Chapter 1, Subchapter A, Part 15. 2010b. 47 C.F.R. Part 2.106, Federal Communications Commission, Allocation, Assignment, and Use of Radio Frequencies, Title 47 C.F.R., Vol 1, Part 2, Subpart B, et seq. 2015. "47 CFR Part 15, Federal Communications Commission, Radio Frequency Devices." Title 47 Code of Federal Regulations, Chapter 1, Subchapter A, Part 15. Federal Railroad Administration (FRA). 2006. EMF Monitoring on Amtrak's Northeast Corridor: Post Electrification Measurements and Analysis. U.S. Department of Transportation/Federal Railroad Administration Report RDV-06/01. October 2006. 2011. Federal Railroad Administration, DOT, Rules, Standards and Instructions Governing the Installation, Inspection, Maintenance, and Repair of Signal and Train Control Systems, Devices, and Appliances. Title 49 C.F.R. Part 236. 2012a. Federal Railroad Administration, DOT, Railroad Locomotive Safety Standards. Title 49 C.F.R., Part 229. April 9, 2012. -. 2012b. Federal Railroad Administration, DOT, Passenger Equipment Safety Standards.
- Golder. 2009. A Review of the Current Scientific Literature on Health Effects of Electrical and Magnetic Fields. November 23, 2009.

Title 49 C.F.R. Part 238. April 9, 2012.

- Institute of Electrical and Electronics Engineers (IEEE). 2002. *IEEE C95.6, IEEE Standard for Safety Levels with Respect to Human Exposure to Electromagnetic Fields, 0-3 kHz, IEEE Std. C95.6-2002.* October 23, 2002.
- ———. 2006. IEEE C95.1, IEEE Standard for Safety Levels with Respect to Human Exposure to Radio Frequency Electromagnetic Fields, 3 kHz to 300 GHz, IEEE Std. C95.1 2005. Apr 19, 2006.
- Knopper, Loren D., Christopher A. Ollson, Lindsay C. McCallum, Melissa L. Whitfield Aslund, Robert G. Berger, Kathleen Souweine, and Mary McDaniel. 2014. "Wind Turbines and Human Health." *Frontiers in Public Health.* June 19, 2014.
- McGill University. 2006. Department of Animal Science Research Reports, Faculty of Agricultural and Environmental Sciences, McGill University.
- National Institute of Environmental Health Sciences (NIEHS). 2002. *Electric and Magnetic Fields Associated with the Use of Electric Power*. National Institute of Environmental Health Sciences/National Institute of Health. June 2002.
- Occupational Safety and Health Administration (OSHA). 2011. 29 C.F.R. 1910.97, Occupational Safety and Health Administration, Nonionizing Radiation, Title 29 CFR, Chapter 17, Part 1910.97.
- Severson, R.K., R.G. Stevens, W.T. Kane, D.B. Thomas, L. Heuser, S. Davis, L.E. Sever. 1988. "Acute Nonlymphocytic Leukemia and Residential Exposure to Power Frequency Fields." *Am. J. Epidemiol.* V128(1) pp 10–20. July 1988.



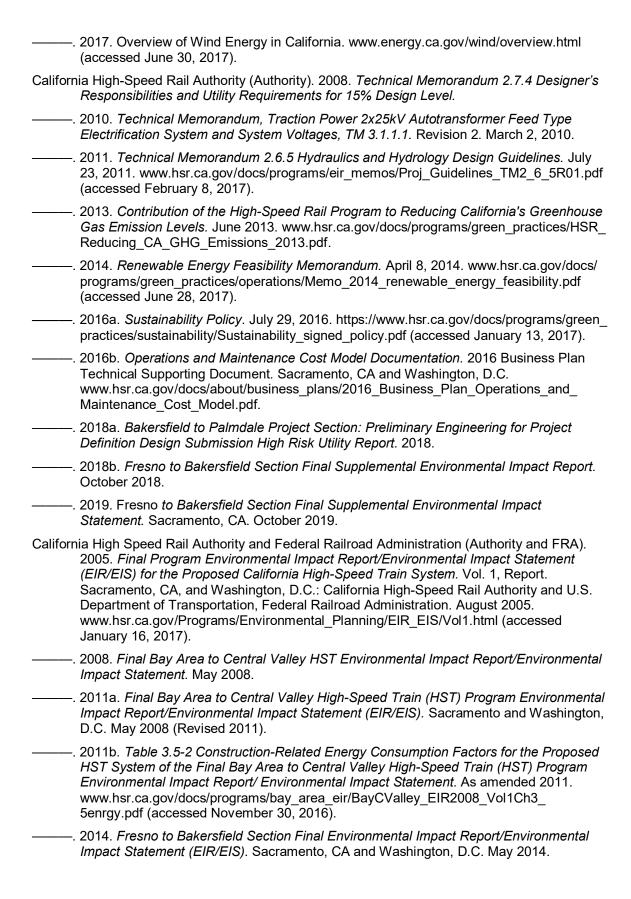
Section 3.6: Public Utilities and Energy

- Antelope Valley East Kern Water Agency. 2015. 2015 Urban Water Management Plan. June 2016. www.avek.org/fileLibrary/file 476.pdf (accessed August 2, 2016).
- Arvin-Edison Water Storage District. 2015. Water Management Plan Update, Amended October 2015. https://aewsd.org/wp-content/uploads/Water-Management-Plan-Update.pdf (accessed January 24, 2020).
- Bureau of Transportation Statistics. 2014. *Table 4-20: Energy Intensity of Passenger Modes (Btu per passenger mile)*. https://www.rita.dot.gov/bts/sites/rita.dot.gov.bts/files/publications/national transportation statistics/html/table 04 20.html (accessed January 19, 2017).
- California Air Resources Board (CARB). 2010. Resolution 10-23: Regulation for a California Renewable Electricity Standard. https://ww3.arb.ca.gov/regact/2010/res2010/res1071.pdf (accessed January 24, 2020).
- 2016a. California's 2000-2014 Greenhouse Gas Emission Inventory.
 2016b. California's 2000-2014 Greenhouse Gas Emission Inventory: Technical Support Document. https://www.arb.ca.gov/cc/inventory/doc/methods_00-14/ghg_inventory_00-14_technical_support_document.pdf (accessed May 8, 2019).
 California Department of Resources Recycling and Recovery. 2011. Solid Waste Characterization Database Waste Disposal Rates for Business Types. https://www2.calrecycle.ca.gov/
- . 2016a. CALGreen Construction Waste Management Requirements. September 7, 2016. www.calrecycle.ca.gov/LGCentral/Library/CandDModel/Instruction/FAQ.htm#CALGreen (accessed January 13, 2017).
- ——. 2016b. SWIS Facility/Site Search. www.calrecycle.ca.gov/SWFacilities/Directory/Search.aspx (accessed November 30, 2016).

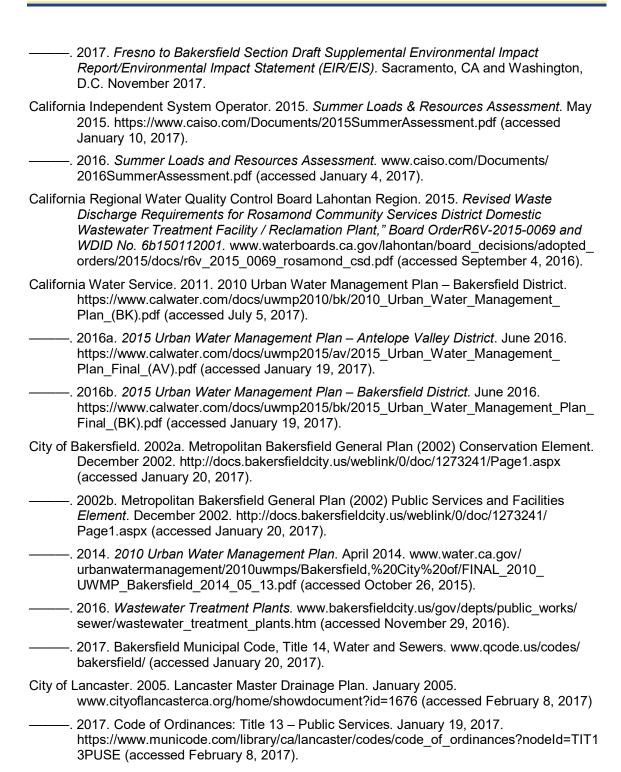
WasteCharacterization (accessed October 28, 2015).

- California Department of Water Resources. 2010. *California State Water Project Overview*. August 11, 2010. www.water.ca.gov/swp/ (accessed January 4, 2017)
- . 2015. Arvin-Edison Water Storage District Water Management Plan Update. October 2015. www.water.ca.gov/wateruseefficiency/sb7/docs/2015/ 2011WMPlanAmended.Oct.2015.Edited.pdf (accessed January 19, 2017).
- California Energy Commission. 2015. Electricity and Natural Gas Demand Forecast. November 3, 2015. https://www.google.com/url?sa=t&rct=j&q=&esrc=s&source=web&cd=3&ved=2ahUKEwj8vujUnZvhAhUMvJ4KHcDNDmEQFjACegQIBBAC&url=https%3A%2F%2Fefiling.energy.ca.gov%2Fgetdocument.aspx%3Ftn%3D203724&usg=AOvVaw3bhH7o9R00z 2NffcKZHy2h (accessed January 6, 2017).
- 2016a. 2015 Electricity Consumption by County. http://ecdms.energy.ca.gov/elecbycounty.aspx (accessed January 4, 2016).
- 2016b. Transportation Energy Demand Forecast, 2016-2026. February 26, 2016. http://docketpublic.energy.ca.gov/PublicDocuments/15-IEPR-10/TN210539_ 20160226T101946_Transportation_Energy_Demand_Forecast_20162026.pdf (accessed January 6, 2017).
- ——. 2016c. *Tracking Progress Statewide Energy Demand*. April 2016. www.energy.ca.gov/renewables/tracking_progress/ (accessed November 30, 2016)
- ———. 2016d. 2015 Total Electricity System Power. July 2016. www.energy.ca.gov/almanac/electricity data/total system power.html (accessed November 30, 2016)
- ——. 2016e. Supply and Demand of Natural Gas in California. www.energy.ca.gov/almanac/naturalgas_data/overview.html (accessed December 30, 2016).



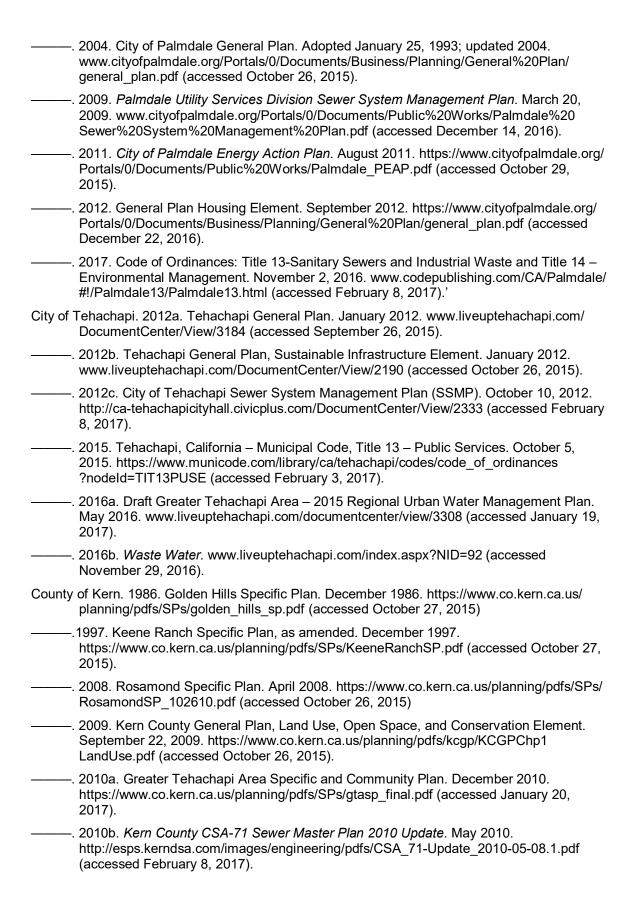




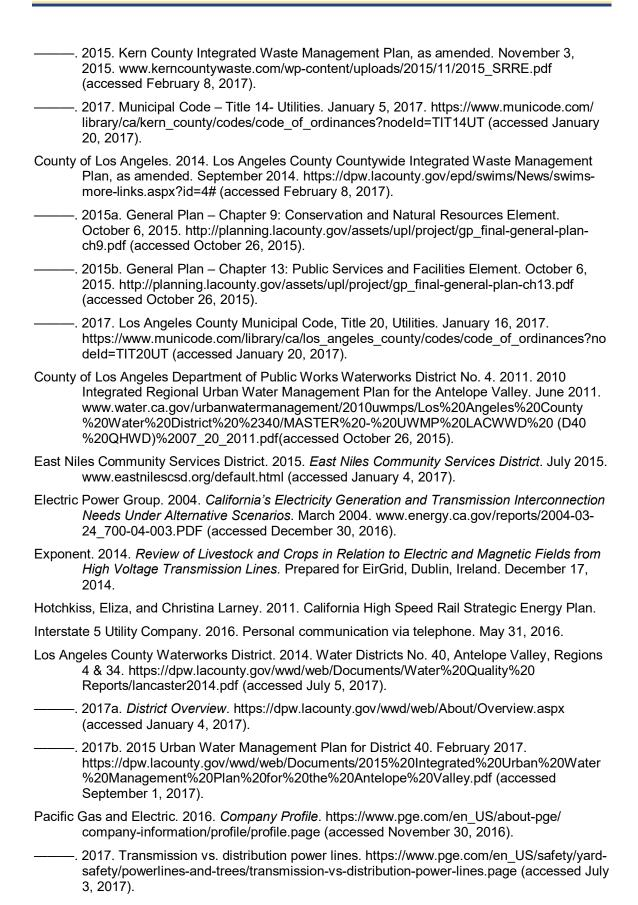


- City of Lancaster Development Services Department. 2009. City of Lancaster General Plan 2030. www.cityoflancasterca.org/about-us/departments-services/development-services/planning/general-plan-2030 (accessed October 27, 2015)
- City of Palmdale. 1993. Planning Department. Palmdale General Plan. Palmdale, CA: City of Palmdale. January 25, 1993. https://www.cityofpalmdale.org/Portals/0/Documents/Business/Planning/General%20Plan/general_plan.pdf (accessed October 27, 2015).











Palmdale Water District. 2010. Palmdale Water District Recycled Water Facilities Plan. February 2010. www.palmdalewater.org/wp-content/uploads/2014/08/Facilities Master Plan.pdf (accessed December 22, 2016). 2016. 2015 Urban Water Management Plan. June 2016. https://www.palmdalewater.org/ wp-content/uploads/2016/10/PWD 2015UWMP Final June2016.pdf (accessed January 19, 2017). -. 2017. Water Supply. https://www.palmdalewater.org/about/water-supply/ (accessed July 5, 2017). Project Clean Air. 2015. San Joaquin Valley Clean Cities Coalition. http://projectcleanair.us/sjvccc/ (accessed July 5, 2017). Rosamond Community Services District. 2011. Urban Water Management Plan 2010. June 2011. www.water.ca.gov/urbanwatermanagement/2010uwmps/Rosamond%20Community%20 Services%20District/Compiled%20-%20Rosamond%20CSD%20UWMP% 202010asm.pdf (accessed January 19, 2017). . 2017. Water. www.rosamondcsd.com/our-services/water (accessed January 4, 2017). Sanitation Districts of Los Angeles County. 2016a. Lancaster Water Reclamation Plant. www.lacsd.org/wastewater/wwfacilities/antelope valley water reclamation plants/ lancaster wrp.asp (accessed November 29, 2016). -. 2016b. *Palmdale Water Reclamation Plant*. http://rg/wastewater/wwfacilities/antelope valley water reclamation plants/palmdale wrp.asp (accessed November 29, 2016). Southern California Edison. 2016. "Incorporated Cities and Counties Served by SCE." https://www.sce.com/sites/default/files/inlinefiles/Incorporated_Cities_and_Counties_and_Unicorporated_Areas_Served_by_SCE_0.p df (accessed January 24, 2020). -. 2017. Clean Power. www.sce.com/wps/portal/home/about-us/ (accessed July 3, 2017). State of California. 2017. California Leads the Nation in Distributed Generation. April 30, 2017. www.californiadgstats.ca.gov/ (access June 30, 2017). State Water Resources Control Board. 2016. CA Drinking Water Watch. January 17, 2017. https://sdwis.waterboards.ca.gov/PDWW/JSP/WaterSystemDetail.jsp?tinwsys is number=2381&tinwsys st code=CA (accessed January 4, 2017). Tehachapi-Cummings County Water District. 2017. About Tehachapi-Cummings County Water District. http://tccwd.com/ (accessed January 4, 2017). U.S. Department of Labor. 2017. Illustrated Glossary: Transmission Lines. https://www.osha.gov/ SLTC/etools/electric power/illustrated glossary/transmission lines.html (accessed July 3, 2017). U.S. Department of Transportation. 2016. Table 4-20 Energy Intensity of Passenger Modes (Btu per passenger-mile). https://www.rita.dot.gov/bts/sites/rita.dot.gov.bts/files/ publications/national transportation statistics/html/table 04 20.html (accessed January 20, 2017). U.S. Energy Information Administration. 2014. Energy Explained – Units and Calculators. December 15, 2014. www.eia.gov/energyexplained/index.cfm?page=about btu (accessed February 7, 2017). 2015. Table C7. Industrial Sector Energy Consumption Estimates. https://www.eia.gov/ state/seds/sep sum/html/pdf/sum btu ind.pdf (accessed July 25, 2017).

2016a. State Energy Consumption Estimates, 1960 through 2014, DOE/EIA0214 (2014).
 June 2016. https://www.eia.gov/state/seds/sep_use/notes/use_print.pdf (accessed)

January 4, 2016).



- —. 2016b. California State Profile and Energy Estimates 2014. October 20, 2016. www.eia.gov/state/?sid=CA (accessed November 30, 2016). —. 2016c. Natural Gas Consumption by End Use (California). December 30, 2016. https://www.eia.gov/dnav/ng/ng cons sum dcu SCA a.htm (accessed December 30, 2016). —. 2016d. Natural Gas Summary (California). December 30, 2016. https://www.eia.gov/ dnav/ng/ng sum Isum dcu SCA a.htm (accessed December 30, 2016). —. 2016e. California -Profile Overview. https://www.eia.gov/state/?sid=CA#tabs-2 (accessed November 30, 2016). ——. 2016f. State Energy Data 2014: Consumption. www.eia.gov/state/seds/sep_sum/html/ pdf/sum btu tra.pdf (accessed January 4, 2016). 2016g. State Energy Data 2014: Updates by Energy Source. https://www.eia.gov/state/ (accessed January 4, 2016). 2017a. Annual Energy Outlook 2017 with projections to 2050. January 5, 2017. www.eia.gov/outlooks/aeo/pdf/0383(2017).pdf (accessed January, 10, 2017). —. 2017b. Table C 11. Energy Consumption Estimates by Source, Ranked by State, 2015. 2017b. https://www.eia.gov/state/seds/data.php?incfile=/state/seds/sep_sum/html/rank use source.html&sid=US (accessed July 3, 2017).
- Vallecitos Water District. 2010. Vallecitos Water District Water, Wastewater, and Recycled Water Master Plan Chapter 6.0 Wastewater Planning Criteria. November 2010. www.vwd.org/departments/engineering/capital-facilities/master-plan (accessed October 6, 2016).
- Waste Management. 2015. Chemical Waste Management, Inc. Kettleman Hills. https://www.wmsolutions.com/pdf/brochures/CWM_Kettleman_Hills_Brochure.pdf (accessed July 7, 2011).
- Water Association of Kern County. 2017a. *Kern Delta Water District*. 2017a. www.wakc.com/whos-who/kern-delta-water-district/ (accessed January 4, 2017).
- ——. 2017b. *Water in Kern County*. 2017. www.wakc.com/water-overview/kern-county/ (accessed January 19, 2017).
- Weare, Christopher. 2003. *The California Electricity Crisis: Causes and Policy Options. San Francisco: Public Policy Institute of California*. www.sh.ppic.org/content/pubs/report/R 103CWR.pdf (accessed December 30, 2016).
- Western Electricity Coordinating Council. 2010. 2010 Power Supply Assessment, as amended. September 27, 2010. https://www.wecc.biz/Reliability/2010_PowerSupplyAssessment.pdf (accessed December 30, 2016).

Section 3.7: Biological Resources and Wetlands

- Beier, P., and S. Loe. 1992. "A Checklist for Evaluating Impacts to Wildlife Movement Corridors." Wildlife Society Bulletin 20:434-440.
- Beier, P., and R.F. Noss. 1998. "Do Habitat Corridors Provide Connectivity?" *Conservation Biology* 12:1241–1252.
- Beier, Paul, Dan Majka, and Wayne Spencer. 2008. "Forks in the Road: Choices in Procedures for Designing Wildland Linkages." *Conservation Biology* 22:836-851. http://web.a.ebscohost.com.ezproxy2.library.colostate.edu:2048/ehost/pdfviewer/pdfviewer?sid=d196aaf4-36f6-4e5e-aadc-d1e2cb368405%40sessionmgr4007&vid=0&hid=4204.
- Bennett, A.F. 1999. *Linkages in the Landscape. The Role of Corridors and Connectivity in Wildlife Conservation*. The World Conservation Union, Gland, Switzerland.



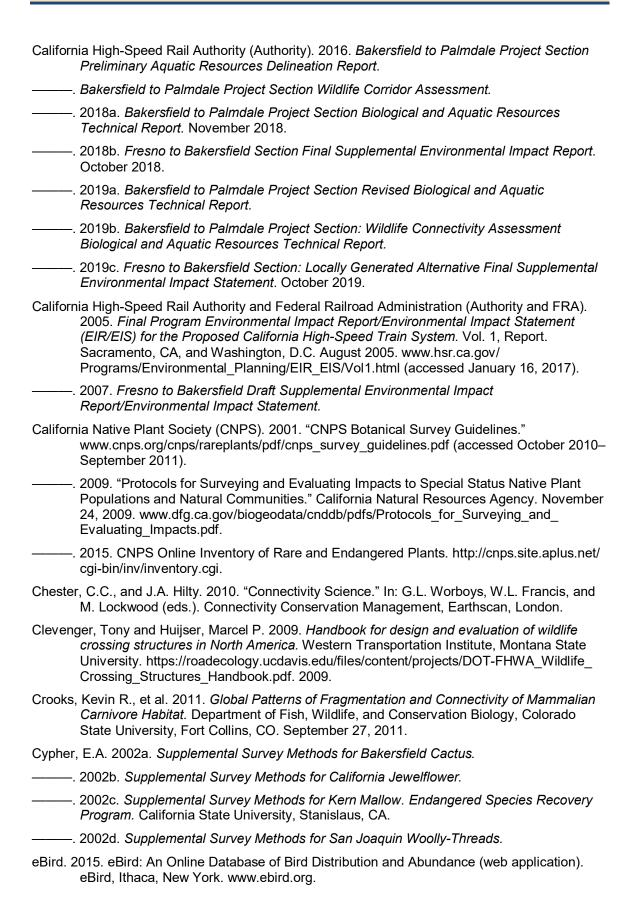
- Buck-Diaz, Jennifer, Scott Batiuk, and Julie M. Evens. 2012. Vegetation Alliances and Associations of the Great Valley Ecoregion, California. California Native Plant Society. Sacramento, CA (for Ericameria linearifolia—Peritoma arboria Alliance description). Bureau of Land Management (BLM), 2009, "Survey Protocols Required for NEPA/ESA Compliance for BLM Special Status Plant Species." BLM Manual Handbook H-6840-1, Memorandum No. CA-2009-026. July 7, 2009. -. 2010. "Survey Protocols Required for NEPA/ESA Compliance for BLM Special Status Plant Species." BLM Manual Handbook H-6840-1, Information Bulletin No. CA-2010-012. March 12, 2010. -. 2016. Desert Renewable Energy Conservation Plan. www.drecp.org/finaldrecp/. CalFish. 2009. A Cooperative Anadromous Fish and Habitat Data Program Database. www.calfish.org/. California Department of Fish and Game (CDFG). 1988. A Guide to Wildlife Habitats of California. K.E. Mayer and W.F. Laudenslayer, Jr. (eds.). State of California, Resources Agency, Department of Fish and Game Sacramento, CA. 166 pp. www.dfg.ca.gov/ biogeodata/cwhr/wildlife habitats.asp. -. 1994. Staff Report regarding Mitigation for Impacts to Swainson's Hawks (Buteo swainsonii) in the Central Valley of California, Appendix W: State Fish and Game Staff Report Regarding Mitigation for Impacts to Swainson's Hawks in the Central Valley of California. November 1, 1994. -. 2000. Guidelines for assessing effects of proposed projects on Rare, Threatened, and Endangered plants and natural communities. 2005. California Wildlife Relationships. Version 8.1. California Interagency Wildlife Task Group. Sacramento, CA. . 2008a. California Wildlife Habitat Relationships System hexagon intersections of species ranges. GIS data. Biogeographic Data Branch. Sacramento, CA. —. 2008b. Complete List of Amphibian, Reptile, Bird, and Mammal Species in California. September 2008 (updated). —. 2010. The Vegetation Classification and Mapping Program: Natural Communities List Arranged Alphabetically by Life Form. September 2010. www.dfg.ca.gov/biogeodata/ vegcamp/pdfs/natcomlist.pdf. -. 2011. California Natural Diversity Database (CNDDB). Rarefind query of the USGS 7.5minute quads nine-quad review area and GIS query of occurrences within a 10-mile buffer of the various project alignments. Rarefind Version 3.0.5. Wildlife and Habitat Data Analysis Branch, May 2011. California Department of Fish and Wildlife (CDFW). 2012. Staff Report on Burrowing Owl Mitigation. . 2015. California Natural Diversity Database, Special Animals List. July 2015. Periodic publication. 65 pp. 2016. California Natural Diversity Database. Rarefind query of the USGS 7.5-minute quads nine-quadrangle review area and GIS query of occurrences within a 10-mile buffer
- California Department of Transportation (Caltrans). 2014–2015. Roadkill Data.

Wildlife, Wildlife and Habitat Data Analysis Branch.

California Energy Commission and California Department of Fish and Game. 2010. Swainson's Hawk Survey Protocols, Impact Avoidance, and Minimization Measures for Renewable Energy Projects in the Antelope Valley of Los Angeles and Kern Counties, California.

of the various project alignments. Rarefind Version 5. California Department of Fish and







- Federal Geographic Data Committee. 2013. Classification of Wetlands and Deepwater Habitats of the United States. Adapted from Cowardin, Carter, Golet, and LaRoe (1979). U.S. Fish and Wildlife Service, Federal Geographic Data Committee, Wetlands Subcommittee. August 2013. https://www.fws.gov/wetlands/documents/Classification-of-Wetlands-and-Deepwater-Habitats-of-the-United-States-2013.pdf.
- Federal Railroad Administration. 2005. *High-Speed Ground Transportation Noise and Vibration Impact Assessment Manual*.
- Gregory, Stanley V., Frederick J. Swanson, W. Arthur McKee, and Kenneth W. Cummins. 1991. "An Ecosystem Perspective of Riparian Zones" (Cover Story). *BioScience*, Volume 41, No. 8, pp. 540(12). September 1991. InfoTrac OneFile. Thomson Gale. University of Vermont Libraries. May 10, 2007. http://find.galegroup.com/itx/infomark.do?&contentSet=IACDocuments&type=retrieve&tabID=T002&podId=ITOF&docId=A11242798&source=gale&srcprod=ITOF&userGroupName=vol b92b&version=1.0.
- Griggs, T.F. 2009. California Riparian Habitat Restoration Handbook. 2nd edition. 83 pp.
- Lichvar, R.W., and J.T. Kartesz. 2009. North American Digital Flora: National Wetland Plant List, Version 2.4.0. U.S. Army Corps of Engineers, Engineer Research and Development Center, Cold Regions Research and Engineering Laboratory, Hanover, NH, and BONAP, Chapel Hill, NC. https://wetland_plants.usace.army.mil.
- LSA. 2016. Technical Memorandum to T.Y. Lin International. Detailed Methodology for Delineating Certain Claypans as Aquatic Resources (including Wetlands) and Jurisdictional Waters of the State. June 2, 2016.
- Meese, R.J., Shilling, F.M., Quinn, J.F. 2009. *Wildlife Crossings Guidance Manual.* California Department of Transportation, Sacramento, CA. https://roadecology.ucdavis.edu/files/content/projects/CA_Wildlife%20Crossings%20Guidance_Manual.pdf.
- National Research Council (NRC). 2002. *Riparian Areas: Functions and Strategies for Management*. National Academies Press.
- Pagel, J.E., D.M. Whittington, and G.T. Allen. 2010. Interim Golden Eagle Inventory and Monitoring Protocols; and Other Recommendations. Division of Migratory Bird Management, U.S. Fish and Wildlife Service.
- Penrod, K., Cabañero, C., Beier, P., Luke, C., Spencer, W., Rubin, E. 2003. *A Linkage Design for the Tehachapi Connection*. www.scwildlands.org.
- Penrod, K., C. Cabañero, P. Beier, C. Luke, W. Spencer, E. Rubin, and C. Paulman. 2008. A Linkage Design for the Joshua Tree-Twentynine Palms Connection. South Coast Wildlands, Fair Oaks, CA. www.scwildlands.org.
- Penrod, K., Beier, P., Garding, E., Cabañero, C. 2012. *A Linkage Design for the California Desert.* www.scwildlands.org/reports/ALinkageNetworkForTheCaliforniaDeserts.pdf.
- Penrod, K., R. Hunter, and M. Merrifield. 2001. Missing Linkages: Restoring Connectivity to the California Landscape, Conference Proceedings. San Diego Zoo, San Diego, CA. Cosponsored by the California Wilderness Society, The Nature Conservancy, U.S. Geological Survey, Center for Reproduction of Endangered Species, and California State Parks. November 2, 2000. www.scwildlands.org/reports/Missing_Linkages.pdf.
- ——. 2003. South Coast Missing Linkages Project: A Linkage Design for the Tehachapi Connection. South Coast Wildlands Project, Monrovia, CA. www.scwildlands.org/reports/ SCML_Tehachapi.pdf.
- Rowlands, Peter G. 1988. *Alkali Desert Scrub Vegetation*. California Wildlife Habitat Relationships System Technical Paper. Sacramento, CA: California Department of Fish and Wildlife and the California Interagency Wildlife Task Group.



- Sawyer, J., T. Keeler-Wolf, and J. Evans. 2009. *A Manual of California Vegetation. 2nd edition.* California Native Plant Society. Sacramento, CA: California Native Plant Society. 1,300 pp.
- Spencer, W.D., P. Beier, K. Penrod, K. Winters, C. Paulman, H. Rustigian-Romsos, J. Strittholt, M. Parisi, and A. Pettler. 2010. California Essential Habitat Connectivity Project: A Strategy for Conserving a Connected California. Prepared for the California Department of Transportation, California Department of Fish and Game, and Federal Highway Administration. February 2010.
- State Water Resources Control Board. 2017. State Wetland Definition and Procedures for Discharges of Dredged or Fill Materials to Waters of the State. July 21, 2017.
- U.S. Army Corps of Engineers. 1987. *Environmental Laboratory. Corps of Engineers Wetland* +*Delineation Manual.* Technical Report Y 87 1, U.S. Army Engineers Waterways Experiment Station, Vicksburg, Mississippi.
- ——. 2008. Regional Supplement to the Corps of Engineers Wetland Delineation Manual: Arid West Region (Version 2.0). Wetlands Regulatory Assistance Program, Washington, D.C.
- U.S. Department of Transportation (USDOT). 2011. *Wildlife Crossing Structure Handbook:*Design and Evaluation in North America. Western Transportation Institute, Federal Highway Administration, U.S. Department of Transportation. Report No. FHWA-CFL/TD-11-003.
- U.S. Fish and Wildlife Service (USFWS). 1996. *Guidelines for Conducting and Reporting Botanical Inventories for Federally Listed, Proposed and Candidate Plants*. September 23, 1996.
- ——. 1998. Recovery Plan for Upland Species of the San Joaquin Valley, California. U.S. Fish and Wildlife Service, Region 1, Portland, OR. 319 pp.
- ——. 2005. Recovery Plan for Vernal Pool Ecosystems of California and Southern Oregon. U.S. Fish and Wildlife Service, Region 1, Portland, OR. December 15.
- ——. 2010. Preparing for Any Action That May Occur Within the Range of the Mojave Desert Tortoise (Gopherus agassizii). U.S. Fish and Wildlife Service, Pacific Southwest Region, Sacramento, CA. 18 pp.
- ——. 2011a. Standardized Recommendations for Protection of the San Joaquin Kit Fox prior to or during Ground Disturbance. June 2011. Sacramento, CA.
- ———. 2011b. Revised Recovery Plan for the Mojave Population of the Desert Tortoise (Gopherus agassizii). U.S. Fish and Wildlife Service, Pacific Southwest Region, Sacramento, CA. 222 pp.
- ———. 2015. Environmental Conservation Online System, Conserving the Nature of America (ECOS). http://ecos.fws.gov/ecp/.
- ——. 2019. Survey Protocols for the Rusty Patched Bumble Bee (Bombus affinis).
- U.S. Geological Survey. 2015. National Hydrography Dataset (NHD). U.S. Geological Survey in cooperation with the U.S. Environmental Protection Agency. http://nhd.usgs.gov/(accessed in 2013, and in August, September, and October 2015).

Section 3.8: Hydrology and Water Resources

- Antelope Valley-East Kern Water Agency. 2011. 2010 Urban Water Management Plan. Adopted June 20, 2011.
- California Department of Water Resources (DWR). 2004a. "Tehachapi Valley West Groundwater Basin." *California's Groundwater: Bulletin* 118. Updated February 27, 2004.

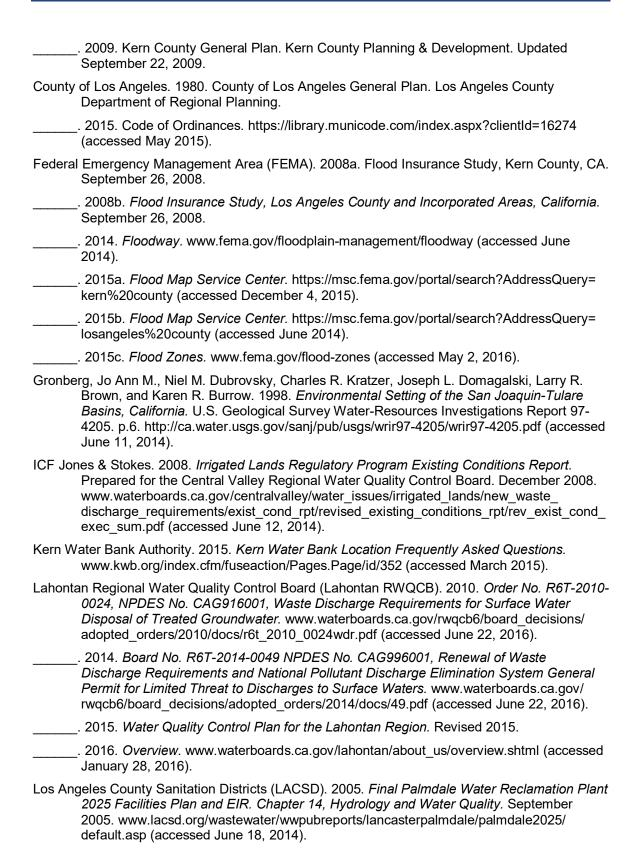


| | . 2004b. "Tehachapi Valley East Groundwater Basin." <i>California's Groundwater: Bulletin</i> 118. Updated February 27, 2004. |
|---------------|--|
| | . 2004c. "Fremont Valley Groundwater Basin." <i>California's Groundwater: Bulletin</i> 118. Updated February 27, 2004. |
| | . 2004d. "Antelope Valley Groundwater Basin." <i>California's Groundwater: Bulletin</i> 118. Updated February 27, 2004. |
| | . 2006. "San Joaquin Valley Groundwater Basin, Kern County Subbasin." <i>California's Groundwater: Bulletin</i> 118. Updated January 20, 2006. |
| | . 2009. Using Future Climate Projections to Support Water Resources Decision Making in California. CEC-500-2009-052-F. August 2009. |
| | . 2010. Lines of Equal Depth to Water in Wells: Unconfined Aquifer, San Joaquin Valley. Spring 2010. |
| | . 2011. Best Available Maps (BAM). http://gis.bam.water.ca.gov/bam (accessed July 2014). |
| | . 2012. Water Data Library. www.water.ca.gov/waterdatalibrary/index.cfm (accessed July 2014). |
| | . 2013. <i>California Water Plan: Update 2013</i> . Bulletin 160-13. www.waterplan.water.ca.gov/cwpu2013/final/index.cfm (accessed June 2014). |
| Californ | nia High-Speed Rail Authority (Authority). 2008. Bay Area to Central Valley HST Final Program Environmental Impact Report/Environmental Impact Statement. May 2008. |
| . | . 2011. <i>Technical Memorandum 2.6.5 Hydraulics and Hydrology Design Guidelines</i> . July 23, 2011. www.hsr.ca.gov/docs/programs/eir_memos/Proj_Guidelines_TM2_6_5R01.pdf (accessed February 8, 2017). |
| | . 2012. Fresno to Bakersfield Hydrology and Water Resources Technical Report. |
| | . 2017a. Bakersfield to Palmdale Project Section Draft Hydrology, Hydraulics, and Drainage Report. |
| | . 2017b. Bakersfield to Palmdale Project Section Draft Preliminary Engineering for Project Definition Floodplain Impact Report. |
| | . 2017c. Bakersfield to Palmdale Project Section Storm Water Management Report. |
| | . 2018a. Bakersfield to Palmdale Project Section Hydrology and Water Resources Technical Report. January 2018. |
| | . 2018b. Fresno to Bakersfield Section Final Supplemental Environmental Impact Report. October 2018. |
| | . 2019a. Bakersfield to Palmdale Project Section: Biological and Aquatic Resources Technical Report. |
| | . 2019b. Bakersfield to Palmdale Project Section: Geology, Soils, and Seismicity Technical Report. |
| | . 2019c. Bakersfield to Palmdale Project Section: Public Utilities and Energy Technical Report. |
| Califorr | nia High-Speed Rail Authority and Federal Railroad Administration (Authority and FRA). 2005. Final Program Environmental Impact Report/Environmental Impact Statement (EIR/EIS) for the Proposed California High-Speed Train System. Vol. 1, Report. Sacramento, CA, and Washington, D.C.: California High-Speed Rail Authority and U.S. Department of Transportation, Federal Railroad Administration, August 2005. |



www.hsr.ca.gov/Programs/Environmental Planning/EIR EIS/Vol1.html (accessed January 16, 2017). 2017. Fresno to Bakersfield Section Draft Supplemental Environmental Impact Report/Environmental Impact Statement. November 2017. California Natural Resources Agency. 2009. 2009 California Climate Adaptation Strategy. www.climatechange.ca.gov/adaptation/strategy/index.html (accessed June 2014). California Public Utilities Commission. 2006. Antelope Transmission Project Segments 2 and 3 Environmental Impact Report. www.cpuc.ca.gov/Environment/info/aspen/atp2-3/EIR/Section%20C/C7-Hydrology.pdf (accessed June 2014). Central Valley Regional Water Quality Control Board (Central Valley RWQCB). 2014. Resolution R5-2014-0041 Amendment to the Water Quality Control Plan for the Sacramento River and San Joaquin River Basins for the Control of Diazinon and Chlorpyrifos Discharges. www.waterboards.ca.gov/centralvalley/board decisions/adopted orders/resolutions/r5-2014-0041 res.pdf (accessed June 6, 2014). 2015a. Order R5-2013-0153-01, amended by Order R5-2015-0079 NPDES NO. CA0083399 Waste Discharge Requirements City of Bakersfield and County of Kern Storm Water Discharges from Municipal Separate Storm Sewer System Kern County. http://waterboards.ca.gov/centralvalley/board decisions/adopted orders/kern/r5-2013-0153-01.pdf (accessed June 22, 2016). . 2015b. Storm Water - MS4 Municipal Program. www.swrcb.ca.gov/centralvalley/water issues/storm water/municipal permits/ (accessed June 6, 2014). . 2015c. TMDL and 303(d) List – TMDL Projects in the Central Valley Region. www.waterboards.ca.gov/centralvalley/water issues/tmdl/central valley projects/ index.shtml (accessed April 7, 2015). _ 2015d. Water Quality Control Plan for the Tulare Lake Basin. Revised June 2015. Central Valley Flood Protection Board (CVFPB), 2014. Index of Maps Designated Floodway. http://cvfpb.ca.gov/maps/designated_floodway/ (accessed June 2014). City of Bakersfield Municipal Code. 2015. www.gcode.us/codes/bakersfield/ (accessed May 2015). City of Bakersfield and County of Kern. 2007. Metropolitan Bakersfield General Plan. Updated December 11, 2007. City of Lancaster. 2009. General Plan 2030. . 2011. Municipal Code. www.cityoflancasterca.org/index.aspx?page=38 (accessed May 2015). City of Palmdale. 1993. Palmdale General Plan. . 2015. Municipal Code. www.codepublishing.com/ca/palmdale.html (accessed May 2015). City of Tehachapi. 2012. Tehachapi General Plan. . 2015. Code of Ordinances. https://www.municode.com/library/ca/tehachapi/codes/ code of ordinances (accessed May 2015). County of Kern. Code of Ordinances. https://www.municode.com/library/ca/kern county/codes/ code of ordinances?nodeld=PR (accessed May 2015). 2008. Planning and Community Development Department. "Water Resources Draft Existing Conditions Report." Greater Tehachapi Area Specific Plan. Kern County, CA.





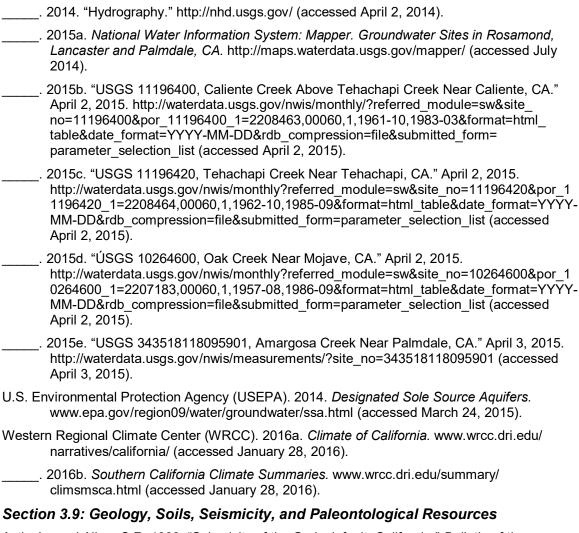


- Los Angeles Department of Water and Power. 2013. Los Angeles Aqueduct.

 https://www.ladwp.com/ladwp/faces/ladwp/aboutus/a-water/a-w-losangelesaqueduct
 jsessionid=nGn2VHKXSqpMFgXWbwzZLJ7v2DJ3PbKTz11fK7vTGyHTsp1dtjZv!469556139?_afrLoop=492638128994055&_afrWindowMode=0&_afrWindowId=null#%40
 %3F_afrWindowId%3Dnull%26_afrLoop%3D492638128994055%26_afrWindowMode%3
 D0%26_adf.ctrl-state%3D15v8l4qk14_4 (accessed June 2014).
- Los Angeles Region, Regional Water Quality Control Board (RWQCB). 2015. Order No R4-2012-0175 as amended by State Water Board Order WQ-2015-0075, NPDES Permit No. CAS004001, Waste Discharge Requirements for Municipal Separate Storm Sewer System (MS4) Discharges within the Coastal Watershed of Los Angeles County, Except those Discharges Originating from the City of Long Beach MS4.

 www.waterboards.ca.gov/losangeles/water_issues/programs/stormwater/municipal/la_ms4/2015/OrderR4-2012-0175-FinalOrderasamendedbyOrderWQ2015-0075.pdf (June 22, 2016).
- Michael, E.D., and D.L. McCann. 1962. *Geology Groundwater Survey—Tehachapi Soil Conservation District, Kern County, California*. Consultant Report. Michael-McCann Associates. 88 p.
- Orme, A. 2004. Lake Thompson, Mojave Desert, California: A Desiccating Late Quaternary Lake System. U.S. Army Engineer Research and Development Center, Hanover, NH. Technical Report ERDC TR-04-1.
- Regional Water Management Group (RWMG). 2013. Antelope Valley Integrated Regional Water Management Plan. 2013.
- State Water Resources Control Board (SWRCB). 2013. Water Quality Order No. 2013-0001-DWQ National Pollutant Discharge Elimination System (NPDES) General Permit No. CAS000004. Waste Discharge Requirements (WDRs) for Storm Water Discharges from Small Municipal Separate Storm Sewer Systems (MS4s) General Permit. www.waterboards.ca.gov/water_issues/programs/stormwater/docs/phsii2012_5th/order_final.pdf (accessed June 22, 2016).
- _____. 2015a. Storm Water Program. www.swrcb.ca.gov/water_issues/programs/stormwater/phase_ii_municipal.shtml (accessed June 6, 2014).
- _____. 2015b. 2012 Integrated Report (Clean Water Act Section 303(d) List/305(b) Report). November 30, 2015. www.waterboards.ca.gov/water_issues/programs/tmdl/integrated2012.shtml (accessed March 2016).
- _____. 2016a. Attachment C Risk Level 1 Requirements. www.waterboards.ca.gov/water_issues/programs/stormwater/docs/constpermits/wqo_2009_0009_att_c.pdf (accessed June 22, 2016).
 - ____. 2016b. Attachment C Risk Level 2 Requirements. www.waterboards.ca.gov/water_ issues/programs/stormwater/docs/constpermits/wqo_2009_0009_att_d.pdf (accessed June 22, 2016).
- _____. 2016c. Attachment C Risk Level 3 Requirements. www.waterboards.ca.gov/water_issues/programs/stormwater/docs/constpermits/wqo_2009_0009_att_e.pdf (accessed June 22, 2016).
- Tehachapi Cummings County Water District (TCCWD). 2016. *Groundwater Management*. tccwd.com/ground-water-managment/ (accessed February 1, 2016).
- U.S. Army Corps of Engineers (USACE). 2006. *Memorandum: Policy and Procedural Guidance for the Approval of Modification and Alteration of Corps of Engineer Projects*. October 23, 2006.
- U.S. Geological Survey (USGS). 2009. "Physiography" http://pubs.usgs.gov/of/2004/1007/mountain.html (accessed April 2, 2014).





- Astiz, L., and Allen, C.R. 1983. "Seismicity of the Garlock fault, California." *Bulletin of the Seismological Society of America*, v. 73, p. 1721–1734.
- Atwater, T. 1989. "Plate Tectonic History of the Northeast Pacific and Western North America." In E.L. Winterer, D.M. Hussong, and R.W. Decker (eds.), *The Geology of North America*, Vol. N, the Eastern Pacific Ocean and Hawaii. Boulder, CO. The Geological Society of America, 55–72. Axelrod, D.I. 1939. A Miocene flora from the western border of the Mojave Desert. Carnegie Institution of Washington Publications. 516:1–129.
- Axelrod, D.I. 1967. "Geologic history of the Californian insular flora." In R.N. Philbrick (ed.), *Proceedings of the Symposium on the Biology of the California Islands,* pp. 267-316. Santa Barbara Botanic Garden, Santa Barbara, CA.
- _____. 1975. "Fossil floras of the California Desert Conservation Area." Contract CA-060-CT8-75, for Bureau of Land Management, Riverside, CA.
- Baron, D., R.M. Negrini, E.M. Golob, D. Miller, A. Sarna-Wojcicki, R.J. Fleck, B. Hacker, and A. Erendi. 2008. "Geochemical correlation and 40Ar/39Ar dating of the Kern River ash bed and related tephra layers; Implications for the stratigraphy of petroleum bearing formations in the San-Joaquin Valley, California." *Quaternary International*, 178:246–50.
- Bartow, J.A. 1981. *Geologic map of the Rio Bravo quadrangle, California*. U.S. Geological Survey Open-File Report, 81–152.



- 1984. Geologic map and cross sections of the southeastern margin of the San Joaquin Valley, California. U.S. Geological Survey Miscellaneous Investigations Series, Map I-1496, scale 1:125,000.
 1986. Geologic maps of the Knob Hill, Pine Mountain, Oil Center and Bena Quadrangles, California. U.S. Geological Survey Open-File Report, 86–188.
 1991. The Cenozoic Evolution of the San Joaquin Valley, California. U.S. Geological Survey Professional Paper 1501.
 Bartow, J.A. and K. McDougall. 1984. "Tertiary stratigraphy of the southeastern San Joaquin
- Bartow, J.A. and K. McDougall. 1984. "Tertiary stratigraphy of the southeastern San Joaquin Valley, California." Contributions to Stratigraphy, Geological Survey Bulletin, 1529-J.
- Bartow, J.A. and G.M. Pittman. 1983. "The Kern River Formation, Southeastern San Joaquin Valley, California." U.S. Geological Survey Bulletin, 1529-D.
- Bateman, P.C. 1992. *Plutonism in the Central Part of the Sierra Nevada Batholith, California.* U.S. Geological Survey Professional Paper 1483.
- Bell, C.J., E.L. Lundelius, Jr., A.D. Barnosky, R.W. Graham, E.H. Lindsay, D.R. Ruez, Jr., H.A. Semken, Jr., S.D. Webb, and R.J. Zakrzewski. 2004. "The Blancan, Irvingtonian, and Rancholabrean Mammal Ages." In Woodburne, M.O. (ed.) *Late Cretaceous and Cenozoic Mammals of North America: Biostratigraphy and Geochronology.* Columbia University Press, New York, pp. 232-314.
- Bernard, S., K. Benzerara, O. Beyssac, N. Menguy, F. Guyot, G.E. Brown, Jr., and B. Goffe. 2007. "Exceptional preservation of fossil plant spores in high-pressure metamorphic rocks." *Earth and Planetary Science Letters* 262:257–272.
- Black, C.C. 1963. "A review of the North American Tertiary Sciuridae." *Bulletin of the Museum of Comparative Zoology*, 130(3):111–48.
- Busch, L.L. 2009. *Update of Mineral Land Classification: Aggregate Materials in the Bakersfield Production-Consumption Region, Kern County, California*. California Geological Survey Special Report 210. 2009.
- Buwalda, J.P. 1916. New mammalian faunas from Miocene sediments near Tehachapi Pass in the southern Sierra Nevada. University of California Publications, Bulletin of the Geology Department, 10(6):75-85.
- _____. 1954. *Geology of the Tehachapi Mountains, California*. California Division of Mines and Geology Bulletin, 170(1):131–42.
- Buwalda, J.P. and G.E. Lewis. 1955. *A new species of Merychippus*. U.S. Geological Survey Professional Paper, 264-G:147–52.
- California Department of Conservation. 1980. Geothermal Resources of California. Scale 1:750,000.
- California Department of Transportation (Caltrans). 2003a. Construction Site Best Management Practice (BMP) Field Manual and Troubleshooting Guide.
- _____. 2003b. Caltrans Construction Site Best Management Practices (BMPs) Manual.
- _____. 2012. Standard Environmental Reference: Caltrans Environmental Handbook. Volume 1, Chapter 8: Paleontology.
- _____. 2014. Standard Environmental Reference, Environmental Handbook Vol. 1, Chapter 8 Paleontology.
- California Division of Mines and Geology (CDMG). 1964. Geologic Map of California, Bakersfield Sheet. Map scale 1:250,000.
- California Geological Survey (CGS). 1997. Fault-Rupture Hazard Zones in California. Special Report 42.



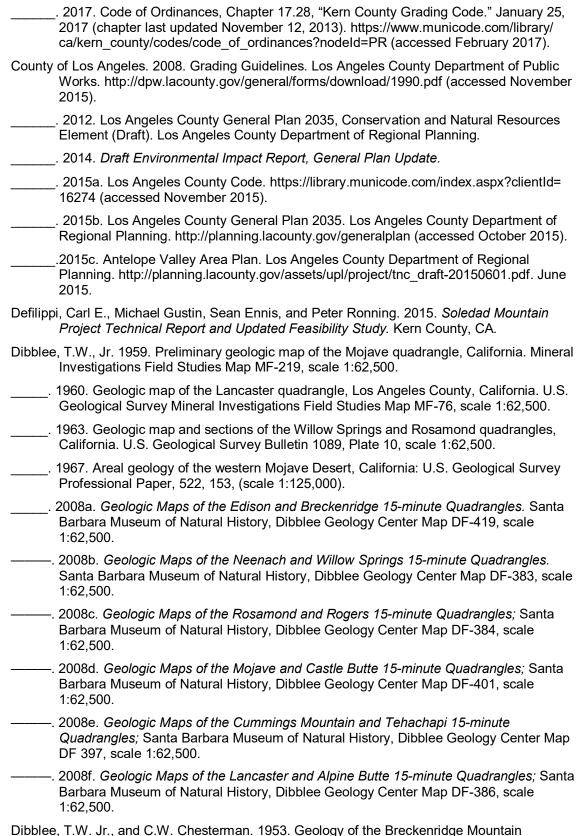
| 2002. California Geomorphic Provinces. Note 36. |
|---|
| . 2003. "California Probabilistic Seismic Hazards Assessment." http://redirect.conservation.ca.gov/cgs/rghm/pshamap/pshamain.html (accessed September 23, 2009). |
| 2005a. Seismic Hazard Zone Report for the Lancaster West 7.5-Minute Quadrangle, Los Angeles County, California. |
| 2005b. Seismic Hazard Zone Report for the Rosamond 7.5-Minute Quadrangle, Los Angeles County, California. |
| California High-Speed Rail Authority (Authority). 2009a. <i>Technical Memorandum 2.10.4, Interim Seismic Design Criteria</i> . Sacramento, CA and Washington, D.C.: California High-Speed Rail Authority and U.S. Department of Transportation, Federal Railroad Administration, Rev R1, June 8, 2009. |
| 2009b. Technical Memorandum 2.9.3, Fault Rupture Analysis and Mitigation. Sacramento, CA and Washington, D.C.: California High-Speed Rail Authority and U.S. Department of Transportation, Federal Railroad Administration. June 11, 2009. Revised June 3, 2011. |
| 2010. Technical Memorandum 2.9.10, Geotechnical Analysis and Design Guidelines. Sacramento, CA and Washington, D.C.: California High-Speed Rail Authority and U.S. Department of Transportation, Federal Railroad Administration. June 11, 2010. Revised May 22, 2011. |
| 2014. Technical Memorandum 2.10.6, Fault Rupture Analysis and Mitigation. Sacramento, CA and Washington, D.C.: California High-Speed Rail Authority and U.S. Department of Transportation, Federal Railroad Administration, Rev R1, May 13, 2014. |
| 2016a. Bakersfield to Palmdale Project Section: Geologic and Seismic Hazards Report. Sacramento and Washington, D.C.: California High-Speed Rail Authority and U.S. Department of Transportation, Federal Railroad Administration. June 2016. |
| 2016b. Bakersfield to Palmdale Project Section: Feasibility Geotechnical Data Report. Sacramento and Washington, D.C.: California High-Speed Rail Authority and U.S. Department of Transportation, Federal Railroad Administration. August 2016. |
| 2016c. Bakersfield to Palmdale Project Section: Geology, Soils, and Seismicity Technical Report. |
| ——. 2017. Fresno to Bakersfield Section: Supplemental Environmental Impact Report/ Environmental Impact Statement Noise and Vibration Technical Report. |
| 2018a. Bakersfield to Palmdale Project Section Hydrology and Water Resources Technical Report. January 2018. |
| 2018b. Fresno to Bakersfield Section Final Supplemental Environmental Impact Report. October 2018. |
| 2019. Bakersfield to Palmdale Project Section: Paleontological Resources Technical Report. |
| California High-Speed Rail Authority and Federal Railroad Administration (Authority and FRA). 2005. Final Program Environmental Impact Report/Environmental Impact Statement (EIR/EIS) for the Proposed California High-Speed Train System. Vol. 1, Report. Sacramento, CA, and Washington, D.C.: California High-Speed Rail Authority and U.S. Department of Transportation, Federal Railroad Administration. August 2005. www.hsr.ca.gov/Programs/Environmental_Planning/EIR_EIS/Vol1.html (accessed January 16, 2017). |
| ——. 2008. Final Bay Area to Central Valley HST Environmental Impact Report/Environmental Impact Statement. May 2008. |



- _____. 2017. Fresno to Bakersfield Section Draft Supplemental Environmental Impact Report/ Environmental Impact Statement.
- California Office of Emergency Services. 2015. Dam Inundation Area for Blackburn Dam, Version FY 2014. September 2015.
- California Office of Mine Reclamation. 2001. Abandoned Mines Lands Unit, Topographically Occurring Mine Symbols data set.
- Cassiliano, M.L. 1999. "Biostratigraphy of Blancan and Irvingtonian mammals in the Fish Creek-Vallecito Creek section, southern California, and a review of the Blancan-Irvingtonian boundary." *Journal of Vertebrate Paleontology*, 19(1):169-186.
- Central Sierra Environmental, LLC. 2007. *Preliminary Site Assessment Report: Loop Ranch Cinnabar Mine Tailings*. June 25, 2007.
- City of Bakersfield and County of Kern. 2007. Metropolitan Bakersfield General Plan. Updated December 11, 2007.
- City of Lancaster. 2009. General Plan 2030.
- _____. 2011. Municipal Code. www.cityoflancasterca.org/index.aspx?page=38 (accessed November 2015).
- City of Palmdale. 2015. Municipal Code. www.codepublishing.com/ca/palmdale.html (accessed November 2015).
- City of Palmdale City Council. 1993. Palmdale General Plan.
- City of Tehachapi. 2012. Tehachapi General Plan. Prepared by Moule & Polyzoides Architects and Urbanists for the City of Tehachapi, CA.
- _____. 2015. Code of Ordinances. https://www.municode.com/library/ca/tehachapi/codes/code_of_ordinances (accessed November 2015).
- Clark, M.M., and K.R. Lajoie. 1974. Holocene behavior of the Garlock fault: Geological Society of America, Abstracts with Programs, v. 6, p. 156-157.
- Clark, M.M., K.K. Harms, J.J. Lienkaemper, D.S. Harwood, K.R. Lajoie, J.C. Matti, J.A. Perkins, M.J. Rymer, A.M. Sarna-Wojcicki, R.V. Sharp, J. Simms, J.C. Tinsley III, and J.I. Ziony. 1984. *Preliminary slip-rate table and map of Late Quaternary faults of California*. U.S. Geological Open-File Report 84–106, 12 pp.
- Cogstone Resource Management. 2013. Bakersfield to Palmdale Section: California High-Speed Train Project EIR/EIS. Technical Report (Draft).
- Colbert, E.H. 1938. Pliocene peccaries from the Pacific coast region of North America.

 Contributions to Paleontology. Carnegie Institution of Washington, 487(6):241-69.
- Cole, J.W. 1988. *Mineral Land Classification: Aggregate Materials in the Bakersfield Production-Consumption Region*. California Division of Mines and Geology, Special Report 147.
- County of Kern. 2007. Metropolitan Bakersfield General Plan, Chapter II: Land Use Element. https://www.co.kern.ca.us/planning/pdfs/mbgp/MBGPChapterII.pdf (page II-18) (accessed December 2015).
- _____. 2009a. Kern County General Plan. Kern County Planning & Community Development. Updated September 22, 2009.
- _____. 2009b. Kern County General Plan, Land Use Element. Kern County Planning & Community Development. www.co.kern.ca.us/planning/pdfs/kcgp/ KCGPChp1LandUse.pdf (page 67) (accessed December 2015).





quadrangle. California Division of Mines, Bulletin 168, Plate 1, scale 1:62,500.



- Dibblee, T.W., Jr. and G.P. Louke. 1970. Geologic map of the Tehachapi quadrangle, Kern county, California. U.S. Geological Survey Miscellaneous Geologic Investigations, Map I 607, scale 1:62,500.
- Dibblee, T.W. and J.A. Minch. 2008. Geologic map of the Cummings Mountain and Techachapi [Tehachapi] 15-minute quadrangles, Kern County, California: Dibblee Geological Foundation, Dibblee Foundation Map DF-397, scale 1:62,500.
- Dibblee, T.W. Jr., and A.H. Warne. 1970. Geologic Map of the Cummings Mountain Quadrangle, Kern County, California. U.S. Geological Survey Miscellaneous Geologic Investigations Map I-611, scale 1:24,000.
- _____. 1988. "Inferred relationship of the Oligocene to Miocene Bealville Fanglomerate to the Edison Fault, Caliente Canyon area, Kern County, California." In S.A. Graham (ed.) Studies of the Geology of the San Joaquin Basin. Pacific Section of the Society of Economic Paleontologists and Mineralogists, Los Angeles, CA, pp.223-31.
- Division of Oil, Gas, and Geothermal Resources (DOGGR). 2002. Geothermal Map of California, S 11, scale 1:1,500,000.
- Earth Mechanics, Inc. 2016. Draft Geologic and Seismic Hazards Report.
- Frick, C. 1921. Extinct vertebrate faunas of the badlands of Bautista Creek and San Timoteo Canyon, southern California. University of California Publications in Geology, 12(5):277-424.
- Gensler, P.A. 2002. "The vertebrate fauna (late-Irvingtonian, mid-Pleistocene) of Ash Wash, Coyote Badlands, Anza-Borrego Desert State Park, California." *Journal of Vertebrate Paleontology*, 22(3):58A.
- Golden Queen Mining Company. 2019. "Soledad Mountain." https://www.goldenqueen.com/project/soldedad-mountain. (Accessed April 11, 2019).
- Graham, S.A., A.R. Carroll, and G.E. Miller. 1988. "Kern River Formation as a record of uplift and glaciation of the southern Sierra Nevada." In Graham, S.A., and H.C. Olson (eds.) *Studies of the Geology of the San Joaquin Basin.* Pacific Section of the Society of Economic Paleontologists and Mineralogists, Los Angeles, CA, pp.319-320.
- Gutierrez, C., W. Bryant, G. Saucedo, and C. Wells. 2010. Geologic Map of California. California Geological Survey California Geologic Data Map Series, Map No. 2. Map Scale: 1: 750,000.
- Hall, E.R. 1930. "A bassarisk and new mustelid from the Later Tertiary of California." *Journal of Mammalogy,* 11(1):23-6.
- Hernandez, J.L., C.I. Gutierrez, and G.J. Saucedo. 2010. Geologic map of the Lancaster West 7.5' quadrangle, Los Angeles County, California: A digital database. Version 1.0. California Geological Survey.
- ____. 2013. Geologic map of the Ritter Ridge 7.5' Quadrangle, Los Angeles County, California: A digital database. Version 1.1. California Geological Survey.
- Hoffmeister, D.F. 1945. "Cricetine rodents of the Middle Pliocene of the Mulholland Fauna, California." *Journal of Mammalogy*, 26(2):186-91.
- Howard, H. 1936. "A new fossil bird locality near Playa del Rey, California, with description of a new species of sulid." *The Condor,* 38(5):211-14.
- Jefferson, G.T. 1985. "Review of the Late Pleistocene avifauna from Lake Manix, central Mojave Desert, California." *Contributions in Science*, Natural History Museum of Los Angeles County, 362:1-13.



- Kelly, T.S. 1998. "New middle Miocene equid crania from California and their implications for the phylogeny of the Equini." Contributions in Science, Los Angeles County Museum, 473:1-44.
- Koehler, B. 1999. *Mineral Land Classification of Southeastern Kern County, California*. California Geological Survey Open-File Report 99-15.
- Kottachchi, N., R.G. Dundas, and J.A. Canchola. 2009. *Platygonus cf. P. vetus from the middle Pleistocene (late Irvingtonian) Fairmead Landfill locality, Madera County, California.*Abstracts with Programs Geological Society of America 41(7):453.
- Lancaster, J.T. 2011. Preliminary geologic map of the Lancaster East 7.5' quadrangle, Los Angeles County, California: A digital database. Version 1.0. California Geological Survey.
- LaViolette, J.W. 1981. Holocene and late Pleistocene displacement history of the western Garlock fault: California State University, Long Beach, unpublished M.S. thesis, 72 p. 1981.
- Lawson, A.C. 1906. *The geomorphogeny of the Tehachapi Valley System.* Bulletin of the University of California Publications, Department of Geology, 4(19):431-62.
- Lofgren, Ben E. 1975. Land Subsidence Due to Ground-Water Withdrawal, Arvin-Maricopa Area, California. U.S. Department of the Interior Geological Survey Professional Paper 437-D.
- MacKevett, Jr., E.M. 1960. "Geology and ore deposits of the Kern River uranium area, California."
 U.S. Geologic Survey and U. S. Atomic Energy Commission, *Contributions to the Geology of Uranium*, Geological Survey Bulletin 1087-F.
- Madugo, C.M., J.F. Colan, R.D. Hartleb. 2012. "New Paleoearthquake Ages from the Western Garlock Fault:Implications for Regional Earthquake Occurrence in Southern California." Bulletin of the Seismological Society of America.
- McGill, S.F. 1992. *Paleoseismology and neotectonics of the central and eastern Garlock fault, California.* Ph.D. Thesis, Institute of Technology, Pasadena, CA, 259 pp.
- _____. 1994, Preliminary slip rate and recurrence interval for the western Garlock fault system near Lone Tree Canyon, California. Geological Society of America Abstracts with Programs, v. 26, no. 2, p. 72.
- McGill, S.F., and K. Sieh. 1991. "Surficial offsets on the central and eastern Garlock fault associated with prehistoric earthquakes." *Journal of Geophysical Research* 96, pp. 21,597–21,621.
- Mensing, S. 2005. "The History of Oak Woodlands in California, Part I: the Paleoecologic Record." *The California Geographer* 45:1-38.
- _____. 2014. The Paleo History of Oaks. Proceedings of the Seventh California Oak Symposium: Managing Oak Woodlands in a Dynamic World. November 3–6, 2014. Visalia Convention Center, Visalia, CA. U.S. Department of Agriculture, Pacific Southwest Research Station, General Technical Report PSW-GTR-251, pp. 35–47.
- Merriam, J.C. 1916. "Mammalian remains from the Chanac Formation of the Tejon Hills, California." University of California Publications, *Bulletin of the Department of Geology*, 10(8):111-27.
- Metz, R.T. 1986. "Tertiary stratigraphy of the southeastern San Joaquin Valley, California." In Olson, H.C., G.E. Miller, and J.A. Bartow (eds.) Stratigraphy, Paleoenvironment and Depositional Setting of the Tertiary Sediments, Southeastern San Joaquin Basin, pp. 25-27. Pacific Section American Association of Petroleum Geologists Guidebook, Bakersfield, CA.
- Miller, L.H. 1931. "Bird remains from the Kern River Pliocene of California." *The Condor* 33(2):70-2.



- Myers, J.A., and D.M. Erwin. 2014. "The Latest Miocene Anaverde Flora, Palmdale, CA (SoCA): the 'Inland Empire' was once a really nice place to live." *The Miocene Vegetation and Environment of Western North America* (conference abstract).
- North American Commission on Stratigraphic Nomenclature. 2005. North American Stratigraphic Code. Revised edition. AAPG Bulletin 89(11):1547-91.
- Olsen, H.C., G.E. Miller, and J.A. Bartow. 1986. "Stratigraphy, Paleoenvironments and Depositional Setting of Tertiary Sediments, Southeastern San Joaquin Basin." In P. Bell, ed., Structure and Stratigraphy of the East Side San Joaquin Valley, Part II: Structure and Stratigraphy, Pacific Section American Association of Petroleum Geologists Guidebook 56:18-56.
- Olson, B.P.E. and J.L. Hernandez. 2013. Preliminary geologic map of the Palmdale 7.5' quadrangle, Los Angeles County, California: A digital database. Version 1.0. California Geological Survey.
- Ponti, D.J. 1985. *The Quaternary alluvial sequence of the Antelope Valley, California.* Geological Society of America Special Papers, 203:79-96.
- Prothero, D.R. and M.R. Liter. 2008. Systematics of the dromomerycines and aletomerycines (Artiodactyla: Palaeomerycidae) from the Miocene and Pliocene of North America. New Mexico Museum of Natural History and Science Bulletin 44:273-98.
- Quinn, J.P. 1987. "Stratigraphy of the middle Miocene Bopesta Formation, southern Sierra Nevada, California." Natural History Museum of Los Angeles County *Contributions in Science*, 393, 31 pp. (incl. geologic map, scale 1:24,000).
- Reynolds, R.E. 2009. "New Pleistocene faunas from Kern River terrace deposits, Ming Lake, Kern County, California." In D.R. Jessey and R.E. Reynolds (eds.) *Landscape Evolution at an Active Plate Margin*. Desert Studies Consortium Symposium 2009, pp.172-175.
- _____. 2011. "A new Miocene flora from the Round Mountain Silt." In R.N. Reynolds (ed.), The Incredible Shrinking Pliocene: The 2011 Desert Symposium Field Guide and Proceedings. California State University Desert Studies Consortium, pp. 114-118. April 2011.
- Reynolds, R.E., and N.J. Czaplewski. 1989. "A Hemphillian LMA fauna from the Kern River Formation, California." Journal of Vertebrate Paleontology, Supplement 9(3):36A.
- Savage, D.E., T. Downs, and O.J. Poe. 1954. "Cenozoic land life of southern California." In R.H. Jahns ed., *Geology of southern California*. California Division of Mines and Geology, 170, Ch III, pp. 43-58.
- Scott, E. and S.M. Cox. 1993. "Arctodus simus (Cope, 1879) from Riverside County, California." In New additions to the Pleistocene vertebrate record of California, R.G. Dundas and D.J. Long (eds.) PaleoBios, 15(2):27-36.
- ______. 2008. "Late Pleistocene distribution of Bison (Mammalia; Artiodactyla) from the Mojave Desert of southern California and Nevada. In X. Wang and L.G. Barnes (eds.) Geology and vertebrate paleontology of western and southern North America: Contributions in Honor of David P. Whistler. Natural History Museum of Los Angeles County, Science Series, 41:359-82.
- Scott, E. and K. Springer. 2003. "CEQA and fossil preservation in California." *The Environmental Monitor*, Fall:4-10.
- Scott, E., K. Springer, and J.C. Sagebiel. 2004. "Vertebrate paleontology in the Mojave Desert: the continuing importance of 'follow through' in preserving paleontologic resources." In M. W. Allen and J. Reed (eds.), *The human journey and ancient life in California's Deserts: Proceedings from the 2001 Millennium Conference*. Maturango Museum Publication No. 15, p. 65-70. Ridgecrest, CA.



- Siade, A.J., Tracy Nishikawa, D.L. Rewis, Peter Martin, and S.P. Phillips. 2014. *Groundwater-flow and land-subsidence model of Antelope Valley, California*. U.S. Geological Survey, Scientific Investigations Report 2014–5166, 136 p. http://dx.doi.org/10.3133/sir20145166 (accessed May 2016).
- Simpson, E.C., 1934, "Geology and mineral deposits of the Elizabeth Lake quadrangle, California." *California Journal of Mines and Geology*, 30(4):371-415.
- Society of Vertebrate Paleontology (SVP). 1996. "Conditions of Receivership for Paleontologic Salvage Collections." *Society of Vertebrate Paleontology News Bulletin* 166:31–2.
- _____. 2010. Standard Procedures for the Assessment and Mitigation of Adverse Impacts to Paleontological Resources. Society of Vertebrate Paleontology, 1–11.
- Springer, K., E. Scott, J.C. Sagebiel, and L.K. Murray. 2009. "The Diamond Valley Lake local fauna: Late Pleistocene vertebrates from inland southern California." In Albright, L.B. III (ed.), Papers on Geology, Vertebrate Paleontology, and Biostratigraphy in Honor of Michael O. Woodburne. Museum of Northern Arizona Bulletin, 65:217-36.
- Stein, R.S., and W. Thatcher. 1981. "Seismic and Aseismic Deformation Associated with the 1952 Kern County, CA, Earthquake and Relationship to the Quaternary History of the White Wolf Fault." *Journal of Geophysical Research* 86:4913–4928.
- Stock, C. 1935. "Deep-well record of fossil mammal remains in California." *Bulletin of the American Association of Petroleum Geologists*, 19(7):1064-68.
- Stock, C. and E.R. Hall. 1933. "The Asiatic genus Eomellivora in the Pliocene of California." Journal of Mammalogy, 14(1):63-5.
- Tedford, R.H., L.B. Albright. III, A.D. Barnosky, I. Ferrusquia-Villafranca, R.M. Hunt Jr., J.E. Storer, C.C. Swisher III, M.R. Voorhies, S.D. Webb, and D.P. Whistler. 2004. "Mammalian Biochronology of the Arikareean through Hemphillian interval (late Oligocene through early Pliocene)." In M.O. Woodburne, ed., Late Cretaceous and Cenozoic Mammals of North America: Biostratigraphy and Geochronology. Columbia University Press, NY, pp.169-231.
- Tedford, R.H. and X. Wang. 2008. "Metalopex, a new genus of fox (Carnivora: Canidae: Vulpini) form the late Miocene of western North America." In X. Wang and L.G. Barnes (eds.) *Geology and Vertebrate Paleontology of Western and Southern North America*. Natural History Museum of Los Angeles County, Science Series, 41:273-78.
- Tedford, R.H., X. Wang, and B.E. Taylor. 2009. "Phylogenetic systematics of the North American fossil Caninae (Carnivora: Canidae)." *Bulletin of the American Museum of Natural History* 325:1-218.
- U.S. Department of Agriculture Natural Resources Conservation Service (USDA/NRCS). 2007. STATSGO Database. http://SoilDataMart.nrcs.usda.gov/.
- ——. 2013. Soil Survey Geographic Database. http://SoilDataMart.nrcs.usda.gov/.
- U.S. Geological Survey (USGS). 2001. Numerical simulation of ground-water flow and land subsidence at Edwards Air Force Base, Antelope Valley, California. Water Resource Investigation Report 01-4038.
- ——. 2003. Simulation of ground-water flow and land subsidence in the Antelope Valley Ground-Water Basin, California. Water Resource Investigation Report 03-4016.
- _____. 2008. "Seismic Hazards." http://gldims.cr.usgs.gov/website/nshmp2008/viewer.htm.
- ———. 2013. CHSTP Bakersfield to Palmdale 15% Design, Geologic and Seismic Hazards Report.
- ———. 2014. Quaternary faults mapping application. http://earthquake.usgs.gov/hazards/qfaults/imsintro.php.



- ——. 2017a. Earthquake Glossary "Dip-Slip Faults." https://earthquake.usgs.gov/learn/glossary/?term=dip%20slip (accessed March 8, 2017).
- ——. 2017b. Earthquake Glossary "Seiche." https://earthquake.usgs.gov/learn/glossary/?term=seiche (accessed August 16, 2017).
- ——. 2017c. Earthquake Glossary "Strike-Slip Faults." https://earthquake.usgs.gov/learn/glossary/?term=strike-slip (accessed March 8, 2017).
- U.S. Geological Survey and California Geological Survey (supporting agency). 2005. Preliminary integrated geologic map databases for the United States western states: California, Nevada, Arizona, Washington, Oregon, Idaho, and Utah. http://mrdata.usgs.gov/geology/state/state.php?state=CA (accessed July 9, 2012).
- ——. 2006. Quaternary fault and fold database for the United States. http://earthquakes.usgs.gov/regional/qfaults (accessed January 29, 2016).
- URS Corporation, HMM, and Arup. 2012. California High-Speed Train Engineering Report,
 Bakersfield to Palmdale, 15% Design Fault Hazard Evaluation Report. November 2012.
- URS Corporation, Kleinfelder, and Geomatrix Joint Venture. 2010. Seismic Hazard
 Characterization of the Kern Canyon Fault for the Isabella Project Dams, Kern and Tulare
 Counties, California. Consultant's report prepared for the U.S. Army Corps of Engineers.
 May 24, 2010.
- Working Group on California Earthquake Probabilities (WGCEP). 2008. *The Uniform California Earthquake Rupture Forecast, Version 2 (UCERF 2)*. U.S. Geological Survey Open-File Report 2007-1437/California Geological Survey Special Report 203.
- Wagner, D.L. 2002 California Geomorphic Provinces. California Geologic Survey Note 36. www.consrv.ca.gov/cgs/information/ (accessed November 14, 2016).
- Wallace, R.E. 1949. "Structure of a portion of the San Andreas Rift in southern California." Geological Society of America Bulletin, No. 60, p. 781–806.
- Wang, X., R.H. Tedford, and B.E. Taylor. 1999. "Phylogenetic systematics of the Borophaginae (Carnivora: Canidae)." *Bulletin of the American Museum of Natural History* 243:1-391.
- White, J.A. 1988. "The Archaeolaginae (Mammalia, Lagomorpha) of North America, excluding Archaeolagus and Panolax." *Journal of Vertebrate Paleontology*, 7(4):425-50.
- Wilkerson, G., T. Elam, and R. Turner. 2011. "Lake Thompson Pleistocene mammalian fossil assemblage, Rosamond." In Reynolds, R.E. (ed.) *The Incredible Shrinking Pliocene: The 2011 Desert Symposium Field Guide and Proceedings.* California State University Desert Studies Consortium, pp. 88–90.
- Wills, C.J., R.J. Weldon II, and W.A. Bryant. 2008. "California fault parameters for the National Seismic Hazard Maps and Working Group on California Earthquake Probabilities," Appendix A in *The Uniform California Earthquake Rupture Forecast, Version 2 (UCERF 2)*. U.S. Geological Survey Open-File Report 2007-1437A, and California Geological Survey Special Report 203A, 48 p. http://pubs.usqs.gov/of/2007/1437/a/.
- Wilson, L.E. 1935. "Miocene marine mammals form the Bakersfield Region, California." *The Peabody Museum of Natural History Bulletin*, 4:143 pp.
- Winters, H.H. 1954. The Pleistocene fauna of the Manix Beds in the Mojave Desert, California. Unpublished Master's Thesis, California Institute of Technology. 71 pp.

Section 3.10: Hazardous Materials and Wastes

American Society for Testing and Materials (ASTM). 2013. Standard Practice for Environmental Site Assessments: Phase I Environmental Site Assessment Process. Designation E1527. West Conshohocken, PA. February 14, 2013.



- ——. 2014. Standard Practice for Limited Environmental Due Diligence: Transaction Screen Process. Designation E1528-14. West Conshohocken, PA. January 15, 2014.
- California Department of Conservation, Division of Oil, Gas, and Geothermal Resources (DOGGR). 2019. Division of Oil and Gas Well Finder: SEARCH PARAMETERS. [database]. Sacramento, CA. https://www.conservation.ca.gov/dog/Pages/Wellfinder.aspx (accessed September 2016).
- California Department of Education. 2019. "California School Directory: Kern County." Sacramento, CA. https://www.cde.ca.gov/SchoolDirectory/districtschool?allSearch=kern+county&simpleSearch=Y (accessed December 2019).
- California Department of Resources, Recycling, and Recovery. 2016. "Solid Waste Facilities and Disposal Sites Under Enforcement Orders." [database]. Sacramento, CA. www.calrecycle.ca.gov/SwFacilities/Enforcement/Orders/default.aspx (accessed February 1, 2016).
- ——. 2019. "Process for Evaluating and Remediating Burn Dump Sites." [web page]. Sacramento, CA. www.calrecycle.ca.gov/LEA/Advisories/56/ (accessed February 2019).
- California Department of Toxic Substances Control. 2016. "Statewide Agreement for Caltrans for Reuse of Aerially Deposited Lead-Contaminated Soils." [fact sheet]. Sacramento, CA. March 2016.
- California Department of Transportation (Caltrans). 2014. Hazardous Materials, Hazardous Waste, and Contamination, Chapter 10: Initial Site Assessment. Guidance document from the Caltrans Standard Environmental Reference, Environmental Handbook. Volume I. Sacramento, CA. www.dot.ca.gov/ser/vol1/sec3/physical/ch10haz/chap10.htm#site_assessment
- California Environmental Protection Agency. 2019. "Rockwell International No. Amer. Aircraft Plant 42/3 (71003592)." Department of Toxic Substances Control EnviroStor [database]. https://www.envirostor.dtsc.ca.gov/public/profile_report?global_id=19970004 (accessed April 2019).
- California High-Speed Rail Authority (Authority). 2017. Bakersfield to Palmdale Section Hazardous Materials and Wastes Technical Report. Sacramento, CA and Washington, D.C.
- ——. 2018. Fresno to Bakersfield Section Supplemental Environmental Impact Report. Sacramento, CA. October 2018.
- California High-Speed Rail Authority and Federal Railroad Administration (Authority and FRA). 2005. Final Program Environmental Impact Report/Environmental Impact Statement (EIR/EIS) for the Proposed California High-Speed Train System. Vol. 1, Report. Sacramento, CA, and Washington, D.C. August 2005. www.hsr.ca.gov/Programs/Environmental_Planning/EIR_EIS/Vol1.html (accessed January 16, 2017).
- ——. 2012. Fresno to Bakersfield Hazardous Wastes and Materials Technical Report. Sacramento, CA. July 2012.
- ——. 2017. Fresno to Bakersfield Section Draft Supplemental EIR/EIS. Section 3.10, Hazardous Materials and Wastes. Sacramento, CA and Washington, D.C. November 2017.
- City of Lancaster. 2009. *City of Lancaster General Plan 2030.* Development Services Department. Lancaster, CA. July 14, 2009.
- City of Palmdale. 1993. *Palmdale General Plan.* Development Services Department. Palmdale, CA. January 25, 1993.
- City of Tehachapi. 2012. *City of Tehachapi General Plan.* Development Services Department. Tehachapi, CA. January 2012.



County of Kern. 2007. Metropolitan Bakersfield General Plan (Unincorporated Planning Area). Bakersfield, CA, December 11, 2007 2009. Kern County General Plan. Kern County Planning and Development. Bakersfield, CA. September 22, 2009. —. 2014. Kern County Operational Area, Hazardous Materials Plan. Environmental Health Services Division. Bakersfield, CA. October 2014. County of Los Angeles. 2015. Antelope Valley Areawide General Plan: Conservation and Open Space Element. Los Angeles, CA. June 2015. Henderson, Zac, Principal/GIS Specialist, LSA Associates, Inc. email correspondence with Marcus Klatt, GIS Supervisor/Analyst, Rincon Consultants, Inc. regarding HSR B-P Environmental Layers, with spreadsheet attachment, November 30, 2016. Section 3.11: Safety and Security American Railway Engineering and Maintenance-of-Way Association (AREMA). 2012. Manual for Railway Engineering. Arredy, James. 2011. "China Train Crash Spurs Safety Fears." The Wall Street Journal. September 28, 2011. BakersfieldNow. 2015. "Pedestrian safety top focus for future of county roadways." March 10, 2015. http://bakersfieldnow.com/news/local/pedestrian-safety-top-focus-for-future-ofcounty-roadways. California Department of Corrections and Rehabilitation. 2015. Prison Facilities - California State Prison, Los Angeles County (LAC). www.cdcr.ca.gov/ (accessed July 21, 2015). California Department of Forestry and Fire Protection (CAL FIRE). 2007. "Fire Hazard Severity Zones in SRA [State Responsibility Area]: Adopted by CAL FIRE on November 7, 2007." "Fire Hazard Severity Zoning." SRA-only maps for Fresno, Kings, Tulare, and Kern counties. 2009. Wildfire Activity Statistics. https://www.readyforwildfire.org. —. 2010. Wildfire Activity Statistics. https://www.readyforwildfire.org. —. 2011. Wildfire Activity Statistics. https://www.readyforwildfire.org. 2012. Wildfire Activity Statistics. https://www.readyforwildfire.org. —. 2013. Wildfire Activity Statistics. https://www.readyforwildfire.org. California Department of Public Health, Center for Infectious Diseases, Division of Communicable Disease Control, and Infectious Disease Branch. 2017. Epidemiologic Summary of Coccidioidomycosis in California, p. 6. California Department of Transportation (Caltrans). 2002. Airport Land Use Planning Handbook. Caltrans Division of Aeronautics. -. 2012. Highway Design Manual. Sacramento, CA: Caltrans. May 7, 2012. California High-Speed Rail Authority (Authority). 2008. Technical Memorandum 2.1.7 - Rolling Stock and Vehicle Intrusion Protection for High-Speed Rail and Adjacent Transportation Systems. -. 2013. Agreement No.: HSR 13-06 Book 3, Part B, Subpart 6, Safety and Security Management Plan. July 2013. California High Speed Train Project Final EIR/EIS. Section 3.11, Safety and Security, pg. 3.11-7.

. 2018. Fresno to Bakersfield Section Final Supplemental Environmental Impact Report.



- 2019a. Bakersfield to Palmdale Project Section Transportation Technical Report. —. 2019b. Fresno to Bakersfield Section: Locally Generated Alternative Final Supplemental EIS (October 2019) –. n.d. Technical Memorandum 500.08, Roadway Vehicle Hazard Assessment Methodology. California High-Speed Rail Authority and Federal Railroad Administration (Authority and FRA). 2005. Final Program Environmental Impact Report/Environmental Impact Statement (EIR/EIS) for the Proposed California High-Speed Train System. Vol. 1, Report. Sacramento, CA, and Washington, D.C.: California High-Speed Rail Authority and U.S. Department of Transportation, Federal Railroad Administration. August 2005. www.hsr.ca.gov/Programs/Environmental Planning/EIR EIS/Vol1.html –. 2008. Bay Area to Central Valley HST Program Environmental Impact Report/ Environmental Impact Study. May 2008. ——. 2012. Bay Area to Central Valley High-Speed Train Partially Revised Final Program Environmental Impact Report (EIR). Sacramento, CA. April 2012. -. 2014. Fresno to Bakersfield Section Final Environmental Impact Report/Environmental Impact Statement. California Highway Patrol. 2012a. 2012 Annual Report of Fatal and Injury Motor Vehicle Traffic Collisions. https://www.chp.ca.gov/programs-services/services-information/switrsinternet-statewide-integrated-traffic-records-system/switrs-2012-report (accessed April 28, 2016). 2012b. "2012 California Quick Collision Facts." https://www.chp.ca.gov/programsservices/services-information/switrs-internet-statewide-integrated-traffic-recordssystem/switrs-2012-report (accessed April 10, 2017). California Office of Traffic Safety. 2016a. "Bakersfield 2016" collision statistics. https://www.ots.ca.gov/rankings/bakersfield-2016/. 2016b. "Lancaster 2016" collision statistics. https://www.ots.ca.gov/rankings/Lancaster-2016/. 2016c. "Palmdale 2016" collision statistics. https://www.ots.ca.gov/rankings/Palmdale-2016/. 2016d. "Tehachapi 2016" collision statistics. https://www.ots.ca.gov/rankings/Tehachapi-2016/. Central Japan Railway Company. 2015. "About the Shinkansen." http://english.jr-central.co.jp/ about/safety.html (accessed July 22, 2015). Cheng, S.H., T. Yen, and S.C. Huang. 2011. Taiwan High Speed Rail Viaducts: A Seismic-Safety and Passenger-Comfort Design Approach. 2010 Joint Rail Conference. ASME Conference Proceedings, Volume 1: Railroad Infrastructure Engineering, Paper JRC 2010-36129. www.asmeconferences.org/JRC2010/ViewAcceptedAbstracts.cfm (accessed April 24, 2015). China Highlights. 2015. "Important High-Speed Railway Lines in China." www.chinahighlights.com/travelguide/transportation/train-travel.htm (accessed July 22, 2015).
- City of Lancaster. 2004. General William J. Fox Air Field Airport Land Use Compatibility Plan.
- City of Tehachapi. 2004. Tehachapi Municipal Airport Land Use Commission Review Procedures.
- County of Kern. 2012. Airport Land Use Compatibility Plan.
- County of Los Angeles. 1991. Airport Land Use Plan.



- 2004. Los Angeles County Airport Land Use Commission Review Procedures.
 Federal Bureau of Investigation (FBI). 2013. National Uniform Crime Reporting Program: 2013
 Crime in the United States. Table 6, Crime in the United States by Metropolitan Statistical Area.https://ucr.fbi.gov/crime-in-the-u.s/2013/crime-in-the-u.s. 2013/tables/6tabledatadecpdf/table-6.
 Federal Emergency Management Agency. 2015. Be Smart. Know Your Hazard. Website
 https://community.fema.gov/hazard/wildfire-en_us/be-smart?lang=es (accessed July 23, 2015).
- Federal Railroad Administration (FRA). 1993. Safety of High Speed Guided Ground Transportation Systems: Collision Avoidance and Accident Survivability. Volume 2, Collision Avoidance. DOT/FRA/ORD-93/02.11. DOT-VNTSC-FRA-93.211. Washington, D.C.: FRA. March 1993.
- . 1994. Safety of High Speed Guided Ground Transportation Systems: Intrusion Barrier Design Study. Washington, D.C.: FRA, November 1994. http://www.fra.dot.gov/eLib/Details/L04280.
- ——. 1999. Procedures for Considering Environmental Impacts.
- 2007. Collision Hazard Analysis Guide: Commuter and Intercity Passenger Rail Service. Washington, D.C.: FRA, Office of Safety Analysis, October 2007. http://www.fra.dot.gov/eLib/Details/L03191.
- 2014. "Kern County: Table 5.14 Highway Rail Accident Incident Summary by Railroad." and "Los Angeles County: Table 5.14 Highway Rail Accident Incident Summary by Railroad." Washington, D.C.: FRA, Office of Safety Analysis. https://safetydata.fra.dot.gov/OfficeofSafety/publicsite/Query/HwyRailAccidentSummaryByRR.aspx
- 2016. "Kern County: Table 5.14 Highway Rail Accident Incident Summary by Railroad." and "Los Angeles County: Table 5.14 Highway Rail Accident Incident Summary by Railroad." Washington, D.C.: FRA, Office of Safety Analysis. (https://safetydata.fra.dot.gov/OfficeofSafety/publicsite/Query/HwyRailAccidentSummary ByRR.aspx)
- ———. 2017. "Kern County: Table 5.14 Highway Rail Accident Incident Summary by Railroad." and "Los Angeles County: Table 5.14 Highway Rail Accident Incident Summary by Railroad." Washington, D.C.: FRA, Office of Safety Analysis.
- Kern County/Operational Area Office of Emergency Services, Kern County, and City of Bakersfield. 2009. *Lake Isabella Dam Failure Evacuation Plan*. Prepared by Robert Olson Associates, December 2009. https://www.kerncountyfire.org/images/stories/emergency_preparedness/Dam_Failure_Plan_Dec_2009.pdf
- Kumagai, Norimichi. 2008. *Keystone of High Speed Rail: Safety & Environment*. 6th World Congress on High-Speed Rail. Amsterdam, World Congress on High-Speed Rail. www.uic.org/apps/presentation/kumagai.pdf.
- Mineta Transportation Institute. 2013. Formulating a Strategy for Securing High-Speed Rail in the United States. http://transweb.sjsu.edu/PDFs/research/1026-securing-US-high-speed-rail.pdf (accessed July 24, 2015).
- National Aeronautics and Space Administration, Office of Safety and Mission Assurance. 2007. Derailed. System Failure Case Studies, Volume 1, Issue 5. March 2007.
- National Complete Streets Coalition and Smart Growth America. 2014. http://old.smartgrowthamerica.org/complete-streets.



- National Fire Protection Association. 2014. NFPA 130 Standard for Fixed Guideway Transit and Passenger Rail Systems.
- National Highway Traffic Safety Administration. 2012. *Traffic Safety Facts 2012*. U.S. Department of Transportation, National Center for Statistics and Analysis.
- National Wildlife Coordination Group. 2016. Interagency Helicopter Operations Guide. June 2016.
- North East Wales Institute of Higher Education. 2004. *The High-Speed Train Disaster in Eschede (Germany):* Engineering Design Group Project (Group 1) Level 2 2004/2005. November 30, 2004.
- Operation Lifesaver, Inc. 2014. https://oli.org.
- Puente, Fernando. 2014. "Driver error 'only cause' of Santiago accident, says report." International Railway Journal. June 5, 2014.
- Reuters. 2015. "Excessive speed caused French high-speed train derailment: SNCF." www.reuters.com/article/us-france-derailment-speed-idUSKCN0T81KB20151119 (accessed December 12, 2015).
- Taylor, Brian, Anastasia Loukaitou-Sideris, Robin Liggett, Camille Fink, Martin Wachs, Ellen Cavanagh, Christopher Cherry, and Peter Haas. 2005. *Designing and Operating Safe and Secure Transit Systems: Assessing Current Practices in the United States and Abroad.* Mineta Transportation Institute Report 04-05, November 2005.
- U.S. Department of Justice. 2014. Federal Bureau of Investigation, Criminal Justice Information Service Division. *Crime in the United States 2013*.

Section 3.12: Socioeconomics and Communities

- Access Services. "Overview About Us." http://accessla.org/about_us/overview.html (accessed August 24, 2016).
- Amtrak. Service maps and schedules. https://www.amtrak.com/home (accessed August 24, 2016).
- Antelope Valley Transit Authority. Service maps and schedules. www.avta.com (accessed August 24, 2016).
- Bertaut, Carol, and Laurie Pounder. 2009. "The Financial Crisis and U.S. Cross-Border Financial Flows." *Federal Reserve Bulletin*. November 2009. A147–A167. www.federalreserve.gov/pubs/bulletin/2009/pdf/bulletin_article_november_2009a1.pdf (accessed August 4, 2014).
- Bing Maps. 2014. Aerial imagery.
- Bureau of Labor Statistics. 2015. Quarterly Census of Employment and Wages for Kern County.
- California Department of Conservation. 2012. FMMP Important Farmland Map Categories. Sacramento: California State Department of Conservation, Farmland Mapping and Monitoring Program, Land Resource Program.
- California Department of Education. 2016. Various Ed-Data School District profiles. www.ed-data.org/ (accessed January 11, 2016).
- ———. 2015. District Profiles, 2013-2014 School Year Enrollment. www.ed-data.org/district (accessed October 2015).
- California Department of Finance. 2016. E-5 Population and Housing Estimates for Cities, Counties, and the State, 2011-2016 with 2010 Census Benchmark. Sacramento, CA. www.dof.ca.gov/Forecasting/Demographics/Estimates/E-5/ (accessed July 2016).

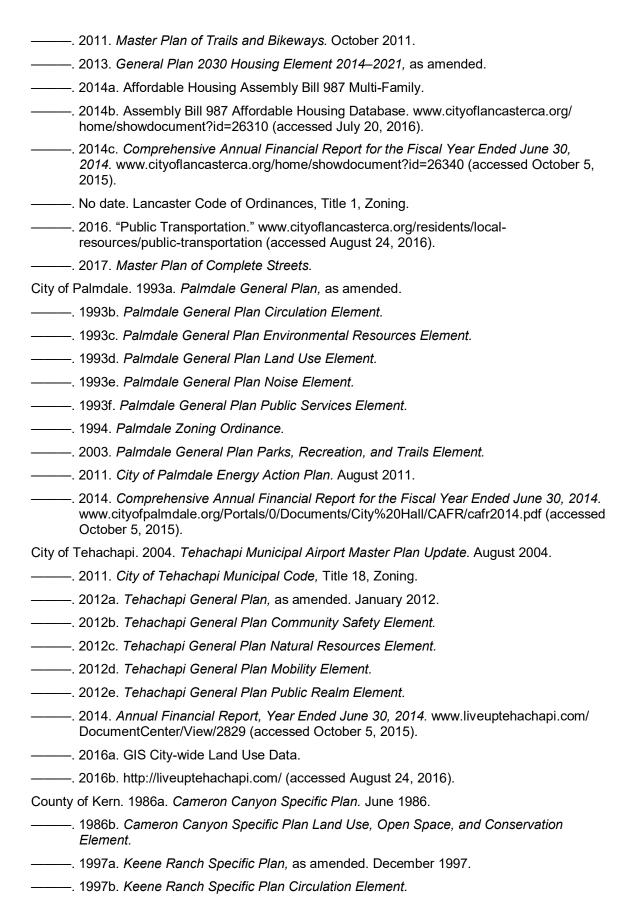


- California Department of Food and Agriculture. 2015. "California Agricultural Statistics Review." In California Agricultural Resource Directory, 2014–2015. Sacramento: California Department of Food and Agriculture. https://www.cdfa.ca.gov/statistics/PDFs/2015Report.pdf (accessed July 2016).
- California Department of Transportation (Caltrans). 2011. *Volume 4 Standard Environmental Reference Handbook, Community Impact Assessment*. October 2011. www.dot.ca.gov/ser/vol4/downloads/vol4_entire.pdf (accessed September 7, 2016).
- California Department of Transportation (Caltrans). 2013. California County-Level Economic Forecast 2013–2040. Sacramento, CA. Prepared by California Economic Forecast for Caltrans. October 2013.
- California Employment Development Department (CEDD). 2016a. Unemployment Rate and Labor Force Data Tables Not Seasonally Adjusted. Sacramento, CA. www.labormarketinfo.edd.ca.gov/data/unemployment-and-labor-force.html (accessed June 13, 2016).
- ——. 2016b. Unemployment Rates (Labor Force). Sacramento, CA. www.labormarketinfo.edd.ca.gov/cgi/dataanalysis/areaselection.asp?tablename=labforce (accessed June 16, 2016).
- California High-Speed Rail Authority (Authority). 2012a. Final Bay Area to Central Valley High-Speed Train (HST) Partially Revised Program Environmental Impact Report.
- ———. 2012b. Bakersfield to Palmdale Section Supplemental Alternatives Analysis Report. February 2012. www.hsr.ca.gov/docs/programs/statewide_rail/proj_sections/Bakersfield_ Palmdale/Agenda_Item_5_Attachment_AA_Report_Volume_1.pdf (accessed July 18, 2016).
- ——. 2012c. Title VI Program Plan. February 2012. www.hsr.ca.gov/docs/programs/title_VI/CHSRA%20Title%20VI%20Program%20Final%206-21-12.pdf (accessed June 2016).
- ———. 2012d. Limited English Proficiency Plan. April 2012. www.hsr.ca.gov/docs/programs/title VI/CHSRA%20LEP%20Plan%20Final.pdf (accessed June 2016).
- _____. 2014a. Project Environmental Impact Report/Environmental Impact Statement: Environmental Methodology Guidelines, Version 5. June 2014.
- _____. 2014b. Fresno to Bakersfield Section Final Environmental Impact Report/Environmental Impact Statement.
- ——. 2016. Bakersfield to Palmdale Project Section: Supplemental Alternatives Analysis Report. April 2016. http://hsr.ca.gov/docs/brdmeetings/2016/brdmtg_041216_Item6_ ATTACHMENT_Bakersfield_to_Palmdale_Supplemental_Alternatives_Analysis.pdf (accessed July 22, 2016).
- ——. 2018a. Bakersfield to Palmdale Project Section: Community Impact Assessment. February 2018.
- _____. 2018b. Bakersfield to Palmdale Project Section: Relocation Impact Report. February 2018.
- . 2018c. Fresno to Bakersfield Section Draft Supplemental EIR/EIS.
- . 2018d. Fresno to Bakersfield Section Final Supplemental Environmental Impact Report.
- _____. 2019a. Bakersfield to Palmdale Project Section: Community Impact Assessment Technical Report Supplement.
- _____. 2019b. Bakersfield to Palmdale Project Section: Relocation Impact Report Technical Report Supplement.



| California High-Speed Rail Authority and Federal Railroad Administration (Authority and FRA). 2005. Final Program Environmental Impact Report/Environmental Impact Statement (EIR/EIS) for the Proposed California High-Speed Train System. Vol. 1, Report. Sacramento, CA, and Washington, D.C. August 2005. www.hsr.ca.gov/Programs/Environmental_Planning/EIR_EIS/Vol1.html (accessed January 16, 2017). |
|---|
| 2012. Merced to Fresno Final EIR/EIS. |
| 2014. California High-Speed Train Project EIR/EIS: Fresno to Bakersfield Section. April 2014. Sacramento, CA and Washington, D.C. May 2014. www.hsr.ca.gov/Programs/ Environmental_Planning/final_fresno_bakersfield.html (accessed August 2016). |
| 2017. Fresno to Bakersfield Section Draft Supplemental EIR/EIS. |
| California State Board of Equalization. 2013. Taxable Sales in California (Sales and Use Tax) During 2013. https://www.boe.ca.gov/news/tsalescont13.htm (accessed July 28, 2015). |
| Cambridge Systematics, Inc. 2007. Economic Growth Effects Analysis for the Bay Area to Centra Valley Program-Level Environmental Impact Report and Tier 1 Environmental Impact Statement. Prepared for the California High-Speed Rail Authority with Economic Development Research Group. Oakland, CA. July 2007. |
| Center for Land Use Interpretation. 2016. Tehachapi Wind Farm. http://clui.org/ludb/site/tehachapiwindfarm (accessed May 31, 2016). |
| City of Bakersfield. 2007a. <i>Metropolitan Bakersfield General Plan</i> , as amended. December 11, 2007. |
| ——. 2007b. Metropolitan Bakersfield General Plan Circulation Element. |
| ——. 2007c. Metropolitan Bakersfield General Plan Conservation Element. |
| ——. 2007d. Metropolitan Bakersfield General Plan Land Use Element. |
| ——. 2007e. Metropolitan Bakersfield General Plan Open Space Element. |
| ——. 2008. Metropolitan Bakersfield General Plan Housing Element. |
| ——. 2010a. City of Bakersfield Zoning Ordinance, Title 17, Zoning. |
| ——. 2010b. History of Bakersfield. Bakersfield, CA: City of Bakersfield. www.bakersfieldcity.us/administration/mayor_council/history.htm (accessed April 2015). |
| ———. 2010c. Metropolitan Bakersfield General Plan. https://www.co.kern.ca.us/planning/pdfs/mbgp/MBGPChapterIII.pdf (accessed August 24, 2016). |
| ———. 2014. Comprehensive Annual Financial Report for the Fiscal Year Ended June 30, 2014. www.bakersfieldcity.us/administration/financialservices/pdfs/2014_CAFR_Final.pdf (accessed October 5, 2015). |
| City of Lancaster. 1991. Lancaster Business Park Phase III Specific Plan. January 1991. |
| |
| ——. 2007. Lancaster Parks, Recreation, Open Space and Cultural Master Plan. |
| ——. 2009a. <i>General Plan 2030</i> , as amended. July 14, 2009. |
| ——. 2009b. General Plan 2030: Plan for Active Living. |
| ——. 2009c. General Plan 2030: Plan for Economic Vitality. |
| ——. 2009d. General Plan 2030: Plan for the Natural Environment. |
| ——. 2009e. General Plan 2030: Plan for Physical Mobility. |
| ——. 2009f. General Plan 2030: Plan for Public Health and Safety. |









California High-Speed Rail Authority

County of Los Angeles. 2011. Bicycle Master Plan. December 2011.



- 2014a. Comprehensive Annual Financial Report, Fiscal Year Ended June 30, 2014. http://ceo.lacountv.gov/pdf/portal/CAFR%202014%20.pdf (accessed October 5, 2015). —. 2014b. Los Angeles County Crop and Livestock Report. http://file.lacounty.gov/acwm/ cms1 232575.pdf (accessed July 2016). —. 2015a. General Plan, as amended. October 2015. http://planning.lacounty.gov/ generalplan/generalplan (accessed June 2016). -. 2015b. General Plan Conservation and Natural Resources Element. October 2015. http://planning.lacounty.gov/generalplan/generalplan (accessed June 2016). -. 2015c. General Plan Economic Development Element. October 2015. http://planning.lacounty.gov/generalplan/generalplan (accessed June 2016). —. 2015d. General Plan Land Use Element. October 2015.http://planning.lacounty.gov/ generalplan/generalplan (accessed June 2016). -. 2015e. General Plan Mobility Element. October 2015. http://planning.lacounty.gov/ generalplan/generalplan (accessed June 2016). 2015f. General Plan Noise Element. October 2015. http://planning.lacounty.gov/ generalplan/generalplan (accessed June 2016). 2016. Los Angeles County Geographical Information System (GIS) Data Portal. Countywide GIS Data. No date. Los Angeles County Code, Title 22, Planning and Zoning. County of Los Angeles Assessor's Office. 2014. Parcel Data, Fiscal Year 2013 to 2014. County of Los Angeles, Office of the Auditor-Controller, Tax Rate Area Data, Fiscal Year 2013 to 2014. http://auditor.lacounty.gov/wps/portal/ac/!ut/p/b1/0 (accessed December 2015). County of Los Angeles Public Library. 2013. "Antelope Valley Frequently Asked Questions." www.colapublib.org/history/antelopevalley/faq.html (accessed November 2013). 2011. Historical information on the Cities of Lancaster and Palmdale. Cowan, Tadlock (Coordinator). 2005. California's San Joaquin Valley: A Region in Transition. Washington, D.C.: Congressional Research Service Report for Congress, Order Code RL33184. December 12, 2005. Dokken. 2016. Right of Way Spreadsheets for Alternatives 1, 2, 3, and 5 within Kern and Los
- Angeles Counties. May 31, 2016.
- Diaz, Roderick. 1999. Impacts of Rail Transit on Property Values. In Proceedings of the 1999 Commuter Rail/Rapid Transit Conference. American Public Transportation Association. May 1999.
- EdSource, Inc. 2009. Question and Answer: The Basics of California's School Finance System. January 2009. https://www.cta.org/~/media/Documents/Issues%20%20Action/ School%20Funding/EdSource%20%20Basics%20of%20Californias%20School%20Finan ce%20System%20109.pdf?dmc=1&ts=20160614T1652490265 (accessed August 2014).
- Golden Empire Transit District. 2016. www.getbus.org/ (accessed August 24, 2016).
- Grace Resources. 2016. http://graceresources.org/grc-information/ (accessed July 21, 2016).
- Greater Antelope Valley Economic Alliance. 2011. 2011 Economic Roundtable Report.
- Greyhound. 2016. Route maps and schedules. https://www.greyhound.com/ (accessed August 24, 2016).
- InfoGroup. Reference USA Database. www.referenceusagov.com/Static/Home (accessed May and June 2016).



- Kern Council of Governments. 2014. Regional Transportation Plan/Sustainable Communities Strategy. June 19, 2014. www.arb.ca.gov/cc/sb375/kerncog_2014_rtp.pdf (accessed May 2015 and February 2016).
- ——. 2015. 2015–2050 Growth Forecast Update. Bakersfield, CA. August 7, 2015. Adopted November 19, 2015.
- ——. 2016. GIS 2016 Kern County Land Use Data.
- Kern Transit. http://kerntransit.org/ (accessed August 24, 2016).
- Loopnet Real Estate Web Site. 2016. "Commercial Real Estate for Sale or Lease in Kern and Los Angeles Counties." www.loopnet.com/?sourcecode=2ggtkt041h85092&gclid=CP-U6cfMqM0CFYpufgod43QDpQ (accessed March 2016).
- Los Angeles County Metropolitan Transportation Authority (Metro). 2009. Long-Range Transportation Plan.
- Metrolink. "Welcome to Metrolink." http://metrolinktrains.com/ (accessed August 24, 2016).
- Milken Institute. 2015. An Economic Road Map for Kern County. March 2015. https://assets1c.milkeninstitute.org/assets/Publication/ResearchReport/PDF/Kern-County-Economic-Road-Map-by-Milken-Institute2.pdf (accessed June 2016).
- National Geographic. 2016. GIS basemap information.
- RealtyTrac. "U.S. Real Estate Trends & Market Info." www.realtytrac.com/statsandtrends/ foreclosuretrends/ (accessed May 28, 2018).
- Reconnecting America, Center for Transit-Oriented Development. 2008. *Capturing the Value of Transit*. Prepared for the U.S. Department of Transportation, Federal Transit Administration.
- Southern California Association of Governments. 2012. GIS 2012 Los Angeles County Land Use Data.
- ——. 2016a. 2016–2040 Regional Transportation Plan/Sustainable Communities Strategy. April 2016. http://scagrtpscs.net/Pages/FINAL2016RTPSCS.aspx (accessed June 14, 2016).
- ——. 2016b. Adopted 2016 RTP Growth Forecast. April 2016. http://scagrtpscs.net/ Documents/2016/final/f2016RTPSCS_DemographicsGrowthForecast.pdf (accessed June 14, 2016).
- State of California Department of Conservation. 2012. www.conservation.ca.gov/dlrp/fmmp/ Pages/county_info.aspx (accessed July 2016).
- State of California Employment Development Department. 2016. Labor Market Information, Labor Force Data. April 2016.
- State of California Legislative Analyst's Office. 1996. *Property Taxes: Why Some Local Governments Get More Than Others.* Policy Brief. August 21, 1996. www.lao.ca.gov/1996/082196 prop taxes/property tax differences pb82196.pdf (accessed June 2016).
- State of California, Office of Public School Construction. 2009. Enrollment Certification/Projection School Facility Program SAB 50-01. Revised May 2009. www.documents.dgs.ca.gov/opsc/Forms/SAB 50-01.pdf (accessed January 12, 2016).
- Teitz, T.B., C. Dietzel, and W. Fulton. 2005. *Urban Development Futures in the San Joaquin Valley*. Public Policy Institute of California, San Francisco.
- T.Y. Lin. 2016. Project-Specific GIS Data.
- U.S. Census Bureau. 2000a. 2000 Census data. www.census.gov/ (accessed March 2015).
- ----. 2000b. County Block Map Sheet 115.



| | 2000c. Public Law 94-171. Census Redistricting Data. https://www.census.gov/rdo/data/redistricting_data.html (accessed July 2016). |
|-----------------------|--|
| . 2 | 2010a. Census Block Map, Kern County, CA, Sheet 132. |
| | 2010b. 2005-2009 American Community Survey. www.census.gov/ (accessed March 2015). |
| | 2014. 2009–2013 American Community Survey. www.census.gov/ (accessed March 2015 and June 2016). |
| | partment of Agriculture. 2014. 2012 Census of Agriculture County Profile – Kern County. J.S. Department of Agriculture, National Agricultural Statistics Service. |
| [: | partment of Labor. 2015. Quarterly Census of Employment and Wages: Private, All ndustry Aggregations, Kern County, CA, 2015 Averages. Washington, D.C.: U.S. Department of Labor, U.S. Bureau of Labor Statistics. https://data.bls.gov/cew/apps/data_views/data_views.htm#tab=Tables (accessed July 2016). |
| | eal Estate. 2016. Market Trends and housing availability. www.zillow.com/ (accessed March 2016). |
| Section | 3.13: Station Planning, Land Use, and Development |
| Bing Map | os. 2014. Aerial imagery. |
| <i>F</i> | a High-Speed Rail Authority (Authority). 2011. HST Station Area Development: General Principles and Guidelines. February 3, 2011. https://www.hsr.ca.gov/docs/programs/station_communities/HST_Station_Area_Development_General_Principles_and_Guidelines.pdf. |
| | 012. Final Bay Area to Central Valley High-Speed Train (HST) Partially Revised Program Environmental Impact Report. |
| 2 | 014a. California High-Speed Train Project EIR/EIS: Fresno to Bakersfield Section. April 2014. Sacramento, CA, and Washington, D.C. May 2014. www.hsr.ca.gov/Programs/Environmental_Planning/final_fresno_bakersfield.html (accessed August 2016). |
| | 014b. Project Environmental Impact Report/Environmental Impact Statement: Environmental Methodology Guidelines, Version 5. June 2014. |
| | 017. Bakersfield to Palmdale Project Section: Community Impact Assessment. February 2017. |
| 2 | 018a. Bakersfield to Palmdale Project Section: Community Impact Assessment. |
| 2 | 018b. Fresno to Bakersfield Section Final Supplemental Environmental Impact Report. |
| | 019a. Bakersfield to Palmdale Project Section: Community Impact Assessment Technical Report Supplement. |
| | 2019b. Fresno to Bakersfield Section: Locally Generated Alternative Final Supplemental EIS. October 2019. |
| 2 (S E v | a High-Speed Rail Authority and Federal Railroad Administration (Authority and FRA). 2005. Final Program Environmental Impact Report/Environmental Impact Statement (EIR/EIS) for the Proposed California High-Speed Train System. Vol. 1, Report. Sacramento, CA, and Washington, D.C.: California High-Speed Rail Authority and U.S. Department of Transportation, Federal Railroad Administration. August 2005. www.hsr.ca.gov/Programs/Environmental_Planning/EIR_EIS/Vol1.html (accessed January 16, 2017). |

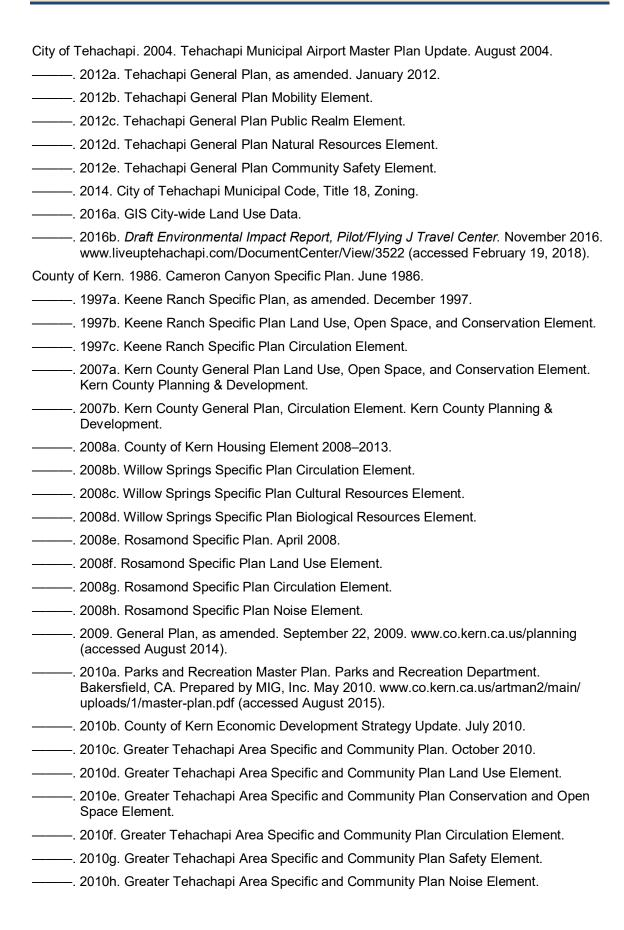
-. 2008. Bay Area to Central Valley HST Program Environmental Impact Report/

Environmental Impact Study. May 2008.



| . | . 2014. Fresno to Bakersfield Section Final Environmental Impact Report/Environmental Impact Statement (EIR/EIS). Sacramento, CA and Washington, D.C. May 2014. |
|---------------|---|
| | 2017. Fresno to Bakersfield Section Draft Supplemental Environmental Impact Report/ Environmental Impact Statement. |
| Center | for Land Use Interpretation. 2016. <i>Tehachapi Wind Farm</i> . http://clui.org/ludb/site/tehachapiwindfarm (accessed May 31, 2016). |
| City of | Bakersfield. 2007a. Metropolitan Bakersfield General Plan, as amended. December 11, 2007. |
| . | . 2007b. Metropolitan Bakersfield General Plan Land Use Element. |
| . | . 2007c. Metropolitan Bakersfield General Plan Circulation Element. |
| . | . 2007d. Metropolitan Bakersfield General Plan Conservation Element. |
| . | . 2007e. Metropolitan Bakersfield General Plan Open Space Element. |
| | . 2008. Metropolitan Bakersfield General Plan Housing Element. |
| | . 2010. City of Bakersfield Zoning Ordinance, Title 17, Zoning. |
| . | . 2015. City of Bakersfield Geographic Document Search. http://maps2.bakersfieldgis.us/laserfiche/default.aspx#force-local (accessed August 2015). |
| City of | Lancaster. 1991. Lancaster Business Park Phase III Specific Plan. January 1991. |
| . | . 1996. Fox Field Industrial Corridor Specific Plan. May 31, 1996. |
| . | . 2007. Lancaster Parks, Recreation, Open Space and Cultural Master Plan. |
| | . 2009a. General Plan 2030, as amended. July 14, 2009. |
| | . 2009b. General Plan 2030: Plan for the Natural Environment. |
| | . 2009c. General Plan 2030: Plan for Public Health and Safety. |
| | . 2009d. General Plan 2030: Plan for Active Living. |
| | . 2009e. General Plan 2030: Plan for Physical Mobility. |
| | . 2009f. General Plan 2030: Plan for Economic Vitality. |
| | . 2011. Master Plan of Trails and Bikeways. October 2011. |
| | . 2013. General Plan 2030, Housing Element 2014–2021, as amended. |
| | . No date. Lancaster Code of Ordinances, Title 1, Zoning. |
| City of | Palmdale. 1993a. Palmdale General Plan, as amended. |
| | . 1993b. Palmdale General Plan Noise Element. |
| | . 1993c. Palmdale General Plan Land Use Element. |
| | . 1993d. Palmdale General Plan Community Design Element. |
| . | . 1993e. Palmdale General Plan Environmental Resources Element. |
| . | . 1993f. Palmdale General Plan Circulation Element. |
| . | . 1993g. Palmdale General Plan Public Services Element. |
| . | . 1994. Palmdale Zoning Ordinance. |
| . | . 2003. Palmdale General Plan Parks, Recreation, and Trails Element. |
| | . 2011. City of Palmdale Energy Action Plan. August 2011. |







—. 2010i. Greater Tehachapi Area Specific and Community Plan Sustainability Element. —. 2012. Kern County Bicycle Master Plan and Complete Streets Recommendations. Volumes I and II. June 2012. 2015. Kern County Code of Ordinances, Title 19, Zoning. County of Kern Assessor's Office, Land Use and Parcel Data, Fiscal Year 2013 to 2014. County of Kern, Engineering Surveying and Permit Services. 2016. County-wide GIS Data. County of Los Angeles. 2011. Bicycle Master Plan. December 2011. —. 2015a. General Plan as amended. October 2015. http://planning.lacounty.gov/ generalplan/generalplan (accessed June 2016). ——. 2015b. General Plan Land Use Element. October 2015. http://planning.lacounty.gov/ generalplan/generalplan. Accessed June 2016. 2015c. General Plan Mobility Element. October 2015. http://planning.lacounty.gov/ generalplan/generalplan. Accessed June 2016. —. 2015d. General Plan Conservation and Natural Resources Element. October 2015. http://planning.lacounty.gov/generalplan/generalplan. Accessed June 2016. —. 2015e. General Plan Noise Element. October 2015. http://planning.lacounty.gov/ generalplan/generalplan. Accessed June 2016. 2015f. General Plan Economic Development Element. October 2015. http://planning.lacounty.gov/generalplan/generalplan. Accessed June 2016. 2016. Los Angeles County Geographical Information System (GIS) Data Portal. Countywide GIS Data. No date. Los Angeles County Code, Title 22, Planning and Zoning. County of Los Angeles Assessor's Office, Parcel Data, Fiscal Year 2013 to 2014. Dokken Engineering. 2016. Right of Way (ROW) Spreadsheets for Alternatives 1, 2, 3, and 5 within Kern and Los Angeles Counties. May 31, 2016. Kern Council of Governments (Kern COG). 2014. Regional Transportation Plan/Sustainable Communities Strategy. June 19, 2014. www.arb.ca.gov/cc/sb375/kerncog_2014_rtp.pdf (accessed May 2015 and February 2016). -. 2016. GIS 2016 Kern County Land Use Data. City of Bakersfield and County of Kern. 2010. Metropolitan Bakersfield General Plan. https://www.co.kern.ca.us/planning/pdfs/mbgp/MBGPChapterIII.pdf (accessed August 24, 2016). National Geographic. 2016. GIS basemap information. Southern California Association of Governments. 2012. GIS 2012 Los Angeles County Land Use Data. 2016. 2016-2040 Regional Transportation Plan/Sustainable Communities Strategy. April 2016. http://scagrtpscs.net/Pages/FINAL2016RTPSCS.aspx (accessed June 14, 2016). Transit Cooperative Research Program. 2004. Transit-Oriented Development in the United States: Experiences, Challenges, and Prospects. T.Y. Lin. 2016. Project-Specific GIS Data.

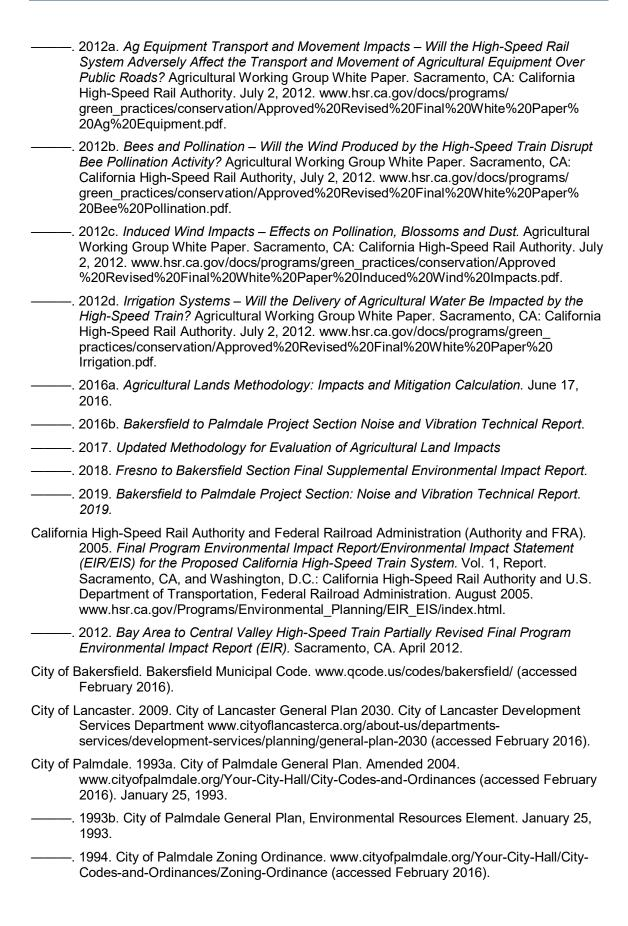
U.S. Census Bureau. 2010. 2010 Decennial Census. www.census.gov/ (accessed March 2015).



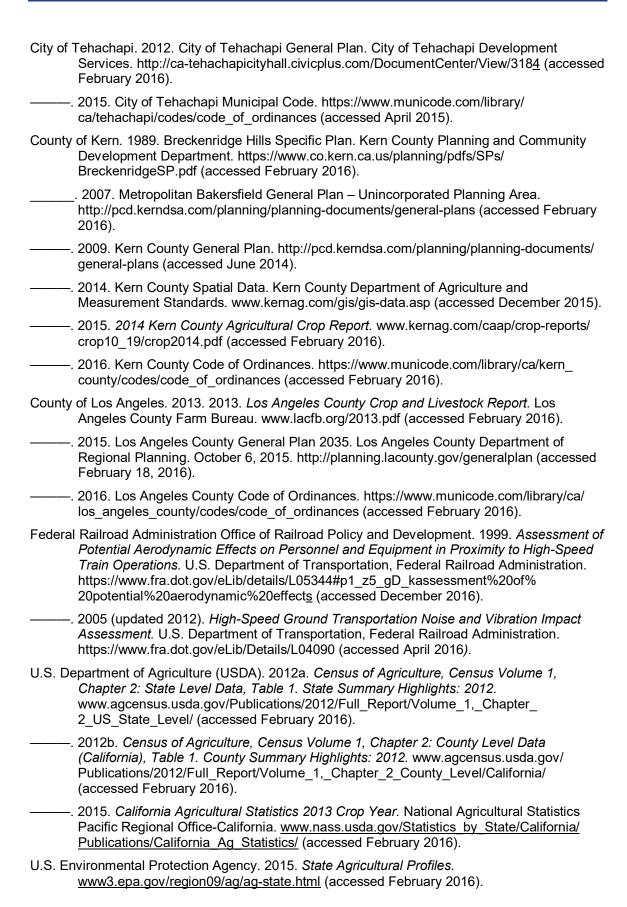
Section 3.14: Agricultural Farmland and Forest Land

- Arroyo, Ruben. 2016. Agriculture Commissioner, Kern County, Bakersfield, CA. Personal communication regarding potential impacts to aerial spraying from the Build Alternatives. April 16, 2016.
- Bender Rosenthal, Inc. 2017. *California High Speed Rail Project Bakersfield to Palmdale: Noneconomic Remnant Parcel Analysis of Agricultural Land.* November 2016; updated January 2017.
- California Department of Conservation (DOC). 2004. A Guide to the Farmland Mapping and Monitoring Program. Division of Land Resource Protection (DLRP). www.conservation.ca.gov/dlrp/fmmp/Documents/fmmp_guide_2004.pdf (accessed February 2016).
- ———. 2014a. California Farmland Conversion Report 2010–2012. www.conservation.ca.gov/dlrp/fmmp/Documents/fmmp/pubs/2010-2012/FCR/FCR%202015_complete.pdf (accessed February 2016).
- ——. 2014b. The California Land Conservation Act 2014 Status Report. www.conservation.ca.gov/dlrp/lca/stats_reports/Documents/2014%20LCA%20Status%20 Report_March_2015.pdf (accessed March 2016).
- ——. 2014c. *The California Land Conservation Act 2014 Status Report: The Williamson Act.* www.conservation.ca.gov/dlrp/lca/stats_reports (accessed February 2016).
- ———. 2014d. Kern County Important Farmland 2012 Figure. ftp://ftp.consrv.ca.gov/pub/dlrp/FMMP/pdf/2012/ker12_central.pdf (accessed September 2015).
- ——. 2014e. Los Angeles County Important Farmland 2012 Figure. ftp://ftp.consrv.ca.gov/pub/dlrp/FMMP/pdf/2012/los12.pdf (accessed September 2015).
- ———. 2014f. Farmland Mapping and Monitoring Program shapefiles. https://www.conservation.ca.gov/dlrp/fmmp.
- ———. 2016a. Farmland Mapping and Monitoring Program. Kern County Land Use Conversion Table (2004–2006, 2006–2008, 2008–2010, 2010–2012, and 2016). www.conservation.ca.gov/dlrp/fmmp/Pages/Kern.aspx (accessed September 28, 2017).
- ——. 2016b. Farmland Mapping and Monitoring Program. Los Angeles County Land Use Conversion Table (2004–2006, 2006–2008, 2008–2010, 2010–2012, and 2016). www.conservation.ca.gov/dlrp/fmmp/Pages/LosAngeles.aspx (accessed September 28, 2017).
- California Department of Food and Agriculture (CDFA). 2016a. *California Agricultural Production Statistics* 2014 Crop Year. https://www.cdfa.ca.gov/statistics/ (accessed September 28, 2017).
- ——. 2016b. California Agricultural Statistics Review 2014—2015. https://www.cdfa.ca.gov/statistics/PDFs/2015Report.pdf (accessed September 28, 2017).
- California Department of Water Resources. 2006. Land Use Survey Kern County.
- California Farmland Conservancy Program. 2016. *California Farmland Conservancy Program Completed Easements*. www.conservation.ca.gov/dlrp/cfcp (accessed December 2016).
- California High-Speed Rail Authority (Authority). 2011. Fresno to Bakersfield Section Noise and Vibration Technical Report.







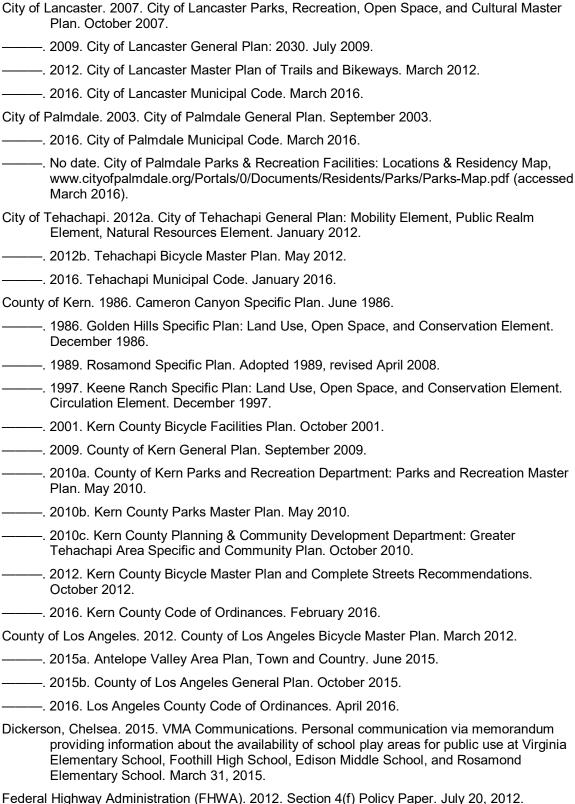




Section 3.15: Parks, Recreation, and Open Space

Brown, Julia. 2016a. VMA Communications. Personal communication via email requesting information about the availability of school play areas for public use at Sierra Middle School and Ramon Garza Elementary School. April 27, 2016. -. 2016b. VMA Communications. Personal communication via email requesting information about the availability of school play areas for public use at Joshua Elementary School and Ramon Garza Elementary School. August 31, 2016. -. 2016c. VMA Communications. Personal communication via email requesting information about the availability of school play areas for public use at Life Source International Charter School, Antelope Valley High School, and Rex Parris High School. September 19, 2016. California Department of Parks and Recreation, Land and Water Conservation Fund (LWCF) Projects, 1964–2013. www.parks.ca.gov/pages/1008/files/lwcf_all_projects_1964_ 2013.pdf (accessed September 13, 2016). California High-Speed Rail Authority (Authority). 2010a. Bakersfield to Palmdale Preliminary Alternatives Analysis Report. 2011. Bakersfield to Palmdale Section: Checkpoint B Summary Report and Attachments. —. 2016a. Bakersfield to Palmdale Project Section: Historic Property Survey Report. June 2016. 2016b. Bakersfield to Palmdale Project Section: Supplemental Alternatives Analysis. April 2016. —. 2018. Fresno to Bakersfield Section Final Supplemental Environmental Impact Report/ Environmental Impact Statement., —. 2019a. Bakersfield to Palmdale Project Section: Historic Architecture Survey Report. 2019. -. 2019b. Bakersfield to Palmdale Project Section: Noise and Vibration Technical Report. 2019. —. 2019c. Bakersfield to Palmdale Project Section: Finding of Effect Report. 2019. California High-Speed Rail Authority and Federal Railroad Administration (Authority and FRA). 2005. Final Program Environmental Impact Report/Environmental Impact Statement (EIR/EIS) for the Proposed California High-Speed Train System. Vol. 1, Report. Sacramento, CA, and Washington, D.C.: California High-Speed Rail Authority and U.S. Department of Transportation, Federal Railroad Administration. August 2005. www.hsr.ca.gov/Programs/Environmental Planning/EIR EIS/Vol1.html (accessed January 16, 2017). -. 2014. Fresno to Bakersfield Section: Final Environmental Impact Report/Environmental Impact Statement. April 2014. -. 2018. Fresno to Bakersfield Section Final Supplemental Environmental Impact Report. October 2018. City of Bakersfield, 2002, City of Bakersfield Metropolitan General Plan; Open Space Element, Circulation Element, Parks Element. December 2002 (Amended 2010). 2007. City of Bakersfield Recreation and Parks Master Plan. 2013. City of Bakersfield Bicycle Transportation Plan. November 2013. 2015. Geographic information system data. 2016. City of Bakersfield Municipal Code (accessed May 2016).





Ludicke, Brian. 2016. Planning Director, City of Lancaster, Lancaster, CA. Personal communication via email regarding the planned portions of Whit Carter Park in the City of Lancaster. July 1, 2016.



- National Park Service. Land and Water Conservation Fund. Project List by County and Summary Reports. http://waso-lwcf.ncrc.nps.gov/public/index.cfm (accessed November 2016).
- Parsons Brinckerhoff. 2013. "Access Control for High-Speed Rail Right-of-Way and Facilities." Prepared for California High-Speed Rail Program Management Team. Sacramento, CA: California High-Speed Rail Authority, PMT-CHSRA-03479. June 28, 2013.
- Rosamond Community Services District. 2007. Park System Master Plan. January 2007.
- Tehachapi Valley Recreation and Parks District. 2013. Tehachapi Valley Recreation and Parks District Master Plan. September 2013.
- Tejon Ranch Conservancy. 2013. Ranch-wide Management Plan, Volume 3: Public Access Plan. June 2013.

Section 3.16: Aesthetics and Visual Quality

fag2 (accessed December 2019).

- American Society of Civil Engineers. 2016. "First Owens River-Los Angeles Aqueduct." www.asce.org/project/firstowensriverlosangelesaqueduct/ (accessed March 4, 2016).
- City of Bakersfield and County of Kern. 2016. *Metropolitan Bakersfield General Plan.* Bakersfield, CA. Originally adopted 2002. Amended January 20, 2016 (Safety Element and revision to Land Use Element).
- California Department of Transportation (Caltrans). 2014. 2014 Traffic Volumes on California State Highway System. Division of Traffic Operations. Sacramento, CA.
 ———. 2016a. List of Eligible and Officially Designated State Scenic Highways. Sacramento, CA.
 ———. 2016b. "Frequently Asked Questions." www.dot.ca.gov/hq/LandArch/16_livability/scenic_highways/faq.htm (accessed March 2016).
 ———. 2019. "What elements make a highway 'scenic'?" Department of Transportation Programs. Last updated 2019. https://dot.ca.gov/programs/design/lap-landscape-architecture-and-community-livability/lap-liv-i-scenic-highways/lap-liv-i-scenic-highways-
- California High-Speed Rail Authority (Authority). 2011. *Aesthetic Guidelines for Non-Station Structures*. Technical Memorandum 200.06. Sacramento, CA. November 3, 2011.
- ——. 2014. Aesthetic Design Review Process for Non-Station Structures. Technical Memorandum 200.07.
- ——. 2016. Environmental Methodology Guidelines, Version 5. Sacramento, CA. June 2014; Amended June 2016.
- ——. 2018. Fresno to Bakersfield Section Final Supplemental Environmental Impact Report. Sacramento, CA. October 2018.
- ——. 2019. Fresno to Bakersfield Section Final Supplemental Environmental Impact Statement. Sacramento, CA. October 2019.
- California High-Speed Rail Authority and Federal Railroad Administration (Authority and FRA). 2005. Final Program Environmental Impact Report/Environmental Impact Statement (EIR/EIS) for the Proposed California High-Speed Train System. Vol. 1, Report. Sacramento, CA, and Washington, D.C. August 2005. www.hsr.ca.gov/Programs/Environmental_Planning/EIR_EIS/Vol1.html (accessed January 16, 2017).
- ——. 2014. Final Fresno to Bakersfield High-Speed Rail (HSR) Program Environmental Impact Report/Environmental Impact Statement (EIR/EIS). Sacramento and Washington, D.C. May 2014.
- Cesar Chavez Foundation. 2019. "National Chavez Center." Last updated 2016. https://chavezfoundation.org/national-chavez-center (accessed December 2019).

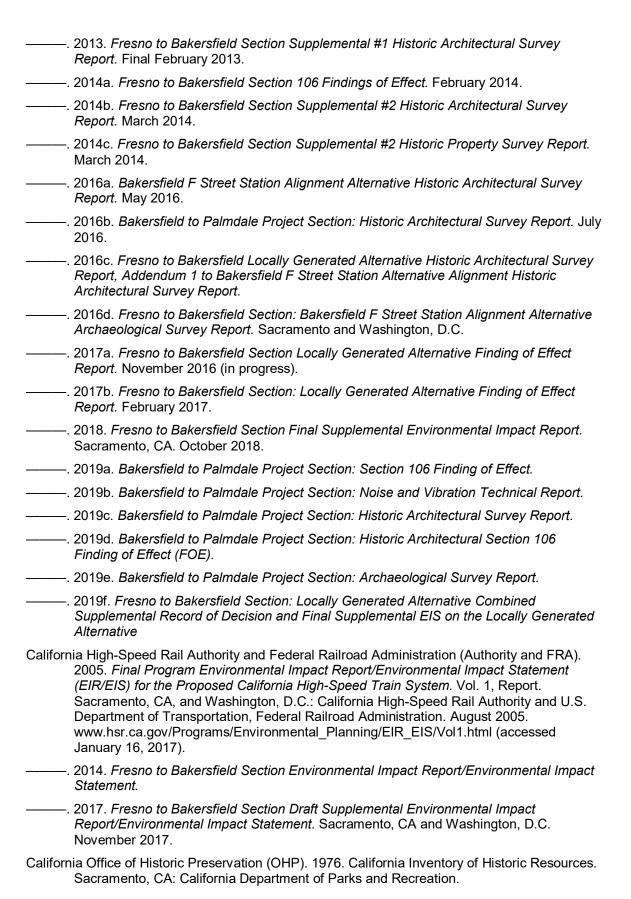


City of Lancaster. 2009a. General Plan 2030. Lancaster, CA. July 14, 2009. -. 2009b. General Plan 2030 Master Environmental Assessment. April 2009. www.cityoflancasterca.org/index.aspx?page=427 (accessed May 2015). City of Palmdale. 2004. City of Palmdale General Plan. Palmdale, CA. Adopted January 25, 1993; updated 2004. City of Tehachapi. 2012a. "Chapter 2.1A: Town Form Element." Tehachapi General Plan. Prepared by Moule & Polyzoides Architects and Urbanists. Tehachapi, CA. January 2012. -. 2012b. "Chapter 2.1E: Natural Resources Element." Tehachapi General Plan. Prepared by Moule & Polyzoides Architects and Urbanists. Tehachapi, CA. January 2012. County of Kern. 2007. Metropolitan Bakersfield General Plan (Unincorporated Planning Area). Bakersfield, CA. December 11, 2007. 2009. Kern County General Plan. Kern County Planning & Development. Bakersfield, CA. September 22, 2009. County of Los Angeles. 2015. Antelope Valley Area Plan. Department of Regional Planning. Los Angeles, CA. June 2015. Federal Highway Administration (FHWA). 1988. Visual Impact Assessment for Highway Projects. U.S. Department of Transportation. Office of Environmental Policy. Washington D.C. -. 2015. Guidelines for the Visual Impact Assessment of Highway Projects. (FHWA-HEP-15-029). Washington, D.C. 2015. Federal Railroad Administration (FRA). 1999. "Procedures for Considering Environmental Impacts." Federal Register, Vol. 64, No. 101, 28545–28556. May 26, 1999. Pacific Crest Trail Association. 2016. "Northbound vs. Southbound." www.pcta.org/ discoverthetrail/longdistancehiking/northboundvssouthbound/ (accessed February 25, 2016). U.S. Census Bureau. 2014. "Annual ACS QuickFacts: Tehachapi City, California." https://www.census.gov/quickfacts/ (accessed March 4, 2016). Wiggins, Susan, Mayor, City of Tehachapi, letter to Michelle Boehm, Southern California Regional Director, High Speed Rail Authority, concerning follow-up to March 4, 2015, meeting. Willow Springs International Raceway. 2016a. "History." www.willowspringsraceway.com/ page.php?id=22 (accessed March 9, 2016). -. 2016b. "Our Tracks." www.willowspringsraceway.com/page.php?id=25 (accessed January 6, 2016). Section 3.17: Cultural Resources California High-Speed Rail Authority 2011a. Fresno to Bakersfield Section Historic Architectural Survey Report. July 2011. 2011b. Fresno to Bakersfield Section Historic Property Survey Report. July 2011. 2011c. Programmatic Agreement among the Federal Railroad Administration, the Advisory Council on Historical Preservation, the California State Historic Preservation Officer, and the California High-Speed Rail Authority Regarding Compliance with Section 106 of the National Historic Preservation Act.

2012. Fresno to Bakersfield Section Supplemental #1 Historic Property Survey Report.

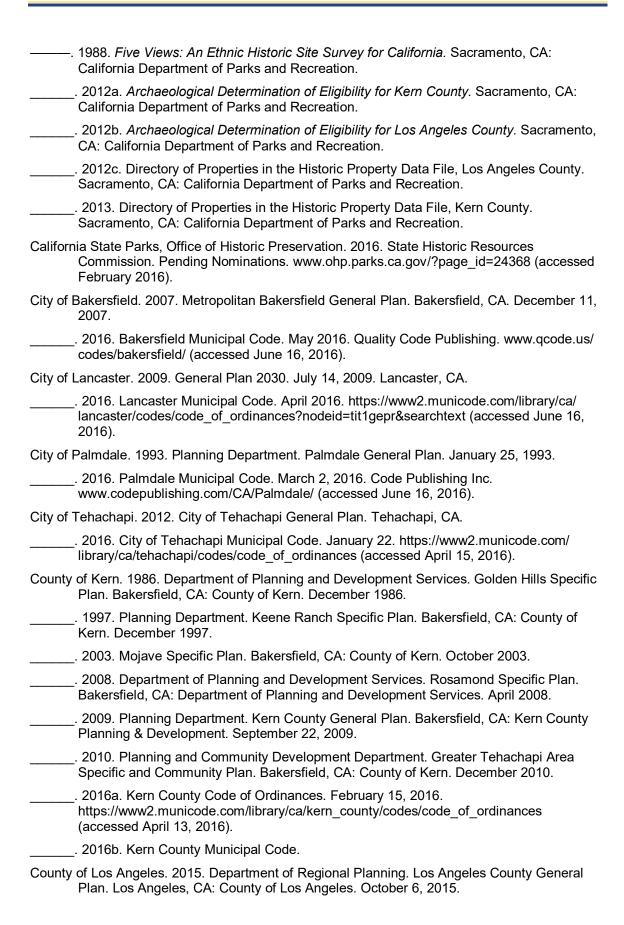
July 2012.



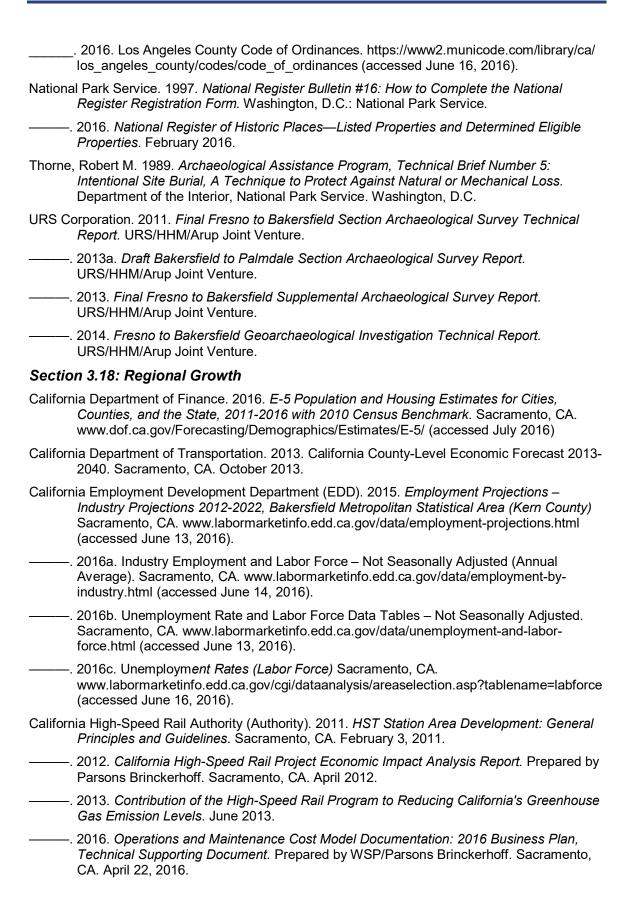


California High-Speed Rail Authority











- 2017a. Project Level Environmental Methodology Guidelines, Version 5.09. Sacramento, CA.
 2017b. Memorandum concerning High-Speed Rail Operating and Maintenance Cost for Use in EIR/EIS Project-level analysis. From Matt Henley, Travel Demand Forecasting Manager, California High-Speed Rail Authority to Regional Consultant Teams, February 6, 2017.
 2018. Fresno to Bakersfield Section Final Supplemental Environmental Impact Report. Sacramento, CA. October 2018.
 2019a. Revised High-Speed Rail Operating and Maintenance Staffing Projections for Use in EIR/EIS Project-Level Analysis Memorandum. May 2019.
 2019b. Fresno to Bakersfield Section Supplemental Environmental Impact Statement (EIS). Sacramento, CA. October 2019.
 California High-Speed Rail Authority and Federal Railroad Administration (Authority and FRA). 2014. California High-Speed Train Project EIR/EIS: Fresno to Bakersfield Section. April 2014. Sacramento, CA, and Washington, D.C. May 2014.
- City of Bakersfield. 2018. "Make Downtown Thrive (hum)." Making Downtown Bakersfield. [website]. http://makingdowntownbakersfield-4939d-cob.opendata.arcgis.com/ (accessed December 2019).
- Congressional Research Service. 2005. *California's San Joaquin Valley: A Region in Transition. Congressional Research Service Report for Congress.* Tadlock Cowan, Coordinator

 Analyst in Rural and Regional Development Policy. Resources, Science, and Industry

 Division. Order Code RL33184. Washington, D.C. December 12, 2005.
- Governor's Office of Planning and Research. 2015. A Strategy for California @ 50 Million: Supporting California's Climate Change Goals. The Governor's Environmental Goals and Policy Report. Sacramento, CA. November 2015.
- County of Kern. 2007. *Metropolitan Bakersfield General Plan (Unincorporated Planning Area)*. Bakersfield, CA. December 11, 2007
- ——. 2009. Kern County General Plan. Department of Planning. Bakersfield, CA. September 22, 2009.
- County of Kern and City of Bakersfield. 2016. *Metropolitan Bakersfield General Plan.* Bakersfield, CA. January 2016.
- City of Lancaster. 2009. *General Plan 2030*. July 2009. www.cityoflancasterca.org/home/showdocument?id=9323.
- City of Palmdale. 1993. Palmdale General Plan. Palmdale, CA. January 1993.
- City of Tehachapi. 2012. Tehachapi General Plan. Tehachapi, CA. January 2012.
- County of Los Angeles. 2015a. Los Angeles County General Plan. Los Angeles, CA. October 6, 2015.
- ——. 2015b. Antelope Valley Area Plan. Department of Regional Planning. Los Angeles, CA. June 2015.
- Electric Power Research Institute. 1982. *Socioeconomic Impacts of Power Plants*. Prepared by Denver Research Institute, Industrial Economics Division, University of Denver. https://www.rosemonteis.us/sites/default/files/references/gilmore-1982.pdf. Denver, CO. February 1982.
- Kern Council of Governments (Kern COG). 2014. 2014 Regional Transportation Plan/Sustainable Communities Strategy. Bakersfield, CA. June 2014.



- -. 2015. 2015-2050 Growth Forecast Update. Bakersfield, CA. August 7, 2015. Adopted November 19, 2015. Milken Institute. 2015. An Economic Road Map for Kern County. A report by the California Center and the Center for Jobs and Human Capital. Authored by Priscilla Hamilton, Kirsten Keough, Minoli Ratnatunga, and Perry Wong. Santa Monica, CA. March 2015. Parsons Brinckerhoff. 2015. California High-Speed Rail and the Central Valley Economy. New York, NY. January 2015. Southern California Association of Governments (SCAG). 2016. The 2016-2040 Regional Transportation Plan/Sustainable Communities Strategy. Los Angeles, CA. April 2016. Teitz, T.B., C. Dietzel, and W. Fulton. 2005. Urban Development Futures in the San Joaquin Valley. San Francisco, CA: Public Policy Institute of California. U.S. Census Bureau. 2000. 2000 Decennial Census. Summary File 1. G001: Geographic Identifiers. Washington, D.C. http://factfinder.census.gov/faces/nav/jsf/pages/index.xhtml (accessed June 2016). 2005. American Community Survey 1-Year Estimates. DP03: Selected Economic Characteristics. http://factfinder.census.gov/faces/nav/jsf/pages/index.xhtml (accessed June 2016). 2006. American Community Survey 1-Year Estimates. DP03: Selected Economic Characteristics. http://factfinder.census.gov/faces/nav/isf/pages/index.xhtml (accessed June 2016). 2007. American Community Survey 1-Year Estimates. DP03: Selected Economic Characteristics. http://factfinder.census.gov/faces/nav/jsf/pages/index.xhtml (accessed June 2016). -. 2008. American Community Survey 1-Year Estimates. DP03: Selected Economic Characteristics. http://factfinder.census.gov/faces/nav/jsf/pages/index.xhtml (accessed June 2016). 2009. American Community Survey 1-Year Estimates. DP03: Selected Economic Characteristics. http://factfinder.census.gov/faces/nav/jsf/pages/index.xhtml (accessed June 2016). -. 2010a. American Community Survey 1-Year Estimates. DP03: Selected Economic Characteristics. http://factfinder.census.gov/faces/nav/jsf/pages/index.xhtml (accessed June 2016). -. 2010b. 2010 Decennial Census. Summary File 1. G001: Geographic Identifiers. Washington, D.C. http://factfinder.census.gov/faces/nav/isf/pages/index.xhtml (accessed June 2016). -. 2011. American Community Survey 1-Year Estimates. DP03: Selected Economic Characteristics. http://factfinder.census.gov/faces/nav/jsf/pages/index.xhtml (accessed June 2016). 2012. American Community Survey 1-Year Estimates. DP03: Selected Economic Characteristics. http://factfinder.census.gov/faces/nav/jsf/pages/index.xhtml (accessed June 2016).
 - ——. 2014a. American Community Survey 1-Year Estimates. DP03: Selected Economic Characteristics. http://factfinder.census.gov/faces/nav/jsf/pages/index.xhtml (accessed June 2016).

 2013. American Community Survey 1-Year Estimates. DP03: Selected Economic Characteristics. http://factfinder.census.gov/faces/nav/jsf/pages/index.xhtml (accessed

June 2016).



| 2014b. American Community Survey 5-Year Estimates. B25010: Size of Occupied Housing Units by Tenure. http://factfinder.censupages/index.xhtml (accessed July 2016). | |
|--|--------------------------------|
| ——. 2014c. American Community Survey 5-Year Estimates. B01003: http://factfinder.census.gov/faces/nav/jsf/pages/index.xhtml (accellabel). | |
| ———. 2014d. American Community Survey 5-Year Estimates. B25001: Characteristics. http://factfinder.census.gov/faces/nav/jsf/pages/ii July 2016). | |
| ———. 2016. American Community Survey 1-Year Estimates. DP03: Sel Characteristics. http://factfinder.census.gov/faces/nav/jsf/pages/ii December 2017). | |
| Section 3.19: Cumulative Impacts | |
| Antelope Valley Air Quality Management District (AVAQMD). 2004. 2004. April 20, 2004. | Ozone Attainment Plan. |
| Antelope Valley East Kern Water Agency. 2015. 2015 Urban Water Mana CA. June 2016. | a <i>gement Plan.</i> Palmdale |
| Arvin-Edison Water Storage District. 2015. Water Management Plan Upd September 2013; amended October 2015. | late. Arvin, CA. |
| California Air Resources Board. 2018. California Greenhouse Gas Emiss Trends of Emissions and Other Indicators. Sacramento, CA. | ions for 2000 to 2016: |
| California Department of Transportation (Caltrans). 2005. Guidance for P Impact Analysis. Sacramento, CA. June 30, 2005. | reparers of Cumulative |
| California Employment Development Department (CEDD). 2016. Unemployment | |
| California Energy Commission. 2019. "2015 Total Electricity System Pow almanac/electricity_data/total_system_power.html (accessed Jar | |
| California High-Speed Rail Authority (Authority). 2012. Bakersfield to Pala EIR/EIS Assessment of CHST Alignment EMF Footprint, Technic 300.07. February 27, 2012. Sacramento, CA. | |
| | to, CA. July 29, 2016. |
| 2017. Archaeological Survey Report. CONFIDENTIAL. Sacramer | nto, CA. |
| ———. 2018a. Bakersfield to Palmdale Project Section Hydrology and W Technical Report. | /ater Resources |
| ——. 2018b. Fresno to Bakersfield Section Final Supplemental Enviror October 2018. | nmental Impact Report. |

—. 2019a. Bakersfield to Palmdale Project Section Transportation Technical Report.
—. 2019b. Fresno to Bakersfield Section Final Supplemental Environmental Impact

California High-Speed Rail Authority and Federal Railroad Administration (Authority and FRA). 2005. Final Program Environmental Impact Report/Environmental Impact Statement (EIR/EIS) for the Proposed California High-Speed Train System. Vol. 1, Report.

2014. Final Fresno to Bakersfield Section Environmental Impact Report/Environmental

Statement. Sacramento, CA. October 2019.

Sacramento, CA, and Washington, D.C. August 2005.

Impact Statement (EIR/EIS). May 2014. Sacramento, CA



- ——. 2016. Service Planning Methodology: 2016 Business Plan Technical Supporting Document. Prepared by WSP/Parsons Brinckerhoff. San Francisco, CA. April 22, 2016.
- California Water Service. 2016a. 2015 Urban Water Management Plan Antelope Valley District. Quartz Hill, CA. June 2016.
- ——. 2016b. 2015 Urban Water Management Plan Bakersfield District. Bakersfield, CA. June 2016
- City of Bakersfield. 2014. 2010 Urban Water Management Plan. Bakersfield, CA. April 2014
- City of Lancaster. 2007. City of Lancaster Parks, Recreation, Open Space, and Cultural Master Plan. Lancaster, CA. October 2007.
- City of Palmdale. 2003. City of Palmdale General Plan: Parks, Recreation, and Trails Element. Palmdale, CA. September 24, 2003.
- City of Tehachapi. 2012. *City of Tehachapi General Plan.* Development Services Department. Tehachapi, CA. January 2012.
- Council on Environmental Quality (CEQ). 1997. Considering Cumulative Effects under the National Environmental Policy Act. Washington, DC. January 1997.
- County of Kern. 2009a. *Metropolitan Bakersfield General Plan (Unincorporated Planning Area)*. Kern County Planning & Development. Bakersfield, CA. September 22, 2009.
- ——. 2009b. *County of Kern General Plan.* Kern County Planning & Development. Bakersfield, CA. September 22, 2009.
- County of Los Angeles. 2015. *County of Los Angeles General Plan.* Los Angeles, CA. Adopted October 6, 2015.
- East Kern Air Pollution Control District (EKAPCD). 2003. Ozone Attainment Demonstration, Maintenance Plan, and Redesignation Request. Eastern Kern County Federal Planning Area. Bakersfield, CA. Adopted January 9, 2003; amended May 1, 2003.
- Electric Power Group. 2004. California's Electricity Generation and Transmission Interconnection Needs Under Alternative Scenarios. Assessment of Resources, Demand, and Need for Transmission Interconnections, Policy Issues and Recommendations. Prepared for the California Energy Commission. Sacramento, CA. November 17, 2003.
- Federal Railroad Administration (FRA). 2012. *High-Speed Ground Transportation Noise and Vibration Impact Assessment*. September 2012. Washington, D.C.: U.S. Department of Transportation. https://www.fra.dot.gov/eLib/Details/L04090.
- Intergovernmental Panel on Climate Change (IPCC). 2014. Climate Change 2014: Mitigation of Climate Change. Contribution of Working Group III to the Fifth Assessment Report of the Intergovernmental Panel on Climate Change (Edenhofer, O., R. Pichs-Madruga, Y. Sokona, E. Farahani, S. Kadner, K. Seyboth, A. Adler, I. Baum, S. Brunner, P. Eickemeier, B. Kriemann, J. Savolainen, S. Schlömer, C. von Stechow, T. Zwickel, and J.C. Minx [eds.]). Cambridge University Press, Cambridge, United Kingdom and New York, NY.
- Kern Council of Governments. 2014. 2014 Regional Transportation Plan/Sustainable Communities Strategy. Bakersfield, CA. June 2014.
- ———. 2015. 2015–2050 Growth Forecast Update. Bakersfield, CA. August 7, 2015 (adopted November 19, 2015).
- Palmdale Water District. 2016. 2015 Urban Water Management Plan. Palmdale, CA. June 2016.
- Rosamond Community Services District. 2011. *Urban Water Management Plan 2010.* Rosamond, CA. June 2011.



San Joaquin Valley Air Pollution Control District (SJVAPCD). 2015. 2015 Plan for the 1997 PM2.5 Standard. April 16, 2015. www.valleyair.org/Air Quality Plans/docs/PM25-2015/2015-PM2.5-Plan Bookmarked.pdf —. 2016. 2016 Plan for the 2008 8-Hour Ozone Standard. June 16. 2016. http://valleyair.org/Air Quality Plans/Ozone-Plan-2016/Adopted-Plan.pdf Southern California Association of Governments. 2016. The 2016-2040 Regional Transportation Plan/Sustainable Communities Strategy. Los Angeles, CA. April 2016. Tehachapi-Cummings Water County Water District, Golden Hills CSD, Stallion Springs CSD, Bear Valley CSD, and City of Tehachapi. 2010. 2010 Tehachapi Regional Urban Water Management Plan. Prepared by GEI Consultants, Inc. Tehachapi, CA. U.S. Census Bureau. 1993. 1990 Census of Population and Housing, Population and Housing Unit Counts, United States. Washington, D.C. August 20, 1993. —, 2000, 2000 Decennial Census, Summary File 1, DP-1; Profile of General Demographic Characteristics: 2000. http://factfinder.census.gov/faces/nav/jsf/pages/index.xhtml (accessed September 2015). -. 2010. 2009 American Community Survey 1-Year Estimates. DP03: Selected Economic Characteristics. http://factfinder.census.gov/faces/nav/jsf/pages/index.xhtml (accessed June 2016) U.S. Energy Information Administration. 2015. California Energy Profile. [dataset]. Xian, G., C. Homer, J. Dewitz, J. Fry, N. Hossain, and J. Wickham. 2011. The change of impervious surface area between 2001 and 2006 in the conterminous United States. Photogrammetric Engineering and Remote Sensing, Vol. 77(8): 758–762. Chapter 4: Section 4(f) and Section 6(f) Evaluations California Department of Parks and Recreation. Land and Water Conservation Fund (LWCF) Projects, 1964–2013. www.parks.ca.gov/pages/1008/files/lwcf all projects 1964 2013.pdf (accessed September 13, 2016) California High-Speed Rail Authority (Authority). 2010a. Bakersfield to Palmdale Preliminary Alternatives Analysis Report. 2010b. Bakersfield to Palmdale Supplemental Alternatives Analysis Report. ——. 2011. Bakersfield to Palmdale Section: Checkpoint B Summary Report and Attachments. —. 2013. Bakersfield to Palmdale Project Section. "Access Control for High-Speed Rail Right-of-Way and Facilities." 2013. 2016a. Bakersfield to Palmdale Project Section: Historic Architecture Survey Report. —. 2016b. Bakersfield to Palmdale Section: Supplemental Alternatives Analysis Report. January 2016. http://hsr.ca.gov/docs/brdmeetings/2016/brdmtg 041216 Item6 ATTACHMENT Bakersfield to Palmdale Supplemental Alternatives Analysis.pdf (accessed July 22, 2016). —. 2018. Fresno to Bakersfield Section Final Supplemental Environmental Impact Report. October 2018. ——. 2019a. Design Options Screening Report for the César E. Chávez/Nuestra Señora Reina de la Paz National Historic Landmark. 2019b. Addendum to the Design Options Screening Report for the César E. Chávez/Nuestra Señora Reina de la Paz National Historic Landmark.

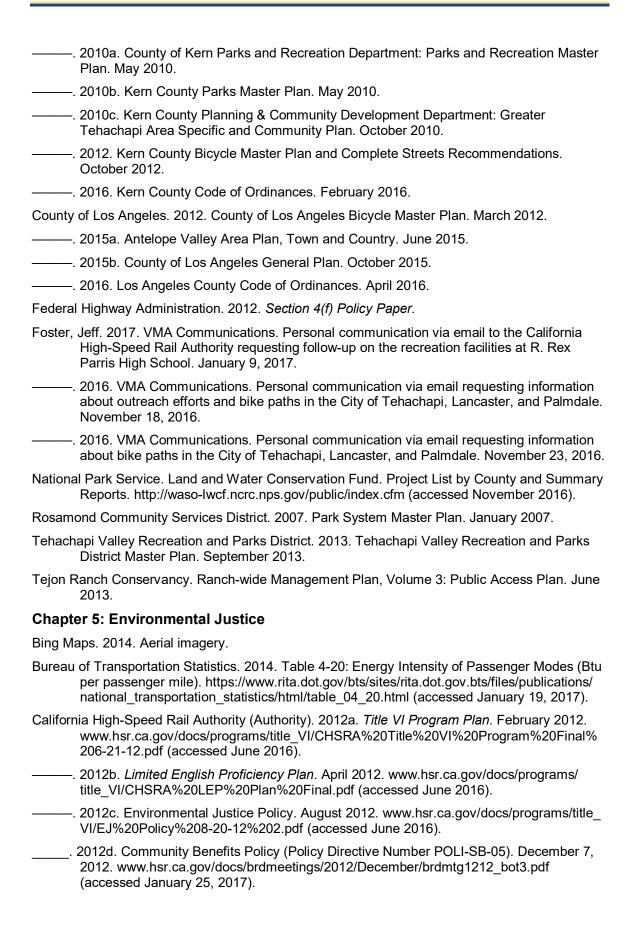
—. 2019c. Fresno to Bakersfield Section Locally Generated Alternative Final Supplemental

Environmental Impact Statement. October 2019.

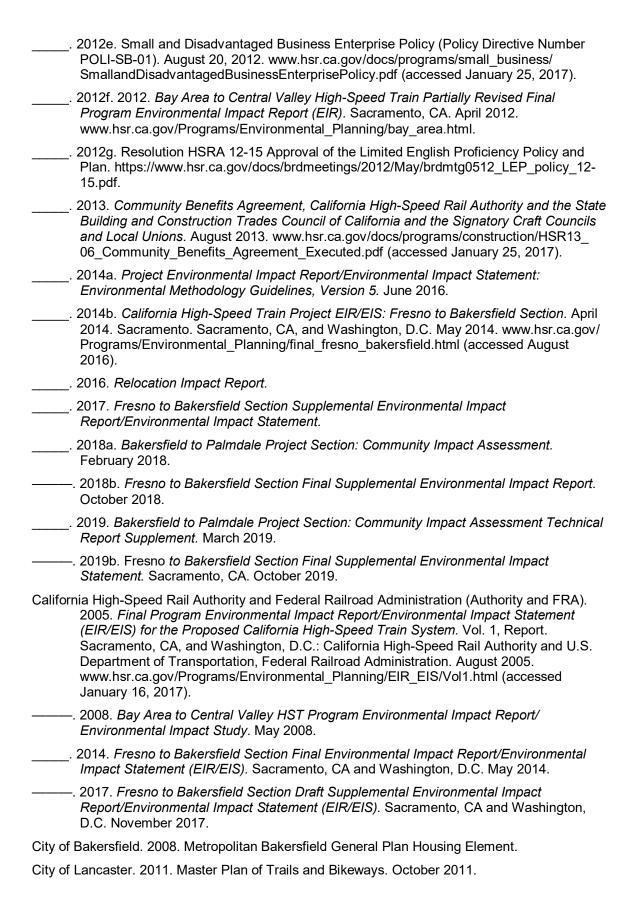


| . | 2019d. Fresno to Bakersfield Section Final Supplemental Environmental Impact Statement. Sacramento, CA. October 2019. |
|---------------|---|
| Californ | ia High-Speed Rail Authority and Federal Railroad Administration (Authority and FRA). 2005. Final Program Environmental Impact Report/Environmental Impact Statement (EIR/EIS) for the Proposed California High-Speed Train System. Vol. 1, Report. Sacramento, CA, and Washington, D.C.: California High-Speed Rail Authority and U.S. Department of Transportation, Federal Railroad Administration. August 2005. www.hsr.ca.gov/Programs/Environmental_Planning/EIR_EIS/Vol1.html (accessed January 16, 2017). |
| . | 2014. Fresno to Bakersfield Section: Final Environmental Impact Report/Environmental Impact Statement. April 2014. |
| . | 2019. Bakersfield to Palmdale Project Section: Nuestra Señora Reina de La Paz National Historic Landmark/César E. Chávez National Monument Specific Noise Analysis—Response to Comments for the Technical Memorandum from SWCA Environmental. Consultants submitted December 28, 2018. May 2019. |
| City of E | Bakersfield. 2002. City of Bakersfield Metropolitan General Plan: Open Space Element, Circulation Element, Parks Element. December 2002 (Amended 2010). |
| . | 2007. City of Bakersfield Recreation and Parks Master Plan. |
| . | 2013. City of Bakersfield Bicycle Transportation Plan. November 2013. |
| . | 2016. City of Bakersfield Municipal Code. |
| City of L | Lancaster. 2007. City of Lancaster Parks, Recreation, Open Space, and Cultural Master Plan. October 2007. |
| | 2009. City of Lancaster General Plan: 2030. July 2009. |
| . | 2012. City of Lancaster Master Plan of Trails and Bikeways. March 2012. |
| . | 2016. City of Lancaster Municipal Code. March 2016. |
| City of F | Palmdale. 2003. City of Palmdale General Plan. September 2003. |
| | 2016. City of Palmdale Municipal Code. March 2016. |
| | No date. City of Palmdale Parks & Recreation Facilities: Locations & Residency Map, www.cityofpalmdale.org/Portals/0/Documents/Residents/Parks/Parks-Map.pdf (accessed March 2016). |
| City of T | Геhachapi. 2012a. City of Tehachapi General Plan: Mobility Element, Public Realm Element, Natural Resources Element. January 2012. |
| | 2012b. Tehachapi Bicycle Master Plan. May 2012. |
| . | 2016. Tehachapi Municipal Code. January 2016 |
| County | of Kern. 1986a. Cameron Canyon Specific Plan. June 1986. |
| - | 1986b. Golden Hills Specific Plan: Land Use, Open Space, and Conservation Element. December 1986. |
| | 1989. Rosamond Specific Plan. Adopted 1989, revised April 2008. |
| - | 1997. Keene Ranch Specific Plan: Land Use, Open Space, and Conservation Element. Circulation Element. December 1997. |
| . | 2001. Kern County Bicycle Facilities Plan. October 2001. |
| . | 2009. County of Kern General Plan. September 2009. |



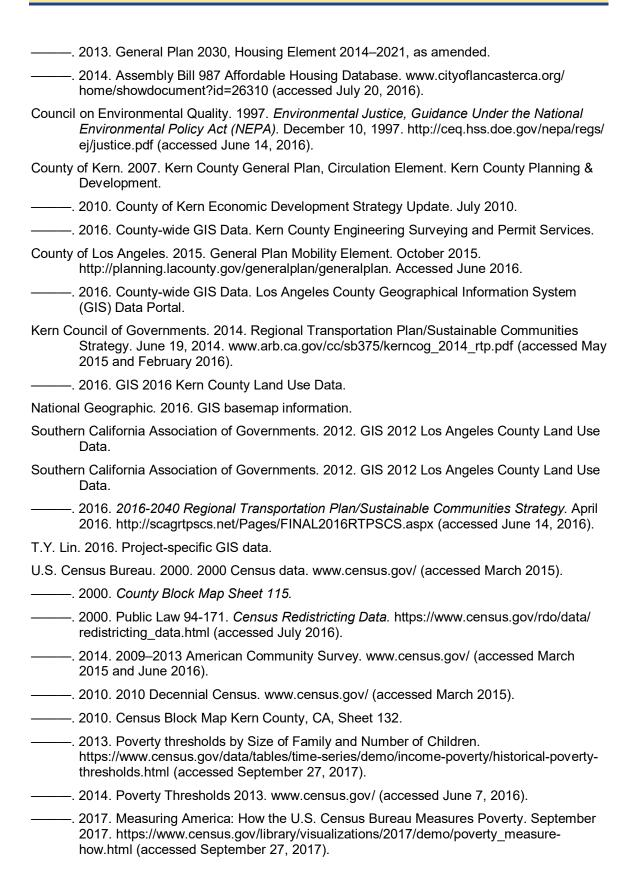




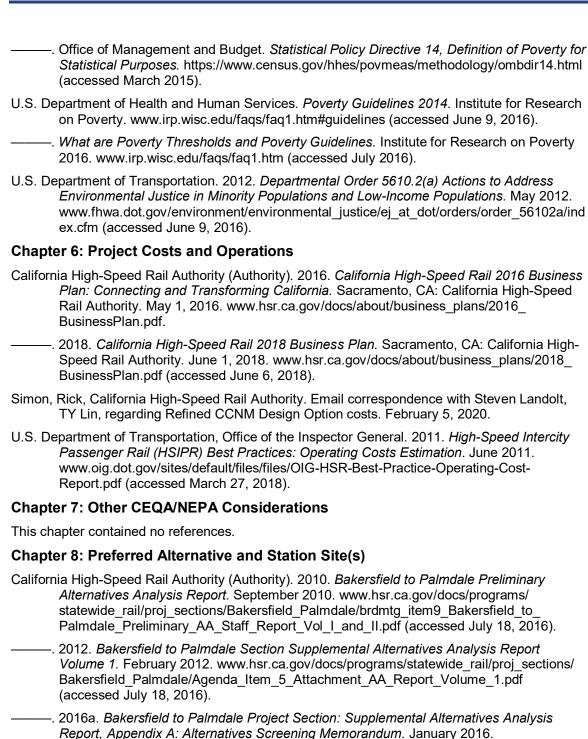


California High-Speed Rail Authority









http://hsr.ca.gov/docs/brdmeetings/2016/brdmtg_041216_ltem6_ATTACHMENT_Bakersfield to Palmdale Supplemental Alternatives Analysis.pdf (accessed July 22,

2016b. Bakersfield to Palmdale Project Section: Supplemental Alternatives Analysis Report. April 2016. http://hsr.ca.gov/docs/brdmeetings/2016/brdmtg_041216_Item6_ATTACHMENT Bakersfield to Palmdale Supplemental Alternatives Analysis.pdf

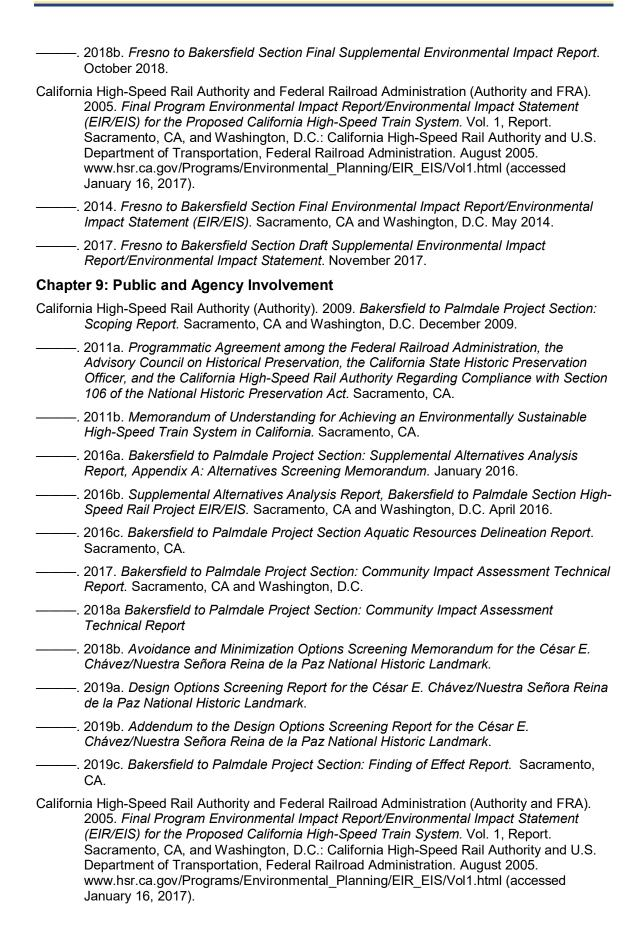
2018a. Avoidance and Minimization Options Screening Memorandum for the César E.

Chávez/Nuestra Señora Reina de la Paz National Historic Landmark.

2016).

(accessed July 22, 2016).









This page intentionally left blank