Bakersfield to Palmdale Project Section





The environmental review, consultation, and other actions required by applicable federal environmental laws for this project are being or have been carried out by the State of California pursuant to 23 U.S.C. 327 and a Memorandum of Understanding dated July 23, 2019, and executed by the Federal Railroad Administration and the State of California.



APPENDIX 3.10-A SITES OF POTENTIAL ENVIRONMENTAL CONCERN



Table 3.10-A-1 Potential Environmental Concern Sites in the Resource Study Area for the HSR Build Alternatives

| Figure 3.10-A- 1 Map ID No. | Facility Name | Site Address | Contaminants of Concern/ Lead Agency/ Environmental Issues | EDR Database Listings | Alternative RSA | Ranking Notes |
|--------------------------------------|---|--|---|--|--------------------|--|
| High-Rai | nked PEC Sites | | | | | |
| E101 | BP West Coast Products, LLC 05686/ ARCO AM PM Facility/ Prestige Stations Inc. #5345/ Dave's Investment, Inc./ ARCO Products #05686/ Circle K Stores Inc. #1355 | 111 West Avenue K, Lancaster, CA 92806 | Gasoline; release reported September 19, 2001 and case closed November 4, 2003; Los Angeles County; release of approximately 10 gallons of gasoline to soil due to a customer driving away before removing the pump nozzle. | RGA LUST (closed); HAZNET; UST; CHMIRS; RCRA-SQG; FINDS; CA FID UST; SWEEPS UST; Los Angeles HMS; ERNS; EDR US Hist Auto Stat; HIST UST | 1, 2, 3, 5 | High: this is a closed LUST site with residual contamination which will be encountered in the project footprint. |
| E102 | Lancaster Rentals, Inc./United Rentals Inc. #561 | 43631 Sierra Highway, Lancaster, CA 93534 | Waste oil / motor / hydraulic / lubricating; LUST case opened in 1990 and closed in 1998; Los Angeles County; unspecified media affected. | HAZNET; NPDES; HIST CORTESE; LUST (closed); CA FID UST; HIST UST; SWEEPS UST; LOS ANGELES COUNTY HMS | 1, 2, 3, 5 | High: this is a closed LUST site with residual contamination which will be encountered in the project footprint. |
| E113 | AV Ready Mix/Royal Luu & Thuy Nguyen/Chotto Kaur et al. | 42201 Division Street, Lancaster, CA 93534 | Waste/motor/hydraulic/lubricating oil; LUST case opened in 1990 and closed in 1994; Los Angeles County; oil contamination to site soil. | HIST CORTESE; LUST (closed); LOS ANGELES COUNTY HMS; SWEEPS UST; EMI; HIST UST | 1, 2, 3, 5 | High: this is a closed LUST site with residual contamination which will be encountered in the project footprint. |
| E114 | Gary Inglett/ Unknown | 42142 Valley Line Road, Lancaster, CA 93535 | Unknown contaminants; LUST case, opened and closed in March 1990; Los Angeles County; unknown contamination to soil. | LOS ANGELES COUNTY HMS; HIST CORTESE; LUST (closed); SWEEPS UST | 1, 2, 3, 5 | High: this is a closed LUST site with residual contamination which will be encountered in the project footprint. |
| E116 | ARCO Products/Gaur Enterprise, Inc./BP West Coast Products, LLC /ARCO #05579 | 41923 Sierra Hwy, Palmdale, CA 93550 | Gasoline; LUST case opened in January 2003 and closed in January 2007; Los Angeles County; gasoline contamination to site soil, contaminated soil reported to have been excavated. | UST; HAZNET; LUST (closed); LOS ANGELES COUNTY HMS; RCRA-SQG; FINDS; SWEEPS UST; HAZNET | 1, 2, 3, 5 | High: this is a closed LUST site with residual contamination which will be encountered in the project footprint. |



| Figure 3.10-A- 1 Map ID No. | Facility Name | Site Address | Contaminants of Concern/ Lead Agency/ Environmental Issues | EDR Database Listings | Alternative RSA | Ranking Notes |
|--------------------------------------|---|---|---|---|--------------------|--|
| E12 | Fleet Card Exxon//Chevron USA Inc/Weedpatch Chevron Station #201238/Bob Goodwin's Exxon | 8100 Brundage Lane, Bakersfield, CA 93307 | Diesel LUST case opened on June 14, 1990 and closed on August 8, 1990; Kern County Environmental Health; diesel-contaminated soil. | LUST (closed); HIST CORTESE; CA FID UST; SWEEPS UST; EMI; EDR US Historical Auto Station; UST; FINDS; Hist UST | 1, 2, 3, 5 | High: this is a closed LUST site with residual contamination which will be encountered in the project footprint. |
| E121 | Cal-Portland Cement-Sun/Mojave CA/Praxair Inc./Mojave Ready Mix Plant/ Southern California Edison- Cal Cement Substation/ Mojave Quarry | 9350 Oak Creek Road, Mojave, CA 93501 | Three reported release incidents: 1) petroleum; employee reported oil on surface of ground in 1995, unknown cause; suspect underground oil line; 2) 200 gallons of diesel released to concrete and soil during re-fueling reported in 2001; release was reportedly contained and no waterways were impacted; 3) 100 gallons of fuel oil from leak in pipeline in 2003; the area was bermed; one 58,325-gallon AST; listed as a historical waste transfer facility and case open as of 1965. | WMUDS/SWAT; HAZNET; RGA LF; UST; NPDES; UST; CHMIRS; TSCA; ICIS; AST; TRIS; FINDS; ECHO; WDS; LDS; ENF; EMI; WMUDS/SWAT; US MINES; CA FID UST; SWEEPS UST | 1, 2, 3, 5 | High: this is an open release case site with contamination which will be encountered in the project footprint. It should be noted that this site is located in the project footprint where tunneling is proposed. This is also a small quantity hazardous material release site that was immediately cleaned up, an AST/UST site, a MINES facility, and a large industrial operation including a quarry, cement manufacturing, and a historical waste transfer facility. |



| Figure 3.10-A- 1 Map ID No. | Facility Name | Site Address | Contaminants of Concern/ Lead Agency/ Environmental Issues | EDR Database Listings | Alternative RSA | Ranking Notes |
|--------------------------------------|---|---|--|---|-------------------------------------|---|
| E129 | Johnson Farms | Off Edison Road and SR 58, Edison, CA | 25 barrels (bbl) of crude oil released to land when a valve was opened on February 19, 1990 in T30 R29E S3. | ERNS | 1, 2, 3, 5 | High: this is a release site that will be encountered in the project footprint. It should be noted that this is a relatively small quantity of hazardous materials that was immediately cleaned up, but the specific location is unknown. |
| E132 | Loop Ranch LLC, Loop Ranch Limestone Quarrty | 21812 and 22450 Broome Road, Keene, CA | This site is a former mercury mine. According to EnviroStor, the potential contaminant of concern was mercury in soil. Based on review of the Addendum to the Preliminary Site Assessment Report for the Loop Ranch Cinnabar Mine Tailings, prepared by Central Sierra Environmental and dated January 18, 2008, mercury was detected in soils less than 30 feet below grade. None of the mercury detected exceeded the USEPA total or leachable mercury limits, the California soluble mercury limit, or the mercury preliminary remediation goals for an industrial site. Excavation was recommended, but was not reported as having occurred. As of November of 2010, no further action was required by DTSC. | NPDES, HAZNET | Refined CCNM Design Option | High: this is a known release site with residual mercury contamination/tailings that may be encountered in the project footprint. |
| E140 | Cactus Queen/Cactus Gold Mines/Middle Buttes Project | 2025 E Financial Way and 8941 W Backus Road, Mojave, CA | Waste transfer with State oversight. | MINES, HAZNET, WMUDS/SWAT, LDS, ENF, WMUDS/SWAT, CERC- NFRAP, HAZNET | 1, 2, 3, 5 | High: this is a known release site, waste transfer facility, land disposal site, and a MINES facility which will be encountered in the project footprint. |



| Figure 3.10-A- 1 Map ID No. | Facility Name | Site Address | Contaminants of Concern/ Lead Agency/ Environmental Issues | EDR Database Listings | Alternative RSA | Ranking Notes |
|--------------------------------------|---|---|---|--|--------------------|---|
| E15 | WM Bolthouse Farms | 7200 Brundage Lane, Bakersfield, CA 93307 | Diesel; diesel LUST case opened in September 1992 and case closed/No Further Action letter dated May 1993; Kern County; soil affected; unspecified organic liquid mixture, unspecified solvent mixture, waste oil and mixed oil; diesel, gasoline; tank bottom waste. | HAZNET; UST; HIST UST; RMP; TRIS; AST; WDS; HAULERS; EMI; NPDES; CA FID UST; SWEEPS UST; HIST CORTESE; LUST (closed); CHMIRS; ENF | 1, 2, 3, 5 | High: this is a closed LUST site and an RMP (extremely hazardous material storage) site with residual contamination which will be encountered in the project footprint. |
| E179 | Antelope Valley F.D. Dispatch/Fire Station #129 | 421 E Avenue M, Lancaster, CA | Two diesel USTs; no reported releases; 1,000-gallon and 1,500-gallon USTs; solvent or non-petroleum hydrocarbon release to soil occurred on May 7, 1996; case was closed by the Lahontan RWQCB (Region 6V) on March 21, 2000. | HIST UST/HIST CORTESE, LUST/SWEEPS UST | 1, 2, 3, 5 | High: this is a closed LUST site with residual contamination which will be encountered in the project footprint. |
| E2 | Shoemaker Property Serve Station/ Shoemaker Hubert/ Shoemaker Property/ Shoemaker Harold | 3629 Edison Hwy, Bakersfield, CA 93307 | Gasoline; LUST case opened on October 12, 1992 and closed in April 13, 1993; Kern County Environmental Health; potential aquifer contamination. | SWEEPS UST; RGA LUST; HIST UST; EDR Historical Auto Station; CA FID UST; UST; HIST CORTESE; LUST (closed); FINDS | 1, 2, 3, 5 | High: this is a closed LUST site with residual contamination which will be encountered in the project footprint. |
| E26 | Pacific Irrigation, Inc. | 11845 School Street, Edison, CA 93220 | Gasoline; gasoline LUST case opened on January 4, 1990 and closed on August 17, 1990; Kern County Environmental Health; gasoline impact to site soil. | HIST CORTESE; LUST (closed); HIST UST; UST; FINDS: EMI | 1, 2, 3, 5 | High: this is a closed LUST site with residual contamination which will be encountered in the project footprint. |
| E29 | Giumarra Farms, Inc./ Giumarra Vineyards Corp./ FMC Corp. | 12481 Edison Hwy, Bakersfield, CA 93307 | Off-specification, aged or surplus organics; gasoline; LUST case opened in September 1988 and closed in February 1998; Kern County Environmental Health; gasoline contamination to site soil. | HIST CORTESE, LUST (closed); HAZNET; FINDS; EMI | 1, 2, 3, 5 | High: this is a is a large agricultural facility and a closed LUST site with residual contamination which will be encountered in the project footprint. |



| Figure 3.10-A- 1 Map ID No. | Facility Name | Site Address | Contaminants of Concern/ Lead Agency/ Environmental Issues | EDR Database Listings | Alternative RSA | Ranking Notes |
|--------------------------------------|---|--|--|--|--------------------|--|
| E31 | Edison Jr. High School | 721 South Edison Road, Bakersfield, CA 93307 | Gasoline; LUST case opened in December 1987 and closed in December 1988; Kern County Environmental Health; gasoline contamination to site soil. | LUST (closed) | 1, 2, 3, 5 | High: this is a closed LUST site with residual contamination which will be encountered in the project footprint. |
| E4 | The Train Stop (Edison Construction Co) | 3931 Edison Hwy, Bakersfield, CA 93301 | Gasoline, diesel, unspecified oil-containing waste; LUST case opened on January 4, 1995 and closed on June 6, 1995; Kern County Environmental Health; diesel contamination to site soil. | SWEEPS UST; UST; CA FID UST; HIST CORTESE; LUST (closed); HAZNET | 1, 2, 3, 5 | High: this is a closed LUST site with residual contamination which will be encountered in the project footprint. |
| E46 | City of Lancaster Maintenance Center | 46008 7th Street West/615 W Avenue H, Lancaster, CA 93534 | Aged or surplus organics, organic solids, pesticides, inorganic solid waste, aqueous solution, organic liquid mixture, solvent mixture, liquids with pH <=2, inorganic solids, latex waste, waste oil and mixed oil, oxygenated solvents, oil-containing waste, tank bottom waste, sludge waste, aged or surplus inorganics, liquids with halogenated organic compounds, oil/water separation sludge, petroleum hydrocarbons from fuel; LUST case opened in 2003 and eligible for closure as of 2014; SWRCB, Lahontan RWQCB, Los Angeles County; petroleum hydrocarbonimpacted soil at 3 feet bgs. | LUST (open); LOS ANGELES COUNTY HMS; HAZNET; FINDS; UST; EMI; SWF/LF, CRA-SQG; SWEEPS UST | 1, 2, 3, 5 | High: this is a closed LUST site with residual contamination which will be encountered in the project footprint. |
| E51 | City of Lancaster | 45417 Sierra Hwy, Lancaster, CA 93534 | Ethylbenzene, toluene, total petroleum hydrocarbons, xylene, tank bottom waste; LUST case opened in November 2009 and eligible for closure as of August 2014; SWRCB, Lahontan RWQCB, Los Angeles County; residual total petroleum hydrocarbon contamination to site soil. | LOS ANGELES COUNTY HMS; LUST (open); HAZNET | 1, 2, 3, 5 | High: this is a closed LUST site with residual contamination which will be encountered in the project footprint. |



| Figure 3.10-A- 1 Map ID No. | Facility Name | Site Address | Contaminants of Concern/ Lead Agency/ Environmental Issues | EDR Database Listings | Alternative RSA | Ranking Notes |
|--------------------------------------|---|---|--|--|--------------------|--|
| E52 | Bills Antelope Automotive & Smog Check/ Lancaster Ford Co./ Clymore Investments Co./ Lancaster Jeep Renault/ A.P.A Auto Pros Inc./ Lancaster Ford Lincoln- Mercury/ Clymore Investments Co. | 44606 & 44614 Sierra Hwy, Lancaster, CA 93534 | Two LUST cases; 1) Waste/motor/ hydraulic/lubricating oil; LUST case opened in 1991 and closed in 1994; Los Angeles County, Lahontan RWQCB; oil contamination to unspecified media; 2. Waste/motor/ hydraulic/lubricating oil; LUST case opened in 1991 and closed in 1992; Los Angeles County, Lahontan RWQCB; oil contamination to soil. | EDR Historical Auto Station; HIST CORTESE; LUST (closed); LOS ANGELES COUNTY HMS; RCRA-SQG; FINDS; HAZNET; HIST UST; CA FID UST; SWEEPS UST; EMI; LUST, EDR US Hist Auto Stat | 1, 2, 3, 5 | High: this is a closed LUST site with residual contamination which will be encountered in the project footprint. |
| E53 | The Dairy | 44419 N Division Street, Lancaster, CA 93534 | Unspecified contaminant; leak reported on December 22, 1993 and case closed on March 25, 1996; Lahontan RWQCB; release of unspecified contaminant to soil. | HIST CORTESE; LUST (closed); UST; HIST UST; LOS ANGELES COUNTY HMS; CA FID UST; SWEEPS UST; HAZNET | 1, 2, 3, 5 | High: this is a closed LUST site with residual contamination which will be encountered in the project footprint. |
| E57/ S57 | Lancaster 76/ Antico, Peter/ Haddad Mobil/ H- Petro/ Haddad Shell Smog & Auto Repair/ Haddad Mobil Service Station/ Mini Mart/ Lancaster Former Mobil/ City of Lancaster/ J Petro | 505 W Avenue J, Lancaster, CA 93534 | Waste oil and mixed oil, aqueous solution, solvent mixture, gasoline; two LUST cases: 1) reported in 1990 and closed in 2015, gasoline/diesel contamination to site soil and aquifer used for drinking water supply, 2) opened in 1997 and open for site assessment as of 2008; Lahontan RWQCB, Los Angeles County; gasoline contamination to groundwater. | FINDS; HAZNET; RGA LUST (open); LOS ANGELES COUNTY HMS; EDR Historical Auto Station; UST; HIST CORTESE; LUST; SWEEPS UST; ERNS; CHMIRS | 1, 2, 3, 5 | High: this is a closed LUST site with residual contamination which will be encountered in the project footprint. |
| E58 | Smith & Thompson Waste Transfer Facility | 244 to 258 W Avenue L-9, Lancaster, CA 93534 | Unspecified contaminants; cleanup status open as of January 1965; Lahontan RWQCB; unspecified, contamination to unspecified media. USEPA website indicated no further action. | LDS | 1, 2, 3, 5 | High: this is a release site with residual contamination which will be encountered in the project footprint. |



| Figure 3.10-A- 1 Map ID No. | Facility Name | Site Address | Contaminants of Concern/ Lead Agency/ Environmental Issues | EDR Database Listings | Alternative RSA | Ranking Notes |
|--------------------------------------|---|---|--|---|--------------------|--|
| E59 | Petro-Lock, Inc. | 45315 Trevor Avenue, Lancaster, CA 93539 | Diesel, gasoline, waste oil; LUST case opened in 1998 and undergoing remediation as of 2011; Lahontan RWQCB; diesel and gasoline contamination to drinking water aquifer and gasoline contamination to soil only. | HIST UST; UST; RGA-SQG; FINDS; LUST (open); RGA LUST; CA FID UST; HIST UST; SWEEPS UST; SWEEPS UST; LOS ANGELES COUNTY HMS; EMI; HAZNET; EDR Historical Auto Station | 1, 2, 3, 5 | High: this is an open LUST site with contamination which will be encountered in the project footprint. |
| E74 | AV Custom Plating/Lancaster Moving & Storage | 44813 Yucca Avenue, Lancaster, CA 93534 | Gasoline; LUST case opened in October 1989 and closed in May 1990; Los Angeles County, Lahontan RWQCB; unspecified media affected. | LUST (closed); LOS ANGELES COUNTY HMS; EMI; HIST CORTESE | 1, 2, 3, 5 | High: this is a closed LUST site with residual contamination which will be encountered in the project footprint. |
| E76/ S1/ S39 | City of Lancaster | 44801 Sierra Hwy (formerly 1136 Antelope), Lancaster, CA 93534 | 1918 SM, 1923 SM - Pumps Machinery & Agricultural Implements Warehouse; 1927 SM - Well Casing Manufacturing; 1934 SM - Pumps & Well Casings; not reported; LUST case opened in 2006 and open for closure as of July 2016; Lahontan RWQCB, Los Angeles County, SWRCB; reported total petroleum hydrocarbons-impacted soil onsite, remediation needed. | LUST (open); LOS ANGELES COUNTY HMS | 1, 2, 3, 5 | High: this is an open LUST site with contamination which will be encountered in the project footprint. |
| E78 | Hunter Dodge Plymouth/HW Hunter, Inc./Five Star Auto Body/HW Hunter Chrysler/ Plymouth/HW Hunter Dodge/Chrysler/HW Hunter OMC/ Chrysler/City of Lancaster | 44733 Sierra Hwy, Lancaster, CA 93534 | Waste/ motor/ hydraulic/ lubricating oil, organic solids, oil/water separation sludge; LUST case opened in August 1990 and closed in May 1993; Los Angeles County, Lahontan RWQCB; waste/ motor/ hydraulic/ lubricating oil contamination to site soil. | HIST CORTESE; RCRA- SQG; FINDS; LUST (closed); HIST UST; HAZNET; LOS ANGELES COUNTY HMS; EMI; EDR Historical Auto Station | 1, 2, 3, 5 | High: this is a closed LUST site with residual contamination which will be encountered in the project footprint. |



| Figure 3.10-A- 1 Map ID No. | Facility Name | Site Address | Contaminants of Concern/ Lead Agency/ Environmental Issues | EDR Database Listings | Alternative RSA | Ranking Notes |
|--------------------------------------|---|--|--|---|--------------------|---|
| E83 | Tim Wells Tire Service | 45257 Sierra Hwy, Lancaster, CA 93534 | No information available. | EDR US Hist Auto Stat; LUST | 1, 2, 3, 5 | High: this is a LUST site with contamination which will be encountered in the project footprint. |
| E84 | LACDPW – Site01/LA Co. Public Works Department/Los Angeles County Department of Public Works/LA CO DPW WW Lancaster Yard/LACO DPW- Waterworks & Sewer Maintenance | 419 W Avenue J, Lancaster, CA 93535 | Chlorine, waste oil and mixed oil, alkaline solution without metals, aged or surplus organics, pesticides and other waste associated with pesticide production, solvent mixture, oil-containing waste, alkaline solution, aged or surplus inorganics, liquids with pH<=2, organic solids, inorganic solid waste, gasoline; LUST case opened and closed in April 2001; Los Angeles County, Lahontan RWQCB; gasoline contamination to site soil. | RMP; EMI; FINDS; HAZNET; UST; LOS ANGELES COUNTY HMS; HIST UST; SWEEPS UST; RGA LUST; HIST CORTESE; LUST (closed) | 1, 2, 3, 5 | High: this is a closed LUST site and an RMP (extremely hazardous material storage) site with residual contamination which will be encountered in the project footprint. |
| E88 | 44125 Yucca LLC/My Mechanic Auto Center/Little Oil Co | 44125 Yucca Avenue, Lancaster, CA 93534 | Gasoline, diesel, inorganic solid waste, tank bottom waste, organic solids, waste oil and mixed oil; LUST case opened in May 2006 and closed in April 2011; Lahontan RWQCB, Los Angeles County; gasoline, diesel contamination to site soil. | LOS ANGELES COUNTY HMS; EDR Historical Auto Station; LUST (closed); CA FID UST; SWEEPS UST; UST; HIST UST | 1, 2, 3 | High: this is a closed LUST site with residual contamination which will be encountered in the project footprint. |
| E9 | Hwy 58 Fuel Stop (Texaco)/ Clark's Coffee Shop and Mini Mart/JOBRN Inc./ Bloomquist- May Inc. | 8101 Edison Hwy, Bakersfield, CA 93307 | Gasoline, diesel LUST case opened on October 23, 1996 and closed on January 6, 1997; Kern County Environmental Health; gasoline, diesel-contaminated soil. | RGA LUST; UST; SWEEPS UST; FINDS; LUST (closed); EMI; EDR Historical Auto Station; HIST CORTESE; CA FID UST; HIST UST | 1, 2, 3, 5 | High: this is a closed LUST site and an RMP (extremely hazardous material storage) site with residual contamination which will be encountered in the project footprint. |



| Figure 3.10-A- 1 Map ID No. | Facility Name | Site Address | Contaminants of Concern/ Lead Agency/ Environmental Issues | EDR Database Listings | Alternative RSA | Ranking Notes |
|--------------------------------------|---|---|---|---|--------------------|--|
| E99 | Antelope Valley Distribution | 43851 Division Street, Lancaster, CA 93535 | Gasoline; LUST case opened in September 2003 and closed in April 2007; Los Angeles RWQCB, Los Angeles County; gasoline contamination to site soil. | SWEEPS UST; LUST (closed); UST; LOS ANGELES COUNTY HMS | 1, 2, 3 | High: this is a closed LUST site with residual contamination which will be encountered in the project footprint. |
| E1 | Jim's Radiator | 3215 Edison Hwy, Bakersfield, CA 93307 | Gasoline; LUST case opened on February 19, 1991 and closed on June 8, 1994; Kern County Environmental Health; gasoline contamination to soil. | RGA LUST; HIST CORTESE; LUST (closed); UST | 1, 2, 3, 5 | High: this is a closed LUST site with residual contamination which will be encountered in the project footprint. |
| E109 | Ralph Miller Property/ Professional Pipeline | 42851 Sierra Hwy, Lancaster, CA 93535 | Gasoline, waste oil and mixed oil; LUST case opened in October 1995 and closed in August 1996; Los Angeles County; gasoline contamination to site soil. | HIST CORTESE; LUST (closed); HAZNET | 1, 2, 3, 5 | High: this is a closed LUST site with residual contamination which will be encountered in the project footprint. |
| E11 | Cauzza Property/Vacant Land | Brundage and Edison Hwy, Bakersfield, CA 93307 | Diesel LUST case opened in 1990 and closed in 1993; Kern County Environmental Health; affected media unreported. | HIST CORTESE; LUST (closed); UST | 1, 2, 3, 5 | High: this is a closed LUST site with residual contamination which will be encountered in the project footprint. |
| E110 | Lancaster Center/United Parcel Service | 290 W Avenue L, Lancaster, CA 93534 | Diesel; release reported April 19, 2010 and closed April 28, 2011; Los Angeles County; release of diesel to site soil; multiple CHMIRS incidents. | HMIRS; HIST UST; RGA LUST (closed); HAZNET; FINDS; NPDES; WDS; CA FID UST; SWEEPS UST; Los Angeles Co HMS | 1, 2, 3, 5 | High: this is a closed LUST site with residual contamination which will be encountered in the project footprint. |
| E186 | Jacobs Oil Company Inc./Cedar-J Carwash | 560 W Avenue J, Lancaster, CA | UST listing; unreported release occurred on April 29, 2014; case closed by Lahontan RWQCB (Region 6T) on January 12, 2015. | LUST, HIST UST, UST, LOS ANGELES COUNTY HMS, SWEEPS UST | 1, 2, 3, 5 | High: this is a closed LUST site with residual contamination which will be encountered in the project footprint. |



| Figure 3.10-A- 1 Map ID No. | Facility Name | Site Address | Contaminants of Concern/ Lead Agency/ Environmental Issues | EDR Database Listings | Alternative RSA | Ranking Notes |
|--------------------------------------|---|---|---|---|--------------------|--|
| E61 | Chevron USA Inc. Lancaster Bulk Plant/ Bulk Fuel Facility #1001488 | 45218 Sierra Hwy, Lancaster, CA 93534 | Gasoline; LUST case opened in 1996 and closed in 2009; Lahontan RWQCB, Los Angeles County; gasoline contamination to soil and groundwater. | RCRA-NonGen/NLR; FINDS; LOS ANGELES COUNTY HMS; LUST (closed) | 1, 2, 3, 5 | High: this is a closed LUST site with residual contamination which will be encountered in the project footprint. |
| E63b | Mission Linen Supply/Mission Uniform Service | 619 Avenue I West, Lancaster, CA 93534 | LUST case opened and closed in May 1990 | DRYCLEANERS; HIST UST; EMI; HAZNET; | 1, 2, 3, 5 | High: this is a closed LUST site with residual contamination which will be encountered in the project footprint. |
| E65 | Former Everest Economy Gas/Gill & Sons, Inc./Alisa & Sergio Blanco | 610 Avenue I West, Lancaster, CA 93534 | Gasoline; LUST case opened on December 12, 1997 and closed December 12, 2015; Lahontan RWQCB (Region 6T); gasoline-impacted groundwater. | RGA LUST (closed); EDR Historical Auto Station; HIST UST; CA FID UST; SWEEPS UST; LOS ANGELES COUNTY HMS; HIST CORTESE; LUST (closed); HAZNET | 1, 2, 3, 5 | High: this is a closed LUST site with residual contamination which will be encountered in the project footprint. |
| E7 | Unico Chemicals Inc./ Martin Properties/ Nate Bozarth Enterprises | 7101 Edison Hwy, Bakersfield, CA 93307 | Lead, solvents, waste oil; LUST case opened on December 17, 1991 and closed on January 4, 1993; Kern County Environmental Health; lead contamination to soil. | HIST UST, FINDS, RGA LUST, HAZNET, HIST CORTESE, LUST (closed), CA FID UST, SWEEPS UST | 1, 2, 3, 5 | High: this is a closed LUST site with residual contamination which will be encountered in the project footprint. |
| E71 | Southern Pacific Trans. Co./Mobil Oil Corp. | 44922 Sierra Hwy, Lancaster, CA 93534 | Gasoline; LUST case opened in 1998; Los Angeles County; gasoline contamination to site soil. | HIST CORTESE; LUST (open); LOS ANGELES COUNTY HMS | 1, 2, 3, 5 | High: this is an open LUST site with contamination which will be encountered in the project footprint. |



| Figure 3.10-A- 1 Map ID No. | Facility Name | Site Address | Contaminants of Concern/ Lead Agency/ Environmental Issues | EDR Database Listings | Alternative RSA | Ranking Notes |
|--------------------------------------|---|--|---|--|--------------------|--|
| E73 | Unocal Corp #0773/Unocal Station #0773/City of Lancaster/Former Unocal Station #0773 | 44856 Sierra Hwy, Lancaster, CA 93534 | Gasoline, waste oil and mixed oil; waste/motor/hydraulic/lubricating oil; two LUST cases 1) opened in April 1997 and closed in January 2005; Lahontan RWQCB, Los Angeles County; non-drinking water groundwater contaminated with gasoline and 2) opened in July 1995 and closed in January 2005; Los Angeles County, Lahontan RWQCB; waste/motor/hydraulic/lubricating oil contamination to site soil. | LOS ANGELES COUNTY HMS; HIST CORTESE; LUST (closed); HAZNET; RGA LUST | 1, 2, 3, 5 | High: this is a closed LUST site with residual contamination which will be encountered in the project footprint. |
| E77 | City of Lancaster | 540 W Avenue J, Lancaster, CA | Diesel, gasoline, waste oil/motor/hydraulic/lubricating; LUST case opened 10/4/2006 and closed 2/19/2008; Los Angeles County; Tank Closure Report summarizes three 10,000-gallon gasoline USTs were removed; reportedly, total petroleum hydrocarbons (diesel and gasoline) remain in soil. | LUST (closed) | 1, 2, 3, 5 | High: this is a closed LUST site with residual contamination which will be encountered in the project footprint. |
| E80 | Unknown | 44633 Sierra Hwy, Lancaster, CA 93534 | Gasoline; LUST case opened in October 1991 and closed in May 1993; Los Angeles County, Lahontan RWQCB; unspecified media affected. | HIST CORTESE; LUST (closed) | 1, 2, 3, 5 | High: this is a closed LUST site with residual contamination which will be encountered in the project footprint. |
| E81 | Henry Walsma | 44354 Sierra Hwy, Lancaster, CA | Gasoline; LUST case opened November 3, 1990 and closed March 30, 1995; Los Angeles County; case closure summary indicates that vapor extraction was operated from July to September 1993 and October to December 1993; some contaminated soil remained 10 to 40 feet below grade and is now capped with asphalt underneath Sierra Highway. | HIST CORTESE; LUST (closed) | 1, 2, 3, 5 | High: this is a closed LUST site with residual contamination which will be encountered in the project footprint. |



| Figure 3.10-A- 1 Map ID No. | Facility Name | Site Address | Contaminants of Concern/ Lead Agency/ Environmental Issues | EDR Database Listings | Alternative RSA | Ranking Notes |
|--------------------------------------|--|---|---|--|--------------------|--|
| E82 | Gorrindo Texaco/Robert Gorrindo/Western Serve-Ur-Self Station/Jacobs Oil Co | 44339 Sierra Hwy, Lancaster, CA 93534 | Gasoline and diesel; LUST case opened February 16, 1993 and closed May 21, 2012; Lahontan RWQCB; case closure documents report contamination to soil only; soil vapor extraction operated from August 1996 through July 2005; residual petroleum-impacted soil remains at the site below 20 feet below grade. | HIST CORTESE; LUST (closed); HAZNET; EDR US Hist Auto Stat; SWEEPS UST; LOS ANGELES COUNTY HMS | 1, 2, 3, 5 | High: this is a closed LUST site with residual contamination which will be encountered in the project footprint. |
| E85 | Mobil Service Station #10-MMW/ Nabil H. Haddad #14-849-L/ Civic Center Texaco/ Green Solution Recycling/ Mobil Oil Corp/ Texaco Service Station/ Tony's Gas | 44358 10th Street N, Lancaster, CA 93534 | Gasoline; case opened on May 6, 1986 and closed on August 31, 1990; Los Angeles County; gasoline contamination to site soil. | HIST UST; RGA LUST (closed); SWEEPS UST; RCRA-SQG; FINDS; HAZNET; SWRCY; EDR US Hist Auto Stat; LOS ANGELES COUNTY HMS; UST | 1, 2, 3 | High: this is a closed LUST site with residual contamination which will be encountered in the project footprint. |
| E89 | Caltrans Lancaster Maintenance LVTOP/Maintenance Station/ Caltrans District 7 | 44023 N Sierra Hwy, Lancaster, CA 93534 | Gasoline, diesel; two closed LUST cases 1) opened in March 1989 and closed in December 1997; Lahontan RWQCB, Los Angeles County; gasoline contamination to site soil 2) opened in March 2000 and closed in January 2015; Lahontan RWQCB, SWRCB, Los Angeles County; minor petroleum hydrocarbon contamination to site soil. | AST; SWF/LF; HIST UST; HAZNET; HIST CORTESE; LUST (closed); FINDS; SWEEPS UST; LOS ANGELES COUNTY HMS; RGA LUST; RGA LF; RCRA- SQG | 1, 2, 3, 5 | High: this is a closed LUST site with residual contamination which will be encountered in the project footprint. |
| E90 | 7-Eleven Store 17837/7-11 #17837/ Southland Corp SS 17837/7-11 #17837 | 44011 Sierra Hwy, Lancaster, CA 93534 | Asbestos-containing waste, gasoline; LUST case opened in October 1991 and closed in June 1994; Los Angeles County, Lahontan RWQCB; gasoline contamination to site soil. | HIST CORTESE; LUST (closed); HIST UST; HAZNET; RGA LUST; CA FID UST; SWEEPS UST | 1, 2, 3, 5 | High: this is a closed LUST site with residual contamination which will be encountered in the project footprint. |



| Figure 3.10-A- 1 Map ID No. | Facility Name | Site Address | Contaminants of Concern/ Lead Agency/ Environmental Issues | EDR Database Listings | Alternative RSA | Ranking Notes |
|--------------------------------------|---|--|---|--|--------------------|--|
| E98 | Butler Scales/Desert Mine Industries | 43857-43859 Sierra Hwy, Lancaster, CA 93534 | Gasoline, diesel, organic solids, sludge waste; LUST case opened in February 1999 and closed in January 2012; Lahontan RWQCB, Los Angeles County; residual gasoline and diesel contamination to soil. | UST; HAZNET; LOS ANGELES COUNTY HMS; CA FID UST; SWEEPS UST; LUST (closed); RGA LUST; HIST UST | 1, 2, 3, 5 | High: this is a closed LUST site with residual contamination which will be encountered in the project footprint. |
| Moderate | e-Ranked PEC Sites | | | | | |
| E79 | Watson's Foreign Body & Paint/ MP Auto & Smog/ WB Carter & DL Carter Trust/ Industrial Radiator & Muffler/ MPS Auto/ Antelope Valley Bus High Desert Automotive Center | 44706 Yucca Avenue, Lancaster, CA 93534 | Solvent mixture, hydrocarbon solvents, organic liquid mixture, contaminated soil from clean-up, oil/water separation sludge, non-petroleum hydrocarbon; LUST case opened in May 1995 and closed in September 1997; Lahontan RWQCB, Los Angeles County; solvent or non-petroleum hydrocarbon contamination to site soil. | HAZNET; EMI; SWEEPS UST; LOS ANGELES COUNTY HMS; EDR Historical Auto Station; HIST CORTESE; LUST (closed) | 1, 2, 3 | Moderate: this is a closed LUST site with residual contamination which is located in the buffer, and is not expected to be encountered in the project footprint. |
| E111 | Nu Ease Inc. | 42644 Valley Line Road, Lancaster, CA 93535 | Unspecified contaminants; Los Angeles County; release of unspecified contaminants to soil reported and case granted closure 2/13/1990. | HAZNET; LUST; HIST CORTESE; HIST UST; RCRA-LQG; LUST (closed); CA FID UST, SWEEPS UST, LOS ANGELES COUNTY HMS | 1, 2, 3 | Moderate: this is a closed LUST site with residual contamination which is located in the buffer, and is not expected to be encountered in the project footprint. |
| E117d | Lockheed Plant 10, Building 603 | 1011 Lockheed Way, Palmdale, CA 93550 | Release of diesel to soil reported at Plant 10, Building 603, on March 10, 1993; case granted closure October 7, 2010; closure letter on GeoTracker indicates low detections of total petroleum hydrocarbons diesel and benzene, toluene, ethylbenzene, and xylene compounds; no threat to groundwater is expected and therefore closure was granted; RWQCB Case # 6B1900672T | RGA LUST (closed) | 1, 2, 3, 5 | Moderate: this is a closed LUST site with residual contamination which is located in the buffer, and is not expected to be encountered in the project footprint. |



| Figure 3.10-A- 1 Map ID No. | Facility Name | Site Address | Contaminants of Concern/ Lead Agency/ Environmental Issues | EDR Database Listings | Alternative RSA | Ranking Notes |
|--------------------------------------|------------------------------------|---|---|--|--------------------|--|
| E117e | Lockheed Martin Skunk Works | 1011 Lockheed Way, Palmdale, CA 93550 | Release of aviation fuel to soil reported at the Skunk Works facility on January 22, 1997; case granted closure August 28, 2013; No Further Action letter indicates removal of 1,500 foot pipeline and multiple USTs discovered in 1997; remediation details were not included. RWQCB Case # 6B1900811T Local Agency Case # 6389-9791 | RGA LUST (closed) | 1, 2, 3, 5 | Moderate: this is a closed LUST site with residual contamination which is located in the buffer, and is not expected to be encountered in the project footprint. |
| E117f | Lockheed Plant 10, Building 617 | 1011 Lockheed Way, Palmdale, CA 93550 | Release of gasoline and diesel reported to soil at Plant 10 Building 617 on December 11, 2014; No Further Action letter provided November 12, 2015. RWQCB Case # 6B1920021T | RGA LUST (closed) | 1, 2, 3, 5 | Moderate: this is a closed LUST site with residual contamination which is located in the buffer, and is not expected to be encountered in the project footprint. |
| E131 | Air Force Plant 42 | US Airforce Installation Restoration Program (IRP) Site SS008 – Fuel Transfer Area, Air Force Plant 42, Palmdale | Soil impacted by total petroleum hydrocarbons, VOCs, & semivolatile organic compounds; groundwater has not been impacted (CH2MHill 2012); RWQCB Case #166-62—4; local agency case #19970004 | ERNS, WMUDS/SWAT, MCS, CERCLIS, Hist UST, RGA LF | 1, 2, 3, 5 | Moderate: this is a release site with residual contamination which is located in the buffer, and is not expected to be encountered in the project footprint. |



| Figure 3.10-A- 1 Map ID No. | Facility Name | Site Address | Contaminants of Concern/ Lead Agency/ Environmental Issues | EDR Database Listings | Alternative RSA | Ranking Notes |
|--------------------------------------|--|--|---|--|--------------------|--|
| E136 | Kirschenmann Farms – Porter Shop /Porter Ranch | 12855 E Panama, Lamont, CA 93241/Malaga and Panama Lane | One 11,250-gallon AST. | AST; SWEEPS UST | 1, 2, 3, 5 | Moderate: this is an AST site and large agricultural facility which is located in the buffer and may have contamination, but is not expected to be encountered in the project footprint. |
| E148 | Pioneer Honda | 45005 North Sierra Hwy, Lancaster, CA | UST listing | CA FID UST; SWEEPS UST; LOS ANGELES COUNTY HMS; RCRA-SQG; FINDS; HIST UST | 1, 2, 3, 5 | Moderate: this is an UST site which is located in the buffer and may have contamination, but is not expected to be encountered in the project footprint. |
| E155 | Not Reported | 124 E Avenue J, Lancaster, CA 93535 | Dry cleaners | Historical cleaners | 1, 2, 3, 5 | Moderate: this is a former dry cleaning facility which is located in the buffer and may have contamination, but is not expected to be encountered in the project footprint. |
| E156 | Not Reported | 131 E Avenue J, Lancaster, CA 93535 | Dry cleaners | Historical cleaners | 1, 2, 3, 5 | Moderate: this is a former dry cleaning facility which is located in the buffer and may have contamination, but is not expected to be encountered in the project footprint. |



| Figure 3.10-A- 1 Map ID No. | Facility Name | Site Address | Contaminants of Concern/ Lead Agency/ Environmental Issues | EDR Database Listings | Alternative RSA | Ranking Notes |
|--------------------------------------|--|--|---|---|--------------------|--|
| E159 | Not Reported | 230 E Avenue K, Lancaster, CA 93535 | Former dry cleaners | Historical cleaners | 1, 2, 3, 5 | Moderate: this is a former dry cleaning facility which may have contamination. |
| E161 | Not Reported | 45543 Beech Avenue, Lancaster, CA 93534 | Former dry cleaners | Historical cleaners | 1, 2, 3, 5 | Moderate: this is a former dry cleaning facility which may have contamination. |
| E170 | Indian Wells ASR-8 | 660 W Avenue J, Lancaster, CA 93534 | UST listing; one former 1,000-gallon diesel | HIST UST | 1, 2, 3, 5 | Moderate: this is a historical UST site which is located in the buffer and may have contamination, but is not expected to be encountered in the project footprint. |
| E177 | Standard Auto Service/Chevron Station #9-7932 | 100 E Avenue J, Lancaster, CA 93534 | HIST UST; up to four USTs, 1,000 to 10,000 gallons; release of gasoline to groundwater occurred on 1/13/1992; case closed by the Lahontan RWQCB (Region 6V) on October 8, 2002. | HIST UST, US Hist Auto Stat, SWEEPS UST, LOS ANGELES COUNTY HMS, HAZNET, RGA LUST, LUST, HIST CORTESE, FINDS, | 1, 2, 3, 5 | Moderate: this is an UST site which is located in the buffer and may have contamination, but is not expected to be encountered in the project footprint. |
| E178 | David A. and Patricia Q. Fox/R.S. Stoddard Company/Pipeline Materials Inc. | 42525 Valley Line Road, Lancaster, CA 93534 | UST listing; one 1,000-gallon former product UST/nine USTs listed as active in 1999 | HIST UST/CA FID UST, SWEEPS UST, LOS ANGELES COUNTY HMS | 1, 2, 3, 5 | Moderate: this is a closed LUST site with residual contamination which is located in the buffer, and is not expected to be encountered in the project footprint. |



| Figure 3.10-A- 1 Map ID No. | Facility Name | Site Address | Contaminants of Concern/ Lead Agency/ Environmental Issues | EDR Database Listings | Alternative RSA | Ranking Notes |
|--------------------------------------|---|---|---|---|--------------------|--|
| E183 | Lancaster / Verizon California Inc. Lancaster Plant Yard | 45243 Beech Avenue, Lancaster, CA 93534 | UST listing | HIST UST; SWEEPS UST; LOS ANGELES COUNTY HMS; RCRA-SQG; FINDS | 1, 2, 3, 5 | Moderate: this is an UST site which is located in the buffer and may have contamination, but is not expected to be encountered in the project footprint. |
| E185 | Acme Rentals | 44110 Yucca Avenue, Lancaster, CA 93534 | Release of kerosene to groundwater on September 8, 1996; case was closed by Lahontan RWQCB (Region 6V) on June 12, 2003. | LUST, HIST UST, HAZNET, EMI | 1, 2, 3 | Moderate: this is an UST site which is located in the buffer and may have contamination, but is not expected to be encountered in the project footprint. |
| E189 | WL Research | 601 Oswell Street, Bakersfield, CA 93307 | Gasoline; gasoline release to soil reported in 1988, case closed in 1994; Kern County | RGA LUST (closed); HAZNET; HIST CORTESE; SLIC (closed); UST | 1, 2, 3, 5 | Moderate: this is a closed LUST site with residual contamination which is located in the buffer, and is not expected to be encountered in the project footprint. |
| E191 | Ray's Chevron/Mobil Mini Mart | 101 E Avenue J, Lancaster, CA | UST listing; up to three tanks, unreported capacity; release of methyl tertiary-butyl ether / TBA / other fuel oxygenates, gasoline to groundwater on January 1, 1996; case open as of January 29, 2015 with Lahontan RWQCB (Region 6T) as the lead agency. | SWEEPS UST, LOS ANGELES COUNTY HMS | 1, 2, 3, 5 | Moderate: this is an UST site which is located in the buffer and may have contamination, but is not expected to be encountered in the project footprint. |



| Figure 3.10-A- 1 Map ID No. | Facility Name | Site Address | Contaminants of Concern/ Lead Agency/ Environmental Issues | EDR Database Listings | Alternative RSA | Ranking Notes |
|--------------------------------------|---|--|---|---|--------------------|--|
| E198 | W B Carter & D L Carter Trust / Antelope Valley Bus Inc. | 44706 Yucca Avenue, Lancaster, CA | UST listing | SWEEPS UST; LOS ANGELES COUNTY HMS; EDR US Historic Auto Station; HIST CORTESE; LUST | 1, 2, 3 | Moderate: this is an UST site which is located in the buffer and may have contamination, but is not expected to be encountered in the project footprint. |
| E201 | Sparkletts Drinking Water Corp / H & S Automotive | 45035 North Trevor Avenue, Lancaster, CA | UST listing | SWEEPS UST; LOS ANGELES COUNTY HMS; HIST UST; HAZNET | 1, 2, 3 | Moderate: this is an UST site which is located in the buffer and may have contamination, but is not expected to be encountered in the project footprint. |
| E203 | Edison School District | Edison and Edison Highway, Bakersfield, CA | UST listing | UST | 1, 2, 3, 5 | Moderate: this is an UST site which is located in the buffer and may have contamination, but is not expected to be encountered in the project footprint. |
| E204 | County Tank | Edison & Oswell, Bakersfield, CA | UST listing | UST | 1, 3, 5 | Moderate: this is an UST site which is located in the buffer and may have contamination, but is not expected to be encountered in the project footprint. |



| Figure 3.10-A- 1 Map ID No. | Facility Name | Site Address | Contaminants of Concern/ Lead Agency/ Environmental Issues | EDR Database Listings | Alternative RSA | Ranking Notes |
|--------------------------------------|--|--|---|---|--------------------|--|
| E205 | Comanche Gas Station | 1631 S Commanche Dr, Bakersfield, CA | UST listing | UST | 1, 2, 3, 5 | Moderate: this is an UST site which is located in the buffer and may have contamination, but is not expected to be encountered in the project footprint. |
| E214 | Cox Petroleum Transport/HF Cox Inc | 7641 Edison Hwy, Bakersfield, CA | UST listing | UST; HAZNET; RCRA-SQG; FINDS; SWEEPS UST | 1, 2, 3, 5 | Moderate: this is an UST site which is located in the buffer and may have contamination, but is not expected to be encountered in the project footprint. |



| Figure 3.10-A- 1 Map ID No. | Facility Name | Site Address | Contaminants of Concern/ Lead Agency/ Environmental Issues | EDR Database Listings | Alternative RSA | Ranking Notes |
|--------------------------------------|--|---|--|--|--------------------|---|
| E41 | Lehigh Southwest Cement Company/Calaveras Cement Co./Monolith Limestone Quarry | 13573 E Tehachapi Blvd, Tehachapi, CA 93561 | Release of waste oil, motor /hydraulic/ lubricating oil; case opened in 2005 and closed in 2008; Kern Co. Environmental Health and Central Valley RWQCB; release of waste oil from a pipeline impacting unspecified media; closure letter reviewed on GeoTracker and No Further Action designation was recommended; LUST case opened in 2003 and eligible for closure as of 2014; SWRCB, Lahontan RWQCB, Los Angeles County; petroleum hydrocarbon-impacted soil at 3 ft.below grade; 2) SLIC case is a groundwater case; other contaminants include: Al, Cd, total Cr, Cu, Pb, Hg, Ni, Fe, and Mn; reported in 1997, no additional information available; 3) CHMIRS listing indicates that an AST was overfilled in 2001 and the spill was contained in a bermed area; 4) 50 gallons of diesel reported from a pinhole in an underground pipeline in 1997; 5) 50 gallons of diesel in 2003, material was reportedly contained; site listed as cleanup program site due to heavy metals reported in groundwater in 1980; site listed as open and inactive as of 2009; listed as open as of 1977; 37,690-gallon AST onsite; active limestone quarry; reclamation not started. Prior to 1980, waste kiln brick and other industrial refuse had been landfilled onsite (RWQCB 1989). Currently the landfill is capped and the property is used as a transfer storage facility where debris is staged for sorting and recycling (2012). The western limit of the capped landfill is located approximately 0.75 mile west of the proposed electrical transmission line to Oak Creek Road. | LUST (closed); ICIS; FINDS; NPDES; SWF/LF; WDS; WMUDS/SWAT; ENF; LDS; CHMIRS; SLIC (open); LUST; FINDS; UST; HAZNET; ERNS; CHMIRS; EMI; US MINES; CERC-NFRAP; ECHO; TRIS; TSCA; AST; US AIRS; SEMS-ARCHIVE | 1, 2, 3, 5 | Moderate: this is an open SLIC site and a closed LUST site which is located in the buffer and may have contamination, but is not expected to be encountered in the project footprint. |



| Figure 3.10-A- 1 Map ID No. | Facility Name | Site Address | Contaminants of Concern/ Lead Agency/ Environmental Issues | EDR Database Listings | Alternative RSA | Ranking Notes |
|--------------------------------------|--|--|---|---|--------------------|--|
| E54 | Southern California Gas Company/Lancaster District | 44416 N Division Street, Lancaster, CA 93534 | Gasoline; case opened on April 22, 2002 and closed on January 13, 2015; SWRCB; gasoline contamination to site soil; closure documents indicate groundwater likely not affected. | HIST UST; EMI; FINDS; UST; LUST (closed); SWEEPS UST; LOS ANGELES COUNTY HMS; HAZNET | 1, 2, 3, 5 | Moderate: this is a closed LUST site with residual contamination which is located in the buffer, and is not expected to be encountered in the project footprint. |
| E55 | Golden Pac Foods/ Consolidated Freightways | 330 W Pillsbury Street, Lancaster, CA 93534 | Corrosive liquid; gasoline. | HMIRS; HIST UST; CA FID UST; SWEEPS UST; LOS ANGELES COUNTY HMS | 1, 2, 3 | Moderate: this is an UST site which is located in the buffer and may have contamination, but is not expected to be encountered in the project footprint. |
| E63a | Mission Linen Supply/Mission Uniform Service/ Mission Industries/Fashion Dry Cleaners | 44926 Yucca Avenue, Lancaster, CA 93535 | Gasoline; LUST case, opened and closed in 1990; Los Angeles County; unspecified media affected; SLIC case opened in June 2011 and under assessment as of August 2011, after discovery of perchlorethylene and trichloroethylene in the site indoor air, soil vapor, and soil. | WIP; LOS ANGELES COUNTY HMS; CA FID UST; HIST UST; SWEEPS UST; HIST CORTESE; LUST; EDR Historical Cleaners; RGA LUST | 1, 2, 3 | Moderate: this is an open SLIC site with residual contamination which is located in the buffer, and is not expected to be encountered in the project footprint. |
| E95 | Formal Rental Services Corp/ ACME Rents/Rental Service Corp | 44110 Yucca Avenue, Lancaster, CA | Kerosene; Lahontan RWQCB; release to groundwater reported September 8, 1996 and case granted closure June 12, 2003. | RGA LUST (closed); HAZNET; HIST UST; EMI; Los Angeles Co HMS; RCRA- SQG; FINDS | 1, 2, 3 | Moderate: this is a closed LUST site with residual contamination which is located in the buffer, and is not expected to be encountered in the project footprint. |



| Figure 3.10-A- 1 Map ID No. | Facility Name | Site Address | Contaminants of Concern/ Lead Agency/ Environmental Issues | EDR Database Listings | Alternative RSA | Ranking Notes |
|--------------------------------------|---------------|--|--|-----------------------|--------------------|--|
| S11 | Not Available | Portion of 400-416 W Lumber/ 44825 Yucca Ave, Lancaster, CA | 1910 SM - Lancaster Lumber Company | na | 1, 2, 3, 5 | Moderate: this is a historical lumber yard facility which may have contamination. |
| S13 | Not Available | Formerly 929 Antelope Ave, Lancaster, CA | 1918 SM, 1923 SM - Lancaster Garage (280- gallon gasoline tank underground). 1927 SM - Antelope Valley Garage Auto Repair. 1934 SM - Auto Repairing | na | 1, 2, 3, 5 | Moderate: this is a historical garage facility with an underground tank and a historical auto repair site, which may have contamination. |
| S19 | Not Available | Portion of 525 W Lancaster Blvd (formerly 130 W 10th St), Lancaster, CA | 1927 SM, 1934 SM - Pressing | na | 5 | Moderate: this is a historical pressing facility, possible former dry cleaners, which is located in the buffer and may have contamination, but is not expected to be encountered in the project footprint. |
| S23 | Not Available | Portion of 44915 Sierra Hwy (formerly 941-959 Antelope Ave) | 1927 SM, 1934 SM - Lancaster Inn Garage & Repairing | na | 1, 2, 3, 5 | Moderate: this is a historical garage and repair shop which may have contamination. |



| Figure 3.10-A- 1 Map ID No. | Facility Name | Site Address | Contaminants of Concern/ Lead Agency/ Environmental Issues | EDR Database Listings | Alternative RSA | Ranking Notes |
|--------------------------------------|---------------|--|---|-----------------------|--------------------|---|
| S29 | Not Available | Portion of 44853 Yucca (formerly 148 Lumber St), Lancaster, CA | 1927 SM, 1934 SM - Auto Repairing | na | 1, 2, 3, 5 | Moderate: this is a historical auto repair shop which may have contamination. |
| S30 | Not Available | Portion of 412 W Lancaster Blvd (formerly 138 Lumber St), Lancaster, CA | 1927 SM, 1934 SM - Machinery Warehouse | na | 1, 2, 3, 5 | Moderate: this is a historical machinery warehouse which may have contamination. |
| S31 | Not Available | 44942 Cedar Avenue, Lancaster, CA | 1923 SM - Welding | na | 5 | Moderate: this is a historical welding facility which is located in the buffer and may have contamination, but is not expected to be encountered in the project footprint. |
| S36 | Not Available | 547 W Lancaster Boulevard (formerly 44 West 10th Street), Lancaster, CA | 1918 SM, 1923 SM - Machine Shop | na | 5 | Moderate: this is a historical machine shop site which is located in the buffer and may have contamination, but is not expected to be encountered in the project footprint. |



| Figure 3.10-A- 1 Map ID No. | Facility Name | Site Address | Contaminants of Concern/ Lead Agency/ Environmental Issues | EDR Database Listings | Alternative RSA | Ranking Notes |
|--------------------------------------|---------------|--|--|-----------------------|--------------------|--|
| S37 | Not Available | 549 W Lancaster Boulevard, Lancaster, CA | 1923 SM - Tin Shop | na | 5 | Moderate: this is a historical tin shop which is located in the buffer and may have contamination, but is not expected to be encountered in the project footprint. |
| S43 | Not Available | 44655 Sierra Hwy (formerly 1217 Antelope), Lancaster, CA | 1927 SM, 1934 SM - Oil Storage | na | 1, 2, 3, 5 | Moderate: this is a historical oil storage site which may have contamination. |
| S45 | Not Available | Formerly 815 Yucca Ave, Lancaster, CA | 1934 SM - Concrete Pipe Manufacturing | na | 1, 2, 3, 5 | Moderate: this is a historical pipe manufacturing facility which may have contamination. |
| S5 | Not Available | Lancaster, CA | 1918 SM, 1923 SM - Lancaster Feed & Fuel Company Warehouse | na | 1, 2, 3, 5 | Moderate: this is a historical feed and fuel company which may have contamination. |
| S6 | Not Available | Portions of 423 W Lancaster Blvd (formerly 130 E 10th), Lancaster, CA | 1918 SM, 1923 SM, 1927 SM, 1934 SM - Antelope Valley Lumber Company | na | 1, 2, 3, 5 | Moderate: this is a historical car and oil house which may have contamination. |



| Figure 3.10-A- 1 Map ID No. | Facility Name | Site Address | Contaminants of Concern/ Lead Agency/ Environmental Issues | EDR Database Listings | Alternative RSA | Ranking Notes |
|--------------------------------------|---|--|---|--|--------------------|--|
| E145 | Consolidated Freightways/Golden Pac Foods | 330 W Pillsbury, Lancaster, CA | UST listing; two 1,000-gallon tanks | CA FID UST, SWEEPS UST, LOS ANGELES COUNTY HMS | 1, 2, 3 | Moderate: this is an UST site which is located in the buffer and may have contamination, but is not expected to be encountered in the project footprint. |
| E181 | Antelope Valley Warehouse / LA CO AGRI COMM/WTS & MEASURES | 44720 Yucca Avenue, Lancaster, CA 93534 | UST listing | HIST UST; LOS ANGELES COUNTY HMS; FINDS | 1, 2, 3 | Moderate: this is an UST site which is located in the buffer and may have contamination, but is not expected to be encountered in the project footprint. |
| E193 | Lions Construction | 44033 N Division, Lancaster, CA | UST listing; reported active in 1989 | SWEEPS UST, LOS ANGELES COUNTY HMS | 1, 2, 3 | Moderate: this is an UST site which is located in the buffer and may have contamination, but is not expected to be encountered in the project footprint. |
| E194 | Wicks Lumber | 43755 Division Street, Lancaster, CA | UST listing; tanks reported active in 1989 | SWEEPS UST, LOS ANGELES COUNTY HMS | 1, 2, 3, 5 | Moderate: this is an UST site which is located in the buffer and may have contamination, but is not expected to be encountered in the project footprint. |



| Figure 3.10-A- 1 Map ID No. | Facility Name | Site Address | Contaminants of Concern/ Lead Agency/ Environmental Issues | EDR Database Listings | Alternative RSA | Ranking Notes |
|--------------------------------------|--|--|---|-----------------------|---|---|
| E208 | Ave L & Business Center Gas Station | 421 E Avenue L, Lancaster, CA | UST listing; no details provided | UST | 1, 2, 3, 5 | Moderate: this is an UST site which is located in the buffer and may have contamination, but is not expected to be encountered in the project footprint. |
| E213 | Keene Helibase/Kern County Fire Department/Fire Station 11 | 30356 Woodford Tehachapi Road, Keene, CA 93531 | UST listing | UST; HAZNET; FINDS | 1, 2, 3, 5, CCNM Design Option | Moderate: this is an UST site which is located in the buffer and may have contamination, but is not expected to be encountered in the project footprint. |
| S48 | Not Available | Portion of 44812 Beech Ave (formerly 1048 Beech Ave), Lancaster, CA | 1934 SM - Auto Repair & Furniture Upholstering | na | 1, 2, 3, 5 | Moderate: this is a historical auto repair shop which may have contamination. |
| S56 | Not Available | 44910 Yucca Avenue, APNs 3138011053 & 3138011029, Lancaster, CA | 1918 SM - Tank | na | 1, 2, 3 | Moderate: this is a historical tank site with unknown former contents, which is located in the buffer and may have contamination, but is not expected to be encountered in the project footprint. |



AST = Aboveground Storage Tank

CA FID UST = Cal-EPA's Facility Inventory Database of Underground Storage Tanks

CERC-NFRAP = Archived Comprehensive Environmental Response, Compensation, and Liability Information System Site Listing

CHMIRS = California Hazardous Materials Incident Reporting System

CORTESE = "Cortese" Hazardous Waste & Substances Sites List

ECHO = Enforcement and Compliance History Online

EMI = Cal ARB's Emissions Inventory Data

ENF = Enforcement Action Listing

ERNS = Emergency Response Notification System

FID = Facility Inventory Database

FINDS = USEPA's Facility Index System/Facility Identification Initiative Program Summary Report

HAZNET = California Department of Toxic Substances Control hazardous waste manifest database (1993+)

HIST = Historical

HMS = Hazardous Materials System

ICIS = Integrated Compliance Information System

LDS = Land Disposal Site

LUST = Leaking Underground Storage Tank

NFRAP = No Further Remedial Action Planned

NPDES = U.S. EPA's National Pollutant Discharge Elimination System

RCRA = Resource Conservation and Recovery Act

RCRA-LQG = RCRA Large Quantity Generators

RCRA-NonGen = RCRA Non Generators/No Longer Regulated

RCRA-SQG = RCRA Small Quantity Generators

RGA = Recovered Government Archive

RMP = Risk Management Plan

SLIC = Spills, Leaks, Investigations, and Cleanups

SWEEPS = Statewide Environmental Evaluation and Planning System

SWF/LF = Solid Waste Information System

SWRCY = California recycler database

TRIS = USEPA's Toxic Chemical Release Inventory System

TSCA = Toxic Substances Control Act

UIC = Underground injection wells listed in the California Oil and Gas Wells database

US Hist Auto Stat = U.S. Historical Auto Station database

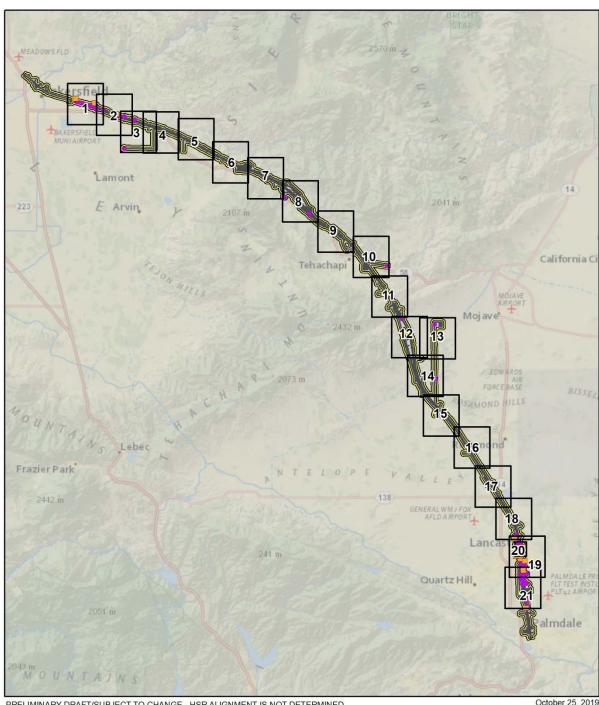
USMINES = Mines Master Index File

UST = Underground Storage Tank

WMUDS/SWAT = Waste Management Unit Database System

WDS = Waste Discharge System





PRELIMINARY DRAFT/SUBJECT TO CHANGE - HSR ALIGNMENT IS NOT DETERMINED SOURCE: Esri/National Geographic (2019); Tiger (2015); Phase 4B Engineering data from CHSRA (10/2019); Environmental Data Resources, Inc. (2015 and 2016); Sanborn (2015).

October 25, 2019

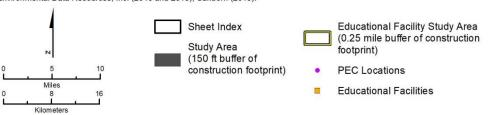


Figure 3.10-A-1 PEC Sites in the RSA - Overview





Figure 3.10-A-1 PEC Sites in the RSA (Sheet 1)



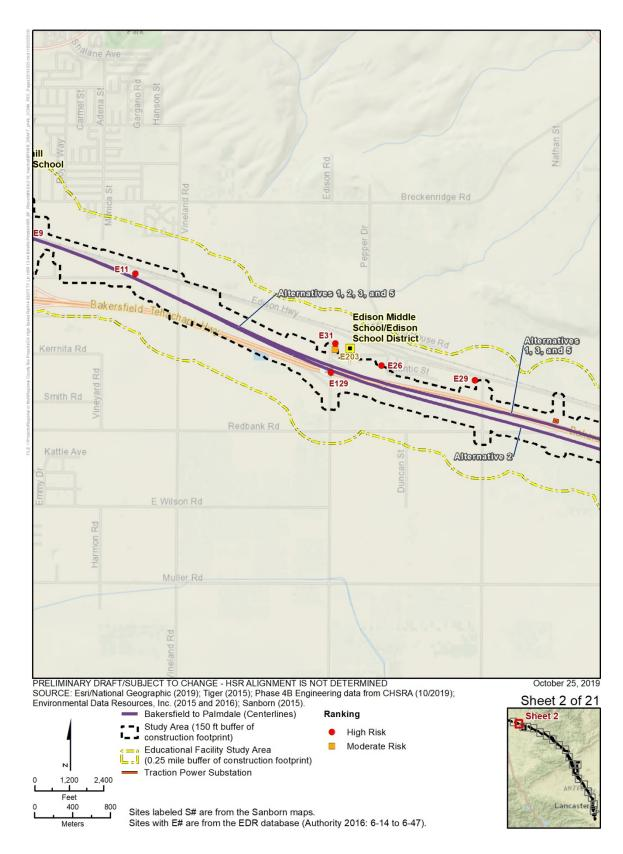


Figure 3.10-A-1 PEC Sites in the RSA (Sheet 2)



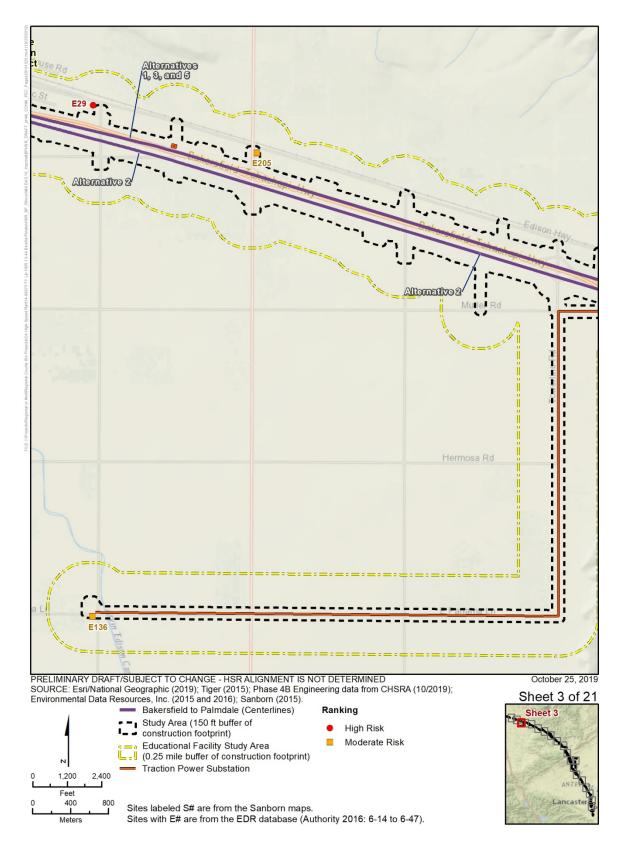


Figure 3.10-A-1 PEC Sites in the RSA (Sheet 3)



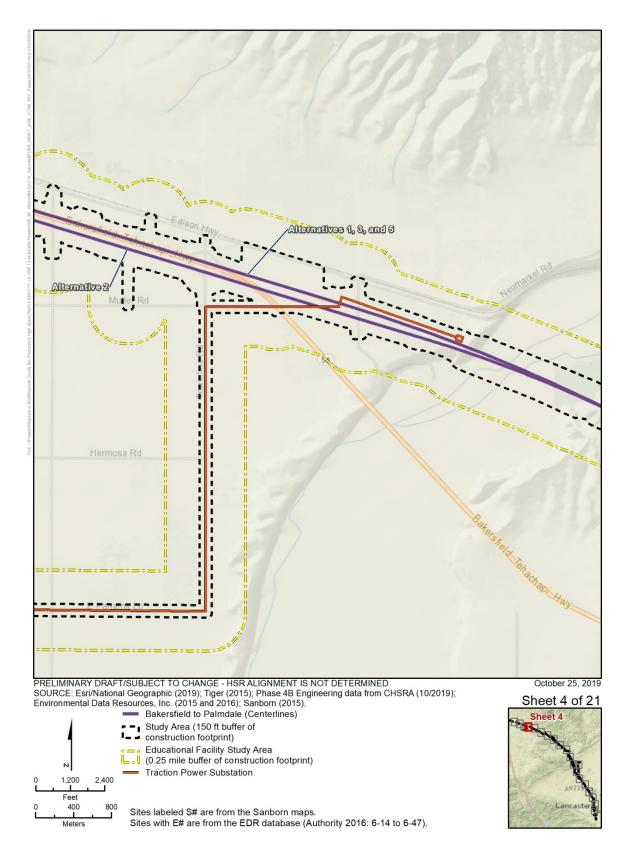


Figure 3.10-A-1 PEC Sites in the RSA (Sheet 4)



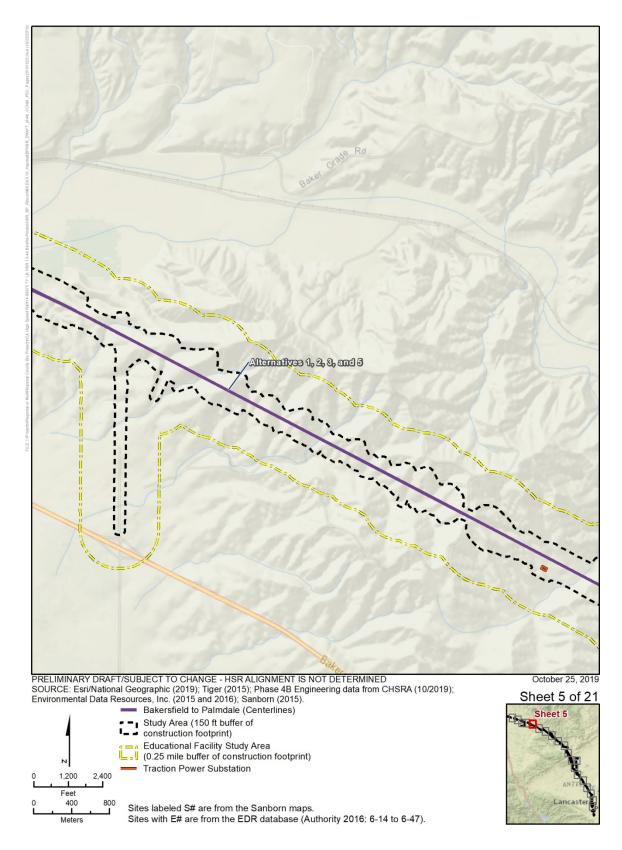


Figure 3.10-A-1 PEC Sites in the RSA (Sheet 5)



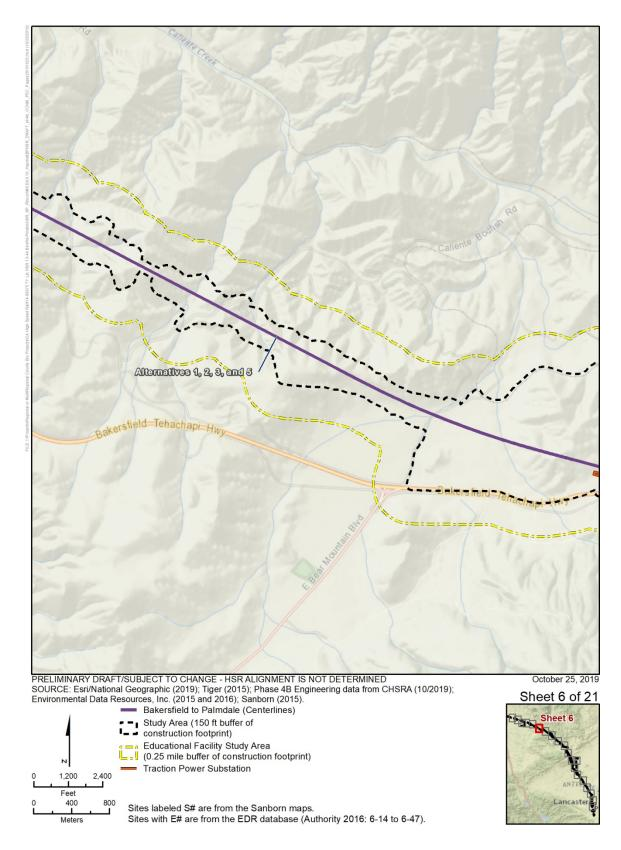


Figure 3.10-A-1 PEC Sites in the RSA (Sheet 6)



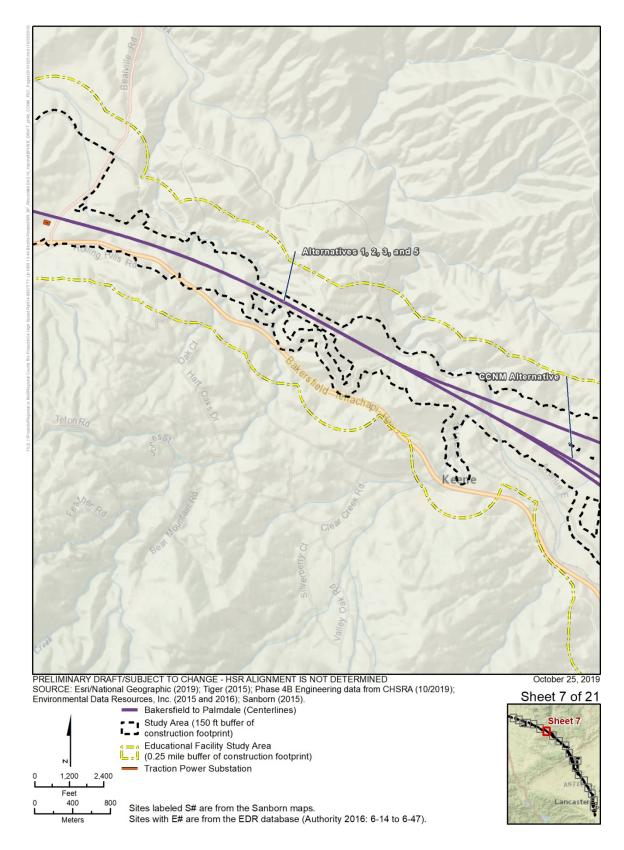


Figure 3.10-A-1 PEC Sites in the RSA (Sheet 7)



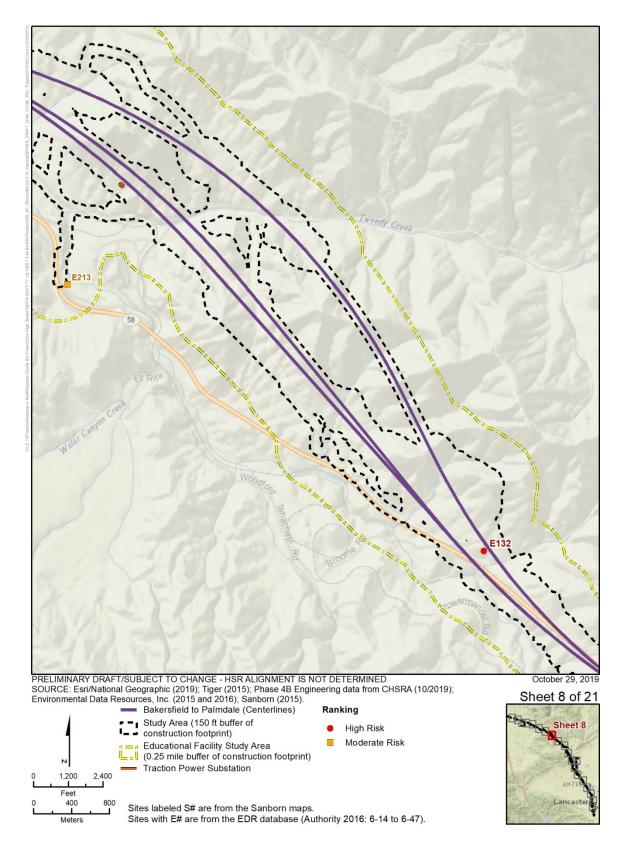


Figure 3.10-A-1 PEC Sites in the RSA (Sheet 8)



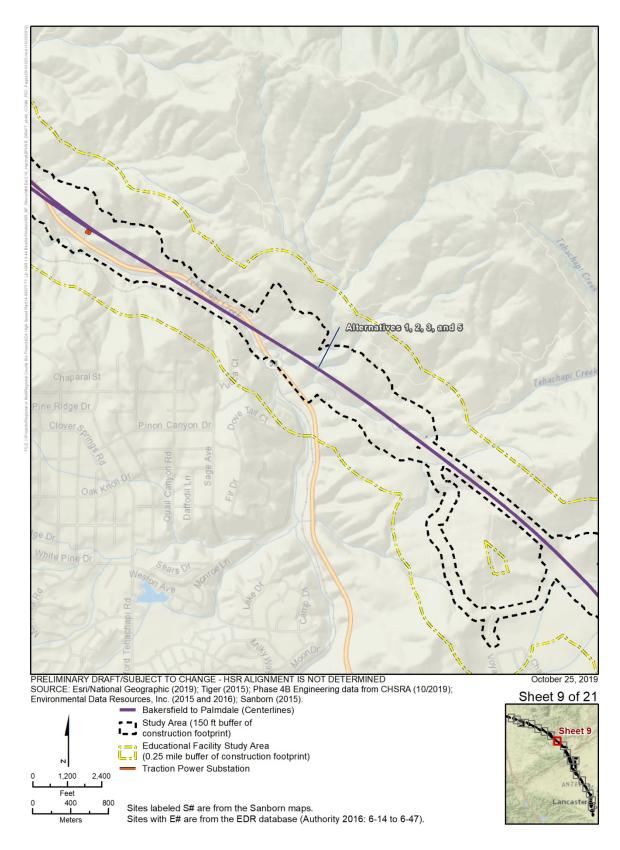


Figure 3.10-A-1 PEC Sites in the RSA (Sheet 9)



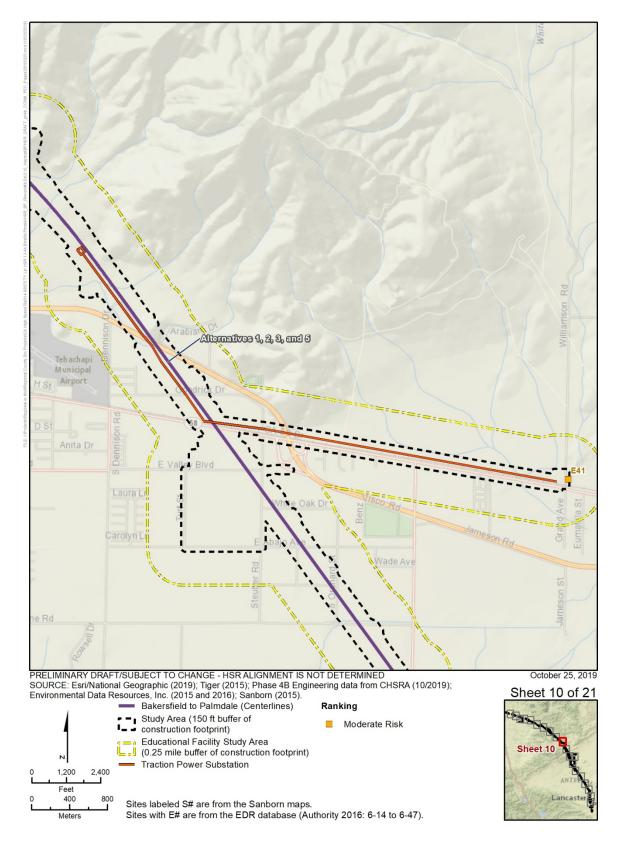


Figure 3.10-A-1 PEC Sites in the RSA (Sheet 10)



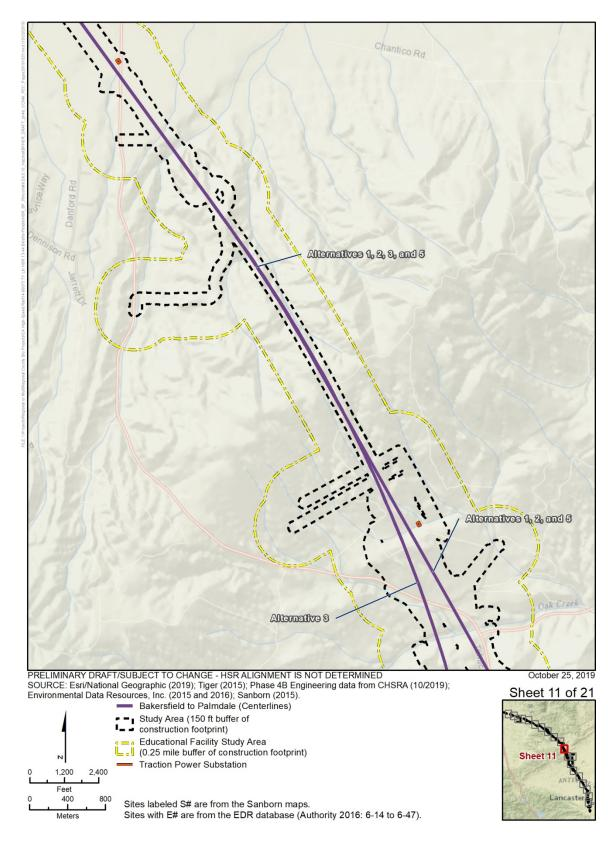


Figure 3.10-A-1 PEC Sites in the RSA (Sheet 11)



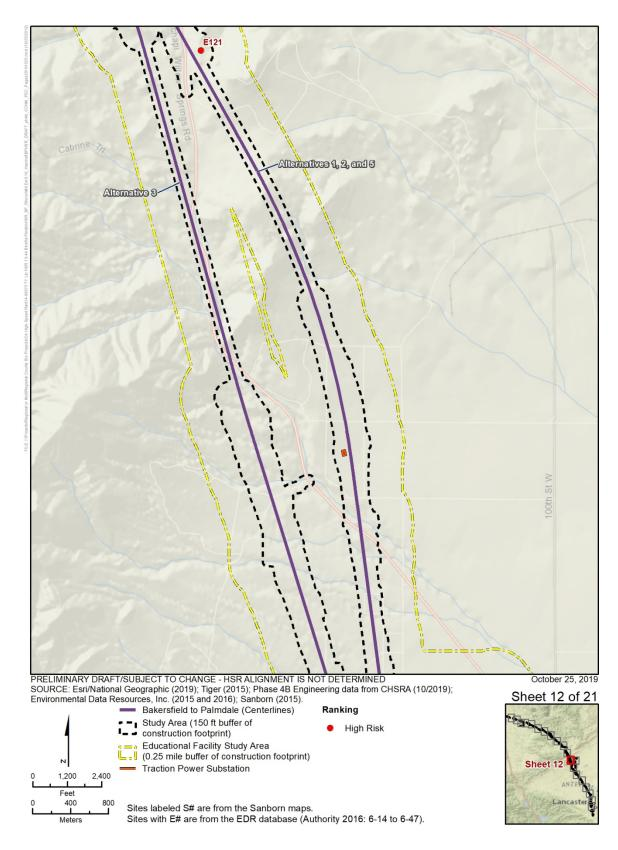


Figure 3.10-A-1 PEC Sites in the RSA (Sheet 12)



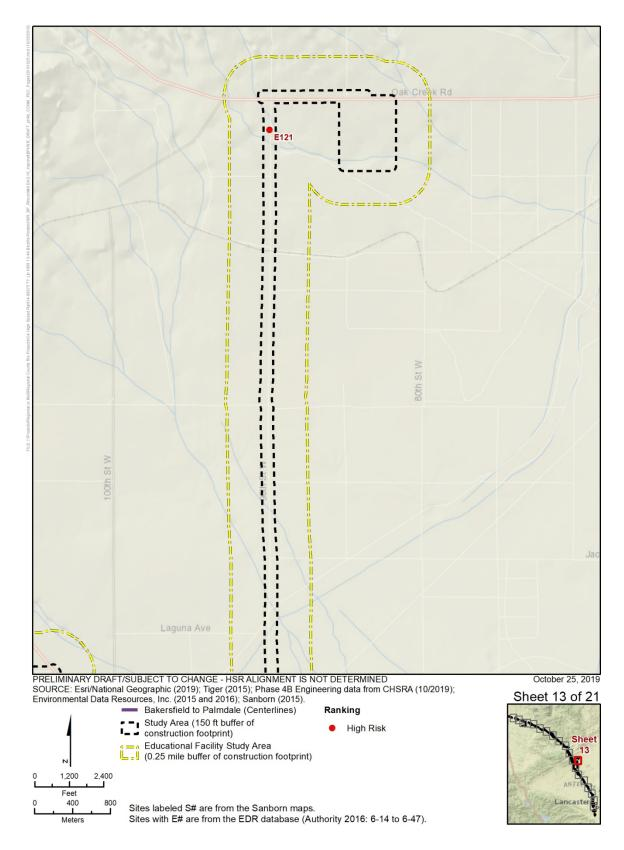


Figure 3.10-A-1 PEC Sites in the RSA (Sheet 13)



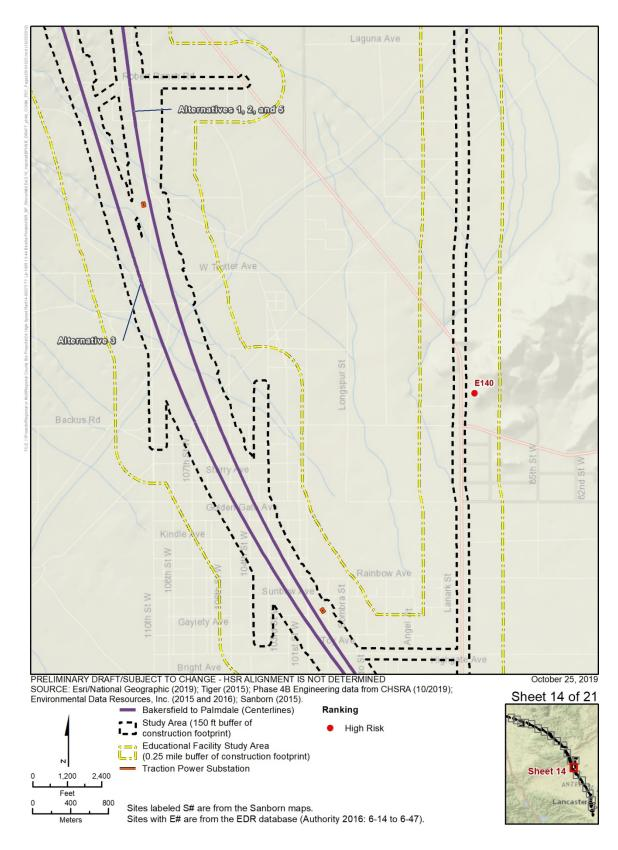


Figure 3.10-A-1 PEC Sites in the RSA (Sheet 14)



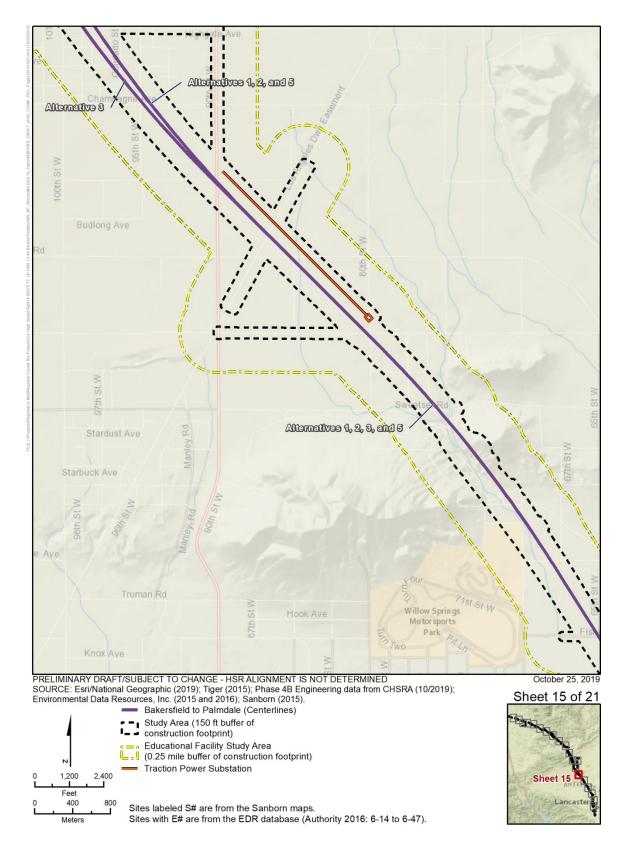


Figure 3.10-A-1 PEC Sites in the RSA (Sheet 15)



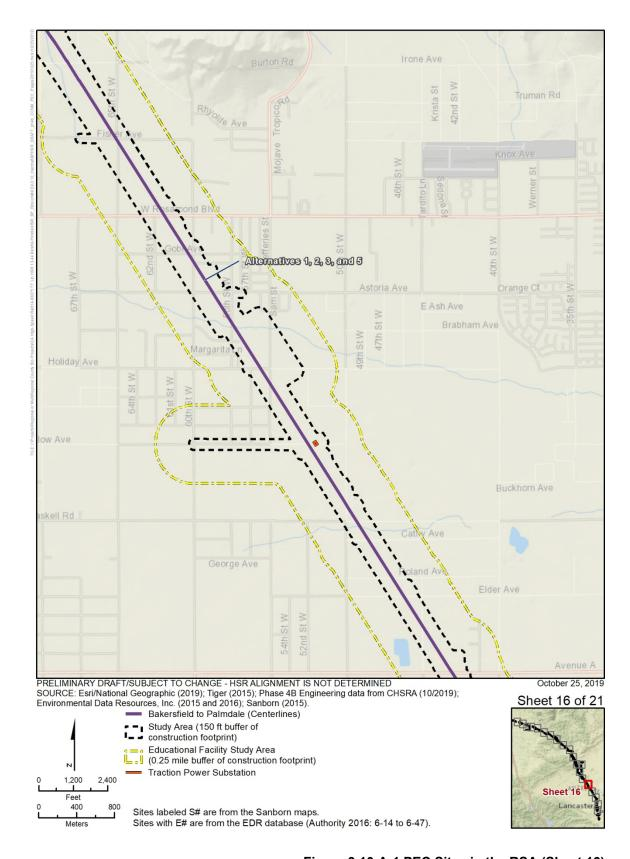


Figure 3.10-A-1 PEC Sites in the RSA (Sheet 16)



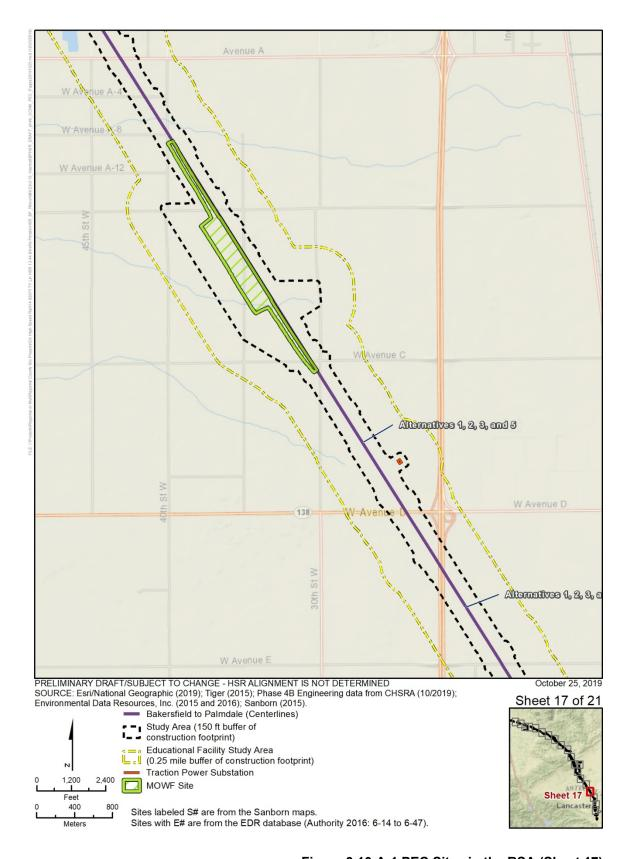


Figure 3.10-A-1 PEC Sites in the RSA (Sheet 17)



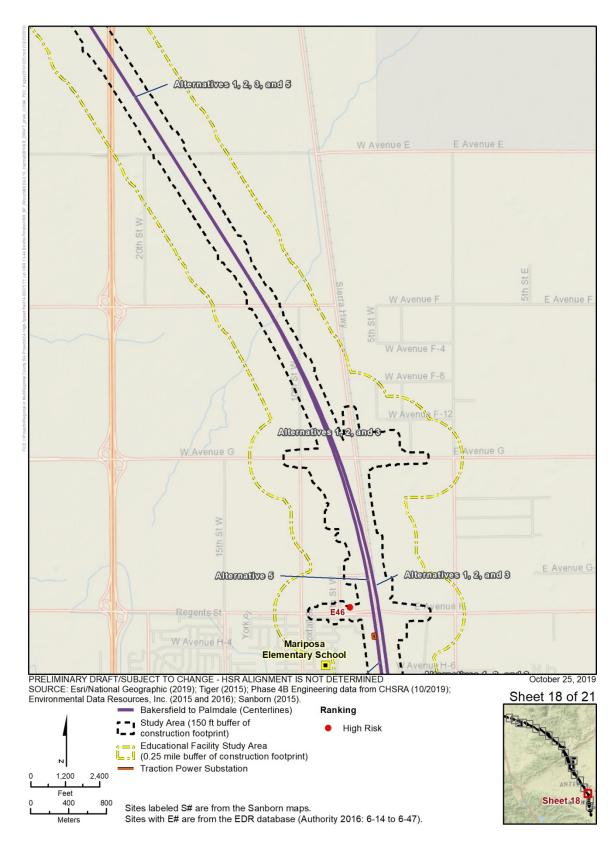


Figure 3.10-A-1 PEC Sites in the RSA (Sheet 18)



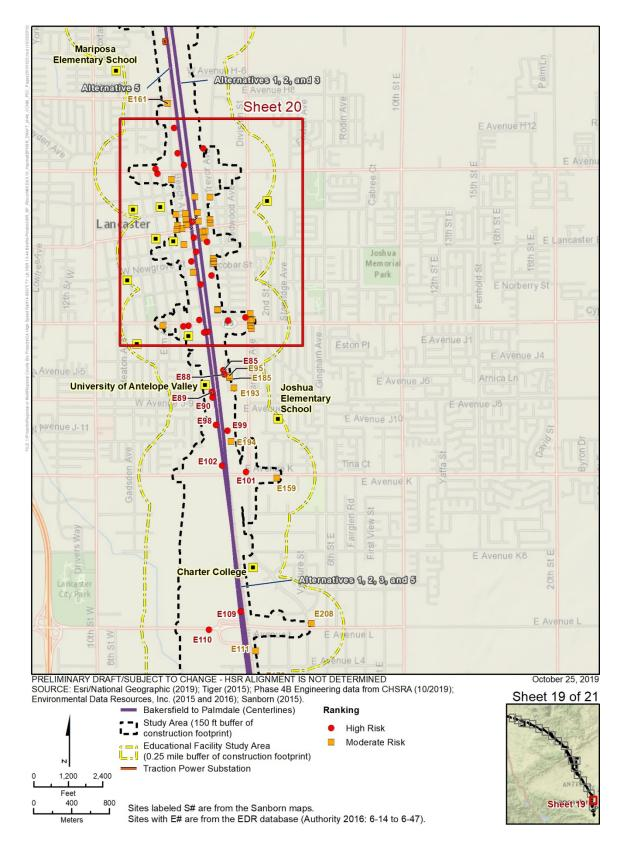


Figure 3.10-A-1 PEC Sites in the RSA (Sheet 19)



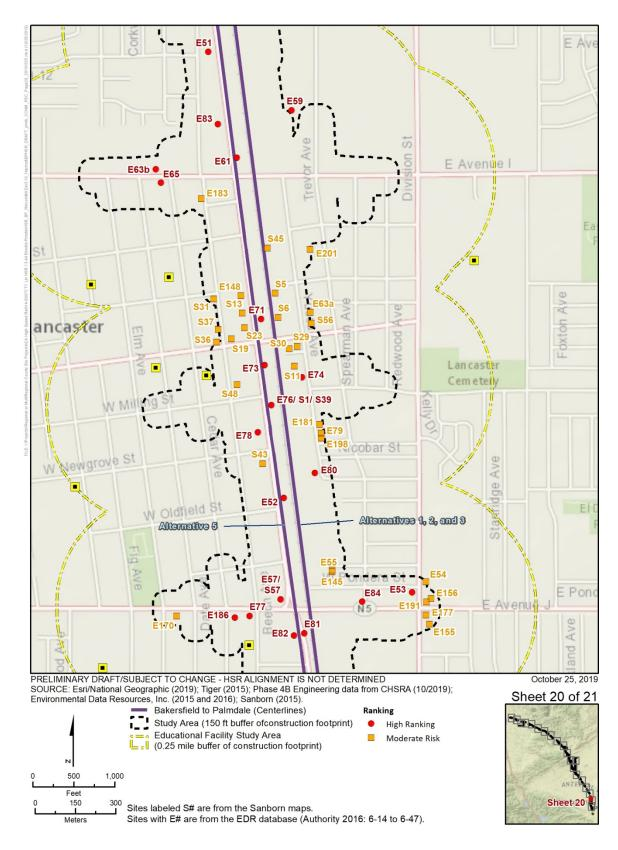


Figure 3.10-A-1 PEC Sites in the RSA (Sheet 20)



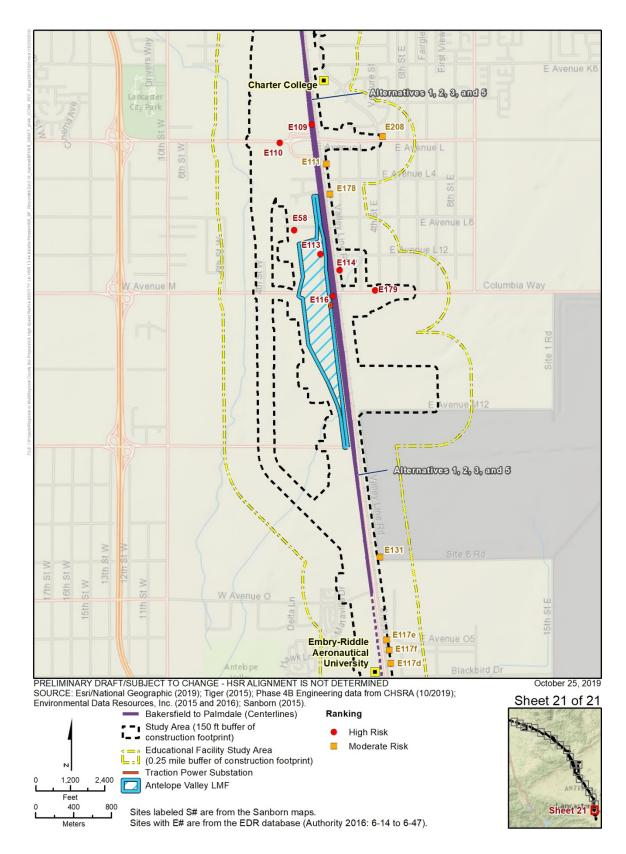


Figure 3.10-A-1 PEC Sites in the RSA (Sheet 21)



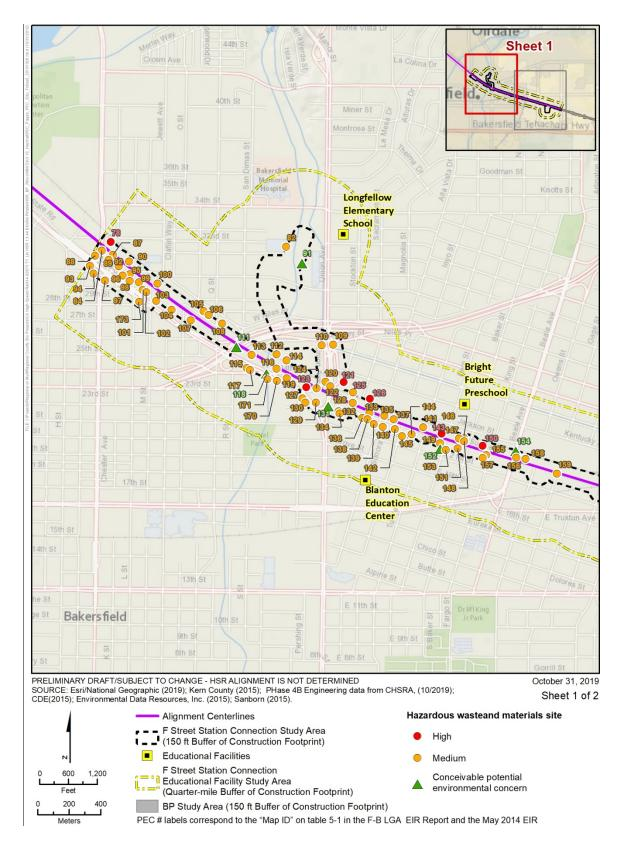


Figure 3.10-A-2 PEC Sites in the Bakersfield Station Resource Study Area (Sheet 1)



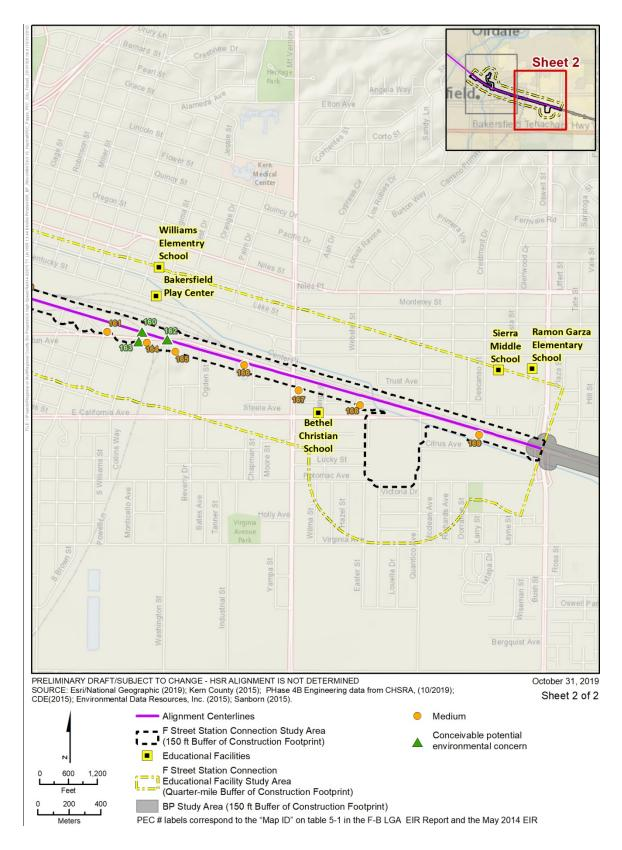


Figure 3.10-A-2 PEC Sites in the Bakersfield Station Resource Study Area (Sheet 2)



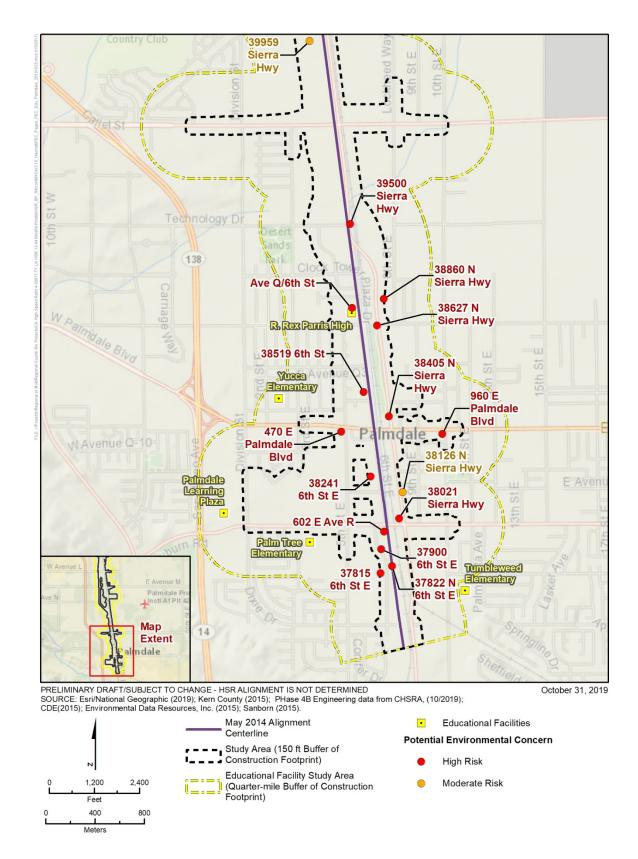


Figure 3.10-A-3 PEC Sites in the Palmdale Station Resource Study Area