California High-Speed Rail Authority

Sacramento

Stockton

Bakersfield to Palmdale Project Section



Appendix 3.13-B: Figures

January 2020



The environmental review, consultation, and other actions required by applicable Federal environmental laws for this project are being or have been carried out by the State of California pursuant to 23 U.S.C. 327 and a Memorandum of Understanding dated July 23, 2019, and executed by the Federal Railroad Administration and the State of California.

an Dieg





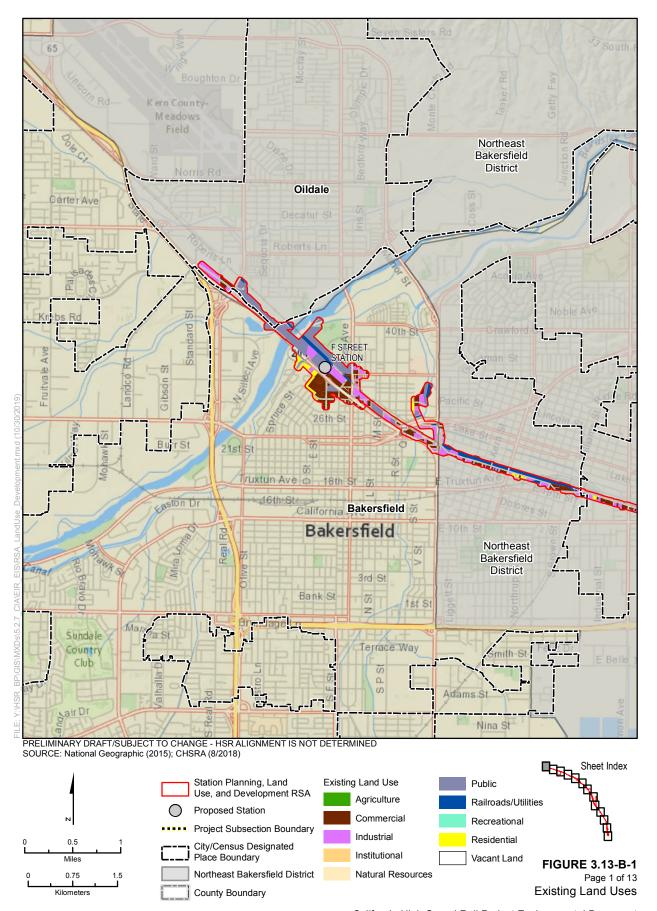
APPENDIX 3.13-B: FIGURES

This appendix contains figures in support of Section 3.13, Station Planning, Land Use, and Development. Specifically, this appendix contains the following figures:

- Figure 3.13-B-1: Existing Land Uses (13 pages)
- Figure 3.13-B-2: Planned Land Uses (13 pages)
- Figure 3.13-B-3: Northeast Bakersfield (1 page)

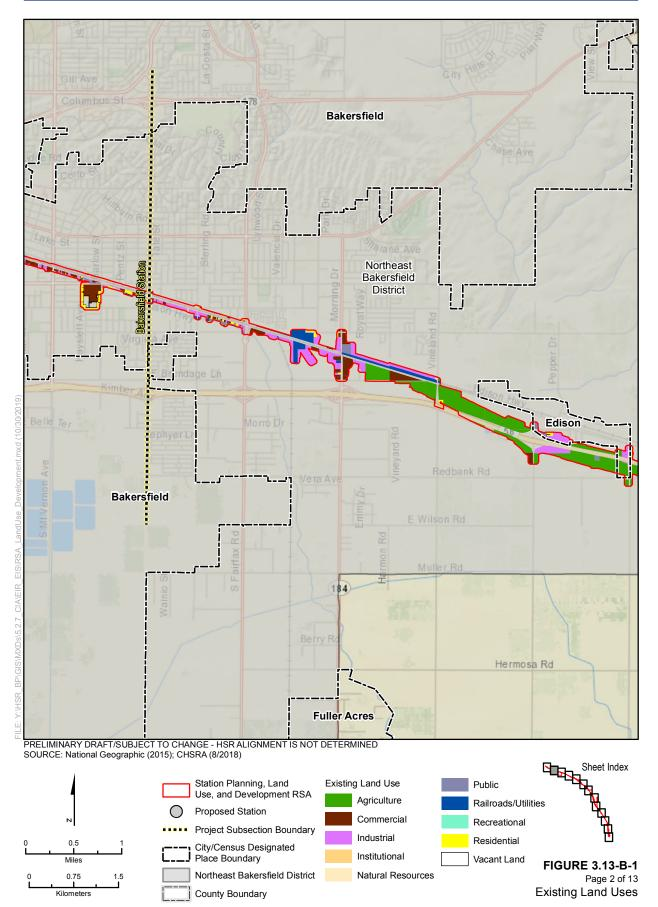






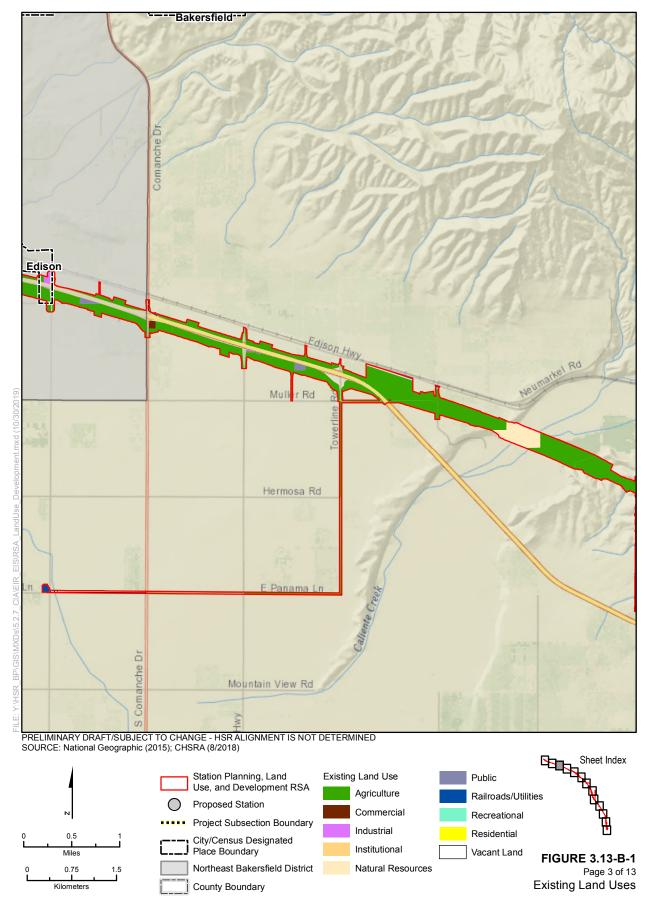






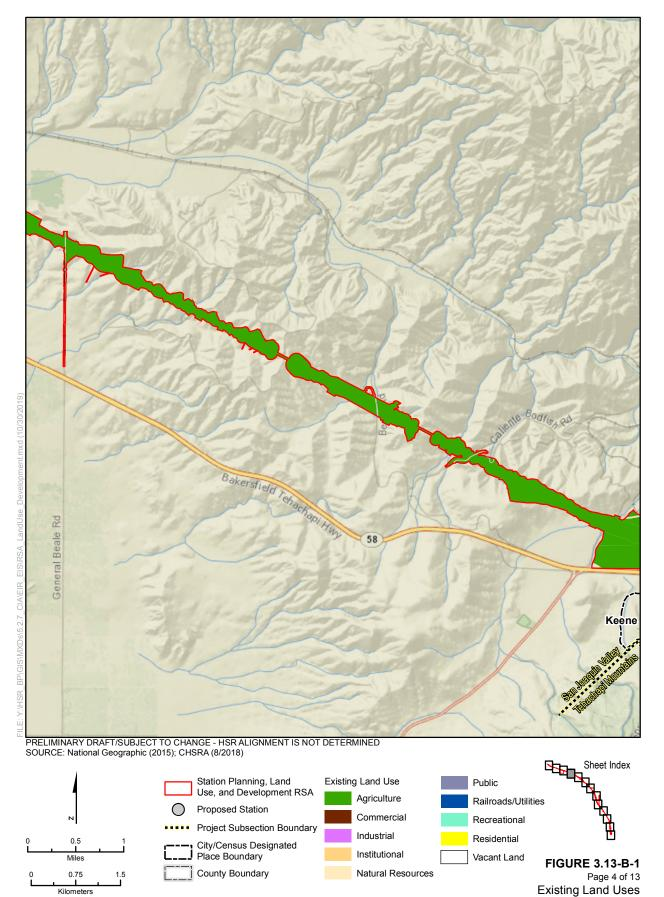




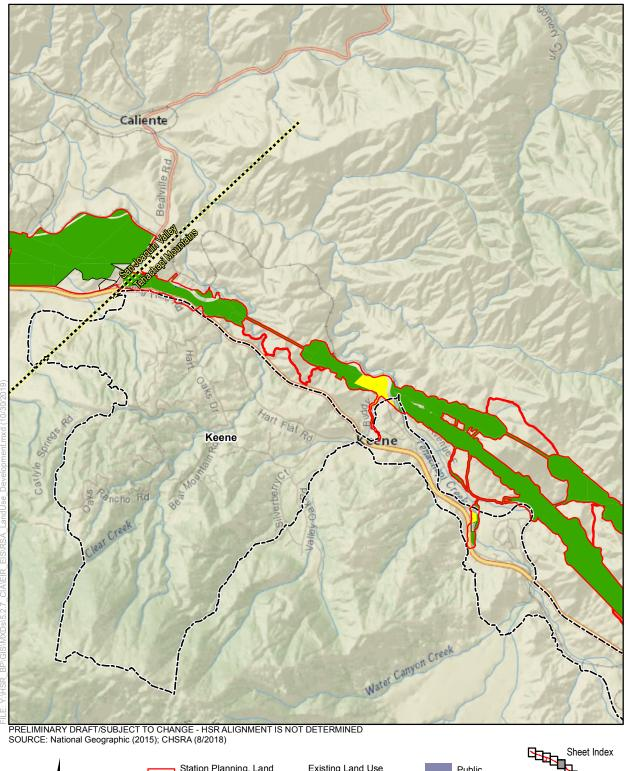





Page | 3.13.A-8



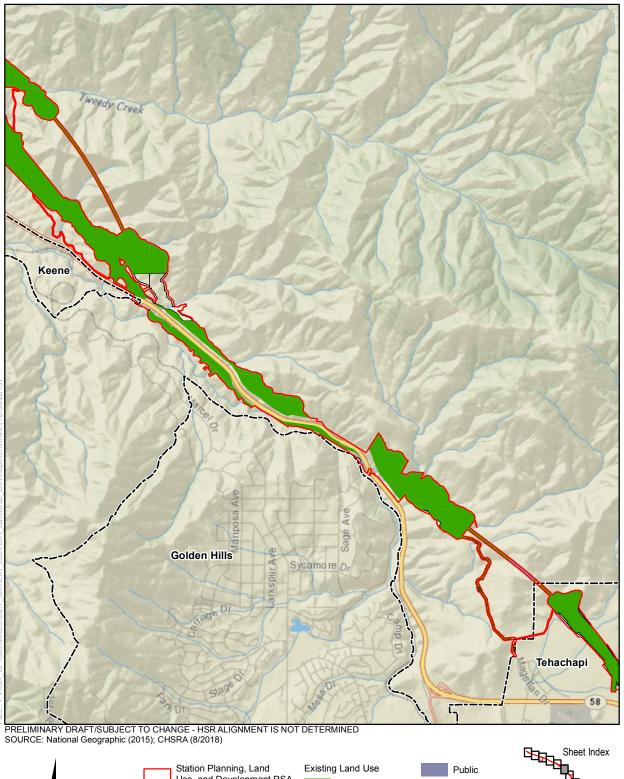







Bakersfield to Palmdale Project Section

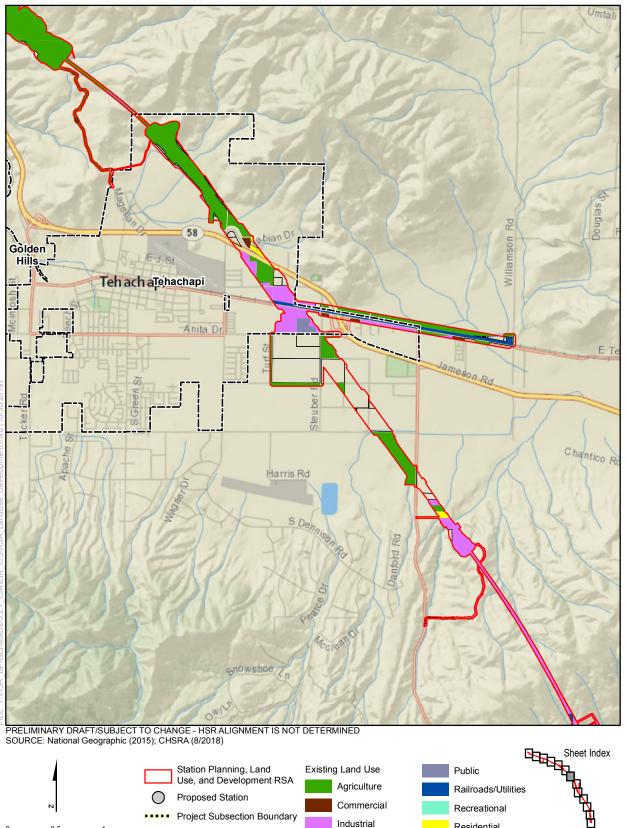






Bakersfield to Palmdale Project Section









Residential

Vacant Land

0.5

Miles

0.75

Kilometers

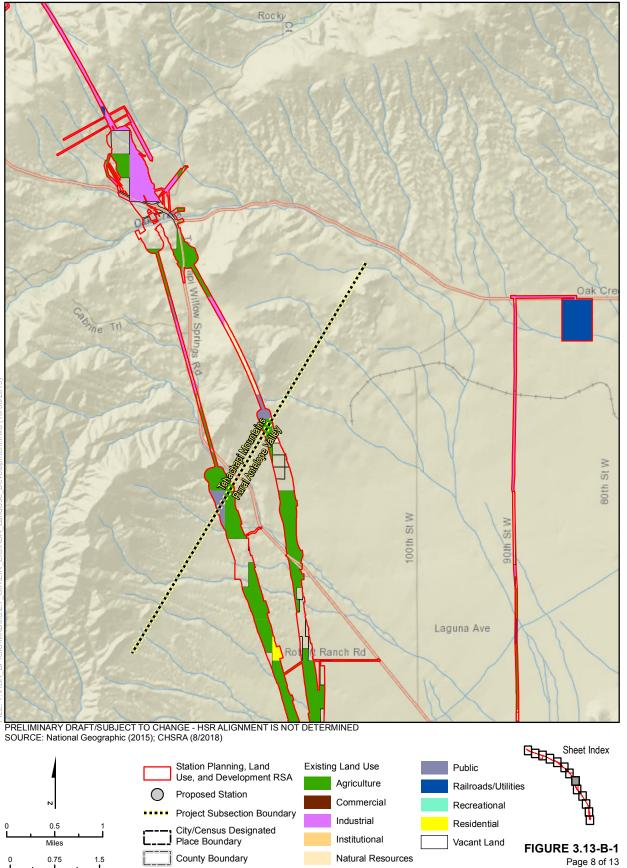
1.5

FIGURE 3.13-B-1

Existing Land Uses

Page 7 of 13





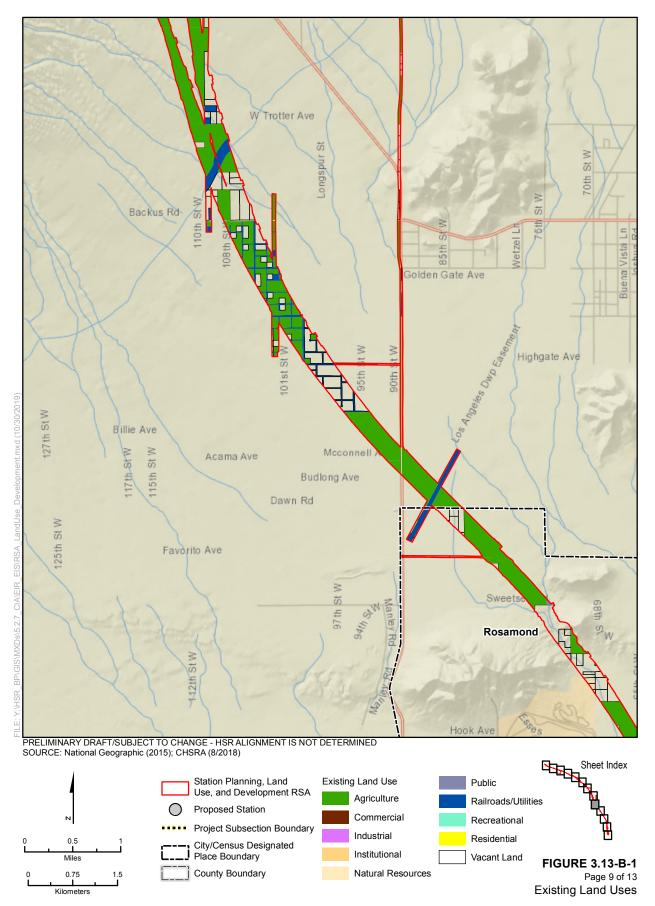
Existing Land Uses



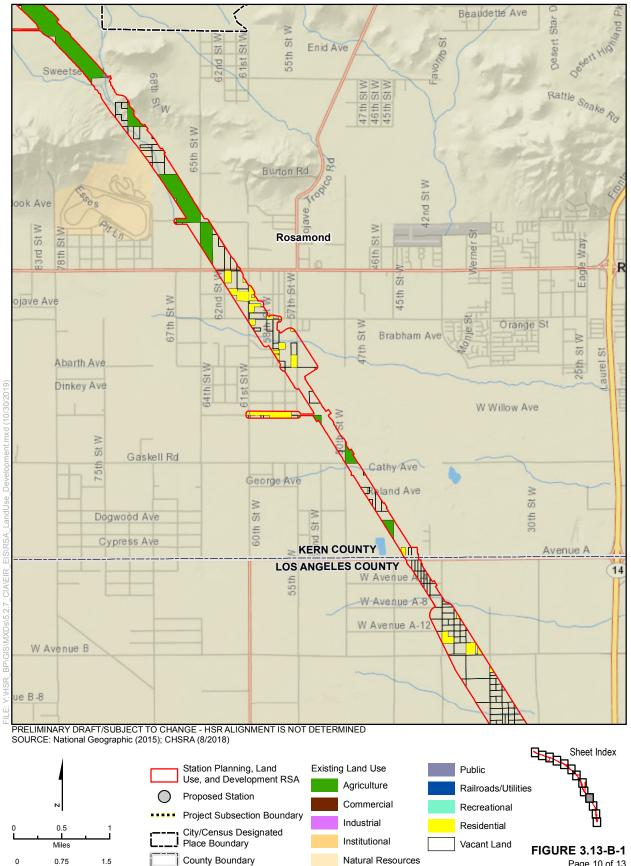
Kilometers









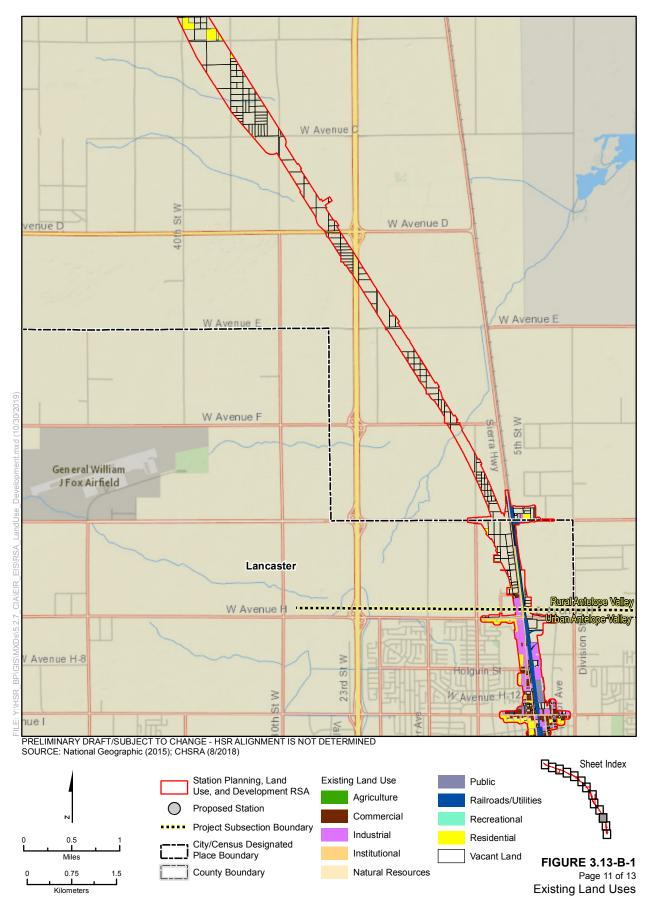


Page 10 of 13 Existing Land Uses

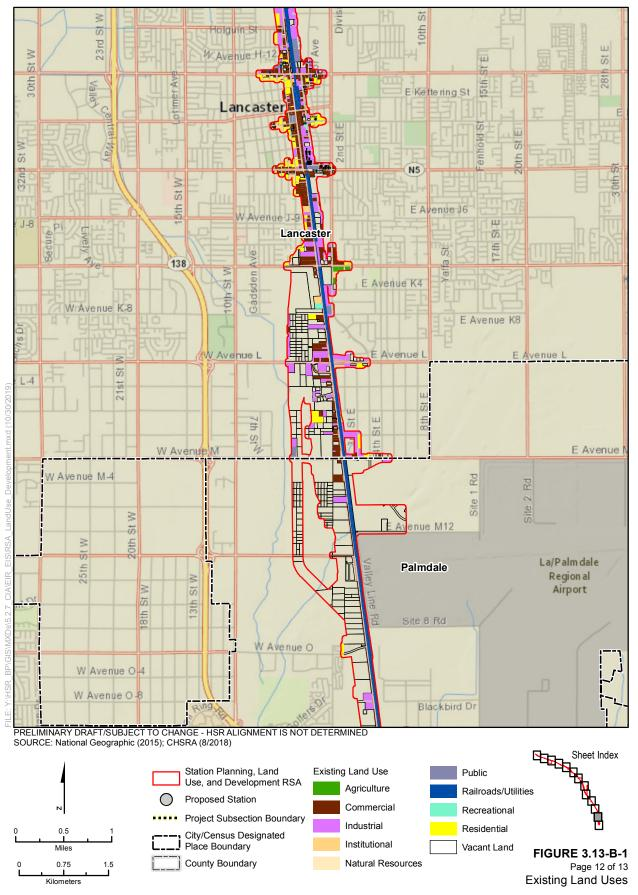
California High-Speed Rail Project Environmental Document

Kilometers





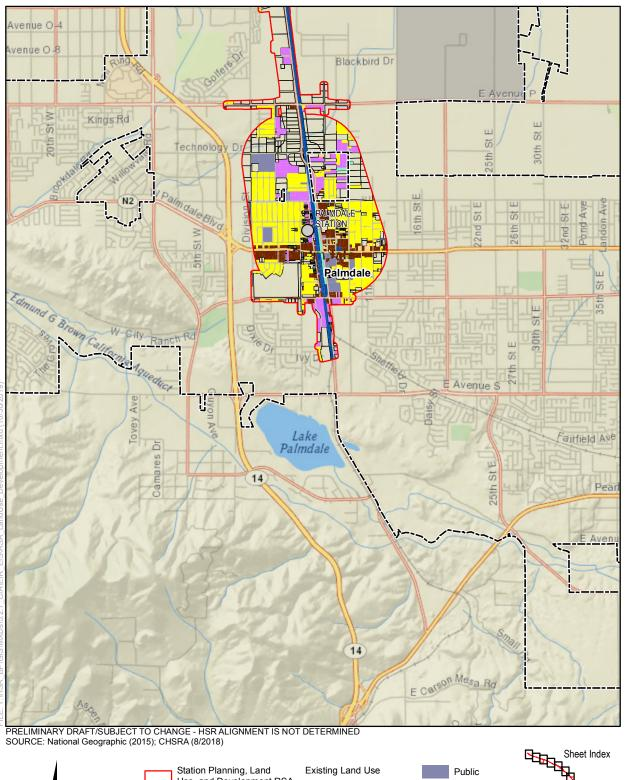







Page | 3.13.A-26

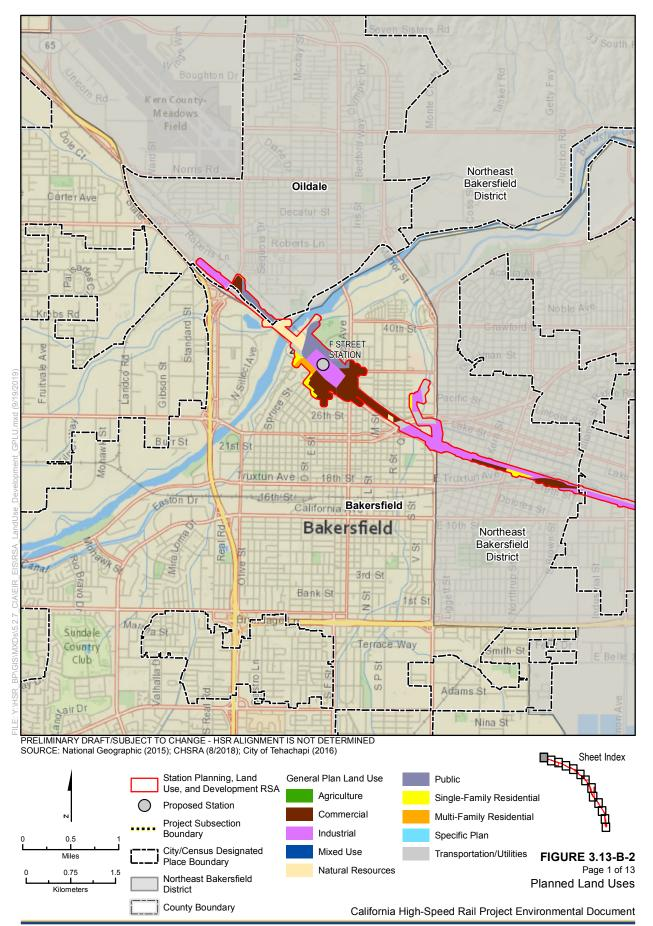






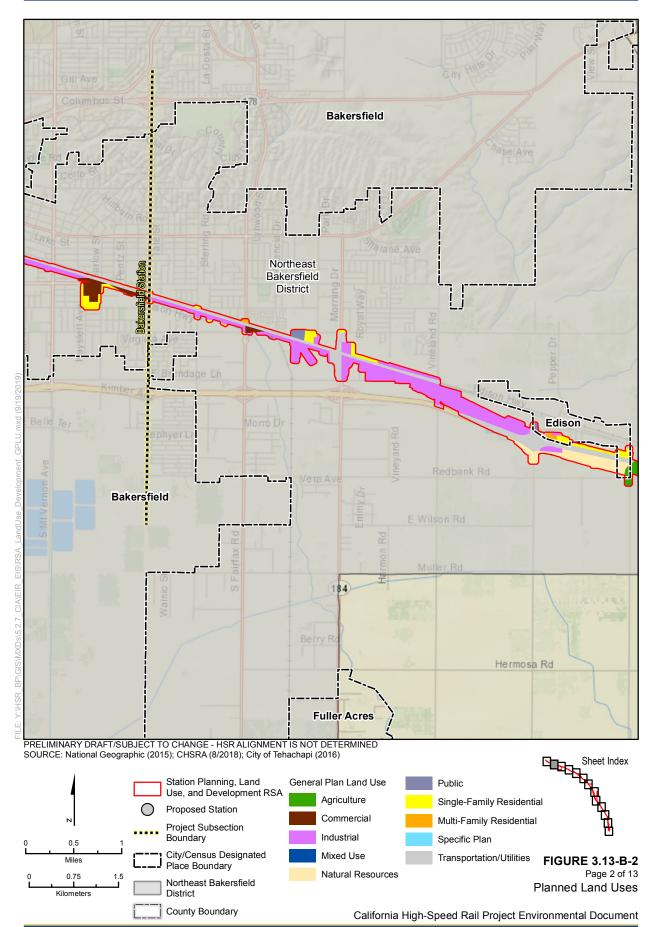








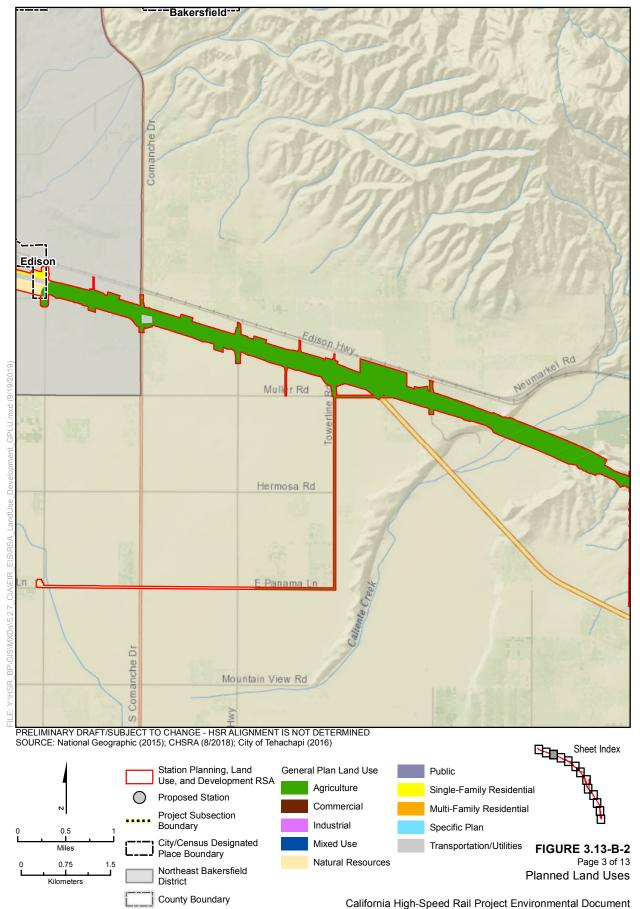




Bakersfield to Palmdale Project Section





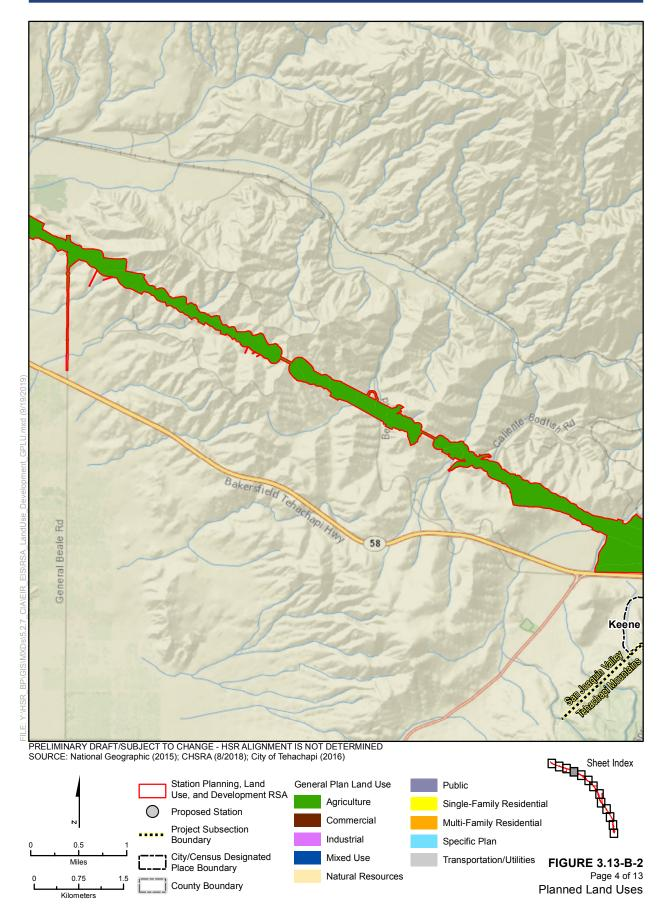


October 2019

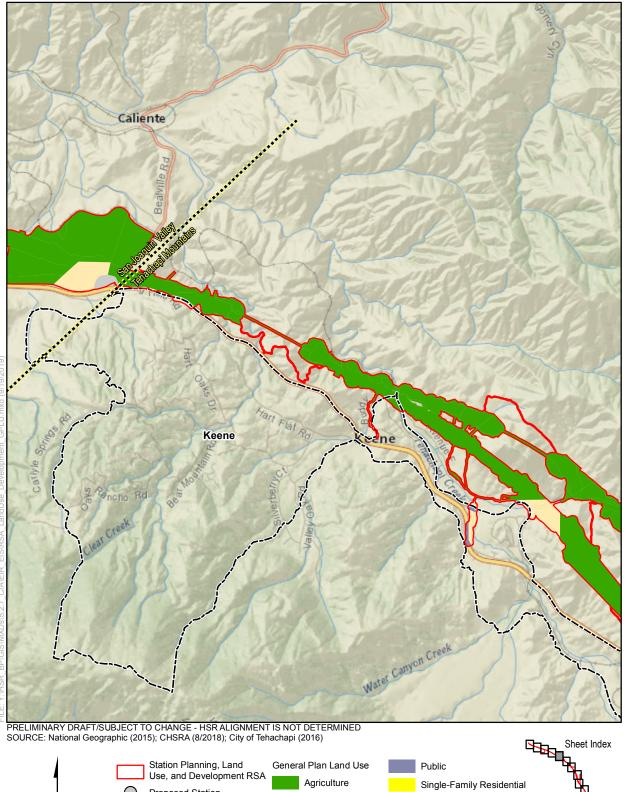
ngn-opeed Rain Tojeet Environmental Document

Bakersfield to Palmdale Project Section





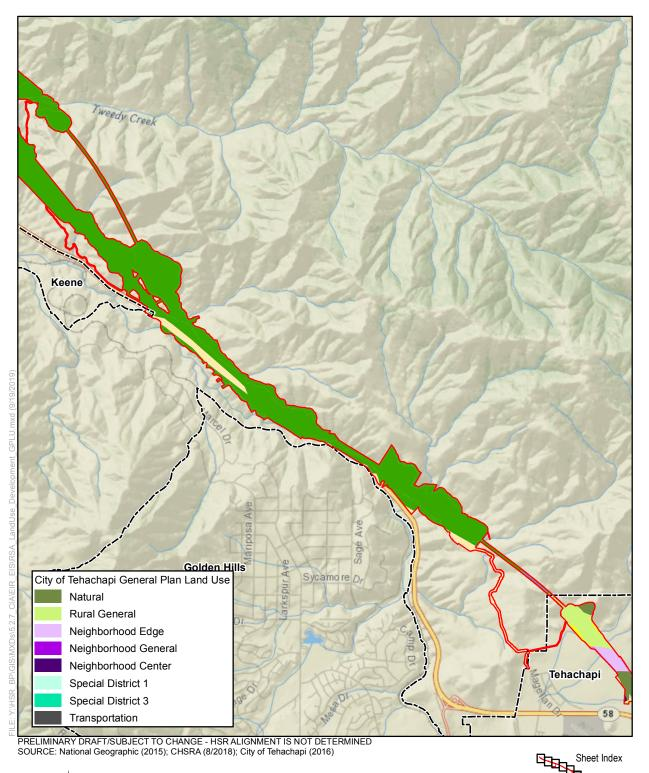







Bakersfield to Palmdale Project Section

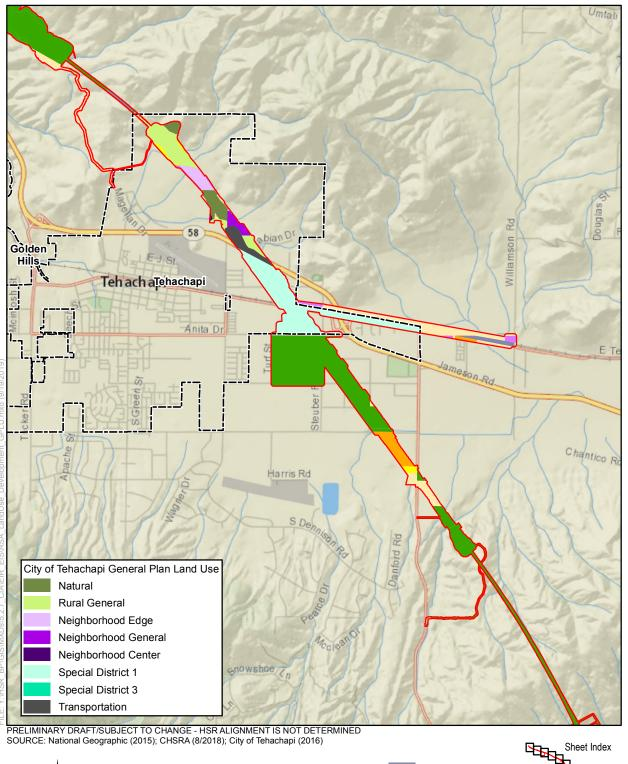






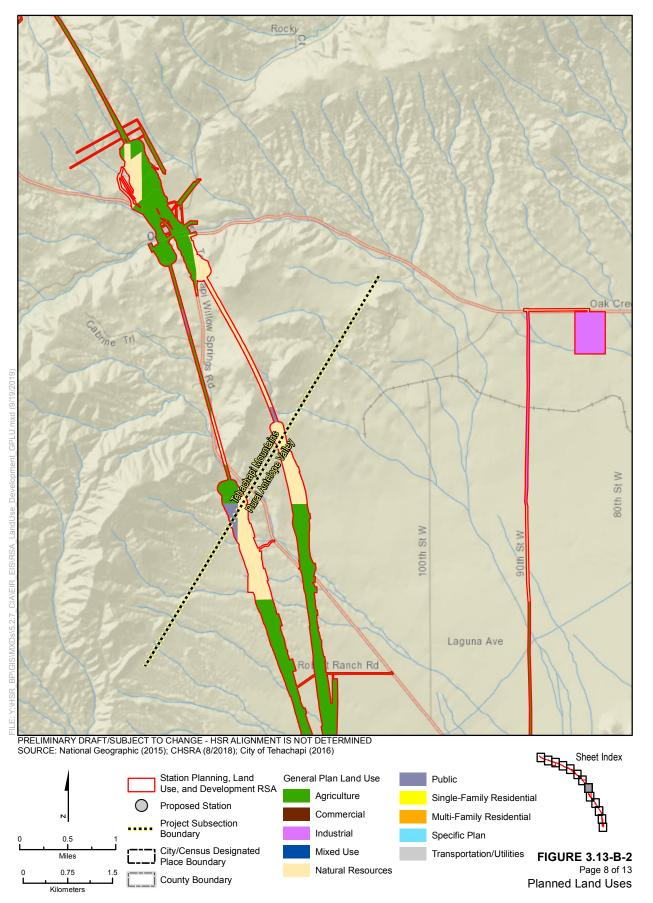
Bakersfield to Palmdale Project Section







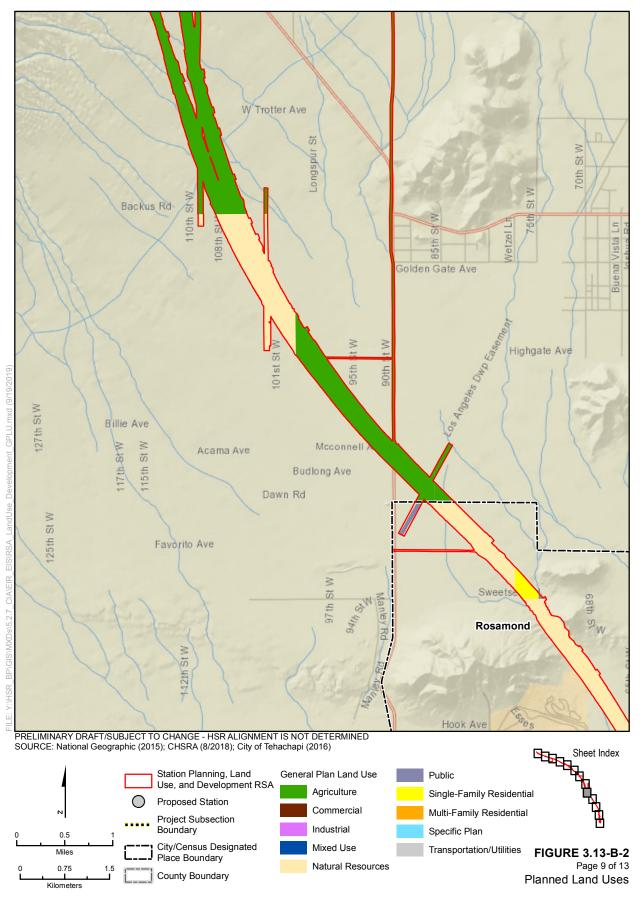




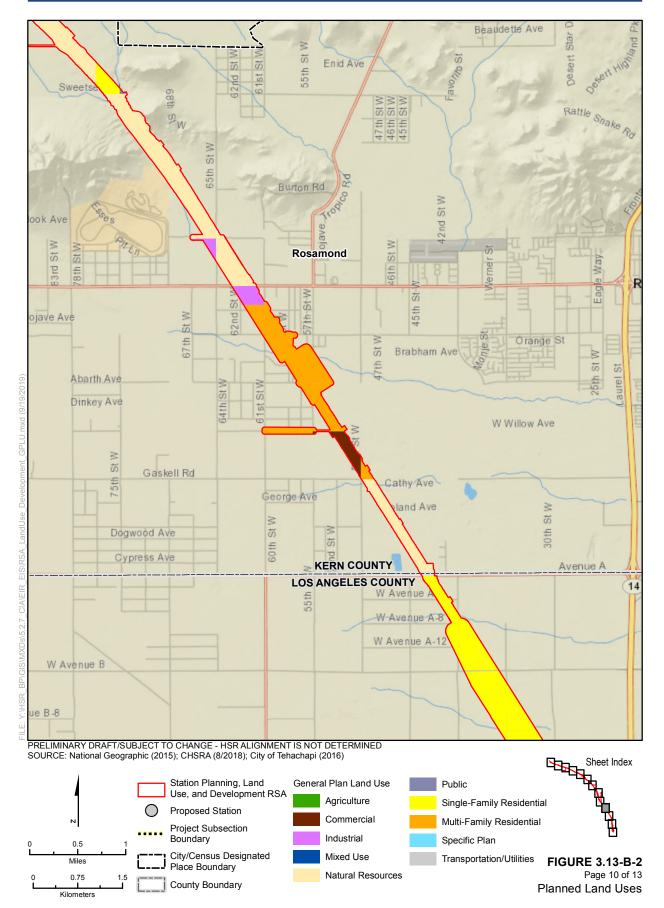
Bakersfield to Palmdale Project Section



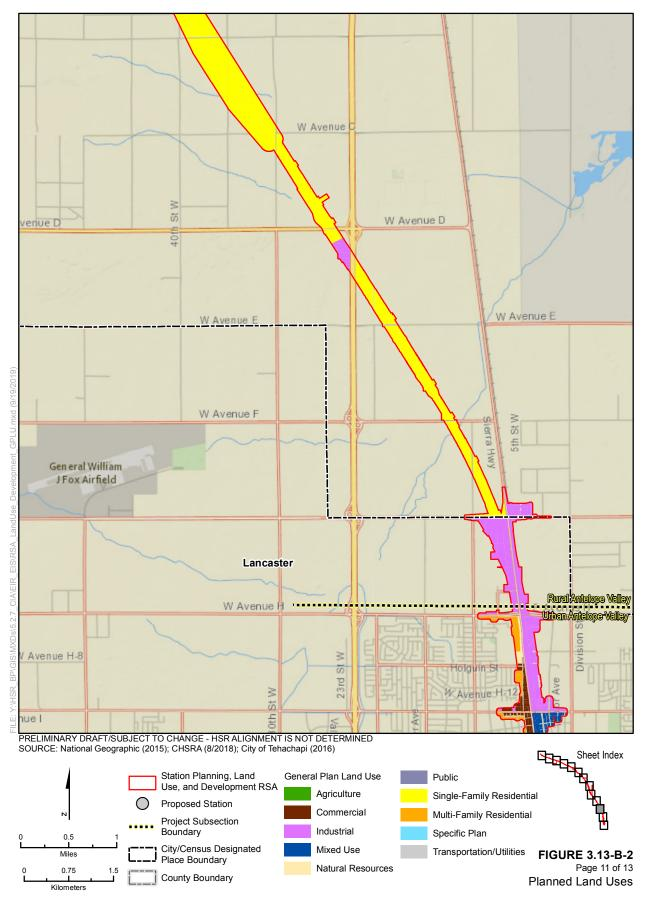




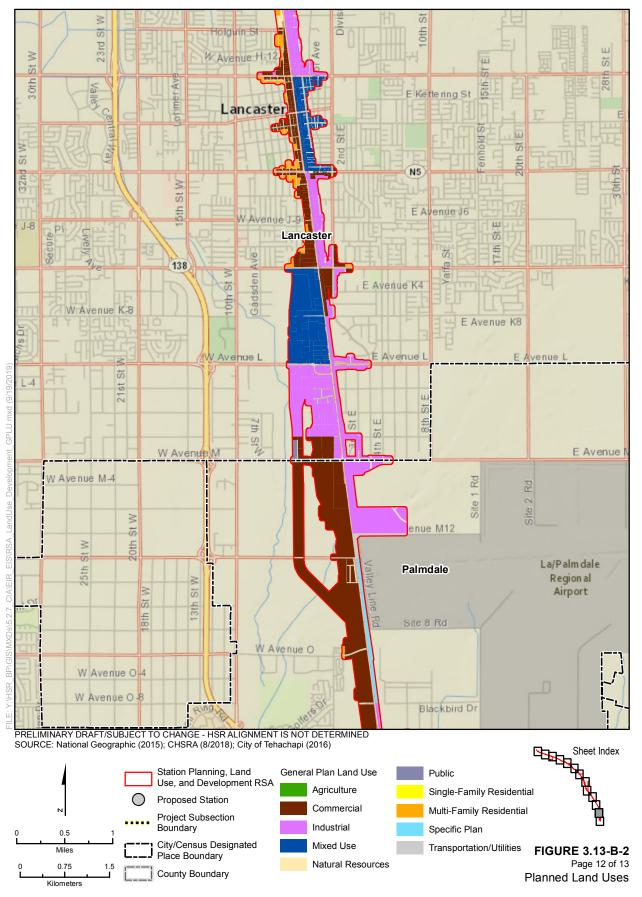






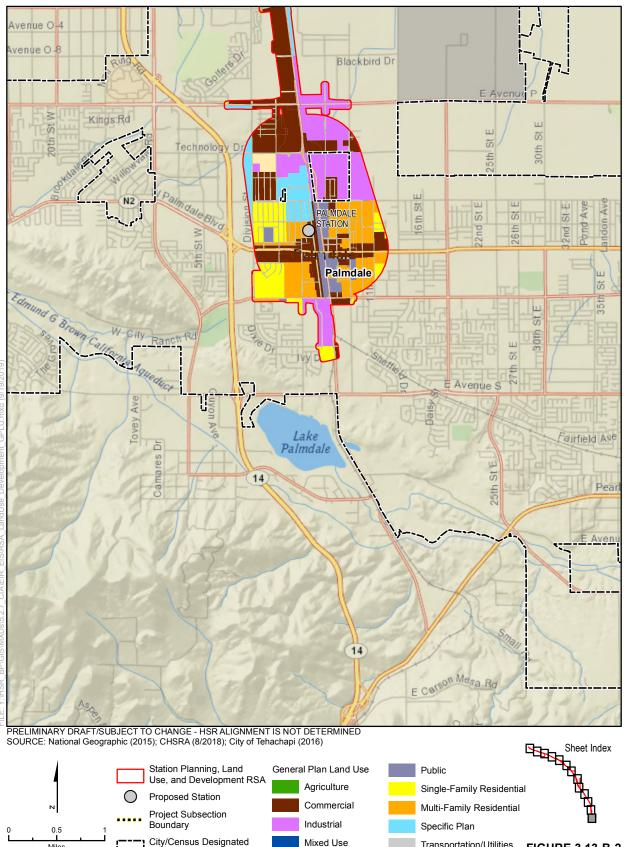












Natural Resources

Transportation/Utilities **FIGURE 3.13-B-2** Page 13 of 13 Planned Land Uses

California High-Speed Rail Project Environmental Document

Miles

0.75

Kilometers

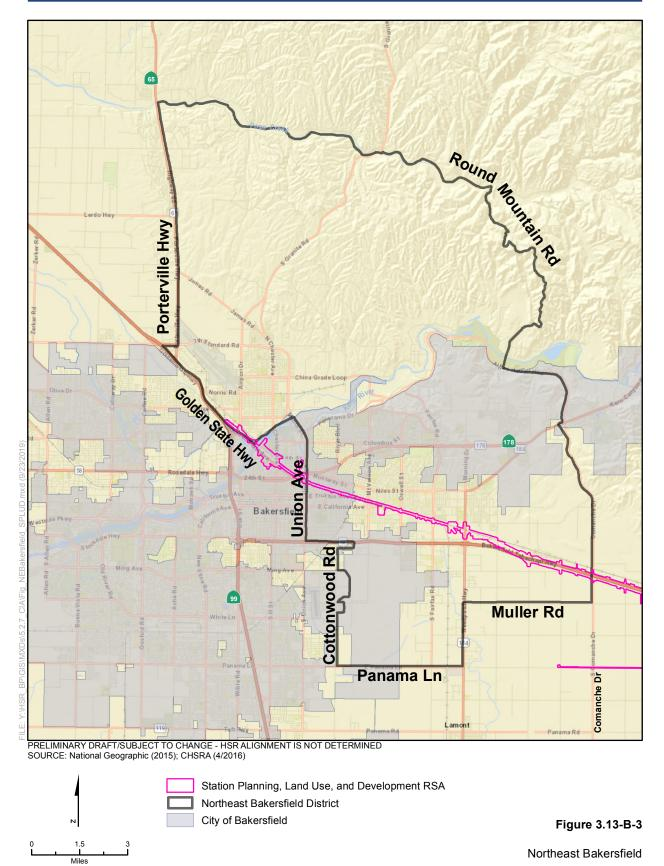
Place Boundary

County Boundary

Bakersfield to Palmdale Project Section







2.5 Kilometers

