

#### 12 REFERENCES

#### Summary

- Burbank Water and Power. 2016. 2015 Burbank Urban Water Management Plan. June 2016. https://www.burbankwaterandpower.com/images/water/downloads/2015\_UWMP\_Final\_0 6-24-2016.pdf.
- Bureau of Transportation Statistics. 2014. *Table 4-20: Energy Intensity of Passenger Modes (Btu per passenger mile)*. https://www.rita.dot.gov/bts/sites/rita.dot.gov.bts/files/publications/national\_transportation\_statistics/html/table\_04\_20.html (accessed June 7, 2017).
- California Department of Transportation (Caltrans). 2018. 2018 California State Rail Plan. Sacramento, CA. www.dot.ca.gov/californiarail/docs/CSRP Final.pdf.
- California High Speed Rail Authority (Authority). 2010. *Alternatives Analysis Methods for Project-Level EIR/EIS, Version* 3. www.hsr.ca.gov/docs/programs/eir\_memos/Proj\_Guidelines\_RevisAA\_MethodsVer3.pdf.
- ———. 2012. Final Bay Area to Central Valley High-Speed Train (HST) Partially Revised Program Environmental Impact Report (EIR).
- ——. 2016a. Burbank to Los Angeles Project Section Supplemental Alternatives Analysis. April 2016. www.hsr.ca.gov/docs/brdmeetings/2016/brdmtg\_041216\_Item8\_ATTACHMENT\_Burbank\_to\_LA\_Supplemental\_Alternatives\_Analysis.pdf (accessed May 9, 2017).
- ——. 2016b. Palmdale to Burbank Project Section Supplemental Alternatives Analysis. April 2016. www.hsr.ca.gov/docs/brdmeetings/2016/brdmtg\_041216\_Item7\_ATTACHMENT\_ Palmdale\_to\_Burbank\_Supplemental\_Alternatives\_Analysis.pdf (accessed May 9, 2017).
- ——. 2016c. Connecting and Transforming California: 2016 Business Plan. Technical Supporting Document: Ridership and Revenue Forecasting. April 8, 2016. www.hsr.ca.gov/docs/about/business\_plans/2016\_Business\_Plan\_Ridersihp\_ Revenue\_Forecast.pdf (accessed February 2017).
- California High-Speed Rail Authority and Federal Railroad Administration (Authority and FRA). 2005. Final Program Environmental Impact Report/Environmental Impact Statement (EIR/EIS) for the Proposed California High-Speed Train System. Volume 1, Report. Sacramento, CA, and Washington, D.C.: California High-Speed Rail Authority and U.S. Department of Transportation, Federal Railroad Administration. August 2005. www.hsr.ca.gov/docs/programs/eir-eis/Archives/statewide\_final\_EIR\_vol1titlepg\_archive.pdf (accessed September 2016).
- City of Glendale Water and Power. 2016. 2015 Urban Water Management Plan. April 2016. www.glendaleca.gov/home/showdocument?id=29585 (accessed December 15, 2016).
- Federal Railroad Administration (FRA). 2012. *High-Speed Ground Transportation Noise and Vibration Impact Assessment*. October 2012. Washington, D.C.: U.S. Department of Transportation. https://www.fra.dot.gov/eLib/Details/L04090
- ——. 2019a. Link Union Station Project Draft Environmental Impact Report/Environmental Impact Statement.
- ——. 2019b. Link Union Station Project Final Environmental Impact Report/Environmental Impact Statement.
- Los Angeles Department of Water and Power. 2016. 2015 Urban Water Management Plan.
- Southern California Association of Governments (SCAG). 2016. 2016 Regional Transportation Plan/Sustainable Communities Strategy. Adopted April 2016. http://scagrtpscs.net/Pages/FINAL2016RTPSCS.aspx (accessed April 2016).

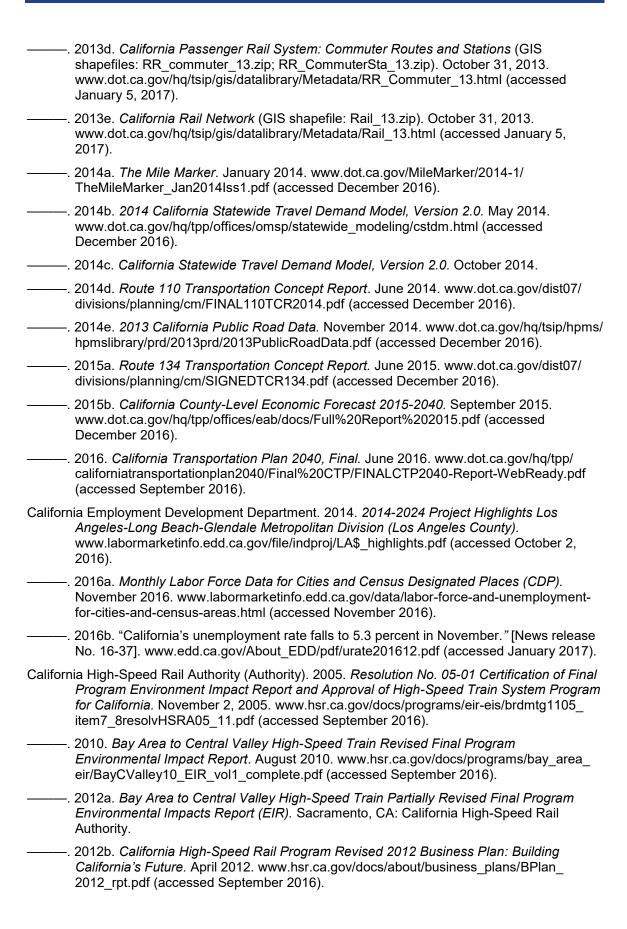


## **Chapter 1: Project Purpose, Need, and Objectives**

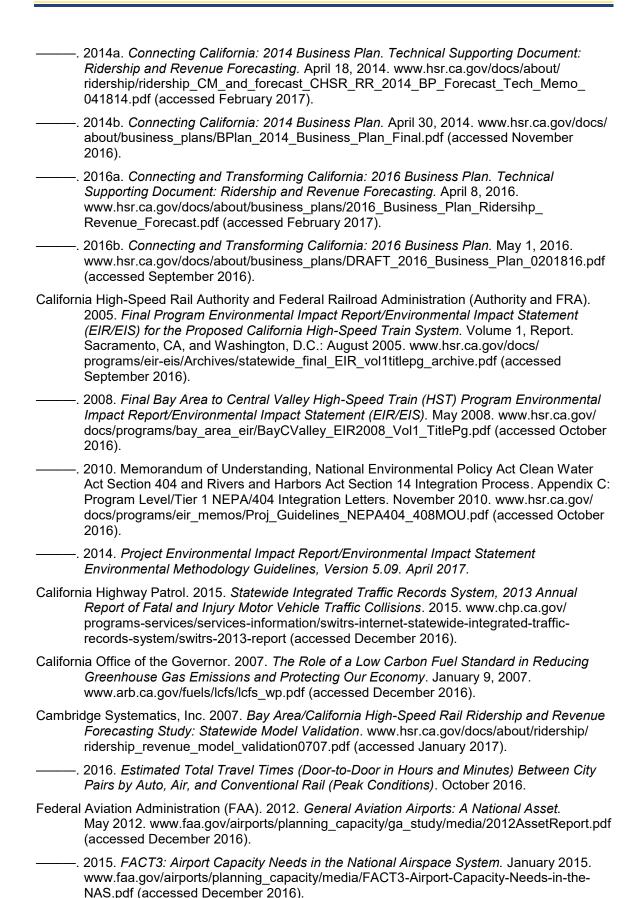
- Airports Council International. 2014. "Passenger Traffic." www.aci.aero/Data-Centre/Annual-Traffic-Data/Passengers/2013-final (accessed December 2015).
- American Transportation Research Institute (ATRI). 2011. "FPM Congestion Monitoring at 250 Freight Significant Highway Locations." http://atri-online.org/2011/10/01/fpm-congestion-monitoring-at-250-freight-significant-highway-locations/ (accessed January 2017).
- Amtrak. 2013. "Amtrak Sets Ridership Record and Moves the Nation's Economy Forward." https://media.amtrak.com/2013/10/amtrak-sets-ridership-record-and-moves-the-nations-economy-forward/ (accessed July 2017).
- ——. 2015. Amtrak FY15 Ridership & Revenue. November 2015. http://media.amtrak.com/wp-content/uploads/2015/10/Updated\_FY15Ridership\_Revenue\_Fact\_Sheet\_7-7-16.pdf (accessed July 2017).
- Association of American Railroads. 2016. *The Environmental Benefits of Moving Freight by Rail.* www.aar.org/BackgroundPapers/Environmental%20Benefits%20of%20Moving%20Freight%20by%20Rail.pdf (accessed January 5, 2017).
- Bay Area Economic Council Institute. 2008. *California High Speed Rail Economic Benefits and Impacts in the San Francisco Bay Area*. San Francisco. www.bayareaeconomy.org/files/pdf/CaliforniaHigh-SpeedRailOct2008Web.pdf (accessed November 2016).
- Burbank-Glendale-Pasadena Airport Authority. 2016. 1930. Herbert Hoover was President. And Hollywood Burbank Airport was Built [Press release]. http://burreplacementterminal.com/(accessed August 2016).
- California Air Resources Board (CARB). 2008. *Climate Change Scoping Plan*. December 2008. www.arb.ca.gov/cc/scopingplan/document/adopted\_scoping\_plan.pdf (accessed September 2016).
- ——. 2014. Climate Change Scoping Plan (2013 Update). May 2014. https://www.arb.ca.gov/cc/scopingplan/2013\_update/first\_update\_climate\_change\_scoping\_plan.pdf (accessed September 2016).
- ———. 2015. California Greenhouse Gas Emission Inventory: 2000–2013, 2015 Edition. June 16, 2015. www.arb.ca.gov/cc/inventory/pubs/reports/ghg\_inventory\_trends\_00-13%20\_10sep2015.pdf (accessed September 2016).
- California Department of Finance. 2014. Report P-1: State and County Population Projections by County, by Race/Ethnicity, and by Major Age Groups, 2010-2060 (by decade).

  December 2014. www.dof.ca.gov/Forecasting/Demographics/projections/ (accessed September 2016).
- ——. 2016. New State Population Report [Press release]. May 6, 2016. www.dof.ca.gov/ Forecasting/Demographics/Estimates/E-1/documents/E-1\_2016PressRelease.pdf.
- California Department of Transportation (Caltrans). 2012. "Fast Freight Facts: Commercial Vehicles (Trucks)." April 2012. www.dot.ca.gov/hq/tpp/offices/ogm/fact\_sheets/Fast\_Freight\_Facts\_Trucks\_bk\_040612.pdf (accessed January 2017).
- ——. 2013a. 2013 California State Rail Plan. May 2013. www.dot.ca.gov/californiarail/docs/Final\_Copy\_2013\_CSRP.pdf (accessed September 2016).
- ——. 2013b. Interstate 5 Transportation Concept Report. June 2013. www.dot.ca.gov/hq/tpp/corridor-mobility/D7\_docs/TCRs/FINAL\_TCR\_I-5\_072613.pdf#zoom=65 (accessed December 2016).
- ——. 2013c. Amtrak Thruway Routes and Stations in California (GIS shapefile: AmtrakBus\_13.zip). October 31, 2013. www.dot.ca.gov/hq/tsip/gis/datalibrary/Metadata/ AmtrkBus\_13.html (accessed January 5, 2017).

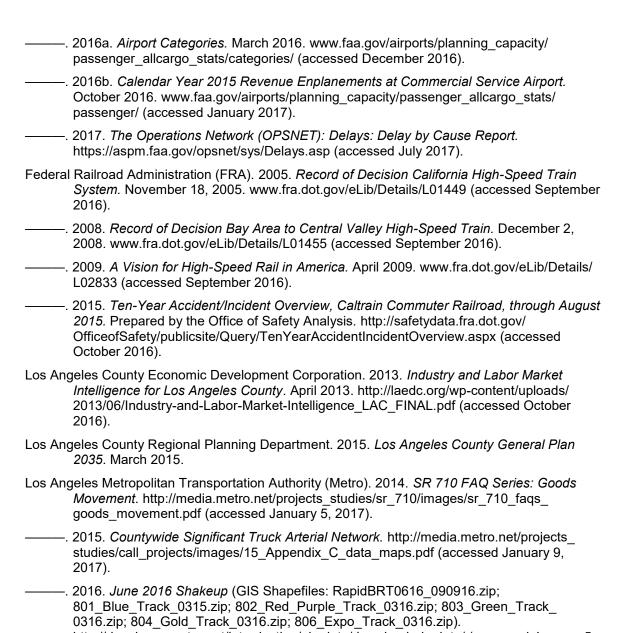












- http://developer.metro.net/introduction/gis-data/download-gis-data/ (accessed January 5, 2017).

  Los Angeles Tourism & Convention Board. 2016. Los Angeles Tourism Statistics 2015.
- www.discoverlosangeles.com/tourism/research (accessed August 2016).

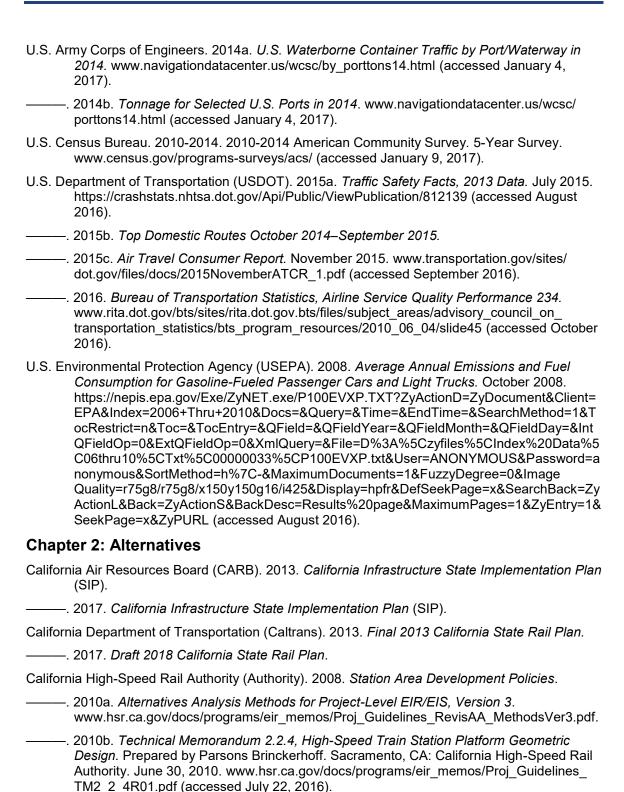
  Los Angeles-San Diego-San Luis Obispo Rail Agency (LOSSAN). 2012. Corridorwide Strategic Implementation Plan. April 2012. www.dot.ca.gov/dist11/departments/planning/pdfs/corridor/2012 LOSSAN Corridorwide Strategic Implementation Plan.pdf (accessed
- Operation Lifesaver, Inc. 2016. "Operation Lifesaver, Inc. hails drop in 2015 crossing collisions, notes increase in trespass deaths." March 15, 2016. https://oli.org/about-us/news/operation-lifesaver-inc-hails-drop-2015-crossing-collisions-notes-increase-trespass (accessed October 2016).
- Research and Innovative Technology Administration. 2014. *On-Time Performance at a Glance*. www.transtats.bts.gov/HomeDrillChart.asp?URL\_SelectMonth=4&URL\_SelectYear=2014 (accessed August 2016).

January 2017).



- Regional Airport Planning Committee. 2011. *Regional Airport System Planning Analysis*, 2011 *Update*. September 2011. www.hsr.ca.gov/docs/about/business\_plans/BPlan\_2012 LibraryCh1\_AirportPlan2011rpt.pdf (accessed August 2016).
- Southern California Air Quality Management District. 2017. Final 2016-2040 Regional Transportation Plan/Sustainable Communities Strategy. March 2017. http://www.aqmd.gov/docs/default-source/clean-air-plans/air-quality-management-plans/2016-air-quality-management-plan/final-2016-aqmp/final2016aqmp.pdf?sfvrsn=15 (accessed August 2016).
- Southern California Association of Governments (SCAG). 2012. Draft Regional Transportation Plan. March 2012. -. 2016a. Final 2016-2040 Regional Transportation Plan/Sustainable Communities Strategy. April 2016. http://scagrtpscs.net/Documents/2016/final/f2016RTPSCS.pdf (accessed August 2016). 2016b. Final 2016-2040 Regional Transportation Plan/Sustainable Communities Strategy. Appendix: Aviation & Airport Ground Access. April 2016. http://scagrtpscs.net/ Documents/2016/final/f2016RTPSCS Aviation.pdf (accessed August 2016). 2016c. Final 2016-2040 Regional Transportation Plan/Sustainable Communities Strategy. Appendix: Demographics & Growth Forecast. April 2016. http://scagrtpscs.net/ Documents/2016/final/f2016RTPSCS DemographicsGrowthForecast.pdf (accessed August 2016). 2016d. Final 2016-2040 Regional Transportation Plan/Sustainable Communities Strategy. Appendix: Goods Movement. April 2016. http://scagrtpscs.net/ Documents/2016/final/f2016RTPSCS GoodsMovement.pdf (accessed August 2016). -. 2016e. Final 2016-2040 Regional Transportation Plan/Sustainable Communities Strategy. Appendix: Highways & Arterials. April 2016. http://scagrtpscs.net/Documents/ 2016/final/f2016RTPSCS\_HighwaysArterials.pdf (accessed August 2016). –. 2016f. Final 2016-2040 Regional Transportation Plan/Sustainable Communities Strategy. Appendix: Transit. April 2016. http://scagrtpscs.net/Documents/2016/final/ f2016RTPSCS Transit.pdf (accessed August 2016). Southern California Regional Rail Authority (SCRRA). 2013. Fiscal Year 2013-14 Budget. June 2013. www.metrolinktrains.com/pdfs/Facts&Numbers/Financial Reports/Annual Budget/SCRRA FY13-14 Budget.pdf (accessed July 2017). 2015. Fiscal Year 2015-16 Adopted Budget, Including FY2017 and FY2018 Projections. Adopted June 26, 2015. www.metrolinktrains.com/pdfs/ Facts&Numbers/Financial Reports/Annual Budget/SCRRA FY16-17 Adopted Budget FY17-19 Projected.pdf (accessed December 23, 2016).
- ——. 2016. 2015-2020 Short-Range Transit Plan. March 2016. http://metrolinktrains.com/pdfs/ Agency/Metrolink\_5-Year\_Short-Range\_Transit\_Plan\_2015-2020.pdf (accessed December 23, 2016).
- Texas Transportation Institute. 2015a. 2015 Urban Mobility Scorecard. https://static.tti.tamu.edu/ti.tamu.edu/documents/mobility-scorecard-2015.pdf (accessed October 18, 2016).
- 2015 Urban Mobility Scorecard. 2015b. Table 3—How Reliable is Freeway Travel in Your Town, 2014: Freeway Travel Time Index and Freeway Commuter Stress Index. August 2015. https://static.tti.tamu.edu/tti.tamu.edu/documents/umr/archive/mobility-scorecard-2015.pdf (accessed August 2016).
- Thompson, Edward A. Jr. 2009. "California Agricultural Land Loss & Conservation: The Basic Facts" [Fact Sheet]. Washington, D.C.: American Farmland Trust. July 2009. www.cdfa.ca.gov/agvision/docs/Agricultural\_Loss\_and\_Conservation.pdf (accessed January 5, 2017).





2010c. Palmdale to Los Angeles Project Section Preliminary Alternatives Analysis. July 2010. www.hsr.ca.gov/docs/programs/statewide rail/proj sections/Palmdale LA/

Palmdale to LA Preliminary Alternatives Analysis Report 7 8 10.pdf (accessed May

2011a. Draft HST Station Area Development: General Principles and Guidelines.

California High-Speed Rail Authority

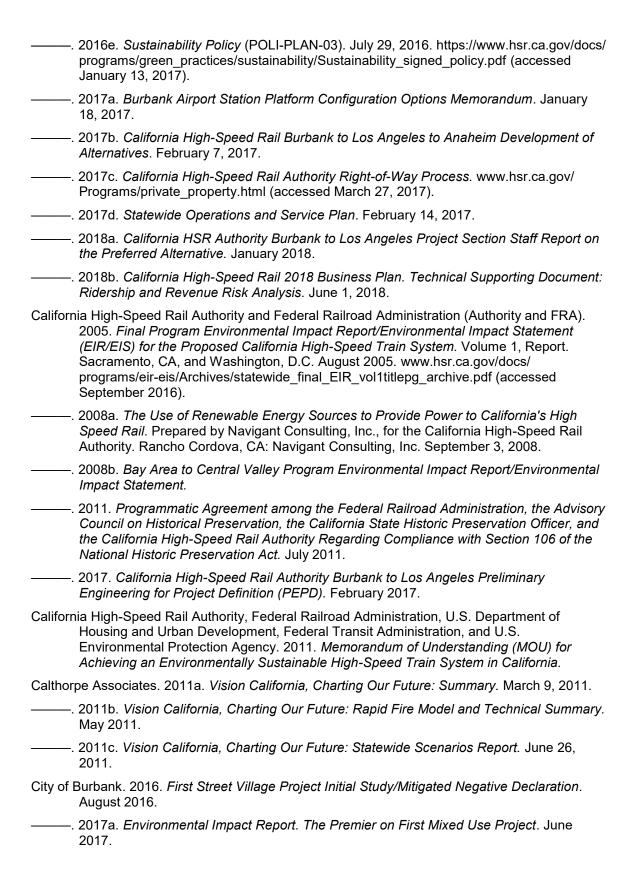
February 2011.

9, 2017).

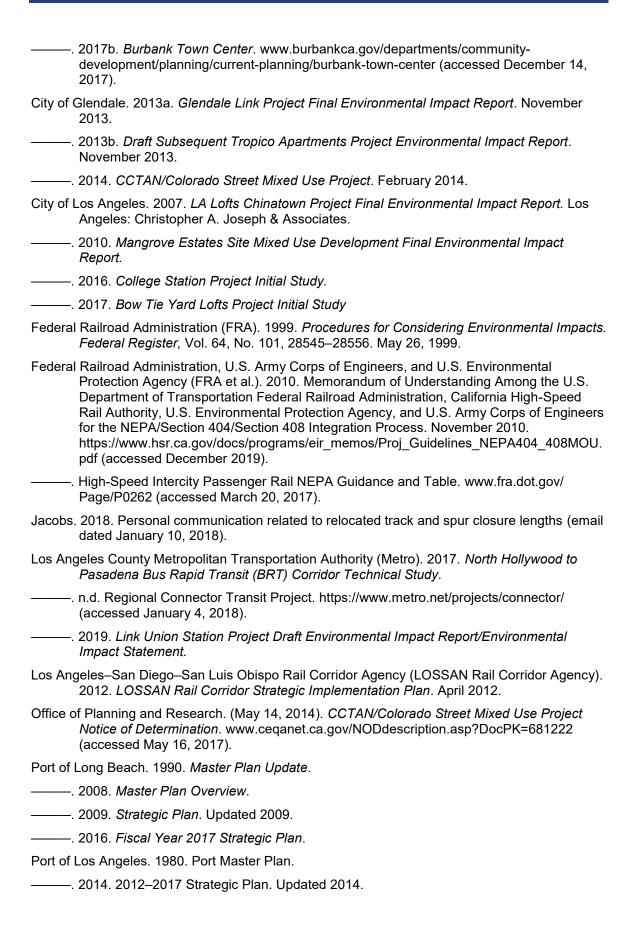














- RS&H, Inc. 2016. Environmental Impact Report for a Replacement Airline Passenger Terminal at Burbank Bob Hope Airport. June 2016.
- Southern California Association of Governments (SCAG). 2012. 2012–2035 Regional Transportation Plan/Sustainable Communities Strategy.
- ——. 2016. Final 2016-2040 Regional Transportation Plan/Sustainable Communities Strategy. April 7, 2016. http://scagrtpscs.net/Pages/FINAL2016RTPSCS.aspx (accessed April 2016).
- Southern California Regional Rail Authority (Metrolink). 2014. Final Federal Transportation Improvement Program 2015. September 2014. http://ftip.scag.ca.gov/Documents/Final2015FTIP ProjectListing.pdf (accessed January 11, 2016).
- ——. 2016a. 2016 *Metrolink 10-Year Strategic Plan*, "Growth Scenario 2: Overlay of Additional Service Patterns."
- U.S. Census Bureau. 2010. 2010 Census Summary File 1. G001: Geographic Identifiers. https://factfinder.census.gov/faces/nav/jsf/pages/index.xhtml (accessed April 18, 2017).

# Chapter 3: Affected Environment, Environmental Consequences, and Mitigation Measures

#### **Section 3.1: Introduction**

- California High-Speed Rail Authority (Authority). 2012. Bay Area to Central Valley High-Speed Train Partially Revised Final Program Environmental Impact Report. April 19, 2012. www.hsr.ca.gov/Programs/Environmental\_Planning/bay\_area.html (accessed November 2017).
- ——. 2016a. Connecting and Transforming California: 2016 Business Plan. Technical Supporting Document: Ridership and Revenue Forecasting. April 8, 2016. www.hsr.ca.gov/docs/about/business\_plans/2016\_Business\_Plan\_Ridersihp\_Revenue\_ Forecast.pdf (accessed February 2017).
- ——. 2016b. Connecting and Transforming California: 2016 Business Plan. May 1, 2016. www.hsr.ca.gov/docs/about/business\_plans/DRAFT\_2016\_Business\_Plan\_0201816.pdf (accessed September 2016).
- ——. 2018a. California High-Speed Rail 2018 Business Plan. Technical Supporting Document: Ridership and Revenue Risk Analysis. June 1, 2018.
- ——. 2018b. *California High-Speed Rail 2018 Business Plan.* Sacramento, CA: California High-Speed Rail Authority. June 1, 2018. www.hsr.ca.gov/docs/about/business\_plans/2018\_BusinessPlan.pdf (accessed June 6, 2018).
- California High-Speed Rail Authority and Federal Railroad Administration (Authority and FRA). 2008. Bay Area to Central Valley Final Program Environmental Impact Report/
  Environmental Impact Statement for the Proposed California High-Speed Train System. May 2008.
- ——. 2008. Record of Decision for the Bay Area to Central Valley High-Speed Train Final Program Environmental Impact Report/Environmental Impact Statement. December 2, 2008.
- Southern California Association of Governments (SCAG). 2012. "California High-Speed Train (HST) Update" [Fact Sheet]. December 6, 2012. www.scag.ca.gov/Documents/HSRUpdateR5alt 120612.pdf (accessed November 2017).



#### **Section 3.2: Transportation**

Amtrak. 2019. https://www.amtrak.com/coast-starlight-train (accessed November 15, 2019).

California Department of Transportation (Caltrans). 2006. California Transportation Plan 2025. April 2006. -. 2008. California State Rail Plan 2007-2008 to 2017-2018. March 2008. —. 2013. 2013 California State Rail Plan. May 2013. —. 2016a. California Transportation Plan 2040. www.dot.ca.gov/hg/tpp/ californiatransportationplan2040/Final%20CTP/FINALCTP2040-Report-WebReady.pdf (accessed March 14, 2016). 2016b. Ramp Metering Design Manual. April 2016. —. 2016c. Annual Average Daily Truck Traffic on the California State Highway System. Prepared by the Traffic Data Branch. —. 2017. Toward an Active California State Bicycle and Pedestrian Plan. www.dot.ca.gov/ activecalifornia/theplan.html. —. 2018. 2018 California State Rail Plan. Sacramento, CA. www.dot.ca.gov/californiarail/ docs/CSRP Final.pdf. California High-Speed Rail Authority (Authority). 2016a. Ridership and Revenue Forecasting -2016 Business Plan: Technical Supporting Document. April 8, 2016. . 2016b. Connecting and Transforming California: 2016 Business Plan. Technical Supporting Document: Ridership and Revenue Forecasting. April 8, 2016. www.hsr.ca.gov/docs/about/business plans/2016 Business Plan Ridersihp Revenue Forecast.pdf (accessed February 2017). . 2017. California High-Speed Rail Project-Level Environmental Methodology Guidelines. Version 5.09. April 2017. 2019. Burbank to Los Angeles Project Section Transportation Technical Report. December 2019. California High-Speed Rail Authority and Federal Railroad Administration (Authority and FRA). 2005. Final Program Environmental Impact Report/Environmental Impact Statement (EIR/EIS) for the Proposed California High-Speed Train System. Sacramento, CA, and Washington, D.C.: California High-Speed Rail Authority and U.S. Department of Transportation, Federal Railroad Administration. August 2005. www.hsr.ca.gov/docs/ programs/eir-eis/Archives/statewide final EIR vol1titlepg archive.pdf (accessed September 2016). California Office of Planning and Research (OPR). 2018a. Technical Advisory on Evaluating Transportation Impacts in CEQA. December 2018, www.opr.ca.gov/cega/updates/sb-743/ (accessed September 2, 2019). . 2018b. Final Statement of Reasons for Regulatory Action: Amendments to the State CEQA Guidelines. OAL Notice File NO. Z-2018-0116-12. November 2018. http://resources.ca.gov/cega/docs/2018 CEQA Final Statement of%20Reasons 111218.pdf (accessed September 2, 2019). 2018c. SB 743 narrated presentations concerning "Problems with LOS" and "Benefits of VMT." www.opr.ca.gov/ceqa/updates/sb-743/ (accessed September 2, 2019). City of Burbank. 2009. Burbank Bicycle Master Plan. https://www.burbankca.gov/home/ showdocument?id=5371. -. 2014. Burbank 2035 General Plan. https://www.burbankca.gov/home/ showdocument?id=23448.



— 2019. Burbankbus. http://www.burbankbus.org/ (accessed November 26, 2019). City of Glendale. 1998. City of Glendale General Plan. Circulation Element. https://www.glendaleca.gov/government/departments/community-development/planningdivision/city-wide-plans/circulation-element. -. 2007. Downtown Mobility Study. https://www.glendaleca.gov/government/ departments/community-development/planning-division/plans-for-mobility/mobility-study. —. 2012. Bicycle Transportation Plan. https://www.glendaleca.gov/home/ showdocument?id=19862. City of Los Angeles. 2011. 2010 Bicycle Plan, A Component of the City of Los Angeles' Transportation Element. http://clkrep.lacity.org/onlinedocs/2010/10-2385-s2 misc 2-3-2011a.pdf. 2016. General Plan, Mobility Plan 2035. https://planning.lacity.org/odocument/523f2a95-9d72-41d7-aba5-1972f84c1d36/Mobility Plan 2035.pdf. Federal Railroad Administration (FRA). 2016. 5.02 - Generate Crossing Inventory and Accident Reports. Office of Safety Analysis. https://safetydata.fra.dot.gov/OfficeofSafety/ PublicSite/Crossing/Crossing.aspx (accessed July 2016). Hollywood Burbank Airport. 2019. "History and Facts." http://hollywoodburbankairport.com/aboutus/history facts/ (accessed November 15, 2019). Los Angeles-San Diego-San Luis Obispo Rail Corridor Agency. 2012. Corridorwide Strategic Implementation Plan. Los Angeles County. 1997. Los Angeles County Traffic Impact Analysis Guidelines. https://dpw.lacounty.gov/Traffic/Traffic%20Impact%20Analysis%20Guidelines.pdf. -. 2012. Los Angeles County Bicycle Master Plan. https://dpw.lacounty.gov/pdd/bike/docs/ bmp/FINAL%20Bicycle%20Master%20Plan.pdf. -. 2015. Los Angeles County General Plan 2035. Adopted October 6, 2015. http://planning.lacounty.gov/generalplan/generalplan. Los Angeles County Department of Public Works, Aviation Division. 2017. Whiteman Airport. https://dpw.lacounty.gov/avi/airports/Whiteman.aspx (accessed December 17, 2019). Los Angeles County Metropolitan Transportation Authority (Metro). 2006. Bicycle Transportation Strategic Plan. http://media.metro.net/board/ltems/2006/02\_february/ 20060215P&PItem6%20Atta.pdf. —. 2009. Long Range Transportation Plan (LRTP). https://www.metro.net/projects/lrtp/ 2010. 2010 Congestion Management Program. http://media.metro.net/projects studies/ cmp/images/CMP Final 2010.pdf. —. 2013. Regional Transportation Improvement Program. https://www.metro.net/projects/ transport improvement pgm/. —. 2014a. Complete Streets Policy. http://media.metro.net/projects studies/sustainability/ images/policy\_completestreets\_2014-10.pdf. —. 2014b. First-Last Mile Strategic Plan. https://media.metro.net/docs/sustainability path design guidelines.pdf. 2014c. Short Range Transportation Plan (SRTP). https://www.metro.net/projects/shortrange-transportation-plan/. —. 2019. Bus and Rail Schedules. https://www.metro.net/riding/maps/ (accessed November 26, 2019).



- RS&H, Inc. 2016. Environmental Impact Report for a Replacement Airline Passenger Terminal at Burbank Bob Hope Airport. June 2016.
- Southern California Association of Governments (SCAG). 2005. Sustainability Planning Grant Program/Compass Blueprint Plan. http://sustain.scag.ca.gov/Pages/Grants%20and%20Local%20Assistance/GrantsLocalAssistance.aspx.
- ——. 2008. Final 2008 Regional Comprehensive Plan. https://www.scag.ca.gov/Documents/f2008RCP\_Complete.pdf.
- ———. 2012. Regional Travel Demand Model and 2008 Model Validation, Table 4.3: Year 2008 Arterial/Expressway Capacity (Signal Spacing <2 miles). June 2012.</p>
- ——. 2016. Regional Transportation Plan/Sustainable Communities Strategy (RTP/SCS). http://scagrtpscs.net/Documents/2016/final/f2016RTPSCS.pdf.
- ——. 2019. 2019 Federal Transportation Improvement Program (FTIP) Project Listing. http://ftip.scag.ca.gov/Documents/F2019-FTIP\_ProjectListingA.pdf.

Transportation Research Board. 2010. Highway Capacity Manual.

——. 2014. National Cooperative Highway Research Program Report 765: Analytical Travel Forecasting Approaches for Project-Level Planning and Design (NCHRP 765).

#### Section 3.3: Air Quality and Global Climate Change

- Agency for Toxic Substances and Disease Registry (ATSDR). 1992. *Toxicological Profile for* 1,3-Butadiene. September 1992. https://www.atsdr.cdc.gov/toxprofiles/tp28.pdf (accessed August 2016).
- BurbankBus. 2009. "BurbankBus About Us." www.burbankbus.org/about-us (accessed September 2016).
- California Air Resources Board (CARB). 2005. *Air Quality and Land Use Handbook:*A Community Health Perspective.
- ——. 2008. Climate Change Scoping Plan a Framework for Change. December 2008. www.arb.ca.gov/cc/scopingplan/document/adopted\_scoping\_plan.pdf (accessed August 2016).
- ——. 2012. "California State Implementation Plans." [Table showing information on SIP activities for ozone, carbon monoxide, and particulate matter for all air basins in California] https://ww3.arb.ca.gov/planning/sip/sip.htm (accessed January 2020).
- ———. 2015. Almanac Emissions Projection Data, 2012 Estimated Annual Average Emissions. South Coast AQMD. www.arb.ca.gov/app/emsinv/2013/emssumcat\_query.php?F\_ YR=2012&F\_SEASON=A&SP=2013&F\_DIV=-4&F\_AREA=DIS&F\_DIS=SC (accessed August 2016).
- ——. 2015. California 1990 Greenhouse Gas Emissions Level and 2020 Limit. May 6, 2015. www.arb.ca.gov/cc/inventory/1990level/1990level.htm (accessed August 2016).
- ———. 2016. Ambient Air Quality Standards. Last updated May 4, 2016. www.arb.ca.gov/research/aaqs/aaqs2.pdf (accessed February 2017).
- . 2017. California's 2017 Climate Change Scoping Plan Update: The Strategy for Achieving California's 2030 Greenhouse Gas Target. https://www.arb.ca.gov/cc/ scopingplan/scoping plan 2017.pdf (accessed June 2018).
- ——. 2018. California Greenhouse Gas Emissions for 2000 to 2016 Trends of Emissions and Other Indicators. 2018 Edition. https://www.arb.ca.gov/cc/inventory/data/data.htm (accessed December 2018).
- ——. 2019. Area Designations Maps/State and National. Last updated on October 24, 2019. https://ww3.arb.ca.gov/desig/adm/adm.htm (accessed December 2019)



- ——. 2019. iADAM: Air Quality Data Statistics for 2016, 2017, and 2018. Website: http://www.arb.ca.gov/adam, (accessed December 2019).
- California Department of Conservation, Division of Mines and Geology. 2000. A General Location Guide for Ultramafic Rocks in California Areas More Likely to Contain Naturally Occurring Asbestos. August 2000. ftp://ftp.consrv.ca.gov/pub/dmg/pubs/ofr/ofr\_2000-019.pdf (accessed July 2016).
- California Department of Resources Recycling and Recovery. 2015. 2014 Generator-Based Characterization of Commercial Sector Disposal and Diversion in California. September 10, 2015.
- California Department of Transportation (Caltrans). 1989. CALINE4 A Dispersion Model for Predicting Air Pollutant Concentration Near Roadways. Revised June 1989. www.dot.ca.gov/hq/env/air/documents/C4manual searchable.pdf (accessed April 2017).
- ——. 1997. Transportation Project-Level Carbon Monoxide Protocol. December 1997. www.dot.ca.gov/hq/env/air/documents/co\_protocol1997\_wLetters.pdf (accessed July 2016).
- California Energy Commission (CEC). 2006. Refining Estimates of Water-Related Energy Use in California. December 2006. www.energy.ca.gov/2006publications/CEC-500-2006-118/CEC-500-2006-118.PDF (accessed March 2017).
- California Environmental Protection Agency (Cal-EPA). 2010. Climate Action Team Report to Governor Schwarzenegger and the California Legislature. Final Report. December 2010. www.energy.ca.gov/2010publications/CAT-1000-2010-005/CAT-1000-2010-005.PDF (accessed August 2016).
- California High-Speed Rail Authority (Authority). 2011. Estimated Emissions from Hauling Ballast Material Merced to Fresno and Fresno to Bakersfield Sections of the California High-Speed Train Project. Prepared by URS, HMM, and Arup Joint Venture for the California High-Speed Rail Authority. July 21, 2011.
- ——. 2016a. Burbank to Los Angeles Project Section Supplemental Alternatives Analysis. April 2016.
- ———. 2016b. Burbank to Los Angeles Project Section Open House Meetings, Brochure Material. November/December 2016.
- ——. 2016c. Connecting and Transforming California: 2016 Business Plan. Technical Supporting Document - Operations and Maintenance Cost Model Documentation. May 1, 2016.
- ——. 2017. California High Speed Rail Project Statewide Criteria Pollutants and Greenhouse Gas Emissions with Medium and High Ridership Scenarios. Excel spreadsheet report.
- ——. 2020. Burbank to Los Angeles Project Section Air Quality and Global Climate Change Technical Report. January 2020.
- California High-Speed Rail Authority and Federal Railroad Administration (Authority and FRA). 2005. Final Program Environmental Impact Report/Environmental Impact Statement (EIR/EIS) for the Proposed California High-Speed Train System. Sacramento, CA, and Washington, D.C.: California High-Speed Rail Authority and U.S. Department of Transportation, Federal Railroad Administration. August 2005. www.hsr.ca.gov/docs/programs/eir-eis/Archives/statewide\_final\_EIR\_vol1titlepg\_archive.pdf (accessed September 2016).
- ——. 2008. Final Bay Area to Central Valley High-Speed Train (HST) Program Environmental Impact Report/Environmental Impact Statement (EIR/EIS). May 2008. www.hsr.ca.gov/Programs/Environmental\_Planning/bay\_area.html (accessed July 2016).



- California Natural Resources Agency. 2009. 2009 California Climate Adaptation Strategy. http://resources.ca.gov/docs/climate/Statewide\_Adaptation\_Strategy.pdf (accessed August 2016).
- City of Burbank. 2013a. *Burbank* 2035 *General Plan*. February 19, 2013. www.burbankca.gov/home/showdocument?id=23448 (accessed August 2016).
- ——. 2013b. *Burbank 2035 Greenhouse Gas Reduction Plan*. February 19, 2013. www.burbankca.gov/home/showdocument?id=23440 (accessed August 2016).
- City of Glendale. 1994. *City of Glendale General Plan, Air Quality Element*. February 1994. www.glendaleca.gov/government/departments/community-development/planning-division/city-wide-plans/air-quality-element (accessed August 2017).
- ——. 2011. *Greener Glendale Plan: The City of Glendale's Sustainability Plan*. November 1, 2011. www.glendaleca.gov/home/showdocument?id=6934 (accessed August 2017).
- City of Los Angeles. 1992. *City of Los Angeles General Plan, Air Quality Element*. November 24, 1992. http://planning.lacity.org/cwd/gnlpln/aqltyelt.pdf (accessed August 2016).
- ——. 2015. Sustainable City pLAn. L.A.'s Green New Deal. April 8, 2015. http://plan.lamayor.org/ (accessed August 2016).
- City of Los Angeles Department of Transportation. n.d. *Riders Guide: Clean Air.* www.ladottransit.com/ridersquide.html (accessed September 2016).
- City of Los Angeles Department of Water and Power. 2016. Schedule C Commercial, Industrial and Governmental Customers and Temporary Construction. https://www.ladwp.com/ladwp/faces/ladwp/aboutus/a-financesandreports/a-fr-waterrares/a-fr-wr-schedulec commercialindustrialandgovernmental?\_adf.ctrl-state=twbgl1hhp\_50&\_afrLoop=681074 278423057 (accessed August 2016).
- City of Los Angeles Sanitation. 2016. *Billing Sewer Service Charge*. https://www.lacitysan.org/san/faces/home/portal/s-lsh-au/s-lsh-au-r/s-lsh-au-r-b?\_adf.ctrl-state=cnolrjyie\_4&\_afr Loop=1548788174953604#! (accessed August 2016).
- Council on Environmental Quality (CEQ). 2014. Revised Draft Guidance for Federal Departments and Agencies on Consideration of Greenhouse Gas Emissions and the Effects of Climate Change in NEPA Reviews. December 24, 2014. https://energy.gov/sites/prod/files/2014/12/f19/CEQ%20Guidance%20on%20Greenhouse%20Gas%20Emissions%20-%20 Revised%20Draft%20for%20Public%20Comment2014-30035.pdf (accessed August 2016).
- Desert Research Institute. 1996. Effectiveness Demonstration of Fugitive Dust Control Methods for Public Unpaved Roads and Unpaved Shoulders on Paved Roads. DRI Document No. 685-5200.1F2. Prepared by J.G. Watson. Fresno. August 2, 1996.
- Federal Highway Administration (FHWA). 2010. A Methodology for Evaluating Mobile Source Air Toxic Emissions Among Transportation Project Alternatives. https://www.fhwa.dot.gov/environment/air\_quality/air\_toxics/research\_and\_analysis/mobile\_source\_air\_toxics/msatemissions.cfm (accessed August 2016).
- ———. 2012. A Methodology for Evaluating Mobile Source Air Toxic Emissions Among Transportation Project Alternatives.
- ——. 2016. *Updated Interim Guidance on Mobile Source Air Toxic Analysis in NEPA Documents*. October 2016. https://www.fhwa.dot.gov/environment/air\_quality/air\_toxics/policy and guidance/msat/index.cfm (accessed February 2017).
- Federal Railroad Administration (FRA). 1999. *Procedures for Considering Environmental Impacts*. *Federal Register*, Vol. 64, No. 101, 28545–28556. May 26, 1999.
- ———. 2018. Federal Railroad Administration Track and Rail and Infrastructure Integrity Compliance Manual: Volume II - Chapter 1 - Track Safety Standards - Classes 1 through



- 5. U.S. Department of Transportation, Federal Railroad Administration. pp. 2.1.17, 2.1.18. March 1, 2018.
- Intergovernmental Panel on Climate Change. 1997. "Summary for Policymakers." In: Climate Change 2007: The Physical Science Basis. Contribution of Working Group I to the Fourth Assessment Report of the Intergovernmental Panel on Climate Change (Solomon, S., D. Qin, M. Manning, Z. Chen, M. Marquis, K.B. Avery, M. Tignor, and H.L. Miller [contributing editors]). Cambridge University Press, Cambridge, United Kingdom and New York. https://www.ipcc.ch/report/ar4/wg1/ (accessed August 2016).
- Los Angeles County Department of Public Health. 2014. "Breathing Easy? Child Asthma in Los Angeles County" [LA Health Fact Sheet]. Office of Health Assessment and Epidemiology. May 2014.
- Los Angeles County Metropolitan Transportation Authority. 2011. *Metro Retires Last Diesel Bus, Becomes World's First Major Transit Agency to Operate Only Clean Fuel Buses*. January 12, 2011. https://www.metro.net/news/simple\_pr/metro-retires-last-diesel-bus/ (accessed September 2016).
- National Cooperative Highway Research Program. 2015. NCHRP 25-25 Task 78 Programmatic Agreements for Project-Level Air Quality Analyses. September 2015. http://onlinepubs.trb.org/onlinepubs/nchrp/docs/NCHRP25-25(78)\_FR.pdf (accessed April 2017).
- Office of Environmental Health Hazard Assessment (OEHHA). 2015. *Air Toxics Hot Spots Program, Risk Assessment Guidelines, Guidance Manual for Preparation of Health Risk Assessments*. February 2015. http://oehha.ca.gov/media/downloads/crnr/2015guidancemanual.pdf (accessed August 2016).
- Port of Long Beach. 2009. *Air Emissions Inventory* 2007. Section 5: Railroad Locomotives. Prepared by Starcrest Consulting Group, LLC. January 2009. http://www.polb.com/civica/filebank/blobdload.asp?BlobID=6015 (accessed August 2016).
- April 1993.

  ———. 2010. Clean Communities Plan. November 2010. www.aqmd.gov/docs/default-source/clean-air-plans/clean-communities-plan/clean-communities-plan-2010.pdf?sfvrsn=2 (accessed August 2016).

South Coast Air Quality Management District (SCAQMD). 1993. CEQA Air Quality Handbook.

- ——. 2012. Final 2012 Lead State Implementation Plan Los Angeles County. May 4, 2012. http://www3.aqmd.gov/hb/attachments/2011-2015/2012May/2012-May4-030.pdf (accessed August 2016).
- ——. 2015a. SCAQMD Air Quality Significance Thresholds. March 2015. www.aqmd.gov/docs/default-source/ceqa/handbook/scaqmd-air-quality-significance-thresholds.pdf?sfvrsn=2 (accessed August 2016).
- ——. 2015b. Multiple Air Toxics Exposure Study in the South Coast Air Basin. May 2015. www.aqmd.gov/docs/default-source/air-quality/air-toxic-studies/mates-iv/mates-iv-final-draft-report-4-1-15.pdf?sfvrsn=7 (accessed August 2016).
- ———. 2016a. Final 2016 Air Quality Management Plan. March 2017. www.aqmd.gov/docs/default-source/clean-air-plans/air-quality-management-plans/2016-air-quality-management-plan/final-2016-aqmp/final2016aqmp.pdf?sfvrsn=15 (accessed August 2017).
- ——. 2016b. Final 2015 Annual Air Quality Monitoring Network Plan. July 2016. www.aqmd. gov/docs/default-source/clean-air-plans/air-quality-monitoring-network-plan/annual-air-quality-monitoring-network-plan-v2.pdf?sfvrsn=2 (accessed August 2016).
- ——. 2018. Coordination Call. September 12, 2018.



- ul>
   -. n.d. "California Ambient Air Quality Standards." https://www.arb.ca.gov/research/aaqs/ caags/caags.htm (accessed December 2019) Southern California Association of Governments (SCAG). 2016. The 2016–2040 Regional Transportation Plan/Sustainable Communities Strategy. April 2016. http://scagrtpscs.net/ Documents/2016/final/f2016RTPSCS.pdf (accessed August 2016). Union Pacific Railroad (UPRR). 2016. 2016 Building America Report. https://www.up.com/cs/ groups/public/@uprr/documents/up pdf nativedocs/pdf up-build-amer-rep-2016.pdf (accessed June 13, 2017). U.S. Environmental Protection Agency (USEPA). 2005. Approval and Promulgation of Implementation Plans and Designation of Areas for Air Quality Planning Purposes: California: Carbon Monoxide Maintenance Plan Update for Ten Planning Areas: Motor Vehicles Emissions Budget; Technical Correction. 40 C.F.R. Parts 52 and 81. November 30, 2005. 2006. AP-42: Compilation of Air Emission Factors. Chapter 13: Miscellaneous Sources, Chapter 13.2.3 Heavy Construction Operations. https://www3.epa.gov/ttn/chief/ap42/ ch13/final/c13s02-3.pdf (accessed July 2016). 2009. "Emission Factors for Locomotives." April 2009. https://nepis.epa.gov/Exe/ ZyNET.exe/P100500B.TXT?ZyActionD=ZyDocument&Client=EPA&Index=2006+Thru+2 010&Docs=&Query=&Time=&EndTime=&SearchMethod=1&TocRestrict=n&Toc=&TocEn try=&QField=&QFieldYear=&QFieldMonth=&QFieldDay=&IntQFieldOp=0&ExtQFieldOp= 0&XmlQuery=&File=D%3A%5Czyfiles%5CIndex%20Data%5C06thru10%5CTxt%5C000 00010%5CP100500B.txt&User=ANONYMOUS&Password=anonymous&SortMethod=h%
  - ——. 2011. 2011 National Air Toxics Assessment. https://www.epa.gov/national-air-toxics-assessment/2011-national-air-toxics-assessment (accessed February 2017).

Page=x&ZyPURL (accessed July 2016).

L&Back=ZyActionS&BackDesc=Results%20page&MaximumPages=1&ZyEntry=1&Seek

7C-&MaximumDocuments=1&FuzzyDegree=0&ImageQuality=r75g8/r75g8/x150y150g16/i425&Display=hpfr&DefSeekPage=x&SearchBack=ZyAction

- ——. 2015a. Using MOVES2014 in Project-Level Carbon Monoxide Analyses. March 2015. https://nepis.epa.gov/Exe/ZyPdf.cgi?Dockey=P100M2FB.pdf (accessed April 2017).
- ——. 2015b. Transportation Conformity Guidance for Quantitative Hot-spot Analyses in PM<sub>2.5</sub> and PM<sub>10</sub> Nonattainment and Maintenance Areas. November 2015. https://nepis.epa.gov/Exe/ZyPDF.cgi?Dockey=P100NMXM.pdf (accessed March 2017).
- 2016a. "Climate Change Indicators: Weather and Climate." August 2, 2016. https://www.epa.gov/climate-indicators/weather-climate (accessed September 2016).
- ———. 2016b. Overview of the Asbestos National Emissions Standard for Hazardous Air Pollutants (NESHAP). Asbestos Control Method and Waste Disposal and Transportation. December 2016. https://www.epa.gov/asbestos/asbestos-national-emissions-standard-hazardous-air-pollutants-neshap (accessed December 2016).
- ——. 2017a. *Integrated Risk Information System*. February 3, 2017. https://www.epa.gov/iris (accessed March 2017).
- ——. 2017b. General Conformity De Minimis Emission Levels. June 2017. https://www.epa.gov/general-conformity/de-minimis-emission-levels (accessed December 2019).
- ——. 2019. Outdoor Air Quality Data. Monitor Values Report for 2016, 2017, and 2018. Website: https://www.epa.gov/outdoor-air-quality-data (accessed December 2019).
- U.S. Geological Survey. 2011. Reported Historic Asbestos Mines, Historic Asbestos Prospects, and Other Natural Occurrences of Asbestos in California. Open-File Report 2011-1188. Prepared in cooperation with the California Geological Survey, California Geological



Survey Map Sheet 59. https://pubs.er.usgs.gov/publication/ofr20111188 (accessed August 2016).

#### Section 3.4: Noise and Vibration

- California Department of Transportation (Caltrans). 2011. *Traffic Noise Analysis Protocol for New Highway Construction, Reconstruction, and Retrofit Barrier Projects*. Sacramento, California: Division of Environmental Analysis. www.dot.ca.gov/hq/env/noise/pub/ca\_tnap\_may2011.pdf (accessed September 1, 2016).
- California High-Speed Rail Authority (Authority). 2014. Fresno to Bakersfield Section: Noise and Vibration Technical Report.
- ———. 2016. Connecting and Transforming California: 2016 Business Plan. Technical Supporting Document: Service Planning Methodology. April 22, 2016.
- ——. 2017a. Statewide Operations and Service Plan. February 14, 2017.
- ———. 2017b. *Technical Memorandum 200.06, Aesthetic Options for Non-Station Structures.* Sacramento, California.
- ———. 2019a. Burbank to Los Angeles Project Section Transportation Technical Report. December 2019.
- . 2019b. Burbank to Los Angeles Project Section Noise and Vibration Technical Report.
- California High-Speed Rail Authority and Federal Railroad Administration (Authority and FRA). 2014a. Final Program Environmental Impact Report/Environmental Impact Statement (EIR/EIS) for the Proposed California High-Speed Train System. Volume 1, Report. Sacramento and Washington, D.C.: Authority and FRA. April 2014.
- ——. 2014b. Project Environmental Impact Report/Environmental Impact Statement (EIR/EIS) for the Proposed California High-Speed Train. Mitigation Monitoring and Enforcement Program Report. Sacramento and Washington, D.C.: Authority and FRA. June 2014.
- California Transportation Commission. 2016. *High Speed Passenger Train Bond Program (Proposition 1A)*. www.catc.ca.gov/programs/hsb.
- City of Burbank. 2013. *Burbank* 2035 *General Plan, Noise Element*. www.burbankca.gov/home/showdocument?id=23448 (accessed September 1, 2016).
- City of Glendale. 2007. City of Glendale General Plan, Noise Element. www.glendaleca.gov/home/showdocument?id=828 (accessed October 1, 2016).
- City of Los Angeles. 1999. City of Los Angeles General Plan, Noise Element. http://planning.lacity.org/cwd/gnlpln/NoiseElt.pdf (accessed October 1, 2016).
- ——. 2019. *Municipal Code, Noise Ordinance, Chapters IV and XI.* March 31, 2019. www.amlegal.com/codes/client/los-angeles ca (accessed October 1, 2016).
- Federal Highway Administration (FHWA). 2006. Roadway Construction Noise Model. February 15, 2006. www.fhwa.dot.gov/environment/noise/construction\_noise/rcnm/ (accessed October 1, 2016).
- ———. 2011. Highway Traffic Noise: Analysis and Abatement Guidance.
- Federal Railroad Administration (FRA). 1999. Procedures for Considering Environmental Impacts. *Federal Register,* Vol. 64, No. 101, 28545–28556. May 26, 1999.
- ——. 2012. High-Speed Ground Transportation Noise and Vibration Impact Assessment. October 2012. Washington, D.C.: U.S. Department of Transportation. https://www.fra.dot.gov/eLib/Details/L04090 (accessed October 1, 2016).
- Federal Transit Administration (FTA). 2006. *Transit Noise and Vibration Impact Assessment*. Report No. FTA-VA-90-1003-06. Washington, D.C.: U.S. Department of Transportation.



- May 2006. https://www.transit.dot.gov/sites/fta.dot.gov/files/docs/FTA\_Noise\_and\_Vibration\_Manual.pdf (accessed October 1, 2016).
- ——. 2018. Transit Noise and Vibration Impact Assessment Manual. FTA Report No. 0123.
- Governor's Office of Planning and Research. 2003. *California General Plan Guidelines*. Sacramento. www.opr.ca.gov\OPR\_COMPLETE\_7.31.17.pdf (accessed October 1, 2016).
- International Organization for Standardization. 1996. ISO 9613-2:1996, *Acoustics Attenuation of Sound during Propagation Outdoors Part 2: General Method of Calculation, Ed.: ISO, Geneva, Switzerland.*
- Los Angeles County. 1975. Los Angeles County General Plan, Noise Element. http://planning.lacounty.gov/assets/upl/project/gp\_web80-noise-element.pdf (accessed October 1, 2016).
- Stusnick, E., and K. Bradley. 1992. *The Effect of Onset Rate on Aircraft Noise Annoyance*, Volume 2: Rented Home Experiment, U.S. Air Force Systems Command, Report No. AL/OE-TR-1993-0170. October 1992.
- U.S. Department of Transportation and Federal Highway Administration (FHWA). 2011. *Highway Traffic Noise Analysis and Abatement Guidance*. Washington, D.C.: Office of Environment and Planning, Noise and Air Quality Branch. December 2011. https://www.fhwa.dot.gov/environment/noise/regulations\_and\_guidance/analysis\_and\_abatement\_guidance/revguidance.pdf (accessed December 17, 2019).

#### Section 3.5: Electromagnetic Fields and Electromagnetic Interference

- American Conference of Governmental Industrial Hygienists (ACGIH). 2015. TLV Handbook.
- Barlo, T.J., and A.D. Zdunek. 1995. Stray Current Corrosion in Electrified Rail Systems Final Report. May 1995. Infrastructure Technology Institute, Northwestern University. www.iti.northwestern.edu/publications/barlo\_zdunek/Barlo\_and\_Zdunek-1995-Stray%20 Current%20Corrosion%20in%20Electrified%20Rail%20Systems.pdf (accessed March 18, 2017).
- California High-Speed Rail Authority (Authority). 2010a. *Technical Memorandum 3.4.11, Measurement Procedure for Assessment of CHSTP Alignment EMI Footprint*. Prepared by Parsons Brinckerhoff. March 3, 2010.
- ———. 2010b. Technical Memorandum 3.2.6, Traction Electrification System Requirements for Grounding and Bonding and Protection against Electric Shock, Revision 0. Prepared by Parsons Brinckerhoff. June 11, 2010.
- ———. 2011a. Technical Memorandum 300.03, EMT Radio Frequency (RF) Spectrum Acquisition Strategy, Revision 0. Prepared by Parsons Brinckerhoff. May 4, 2011.
- ———. 2011b. *Technical Memorandum 300.06, Radio Frequency Propagation Simulations, Revision 0.* Prepared by Parsons Brinckerhoff. August 1, 2011.
- ———. 2011c. Technical Memorandum 300.02, CHSTP Planning Stage Electromagnetic Compatibility Program Plan, Revision 0. Prepared by Parsons Brinckerhoff. August 15, 2011.
- ——. 2012. Technical Memorandum 300.07, EIR/EIS Assessment of CHST Alignment EMF Footprint, Revision 0. Prepared by Parsons Brinckerhoff. February 27, 2012.
- ——. 2014a. *CHSTP Implementation Stage EMC Program Plan (ISEP)*, Revision 0. Prepared by Parsons Brinckerhoff. January 26, 2014.
- ——. 2014b. AC Traction Return Current Study, Revision 0. Prepared by Parsons Brinckerhoff. September 16, 2014.



- ——. 2014c. California High-Speed Train Project Design Criteria. Book 3, Part C, Subpart 1. https://www.hsr.ca.gov/docs/programs/construction/HSR\_13\_06\_B3\_PtC\_Sub1\_CHSTP \_Design\_Criteria.pdf (accessed February 22, 2017).
- California High-Speed Rail Authority and Federal Railroad Administration (Authority and FRA). 2005. Final Program Environmental Impact Report/Environmental Impact Statement (EIR/EIS) for the Proposed California High-Speed Train System. Sacramento, CA, and Washington, D.C.: California High-Speed Rail Authority and U.S. Department of Transportation, Federal Railroad Administration. August 2005. www.hsr.ca.gov/docs/programs/eir-eis/Archives/statewide\_final\_EIR\_vol1titlepg\_archive.pdf (accessed September 2016).
- CENELEC 2006 European Committee for Electrotechnical Standardization (CENELEC). 2006. EN 50121-4 Electromagnetic Compatibility Part 4: Emission and Immunity of Signaling and Telecommunications Apparatus, European Committee for Electrotechnical Standardization.
- Electric Power Research Institute (EPRI). 2004. *Electromagnetic Interference with Implanted Medical Devices*. March 23, 2004.
- ——. 2006. Power System and Railroad Electromagnetic Compatibility Handbook. November 29, 2006.
- Electric Research & Management, Inc. (ERM). 2007. Magnetic Field Assessment of Construction Equipment DC (Static) Magnetic Field Shifts for the Proposed CCNY/ASRC Project. November 28, 2007.
- Federal Aviation Administration. 2014. Advisory Circular 20-158A The Certification of Aircraft Electrical and Electronic Systems for Operation in the High-Intensity Radiated Fields (HIRF) Environment. May 2014. https://www.faa.gov/regulations\_policies/advisory\_circulars/index.cfm/go/document.information/documentID/1024526 (accessed September 30, 2016).
- Federal Communications Commission (FCC), Office of Engineering and Technology. 1997. Evaluating Compliance with FCC Guidelines for Human Exposure to Radiofrequency Electromagnetic Fields, OET Bulletin 65, Edition 97-01. August 1997.
- ———. 2002. Federal Communications Commission, 47 C.F.R. Part 1.1310, Radiofrequency Radiation Exposure Limits, Title 47 C.F.R., Chapter 1, Subchapter A, Part 1, Section 1.1310.
- ——. 2010a. 47 C.F.R. Part 15, Federal Communications Commission, *Radio Frequency Devices*, Title 47 C.F.R., Chapter 1, Subchapter A, Part 15.
- ——. 2010b. 47 C.F.R. Section 2.106, Federal Communications Commission, Allocation, Assignment, and Use of Radio Frequencies, Title 47 C.F.R., Vol 1, Part 2, Subpart B, et seq.
- Field Management Services. 2009. University of Minnesota Central Corridor Light Rail Project EMI Threat Assessment. November 20, 2009.
- Fetter, J.G., D.G. Benditt, and M.S. Stanton. 1996. *Electromagnetic Interference from Welding and Motors on Implantable Cardioverter-Defibrillators as Tested in the Electrically Hostile Workplace*, J Am Coll Cardiol 1996; 28:423-7.
- Federal Railroad Administration (FRA). 2011. Rules, Standards and Instructions Governing the Installation, Inspection, Maintenance, and Repair of Signal and Train Control Systems, Devices, and Appliances. Title 49 CFR Part 236.
- ——. 2012b. Railroad Locomotive Safety Standards, Title 49 C.F.R., Part 229. April 9, 2012.



- Golder Associates Inc. 2009. EMF Report: A Review of the Current Scientific Literature on Health Effects of Electric and Magnetic Fields. Submitted to Tom Stoops, Assistant Director, Oregon Department of Energy. November 23, 2009.
- Institute of Electrical and Electronics Engineers (IEEE). 2002. IEEE C95.6, *IEEE Standard for Safety Levels with Respect to Human Exposure to Electromagnetic Fields, 0-3 kHz*, IEEE Std. C95.6-2002. October 23, 2002.
- ——. 2006. IEEE C95.1, IEEE Standard for Safety Levels with Respect to Human Exposure to Radio Frequency Electromagnetic Fields, 3 kHz to 300 GHz, IEEE Std. C95.1 – 2005. April 19, 2006.
- International Agency for Research on Cancer. 2002. *IARC Monographs on the Evaluation of Carcinogenic Risks to Humans Volume 80: Non-Ionizing Radiation Part 1: Static and Extremely Low-Frequency Electric and Magnetic Fields.*
- National Aeronautics and Space Administration (NASA). 1994. Shoonan, Martin L., A Study of Occurrence Rates of Electromagnetic Interference (EMI) to Aircraft with a Focus on HIRF (External) High Intensity Radiated Fields, NASA CR 194895. April 1, 1994.
- National Association of Corrosion Engineers (NACE). 2014. *Mitigation of Alternating Current and Lightning Effects on Metallic Structures and Corrosion Control Systems*. SP0177-2014. Revised edition published 2014.
- National Fire Protection Association (NFPA). 2019. National Electrical Code, 2020 edition.
- National Institute of Environmental Health Safety (NIEHS). 2002. *Electric and Magnetic Fields Associated with the Use of Electric Power*, National Institute of Environmental Health Sciences/National Institute of Health. June 2002.
- Occupational Safety and Health Administration. 2011. 29 C.F.R. 1910.97, Occupational Safety and Health Administration, *Nonionizing Radiation*, Title 29 C.F.R., Chapter 17, Part 1910.97.
- Savitz, D.A., H. Wachtel, F.A. Barnes, E.M. John, and J.G. Tvrdic. 1988. *Case-Control Study of Childhood Cancer and Exposure to 60 Hz Magnetic Fields*. Am. J. Epidemiol. V128(1) pp. 21–38. July 1988.
- Severson, R.K., R.G. Stevens, W.T. Kane, D.B. Thomas, L. Heuser, S. Davis, and L.E. Sever. 1988. *Acute Nonlymphocytic Leukemia and Residential Exposure to Power Frequency Fields*. Am. J. Epidemiol. V128(1) pp 10–20. July 1988.
- U.S. Environmental Protection Agency. 1997. Executive Order 13045, *Protection of Children from Environmental Health Risks and Safety Risks*. April 21, 1997.
- Western Area Power Administration. n.d. *Electric and Magnetic Fields*. https://www.wapa.gov/newsroom/Publications/Documents/EMFbook.pdf (accessed March 26, 2017).
- World Health Organization. 2007. Environmental Health Criteria 238 Extremely Low Frequency Fields.

#### Section 3.6: Public Utilities and Energy

- Burbank Water and Power. 2015. 2015 Integrated Resource Plan.

  https://www.burbankwaterandpower.com/images/IRP/IRP\_Presented\_to\_CityCouncil\_
  Opt.pdf (accessed February 20, 2017).
- ——. 2016. 2015 Burbank Urban Water Management Plan. June 2016. https://www.burbankwaterandpower.com/images/water/downloads/2015\_UWMP\_Final\_0 6-24-2016.pdf (accessed December 15, 2016).
- Bureau of Transportation Statistics. 2014. *Table 4-20: Energy Intensity of Passenger Modes (Btu per passenger mile)*. https://www.rita.dot.gov/bts/sites/rita.dot.gov.bts/files/publications/national\_transportation\_statistics/html/table\_04\_20.html (accessed January 19, 2017).

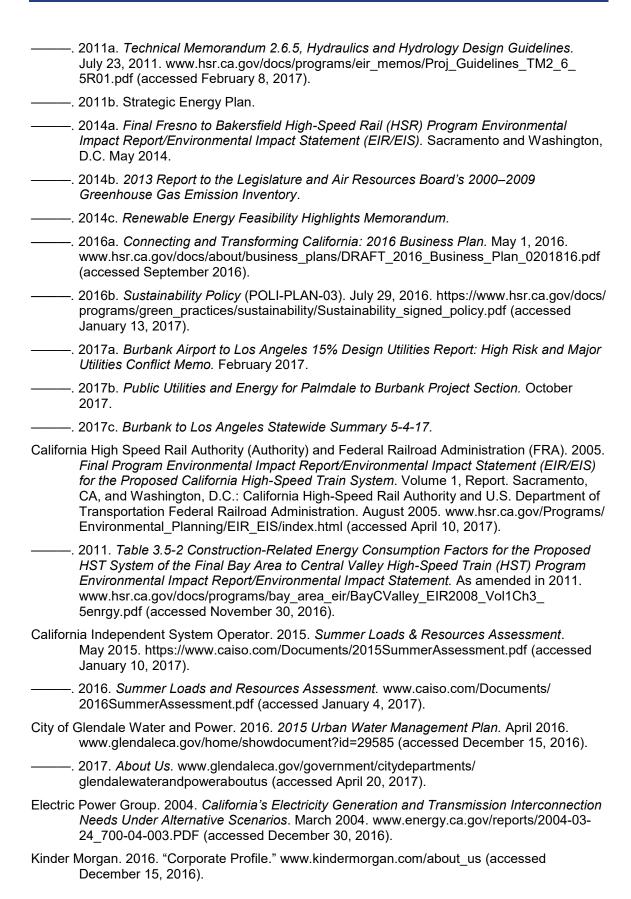


California Air Resources Board. 2010. Proposed Regulation for a California Renewable Electricity Standard, Staff Report: Initial Statement of Reasons, June 2010. California Department of Resources, Recycling, and Recovery. 2011. Solid Waste Characterization Database – Waste Disposal Rates for Business Types. https://www2.calrecycle.ca.gov/WasteCharacterization (accessed October 28, 2015). 2016a. CALGreen Construction Waste Management Requirements. September 7, 2016. www.calrecycle.ca.gov/LGCentral/Library/CandDModel/Instruction/FAQ.htm#CALGreen (accessed January 13, 2017). -. 2016b. Solid Waste Information System (SWIS) Facility/Site Search. www.calrecycle.ca.gov/SWFacilities/Directory/Search.aspx (accessed November 30, 2016). California Department of Water Resources. 2010. California State Water Project Overview. August 11, 2010. www.water.ca.gov/swp/ (accessed January 4, 2017). California Energy Commission (CEC). 2015a. California Energy Demand 2014–2024 Revised Forecast, Volume 1: Statewide Electricity Demand. September 2015. 2015b. Electricity and Natural Gas Demand Forecast. November 3, 2015. http://docketpublic.energy.ca.gov/PublicDocuments/15-IEPR-03/TN206501 20151103T100153 Draft Staff Report 2015 Natural Gas Outlook.pdf (accessed January 6, 2017). 2016a. Transportation Energy Demand Forecast, 2016–2026. February 26, 2016. http://docketpublic.energy.ca.gov/PublicDocuments/15-IEPR-10/TN210539 20160226T101946 Transportation Energy Demand Forecast 20162026.pdf (accessed January 6, 2017). -. 2016b. Tracking Progress – Statewide Energy Demand. April 2016. www.energy.ca.gov/ renewables/tracking progress/ (accessed November 30, 2016). 2016c. 2015 Total Electricity System Power. July 2016. www.energy.ca.gov/almanac/ electricity data/total system power.html (accessed November 30, 2016) —. 2016d. 2015 Electricity Consumption by County. http://ecdms.energy.ca.gov/ elecbycounty.aspx (accessed January 4, 2016). -. 2016e. Supply and Demand of Natural Gas in California. www.energy.ca.gov/almanac/ naturalgas data/overview.html (accessed December 30, 2016). 2017. California Energy Demand Updated Forecast, 2017-2027. January 2017. http://docketpublic.energy.ca.gov/PublicDocuments/16-IEPR-05/TN215275 20170112T135223\_California\_Energy\_Demand\_Updated\_Forecast\_20172027.pdf (accessed May 17, 2017). California High-Speed Rail Authority (Authority). 2008a. Final Bay Area to Central Valley High-Speed Train (HST) Program Environmental Impact Report/Environmental Impact Statement (EIR/EIS). May 2008. www.hsr.ca.gov/Programs/Environmental Planning/ bay\_area.html (accessed July 2016). -. 2008b. Board Meeting Minutes, September 3, 2008. http://hsr.ca.gov/docs/brdmeetings/ 2008/brdmtg0908\_min.pdf (accessed January 18, 2018). 2008c. Technical Memorandum 2.7.4, Designer's Responsibilities and Utility Requirements for 15% Design Level.

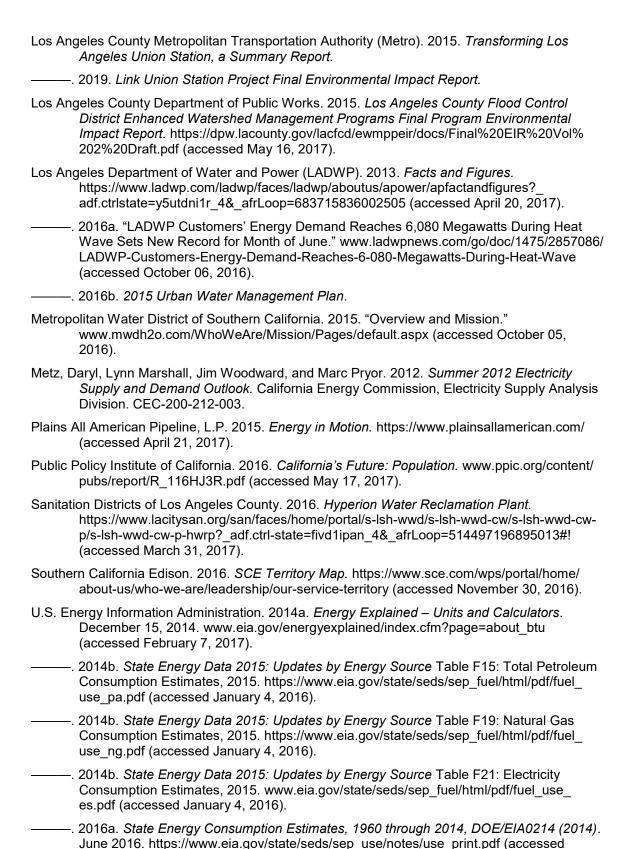
 2010. Technical Memorandum 3.1.1.1, Traction Power 2x25kV Autotransformer Electrification System and System Voltage. April 6, 2010. www.hsr.ca.gov/docs/

programs/eir memos/Proj Guidelines TM3 1 1 1R02.pdf (accessed March 24, 2017).



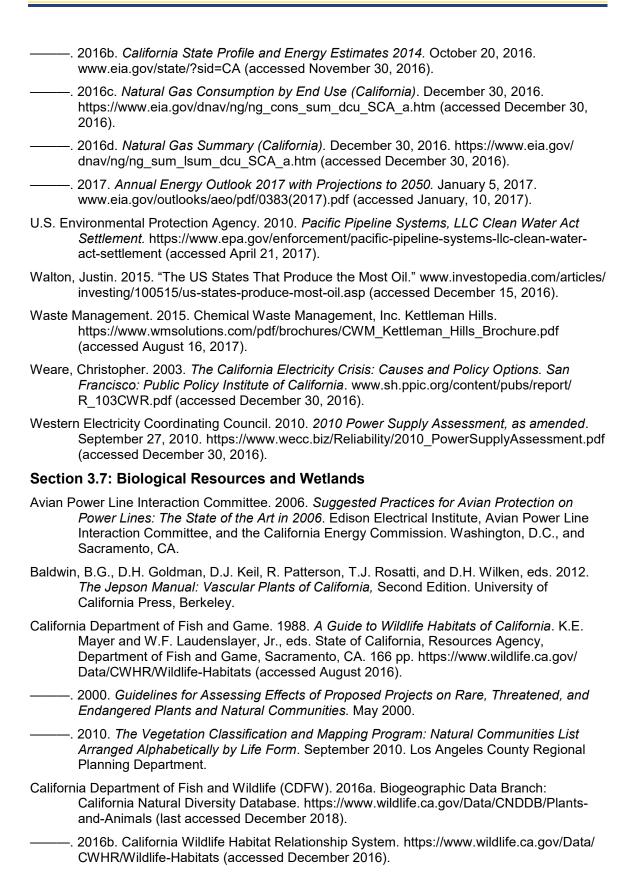






January 4, 2016).

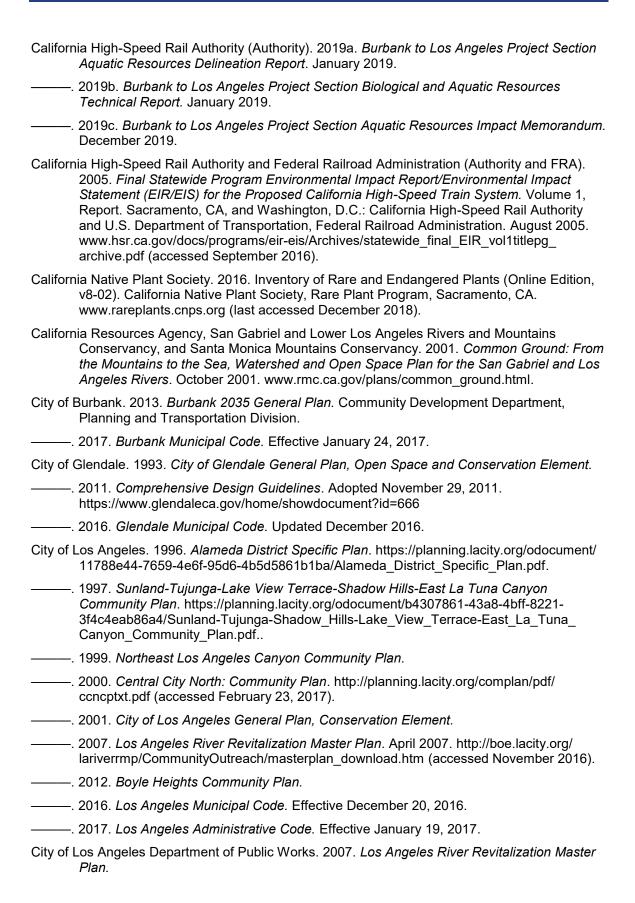




2016c. Complete List of Amphibian, Reptile, Bird, and Mammal Species in California.

May 2016.







- City of Pasadena. 2003. Hahamongna Watershed Park Master Plan, Central Arroyo Master Plan, and Lower Arroyo Master Plan (Arroyo Seco Master Plan). April 2003. www.ci.pasadena.ca.us/PublicWorks/AS MEIR/ (accessed November 2016).
- Community Redevelopment Agency of the City of Los Angeles. 2002. *Redevelopment Plan for the City Center Redevelopment Project.* http://www.crala.org/internetsite/Projects/City Center/upload/citycenter.pdf.
- Consortium of California Herbaria. 2016. Records of special-status plant data provided by the participants of the Consortium of California Herbaria. http://ucjeps.berkeley.edu/consortium/ (accessed August 2016).
- County of Los Angeles. 2019a. County Code of Ordinances, Title 22, Division 8, Chapter 22.174: Oak Tree Permits. https://library.municode.com/ca/los\_angeles\_county/codes/code of ordinances (last updated December 9, 2019).
- ———. 2019b. County Code of Ordinances, Title 22, Division 5, Chapter 22.102: Significant Ecological Areas. Available at: https://library.municode.com/ca/los\_angeles\_county/codes/code\_of\_ordinances (last updated December 9, 2019).
- eBird. 2016. eBird: An online database of bird distribution and abundance (web application). eBird, Ithaca, NY. www.ebird.org (last accessed December 2018).
- Federal Railroad Administration (FRA). 2005. *High-Speed Ground Transportation Noise and Vibration Impact Assessment Manual.* October 2005.
- Garrett, K.L. 1993. The Biota of the Los Angeles River. Unpublished report prepared by the National History Museum of Los Angeles County for the California Department of Fish and Game.
- Given Place Media. m.d. *Los Angeles Almanac*. "Total Seasonal Rainfall (Precipitation).

  Downtown Los Angeles (USC Campus) 1877-2019." http://www.laalmanac.com/weather/we13.php (accessed January 8, 2019).
- Greater Los Angeles County Region Integrated Regional Water Management Group. 2014.

  Greater Los Angeles County Integrated Regional Water Management Plan. August 2014.
- Los Angeles County. 2015a. Los Angeles County General Plan 2035. Adopted October 6, 2015.
- ———. 2015b. Los Angeles County General Plan 2035, Conservation and Natural Resources Element.
- Moyle, P.B., R.M. Yoshiyama, J.E. Williams, and E.D. Wikramanayake. 1995. *Fish Species of Special Concern in California*. June 1995. Report prepared for the California Department of Fish and Game (Final Report for Contract No. 2128IF). Davis, CA: Department of Fish and Game Inland Fisheries Division, Rancho Cordova.
- National Marine Fisheries Service. 2012. Southern Steelhead Recovery Plan Southern California Steelhead Recovery Plan Summary. Long Beach: Southwest Regional Office.
- National Park Service. 2015. Rim of the Valley Corridor Draft Special Resources Study and Environmental Assessment. April 2015. https://parkplanning.nps.gov/document.cfm?documentID=65351 (accessed November 2016).
- North East Trees and the Arroyo Seco Foundation. 2002. *Arroyo Seco Watershed Restoration Feasibility Study*. Prepared for the California Coastal Conservancy. www.arroyoseco.org/summaryreport.htm (accessed November 2016)
- Sawyer, J., T. Keeler-Wolf, and J. Evans. 2009. *A Manual of California Vegetation*. Second Edition. California Native Plant Society. Sacramento, CA: California Native Plant Society. 1,300 pp.
- Southern California Association of Governments. 2008. *Final 2008 Regional Comprehensive Plan.* https://www.scag.ca.gov/Documents/f2008RCP\_Complete.pdf.



- State Water Resources Control Board (SWRCB). 2013. *Water Quality Control Policy for Wetland Area Protection and Dredged or Fill Permitting.* Preliminary Draft. Version 6.5. January 28, 2013. 26 pp.
- U.S. Army Corps of Engineers (USACE). 1987. Environmental Laboratory. *Corps of Engineers Wetland Delineation Manual*. Technical Report Y 87 1, U.S. Army Engineers Waterways Experiment Station, Vicksburg, MS.
- ——. 2008. Regional Supplement to the Corps of Engineers Wetland Delineation Manual: Arid West Region (Version 2.0). Wetlands Regulatory Assistance Program, Washington, D.C.
- ———. 2011. Arroyo Seco Watershed Ecosystem Restoration Study, Los Angeles County, California Feasibility Scoping Meeting Documentation (Final). Prepared in partnership with the Los Angeles County Department of Public Works. August 2011.
- ———. 2015. Los Angeles River Ecosystem Restoration Final Integrated Feasibility Report: Final Feasibility Report and Environmental Impact Statement/Environmental Impact Report. September 2015.
- U.S. Fish and Wildlife Service (USFWS). 2016. Environmental Conservation Online System, Conserving the Nature of America. Information for Planning and Conservation. http://ecos.fws.gov/ecp/ (accessed August 2016).
- ——. 2017a. Official list of threatened and endangered species for the Burbank to Los Angeles Project Section. Provided by the Carlsbad Fish and Wildlife Service. May 2017.
- ——. 2017b. National Wetlands Inventory (NWI). www.fws.gov/Wetlands/Data/DataDownload.html (last accessed December 2017).

### Section 3.8: Hydrology and Water Resources

- California Department of Water Resources (DWR). 2019. SGMA Basin Prioritization Dashboard, Groundwater Basins 2016. Website: https://gis.water.ca.gov/app/bp-dashboard/p2/# (accessed November 22, 2019).
- California High Speed Rail Authority (Authority). 2010. *Technical Memorandum 2.6.5, Hydraulics and Hydrology Design Guidelines*. Prepared by Parsons Brinckerhoff. June 2010.
- ——. 2018a. Burbank to Los Angeles Project Section Floodplain, Hydrology & Hydraulics Report. December 2018.
- ——. 2018b. Burbank to Los Angeles Project Section Stormwater Management Plan. December 2018.
- ——. 2018c. Burbank to Los Angeles Project Section Water Crossings Technical Report. December 2018.
- ——. 2019. Burbank to Los Angeles Project Section Hydrology and Water Resources Technical Report. May 2019.
- City of Burbank. 2013. *Burbank 2035 General Plan.* Community Development Department, Planning and Transportation Division.
- ——. 2019. City of Burbank Municipal Code. https://www.codepublishing.com/CA/Burbank/ (accessed October 16, 2019).
- City of Glendale. 1993. City of Glendale General Plan, Open Space and Conservation Element.
- ——. 2003. City of Glendale General Plan, Safety Element.
- ——. 2014. City of Glendale General Plan. Planning and Public Works Divisions.
- ——. 2019. Municipal Code. http://www.qcode.us/codes/glendale/ (accessed October 16, 2019).
- City of Los Angeles. 1995. City of Los Angeles General Plan.



- —. 1996. City of Los Angeles General Plan, Safety Element. —. 2001. City of Los Angeles General Plan, Conservation Element. —. 2016. Central City Community Plan. ——. 2019. Municipal Code. http://library.amlegal.com/nxt/gateway.dll/California/lamc/ municipalcode?f=templates\$fn=default.htm\$3.0\$vid=amlegal:losangeles ca mc (accessed October 18, 2019). City of Los Angeles Department of Public Works. 2007. Los Angeles River Revitalization Master Los Angeles County. 1980a. Los Angeles County 1980 General Plan, General Goals and Policies. —. 1980b. Los Angeles County 1980 General Plan, Water and Waste Management Element. 2015a. Los Angeles County General Plan 2035. —. 2015b. Los Angeles County General Plan 2035, Conservation and Natural Resources Element. —. 2015c. Los Angeles County General Plan 2035. Public Services and Facilities Element. ——. 2019. Municipal Code of Ordinances. https://library.municode.com/ca/los\_angeles county/codes/code\_of\_ordinances (accessed October 18, 2019). Los Angeles County Department of Public Works. 2011. Department of Public Works (DPW) Official Green Street Policy. https://www.waterboards.ca.gov/losangeles/water issues/programs/stormwater/municipal/lid\_and\_greenst/doc/greenst\_poilcy/la\_ greenstreet.pdf (accessed October 16, 2019). Los Angeles Department of City Planning. 2001. Alameda District Specific Plan, Appendix F: Environmental Impact Thresholds. -. 2001. Alameda District Specific Plan, Appendix G: Environmental Impact Mitigation Measures. -. 2013. Cornfield Arroyo Seco Specific Plan. Los Angeles Regional Water Quality Control Board. 2012. Waste Discharge Requirements for Municipal Separate Storm Sewer System (MS4) Discharges within the Coastal Watersheds of Los Angeles County, Except those Discharges Originating from the City of Long Beach MS4. Order No. R4-2012-0175, as amended by R4-2015-0075 and 2012-0175-A01, NDPES No. CAS004001. -. 2013. Waste Discharge Requirements for Discharges of Groundwater from Construction and Project Dewatering to Surface Waters. Order No. R4-2013-0095, NPDES No. CAG994004. -. 2014. Water Quality Control Plan for the Los Angeles Region (Basin Plan). State Water Resources Control Board (SWRCB). 2017. The Integrated Report - 303(d) List of Water Quality Limited Segments and 305(b) Surface Water Quality Assessment. https://www.waterboards.ca.gov/water issues/programs/tmdl/integrated2012.shtml (accessed January 3, 2018).
- Section 3.9: Geology, Soils, Seismicity, and Paleontological Resources
- Bell, C.J., E.L. Lundelius, Jr., A.D. Barnosky, R.W. Graham, E.H. Lindsay, D.R. Ruez, Jr., H.A. Semken, Jr., S.D. Webb, and R.J. Zakrzewski. 2004. *The Blancan, Irvingtonian, and Rancholabrean Land Mammal Ages*. In M.O. Woodburne, ed., Late Cretaceous and Cenozoic Mammals of North America. pp. 232–314.



- Biddle, K.T. 1991. *The Los Angeles Basin: An Overview*. In K.T. Biddle ed., Active Margin Basins, American Association of Petroleum Geologists Memoir 52. pp. 5-24.
- California Department of Conservation, Division of Oil, Gas, and Geothermal Resources (DOGGR). 2016. Oil Field Maps. ftp://ftp.consrv.ca.gov/pub/oil/maps/dist2/Dist2\_fields.pdf.
- California Geological Survey. 1994a. Fault Rupture Hazard Zones in California, Special Publication No. 42.
- ——. 1994b. Update of Mineral Land Classification of Portland Cement Concrete Aggregate in Ventura, Los Angeles, and Orange Counties, California, Open-File Report 94-14.
- ——. 1997. Seismic Hazard Zone Report 008, Seismic Hazard Zone Report for the *Van Nuys* 7.5-Minute Quadrangle, Los Angeles County, California. Revised 2001.
- ——. 1998a. Open File Report 98-07, Seismic Hazard Evaluation for the *Burbank* 7.5-Minute Quadrangle, Los Angeles County, California.
- ——. 1998b, Open File Report 98-17, Seismic Hazard Evaluation for the *Hollywood* 7.5-Minute Quadrangle, Los Angeles County, California.
- ——. 1998c. Open File Report 98-20, Seismic Hazard Evaluation for the *Los Angeles* 7.5-Minute Quadrangle, Los Angeles County, California.
- ——. 1998d. Open File Report 98-05, Seismic Hazard Evaluation for the *Pasadena* 7.5-Minute Quadrangle, Los Angeles County, California.
- ——. 1998e. Open File Report 98-06, Seismic Hazard Evaluation for the *San Fernando* 7.5-Minute Quadrangle, Los Angeles County, California.
- ——. 2002. *California Geomorphic Provinces*. California Geological Survey Note 36. California Department of Conservation.
- ——. 2008. Special Publication 117A, Guidelines for Evaluating and Mitigating Seismic Hazards in California. September 2008.
- ——. 2010. Fault Activity Map of California, Geologic Data Map No. 6. Compilation and Interpretation by Charles W. Jennings and William A. Bryant.
- California High-Speed Rail Authority (Authority). 2010. *Technical Memorandum 2.10.6, Fault Rupture Analysis and Mitigations*.
- ——. 2011. Technical Memorandum 2.9.3, Geologic and Seismic Hazard Guidelines.
- 2016a. Burbank to Los Angeles Project Section Supplemental Alternatives Analysis. April 2016. www.hsr.ca.gov/docs/brdmeetings/2016/brdmtg\_041216\_Item8\_ATTACHMENT\_Burbank to LA Supplemental Alternatives Analysis.pdf (accessed May 9, 2017).
- ———. 2016b. Palmdale to Burbank Project Section Supplemental Alternatives Analysis. April 2016. www.hsr.ca.gov/docs/brdmeetings/2016/brdmtg\_041216\_ltem7\_ATTACHMENT\_ Palmdale\_to\_Burbank\_Supplemental\_Alternatives\_Analysis.pdf (accessed May 9, 2017).
- ——. 2016c. Draft Paleontological Resources Technical Report, Los Angeles to Anaheim Project Section. Prepared by Paleo Environmental Associates for the California High-Speed Rail Authority and the U.S. Department of Transportation Federal Railroad Administration. August 2016.
- ——. 2019a. Burbank to Los Angeles Project Section Draft Geology, Soils, and Seismicity Technical Report. Prepared by Diaz Yourman and Associates for the California High-Speed Rail Authority and the I.S. Department of Transportation Federal Railroad Administration. January 2019.
- ——. 2019b. Paleontological Resources Technical Report, Burbank to Los Angeles Project Section. Prepared by LSA Associates, Inc. for the California High-Speed Rail Authority



- and the U.S. Department of Transportation Federal Railroad Administration. January 2019.
- California High Speed Rail Authority and U.S. Department of Transportation Federal Railroad Administration (Authority and FRA). 2005. Final Program Environmental Impact Report/Environmental Impact Statement (EIR/EIS) for the Proposed California High-Speed Train System. Volume I: Report. Sacramento, CA and Washington, D.C.: California High-Speed Rail Authority and USDOT Federal Railroad Administration. August 2005. www.cahighspeedrail.ca.gov/library.asp?p=7226.
- ——. 2014a. Project Environmental Impact Report/Environmental Impact Statement Environmental Methodology Guidelines, Version 5. Final Program Environmental Impact Report/Environmental Impact Statement (EIR/EIS) for the Proposed California High-Speed Train System. Volume I: Report. Sacramento, CA and Washington, D.C.: California High-Speed Rail Authority and U.S. Department of Transportation, Federal Railroad Administration. August 2005. www.hsr.ca.gov/docs/programs/eir\_memos/ Project\_EIR\_EIS\_Environmental\_Methodology\_Guidelines.pdf.
- ——. 2014b. Project Environmental Impact Report/Environmental Impact Statement Environmental Methodology Guidelines, Version 5. Prepared by Parsons Brinkerhoff for the California High-Speed Rail Authority and the U.S. Department of Transportation Federal Railroad Administration. June 2014.
- City of Burbank. 1997. *Burbank 2035 General Plan, Safety Element*. Community Development Department, Advance Planning Section and Burbank City Council. Adopted July 1, 1997.
- ——. 2013. Burbank 2035 General Plan, Open Space and Conservation Element. Adopted February 19, 2013. www.burbank.ca.gov/home/showdocument?id=23448 (accessed May 2016).
- City of Glendale. 1993. City of Glendale General Plan, Open Space and Conservation Element. Adopted March 16, 1993. www.ci.glendale.ca.us/planning/plangeneralplanelements.asp (accessed May 2016).
- ——. 2003. City of Glendale General Plan, Safety Element.
- City of Los Angeles. 1996. *City of Los Angeles General Plan, Safety Element*. Department of City Planning, Los Angeles, California. City Plan Case No. 95-0371. Adopted November 26, 1996. http://cityplanning.lacity.org/ (accessed May 2016).
- ———. 2001. City of Los Angeles General Plan, Conservation Element. Department of City Planning, Los Angeles, California. Adopted September 26, 2001. http://cityplanning.lacity.org/ (accessed May 2016).
- ——. 2010. Hillside Ordinance Map.
- Dibblee, T.W., Jr. 1982. Regional Geology of the Transverse Ranges Province of Southern California. In D.L. Fife and J.A. Minch, eds., Geology and Mineral Wealth of the California Transverse Ranges. pp. 7-26.
- Eisentraut, P., and J. Cooper. 2002. *Development of a Model Curation Program for Orange County's Archaeological and Paleontological Collections*. Prepared by California State University, Fullerton, and submitted to the County of Orange Public Facilities and Resources Department/Harbors, Parks, and Beaches.
- Eldridge, G.H., and R. Arnold. 1907. *The Santa Clara Valley, Puente Hills and Los Angeles Oil Districts*, *Southern California*. U.S. Geological Survey Bulletin 309, 266 pp.
- Feldmann, R.M. 2003. Decapod Crustaceans from the Puente Formation (Late Middle to Early Late Miocene), California: a Possible Mass Death. Southern California Academy of Sciences Bulletin, Volume 102, Issue 3, p. 107-118.



- International Commission on Stratigraphy. 2016. *International Chronostratigraphic Chart*. Updated January 2016. www.stratigraphy.org (accessed January 2017).
- Jackson, J., and P. Molnar. 1994. *Active Faulting and Block Rotations in the Western Transverse Ranges, California*. Journal of Geophysical Research: Solid Earth 95(B13):22073-22087.
- Jefferson, G.T. 1991a. A Catalogue of Late Quaternary Vertebrates from California: Part One, Nonmarine Lower Vertebrate and Avian Taxa. Natural History Museum of Los Angeles County, Technical Report No. 5, 60 pp.
- ——. 1991b. A Catalogue of Late Quaternary Vertebrates from California: Part Two, Mammals. Natural History Museum of Los Angeles County, Technical Report No. 7, 129 pp.
- Lamar, D.L. 1970. Geology of the Elysian Park-Repetto Hills Area, Los Angeles County, California. California Division of Mines and Geology, Special Report 101.
- Los Angeles County. 2012. Los Angeles County Draft General Plan 2035, Conservation and Natural Resources Element. Text-only version. May 2012. http://planning.lacounty.gov/generalplan/draft2012 (accessed May 2016).
- Los Angeles County Metropolitan Transportation Authority (Metro). 2016. *Draft Paleontological Identification Report and Evaluation Report, Link Union Station Project.* Prepared by HDR in association with Paleo Solutions, Inc. for the Los Angeles County Metropolitan Transportation Authority. September 2016.
- Martin, R.A., P. Peláez-Campomanes, J.G. Honey, D.L. Fox, R.J. Zakrzewski, L.B. Albright, E.H. Lindsay, N.D. Opdyke, and H.T. Goodwin. 2008. "Rodent community change at the Pliocene-Pleistocene Transition in Southwestern Kansas and Identification of the Microtus immigration event on the Central Great Plains." Palaeogeography, Palaeoclimatology, and Palaeoecology 267:196–207.
- Miller, W.E. 1971. Pleistocene Vertebrates of the Los Angeles Basin and Vicinity (Exclusive of Rancho La Brea). Los Angeles County Museum of Natural History, Bulletin, Science: No. 10, 124 pp.
- Morton, D.M., and R.F. Yerkes. 1987. "Introduction." In: *Recent Reverse Faulting in the Transverse Ranges, California*. U.S. Geological Survey, Professional Paper 1339. pp 1–5.
- Nicholson, C., C.C. Sorlien, T. Atwater, J.C. Crowell, and B.P. Luyendyk. 1994. *Microplate Capture, Rotation of the Western Transverse Ranges, and Initiation of the San Andreas Transform as a Low-angle Fault System*. Geology 22:491–495.
- Norris, R.M., and R.W. Webb. 1976. *Geology of California*. John Wiley and Sons, Inc., Santa Barbara, CA, 365 pp.
- Pajak, A.F., Jr., E. Scott, and C.J. Bell. 1996. A Review of the Biostratigraphy of Pliocene and Pleistocene Sediments in the Elsinore Fault Zone, Riverside County, California. PaleoBios 17(2-4):28–49.
- Redin, T. 1991. Oil and Gas Production from Submarine Fans of the Los Angeles Basin. In K.T. Biddle ed., Active Margin Basins, American Association of Petroleum Geologists Memoir 52. pp. 239-259.
- Reynolds, R.E., and R.L. Reynolds. 1991. *The Pleistocene Beneath Our Feet: Near-surface Pleistocene Fossils in Inland Southern California Basins*. In M.O. Woodburne, R.E. Reynolds, and D. P. Whistler, eds., Inland Southern California: The Last 70 Million Years, Redlands, San Bernardino County Museum Special Publication 38 (3 and 4).
- Rigby, J.K. and Y. Albi. 1996. An Upper Miocene Hexactinellid Sponge from the Puente Shale, Orange County, California. Journal of Paleontology 70(6):908–913.



- Sanders, A.E., R.E. Weems, and L.B. Albright. 2009. Formalization of the Middle Pleistocene "Ten Mile Beds" in South Carolina with Evidence for Placement of the Irvingtonian-Rancholabrean Boundary. Museum of Northern Arizona Bulletin 64:369-375.
- Schoellhamer, J.E., J.G. Vedder, R.F. Yerkes, and D.M. Kinney. 1981. *Geology of the Northern Santa Ana Mountains, California*. U.S. Geologic Survey, Professional Paper 420-D, 109 pp.
- Sharp, R.P. 1976. *Geology Field Guide to Southern California*. Kendall/Hunt Publishing Company, Second Edition, 181 pp.
- Society of Vertebrate Paleontology (SVP). 1996. Conditions of Receivership for Paleontologic Salvage Collections. Society of Vertebrate Paleontology, News Bulletin No. 166:31-32.
- ———. 2010. Standard Procedures for the Assessment and Mitigation of Adverse Impacts to Paleontological Resources Society of Vertebrate Paleontology. Impact Mitigation Guidelines Revision Committee, p. 1–11.
- Southern California Earthquake Data Center. 2016. Significant Earthquakes and Faults: Raymond Fault. http://scedc.caltech.edu/significant/raymond.html.
- Springer, K., E. Scott, J.C. Sagebiel, and L.K. Murray. 2009. *The Diamond Valley Lake Local Fauna: Late Pleistocene Vertebrates from Inland Southern California*. In L.B. Albright, III, ed. Papers in Geology, Vertebrate Paleontology, and Biostratigraphy in Honor of M.O. Woodburne, Museum of Northern Arizona Bulletin 65:217-236.
- U.S. Department of Agriculture National Resources Conservation Service (USDA-NRCS). 2015. Soil Survey Geographic (SSURGO) National Geospatial Center of Excellence. Updated December 9, 2015.
- U.S. Geological Survey (USGS). 2008. National Seismic Hazard Maps, Faults Database Search. https://earthquake.usgs.gov/hazards/qfaults/ (accessed September 2015).
- ——. 2016a. Areas of Land Subsidence in California. California Water Science Center. http://ca.water.usgs.gov/land\_subsidence/california-subsidence-areas.html.
- ——. 2016b. Mineral Resources Online Spatial Data. http://mrdata.usgs.gov/mineral-resources/mrds-us.html (accessed October 7, 2016).
- Walker, M.J.C., M. Berkelhammer, S. Bjorck, L.C. Cwynar, D.A. Fisher, A.J. Long, J.J. Lowe, R. Newnham, S.O. Rasmussen, and H. Weiss. 2012. Formal Subdivision of the Holocene Series/Epoch: A Discussion Paper by a Working Group of INTIMATE (Integration of Ice-Core, Marine and Terrestrial Records) and the Subcommission on Quaternary Stratigraphy (International Commission on Stratigraphy). Journal of Quaternary Science 27:649–659.
- Weber, F.H., Jr., J.H. Bennett, R.H. Chapman, G.W. Chase, and R.B. Saul. 1980. *Earthquake hazards associated with the Verdugo-Eagle Rock and Benedict Canyon fault zones, Los Angeles County, California*. California Division of Mines and Geology Open File Report 80-10LA, 18 p.
- Wright, T.L. 1991. *Structural Geology and Tectonic Evolution of the Los Angeles Basin*. In K.T. Biddle ed., Active Margin Basins, American Association of Petroleum Geologists Memoir 52. pp. 35–134.
- Yerkes, R.F. 1972. *Geology and Oil Resources of the Western Puente Hills Area, Southern California*. U.S. Geological Survey, Professional Paper 420-C. 62 pp and Paper 420-A, 57 pp.
- ——. 1997. Preliminary Geologic Map of the San Fernando 7.5' Quadrangle, Southern California: A Digital Database. U.S. Geological Survey, Open File Report 97-163. Map Scale 1:24,000.



- Yerkes, R. F., and R. H. Campbell. 2005. Preliminary Geologic Map of the Los Angeles 30' x 60' Quadrangle, Southern California U.S. Department of the Interior U.S. Geological Survey, Open File Report 2005-1019, Scale 1:100,000.
- Yerkes, R.F., T.H. McCulloh, J.E. Schoellhamer, and J.G. Vedder. 1965. *Geology of the Los Angeles Basin California An Introduction*. U.S. Geological Survey, Professional Paper 420-A.

#### Section 3.10: Hazardous Materials and Wastes

- American Society for Testing and Materials (ASTM). 2013. ASTM Standard E 1527-13: Standard Practice for Environmental Site Assessments: Phase I Environmental Site Assessment Process. West Conshohocken, PA.
- ———. 2014. ASTM Standard E 1528-14: Standard Practice for Limited Environmental Due Diligence: Transaction Screen Process. West Conshohocken, PA.
- California Office of Environmental Health Hazard Assessment (COEHHA). 2003. *Proposition 65 Law/Regulations/Rulemaking Activity*. January 1, 2003. https://oehha.ca.gov/ (accessed October 7, 2009).
- California Department of Conservation. 2011. Asbestos Reports, Maps, and Guidelines for Geologic Investigations. In: *Guidelines for Geologic Investigations of Naturally Occurring Asbestos in California*. www.conservation.ca.gov/cgs/minerals/hazardous\_minerals/asbestos (accessed March 2017).
- California Department of Education. "California School Directory." Sacramento, CA. https://www.cde.ca.gov/schooldirectory/ (accessed February 1, 2016).
- California Department of Conservation, Division of Oil, Gas, and Geothermal Resources (DOGGR). 2016. Oil Field Maps. ftp://ftp.consrv.ca.gov/pub/oil/maps/dist2/Dist2\_fields.pdf.
- California Department of Resources Recycling and Recovery (CalRecycle). 2010. Construction/ Demolition and Inert Debris Tools and Resources. Sacramento, CA. www.calrecycle.ca.gov/SWFAcilities/CDI/Tools/Calculations.htm (accessed January 2016).
- ——. 2016. "Listing of Solid Waste Facilities and Disposal Sites Under Enforcement Orders." Sacramento, CA. www.calrecycle.ca.gov/SwFacilities/Enforcement/Orders/default.aspx (accessed February 01, 2016).
- California Department of Toxic Substances Control (DTSC). 2006a. *Project Development Procedures Manual*. Chapter 18. California Office of State Project Development Procedures and Quality Improvement in Division of Deasign.
- ——. 2006b. *Initial Site Assessment*. In: *Hazardous Materials, Hazardous Waste, and Caltrans*. Caltrans Standard Special Provision, 14-001 "Traffic Stripe and Pavement Marking."
- ——. 2006c. California Manual on Uniform Traffic Control Devices. September 26, 2006.
- ——. 2009a. EnviroStor Data Management System (EnviroStor). https://www.envirostor.dtsc.ca.gov/public/ (accessed June 2016).
- ——. 2009b. Traffic Stripe and Pavement Marking. Caltrans Standard Special Provision 14-001. Sacramento, CA. www.dot.ca.gov/hq/env/haz/hw\_sp.htm (accessed December 2015).
- ———. 2011. Guideline for Selecting Materials and Standard Special Provisions for Traffic Striping and Pavement Marking, Version 2.0. Sacramento, CA.
- ——. 2015. "Simplot 1." EnviroStor Electronic Database. Sacramento, CA. https://www.envirostor.dtsc.ca.gov/public/ (accessed December 2015).



- ——. 2016. Community Update, Statewide Agreement for Caltrans for Reuse of Aerially Deposited Lead-Contaminated Soils. Sacramento, CA. March 2016.
- California Department of Transportation (Caltrans). 2014. *Hazardous Materials, Hazardous Waste, and Contamination*. Chapter 10: Initial Site Assessment. Guidance document from the Caltrans Standard Environmental Reference, Environmental Handbook. Volume I. Sacramento, CA. www.dot.ca.gov/ser/vol1/sec3/physical/ch10haz/chap10.htm#site\_assessment (accessed December 2015).
- California Environmental Protection Agency (Cal-EPA). 2005. *Environmental Protection Indicators for California (EPIC), Addendum to the 2004 EPIC Update*. September 2005. https://oehha.ca.gov/media/downloads/risk-assessment/document/addendum-june2005complete.pdf (accessed June 20, 2016).
- ——. 2009. "Unified Program." October 1, 2009. https://calepa.ca.gov/cupa/ (accessed October 7, 2009).
- \_\_\_\_\_. 2016. *Hazardous Waste and Substance Site List*. Sacramento, CA. https://calepa.ca.gov/SiteCleanup/CorteseList/ (accessed April 28, 2016).
- California High-Speed Rail Authority (Authority). 2014. *Environmental Guidelines Methodology, Version 5.* Sacramento, CA. June 2014.
- ——. 2019. Burbank to Los Angeles Hazardous Materials and Wastes Technical Report.
- California High-Speed Rail Authority and Federal Railroad Administration (Authority and FRA). 2005. Final Program Environmental Impact Report/Environmental Impact Statement (EIR/EIS) for the Proposed California High-Speed Train System. Volume 1, Report. Sacramento, CA, and Washington, D.C.: California High-Speed Rail Authority and U.S. Department of Transportation, Federal Railroad Administration. August 2005. www.hsr.ca.gov/docs/programs/eir-eis/Archives/statewide\_final\_EIR\_vol1titlepg\_archive.pdf (accessed September 2016).
- \_\_\_\_\_. 2009. California High-Speed Train, Project-Level Environmental Impact Report/ Environmental Impact Statement, Project-Level Environmental Analysis Methodologies, Version 2.
- ———. 2016. Los Angeles to Anaheim Project Section Hazardous Materials and Waste Technical Report.
- \_\_\_\_\_. 2017. California High-Speed Train Engineering Plans, Alternatives A & B, Burbank to Los Angeles, Draft PEPD Design Submittal, Volume 1. June 2016.
- California State Water Resources Control Board. 2012. "CalPortland Cement Company, Mojave Plant Inspection." Sacramento, CA. June 25, 2012.
- ——. 2015. GeoTracker Database. http://geotracker.waterboards.ca.gov/ (accessed December 18, 2015).
- City of Burbank. 2013. *Burbank 2035 General Plan, Safety Element*. Community Development Department, Advance Planning Section and Burbank City Council. July 1, 1997.
- City of Glendale. 2003. *Glendale General Plan, Safety Element*. Glendale Planning Division. August 2003.
- City of Los Angeles. 1996. *City of Los Angeles General Plan, Safety Element.* Los Angeles Department of City Planning. November 26, 1996.
- ——. 2008. City of Los Angeles Emergency Operations Master Plan and Procedures and Hazardous Materials Annex. Emergency Operations Board. July 21, 2008.
- Federal Railroad Administration (FRA). 2006. CREATE Railroad Property Special Waste Procedures. July 2006.

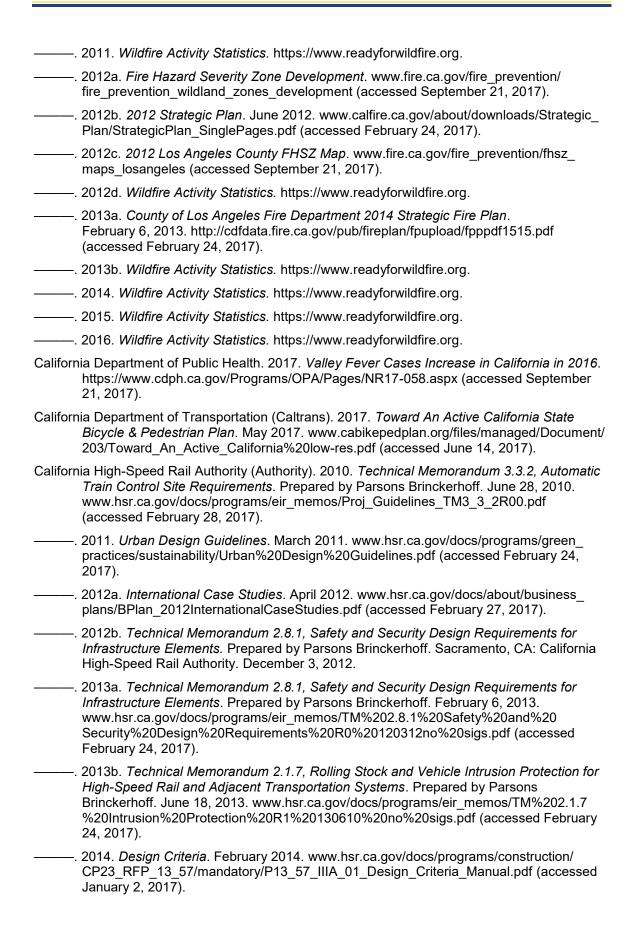


- Los Angeles County. 1998. Los Angeles County Operational Area Emergency Response Plan. February 1998.
- ——. 2015. Los Angeles County General Plan. http://planning.lacounty.gov/generalplan/generalplan (accessed March 1, 2017).
- Los Angeles County Department of Public Works. Los Angeles County Certified Unified Program. http://dpw.lacounty.gov/epd/ust/cupa.cfm (accessed June 2016).
- Los Angeles County Fire Department. 2016. Health Hazardous Materials Division, Los Angeles County Certified Unified Program Agency (CUPA) website. https://www.fire.lacounty.gov/hhmd/ (accessed June 2016).
- State of California. 2016. Well Finder GIS Data File. www.conservation.ca.gov/dog/maps (accessed December 2016).
- ——. Department of Conservation. Division of Oil, Gas, and Geothermal Resources. Online Mapping System. www.conservation.ca.gov/dog/Pages/Wellfinder.aspx (accessed December 2010).
- State Water Resources Control Board. 2009a. GeoTracker Data Management System (GeoTracker). http://geotracker.waterboards.ca.gov/ (accessed June 2016).
- ———. 2009b. Region 9: Superfund, Site Overviews by State, San Fernando Valley (All Areas). September 16, 2009. http://yosemite.epa.gov/r9/sfund/r9sfdocw.nsf/75081 88dd3c99a2a8825742600743735/f7880395be7082af88257007005e93fc!OpenDocument (accessed October 2009 through April 2012).
- U.S. Environmental Protection Agency. 2009. "Emergency Planning and Community Right-To-Know Act Overview." March 17, 2009. https://www.epa.gov/epcra/what-epcra (accessed October 7, 2009).
- ——. 2016a. "Asbestos." https://www.epa.gov/asbestos (accessed March 3, 2017).
- ——. 2016b. "Lead." www.epa.gov/lead (accessed March 3, 2017).
- \_\_\_\_\_. 2016c. "Pesticides." https://www.epa.gov/pesticides (accessed March 3, 2017).
- ——. 2016d. "Polychlorinated Biphenyls." https://www.epa.gov/pcbs (accessed March 3, 2017).
- Water Master. 2013. Upper Los Angeles River Area Watermaster. Watermaster Service in the Upper Los Angeles River Area, Los Angeles County; 2011–2012 Water Year. May 2013.

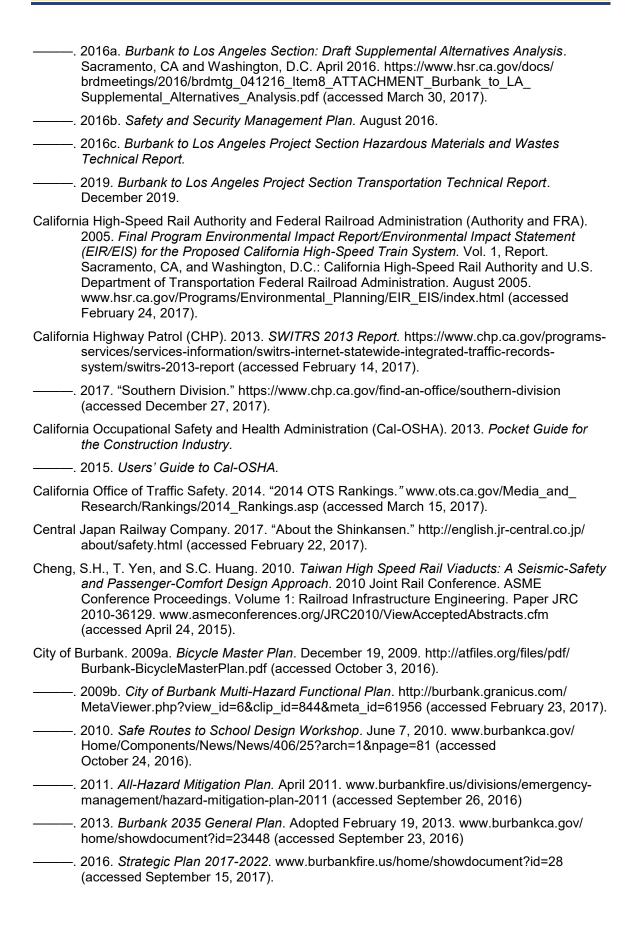
#### Section 3.11: Safety and Security

- Areddy, James. 2011. "China Train Crash Spurs Safety Fears." *The Wall Street Journal*. September 28, 2011.
- Burbank Fire Department. 2011. *Standards of Cover 2011.* www.burbankfire.us/divisions/administration (accessed December 1, 2016).
- Burbank Unified School District. 2011. *Emergency Preparedness Information*. September 20, 2001. www.burbankusd.org/District/1128-Emergency-Preparedness-Information.html (accessed February 14, 2017).
- Burbank-Glendale-Pasadena Airport Authority. 2012. *Bob Hope Airport Irregular Operations Emergency Contingency Plan*. June 14, 2012. https://bobhopeairport.com/wp-content/uploads/2015/10/Irregular%20Operations%20Emergency%20Contingency%20Plan.pdf (accessed October 24, 2017).
- California Department of Conservation, Division of Oil, Gas, and Geothermal Resources. 2016. Oil Field Maps. ftp://ftp.consrv.ca.gov/pub/oil/maps/dist2/Dist2\_fields.pdf.
- California Department of Forestry and Fire Protection (CAL FIRE). 2007. Wildfire Activity Statistics. https://www.readyforwildfire.org.

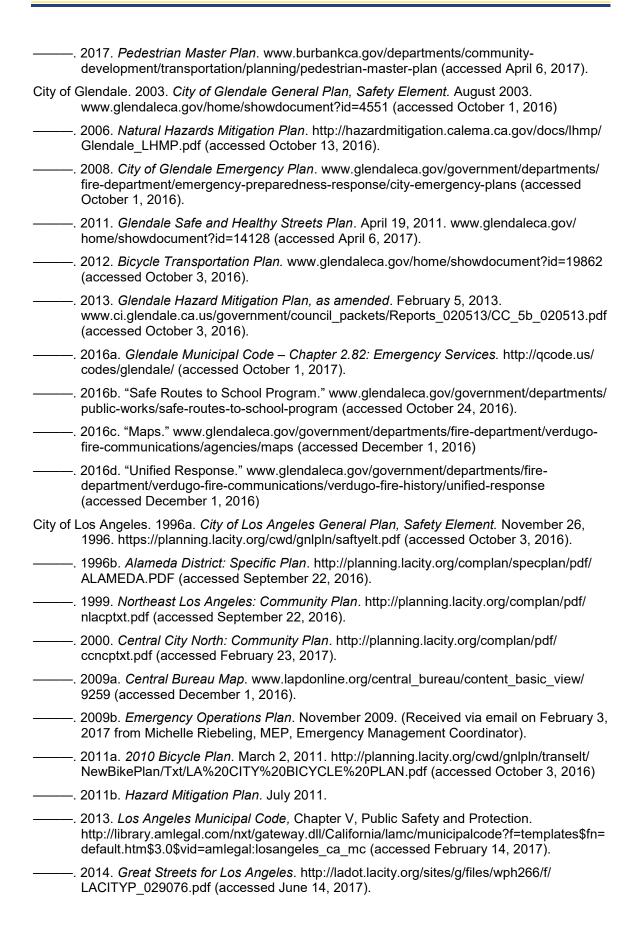














- . 2016. City of Los Angeles Safe Routes to School. http://saferoutes.lacity.org/what-is-srts/ (accessed October 24, 2016).
   . 2017. Vision Zero. January 2017. http://visionzero.lacity.org/wp-content/uploads/2017/04/VisionZeroActionPlan-2017.pdf (accessed June 14, 2017).
   Duff, Robert E. 2017. Fire Inspector, Los Angeles Fire Department. Email communication with Autumn Galambos and Sarah Halterman regarding information needed for a fire
- Federal Emergency Management Agency (FEMA). 2014. *Be Smart. Know Your Hazard*. March 13, 2014. https://community.fema.gov/hazard/wildfire-en\_us/be-smart?lang=es (accessed February 22, 2017).
- ——. 2015. Be Smart. Know Your Hazard. https://community.fema.gov/hazard/wildfire-en\_us/be-smart?lang=es (accessed July 23, 2015).

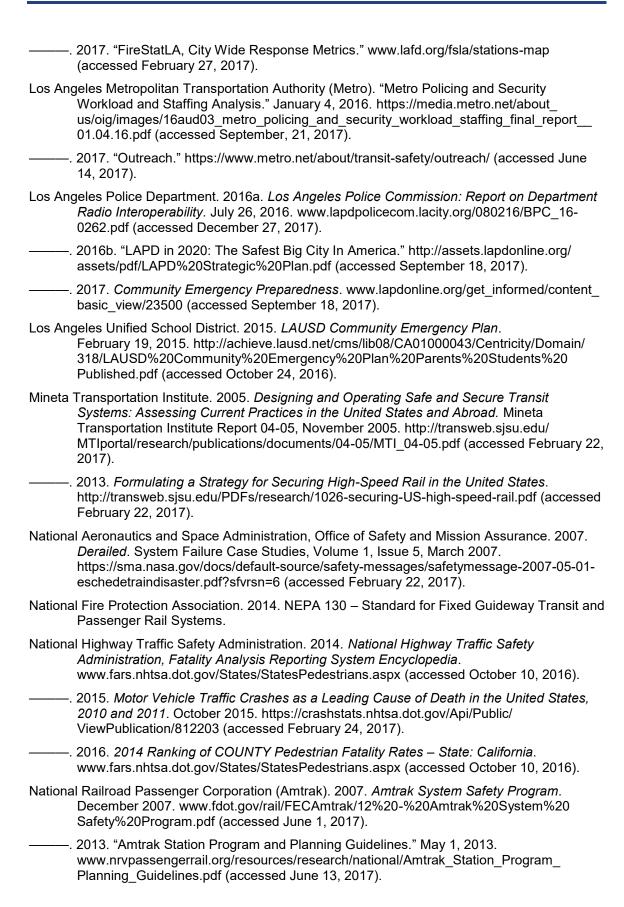
department questionnaire. January 26, 2017.

- ——. 2016. Taking Shelter From the Storm: Building a Safe Room For Your Home or Small Business. "Section I: Understanding the Hazards." https://www.fema.gov/pdf/library/ism2\_s1.pdf (accessed October 12, 2016).
- Federal Railroad Administration (FRA). 2007. Collison Hazard Analysis Guide: Commuter and Intercity Passenger Service. October 2007. https://www.fra.dot.gov/eLib/Details/L03191 (accessed February 28, 2017).
- ———. 2016a. "1.12 Ten Year Accident/Incident Overview." http://safetydata.fra.dot.gov/ Officeofsafety/publicsite/Query/TenYearAccidentIncidentOverview.aspx (accessed October 12, 2016).
- ——. 2016b. "2.07 Trespasser Casualties." https://safetydata.fra.dot.gov/OfficeofSafety/publicsite/query/castally4.aspx (accessed February 27, 2017).
- ——. 2016c. "2.08 Highway Rail Crossings." http://safetydata.fra.dot.gov/officeofsafety/publicsite/Query/gxrtally1.aspx (accessed October 12, 2016).
- ———. 2016d. "9.2 Definitions." http://safetydata.fra.dot.gov/officeofsafety/publicsite/definitions.aspx (accessed February 23, 2017).
- ———. 2017. "5.02 Generate Crossing Inventory and Accident Reports." http://safetydata.fra.dot.gov/OfficeofSafety/PublicSite/Crossing/Crossing.aspx (accessed June 27, 2017).
- Fischer, Elisabeth. 2012. China's High-Speed Rail Revolution. November 21, 2012. www.railway-technology.com/features/feature124824/ (accessed March 27, 2017).
- Glendale Fire Department. 2011. 2011-2016 Strategic Plan. http://glendaleca.gov/government/departments/fire-department/administration- (accessed February 28, 2017).
- Glendale Unified School District. 2010. *Emergencies and Disaster Preparedness Plan*. November 3, 2010. www.gusd.net/cms/lib03/CA01000648/Centricity/Shared/AR\_BP\_FOLDER/AR-0450-Safety%20Plan.pdf (accessed February 24, 2017).
- Governor's Office of Emergency Services. 2016. 2016 Edition: Law Enforcement Mutual Aid Plan. www.caloes.ca.gov/LawEnforcementSite/Documents/1Blue%20Book.pdf (accessed December 27, 2017).
- King, Daniel. 2017. Burbank Police Department. Email communication with Autumn Galambos and Sarah Halterman regarding information needed for a fire department questionnaire. February 2, 2017.
- Kumagai, Norimichi. 2008. *Keystone of High Speed Rail: Safety & Environment*. 6th World Congress on High Speed Rail. Amsterdam, World Congress on High-Speed Rail. www.uic.org/apps/presentation/kumagai.pdf (accessed February 22, 2017).



- Los Angeles County. 1996. Los Angeles County Emergency Repatriation Plan. http://lacoa.org/ PDF/HazardsandThreats/Annexes/LA%20Co%20Emerg%20Repatriation%20Plan.pdf (accessed February 23, 2017). 2003a. Los Angeles County Operational Area Terrorism Plan. Approved March 19, 2003. http://lacoa.org/PDF/HazardsandThreats/Annexes/Terrorism APPROVED 031903.pdf (accessed February 23, 2017). -. 2003b. Emergency Public Information Plan. Approved August 2003. http://lacoa.org/PDF/ ApprovedEPIPlan.pdf (accessed February 22, 2017). -. 2004a. Airport Land Use Plan, as amended. December 1, 2004. http://planning.lacounty.gov/assets/upl/data/pd\_alup.pdf (accessed February 16, 2017). 2004b. Los Angeles County Airport Land Use Commission Review Procedures. December 2004. http://planning.lacounty.gov/assets/upl/project/aluc reviewprocedures.pdf (accessed February 16, 2017). -. 2005. National Preparedness Goal Project Part 1: National Incident Management System (NIMS) Implementation Plan. http://lacoa.org/PDF/NIMS%20Implementation%20Plan.pdf (accessed February 22, 2017). . 2006. Operational Area Emergency Response Plan – Tsunami Annex. March 29, 2006. http://lacoa.org/pdf/tsunami%20annex.pdf (accessed February 16, 2017). -. 2009. Spontaneous Volunteer Management Annex. Approved December 2, 2009. http://lacoa.org/PDF/HazardsandThreats/Annexes/APPROVED%20Volunteer%20 Plan%2012-2009.pdf (accessed February 23, 2017). -. 2010. Los Angeles County Operational Area Family Assistance Center Plan. December 2, 2010. http://dmacsonline.org/documents/LAC%20OA%20FAC%20 PLAN%20EMC\_12022010.pdf (accessed February 23, 2017). —. 2012a. Bicycle Master Plan. March 2012. https://dpw.lacounty.gov/pdd/bike/docs/bmp/ FINAL%20Bicvcle%20Master%20Plan.pdf (accessed October 3, 2016). —. 2012b. Operational Area Emergency Response Plan. May 2012. http://lacoa.org/ oaerp.htm (accessed February 14, 2017). -. 2013. Emergency Medical Services Plan. http://file.lacounty.gov/SDSInter/dhs/ 219173 ExecutiveSummary2013.pdf (accessed February 16, 2017). -. 2014a. All-Hazard Mitigation Plan. February 2014. http://lacoa.org/PDF/hazmitgplan.pdf (accessed February 14, 2017). 2014b. County of Los Angeles Fire Department 2014 Strategic Fire Plan. June 15, 2014. http://cdfdata.fire.ca.gov/pub/fireplan/fpupload/fpppdf1515.pdf (accessed February 24, 2017). -. 2015. Emergency Survival Guide. May 2015. http://lacoa.org/PDF/EmergencySurvival Guide-LowRes.pdf (accessed February 14, 2017). Los Angeles County Department of Public Health. 2017. Public Health Reports Increase in Valley Fever Cases in LA County. www.publichealth.lacounty.gov/phcommon/public/media/ mediapubdetail.cfm?unit=media&ou=ph&prog=media&cur=cur&prid=1706&row=25&start =1 (accessed September 21, 2017).
- Los Angeles County Sheriff's Department. 2017. "Transit Policing Services." http://shq.lasdnews.net/pages/PageDetail.aspx?id=2184 (accessed September 21, 2017).
- Los Angeles Fire Department. 2015. "A Safer City: Strategic Plan 2015–2017." www.lafd.org/about/about-lafd/strategic-plan (accessed February 27, 2017).







- 2015. Amtrak 2015 Sustainability Report. https://www.amtrak.com/ccurl/400/323/2015-Amtrak-Sustainability-Report.pdf (access June 16, 2017). 2016a. "Operation RAILSAFE." https://police.amtrak.com/index.php/operation-railsafe (accessed October 16, 2017). 2016b. "Safety and Security." https://police.amtrak.com/ (accessed October 16, 2017). National Transportation Safety Board. 2017a. "Amtrak derailment." https://www.ntsb.gov/ investigations/Pages/RRD18MR001.aspx (accessed December 29, 2017). . 2017b. NTSB Conducts Initial Review of Amtrak Train Recorders. December 22, 2017. https://www.ntsb.gov/news/press-releases/Pages/PR20171222.aspx (accessed December 29, 2017). Operation Lifesaver, Inc. 2015a. "Collisions by State." https://oli.org/about-us/news/statistics/ collisions-by-state (accessed February 23, 2017). -. 2015b. "Federal Railroad Administration Safety Statistics." https://oli.org/about-us/news/ statistics/frasite (accessed October 12, 2016). Puente, Fernando. 2014. "Driver error 'only cause' of Santiago accident, says report." International Railway Journal. June 5, 2014. www.railjournal.com/index.php/europe/ driver-error-only-cause-of-santiago-accident-says-report.html (accessed February 22, 2017). Reuters. 2015. Excessive speed caused French high-speed train derailment: SNCF. www.reuters.com/article/us-france-derailment-speed-idUSKCN0T81KB20151119 (accessed February 22, 2017). Rifino, Vince. 2017. Battalion Chief, Glendale Fire Department. Email communication with Autumn Galambos and Sarah Halterman regarding information needed for a fire department questionnaire. January 5, 2017. Ruiz, Eduardo. 2016. Lieutenant, Burbank Police Department. Email communication with Autumn Galambos and Sarah Halterman regarding information needed for a law enforcement questionnaire. December 13, 2016. Society of Fire Protection Engineers. 2014. Fixed-Guideway Transit and Passenger Rail Systems Fire Safety: An Overview. www.sfpe.org/?page=2014 Q2 1 (accessed February 23, 2017). Southern California Regional Rail Authority (Metrolink). 2014a. Safety and Operations Committee Agenda. April 25, 2014. http://metrolink.granicus.com/DocumentViewer.php?file= metrolink b2d4ccf50393708c0238f336d0aa8906.pdf&view=1 (accessed September 18, 2017). 2014b. SCRRA Design Criteria Manual. November 2014. https://www.metrolinktrains.com/ globalassets/about/engineering/scrra design criteria manual.pdf (accessed June 13, 2017). 2016. Existing Conditions, 2016 Metrolink Schedule, Effective October 3, 2016.
- State Board of Forestry and Fire Protection. 2016. 2010 Strategic Fire Plan for California, Revised April 2016. http://bof.fire.ca.gov/hot\_topics\_resources/fireplanrevison\_final\_04\_06\_16.pdf (accessed February 27, 2017).

. 2017. "Safety and Security." www.metrolinktrains.com/howtoride/page/title/

safetyandsecurity (accessed June 20, 2017).

Taylor, Brian, Anastasia Loukaitou-Sideris, Robin Liggett, Camille Fink, Martin Wachs, Ellen Cavanagh, Christopher Cherry, and Peter Haas. 2005. *Designing and Operating Safe and Secure Transit Systems: Assessing Current Practices in the United States and Abroad.* Mineta Transportation Institute Report 04-05. November 2005.



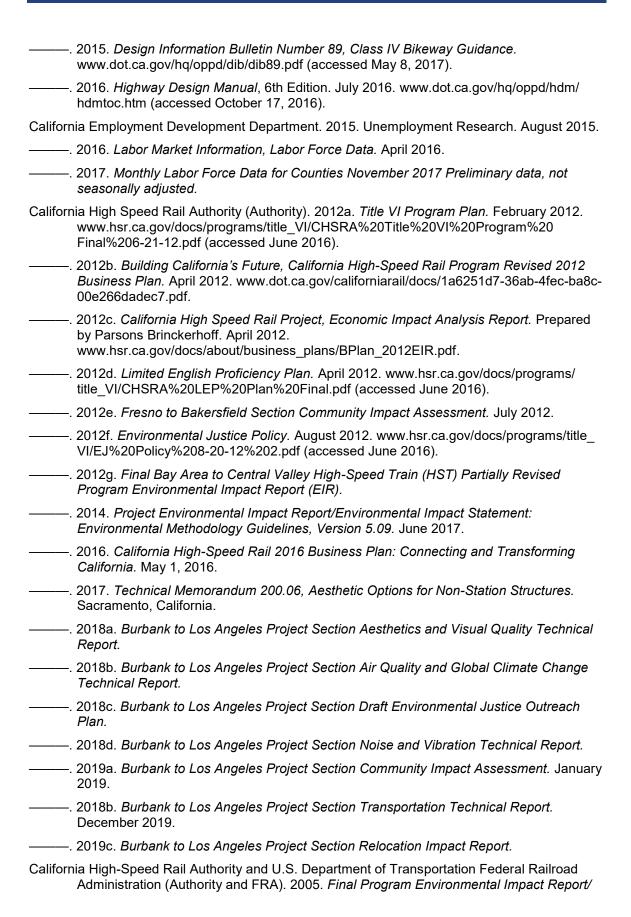
- Union Pacific Railroad (UPRR). 2009. *UPRR Hazardous Material Emergency Response Plan*. October 2009. http://beniciaindependent.com/wp-content/uploads/2014/06/Appendix\_H\_UPRR\_Hazardous\_Material\_Emergency\_Response\_Plan.pdf (accessed September 18, 2017).
- ——. 2016a. Safety. https://www.up.com/aboutup/community/safety/ (accessed February 23, 2017).
- ——. 2016b. 2016 Building America Report. www.up.com/cs/groups/public/@uprr/documents/up\_pdf\_nativedocs/pdf\_up-build-amer-rep-2016.pdf (accessed June 15, 2017).
- U.S. Army Corps of Engineers. 2011. *Hansen Dam Basin Master Plan and Environmental Assessment: Appendices*. September 2011. www.spl.usace.army.mil/Portals/17/docs/DamSafety/hansenapp\_ea%202011.pdf (accessed February 28, 2017).
- U.S. Department of Justice, Federal Bureau of Investigation, Criminal Justice Information Service Division. 2016a. *Crime in the United States 2015. Table 8: Offenses Known to law Enforcement by City, 2015.* https://ucr.fbi.gov/crime-in-the-u.s/2015/crime-in-the-u.s.-2015/tables/table-8/table-8-state-pieces/table\_8\_offenses\_known\_to\_law\_enforcement\_california\_by\_city\_2015.xls (accessed October 3, 2016).
- ——. 2016b. Crime in the United States 2015. Table 11: Offenses Known to Law Enforcement by State, Tribal, and Other Agencies, 2015. https://ucr.fbi.gov/crime-in-the-u.s/2015/crime-in-the-u.s.-2015/tables/table-11/table-11-state pieces/table\_11\_offenses\_known\_to\_law\_enforcement\_california\_by\_state\_tribal\_and\_other\_agencies\_2015.xls (accessed March 30, 2017).
- Washington State Department of Transportation. 2017. Rail Tacoma Bypass of Point Defiance.

  December 2017. https://www.wsdot.wa.gov/Projects/Rail/PNWRC\_PtDefiance/
  default.htm (accessed December 29, 2017).
- William, Robert. 2017. Sergeant, Glendale Police Department. Email communication regarding information needed for a law enforcement questionnaire. February 2, 2017.
- The World Bank. 2002. Cities on the Move: A World Bank Urban Transport Strategy Review. http://siteresources.worldbank.org/INTURBANTRANSPORT/Resources/cities\_on\_the\_move.pdf (accessed November 22, 2017).

# **Section 3.12: Socioeconomics and Communities**

- Access Services. "Overview About Us." http://accessla.org/about\_us/overview.html (accessed August 24, 2016).
- AT&T. "AT&T Company Information: AT&T by the Numbers." www.att.com/gen/investor-relations?pid=5711 (accessed September 1, 2016).
- BurbankBus. "About Us." BurbankBus. www.burbankbus.org/about-us (accessed August 29, 2016).
- Bureau of Economic Analysis. 2016. Regional Input-Output Modeling System II.
- California Department of Education. 2015. District Profiles, 2013–2014 School Year Enrollment. www.ed-data.org/district (accessed October 2015).
- ——. 2015–2016. Various Ed-Data School District Profiles. www.ed-data.org/ (accessed May 19, 2015, and January 11, 2016).
- California Department of Transportation. 2011. *Volume 4 Standard Environmental Reference Handbook, Community Impact Assessment*. October 2011. www.dot.ca.gov/ser/vol4/downloads/vol4\_entire.pdf (accessed September 7, 2016).
- ——. 2014. Complete Streets Implementation Action Plan 2.0. www.dot.ca.gov/hq/tpp/offices/ocp/docs/CSIAP2\_rpt.pdf (accessed January 23, 2017).







Environmental Impact Statement (EIR/EIS) for the Proposed California High-Speed Train System. Volume I: Report. Sacramento, CA and Washington, D.C.: California High-Speed Rail Authority and U.S. Department of Transportation FRA. August 2005. www.hsr.ca.gov/Programs/Environmental\_Planning/EIR\_EIS/Vol1.html (accessed February 19, 2018).

- California Legislative Analyst's Office. 2012. *Understanding California's Property Taxes*. www.lao.ca.gov/reports/2012/tax/property-tax-primer-112912.aspx (accessed July 2017).
- California State Board of Equalization. 2013. *Taxable Sales in California (Sales and Use Tax)*During 2013. https://www.boe.ca.gov/news/tsalescont13.htm (accessed July 28, 2015).
- Chinatown Los Angeles Business Improvement District. Home page. http://chinatownla.com/wp1/ (accessed September 21, 2016).

| '               | (4000000 00ptombol 21, 2010).   |
|-----------------|---|
| City of B       | urbank. 2007. <i>Burbank Center Specific Plan.</i>  |
| ——. 2           | 2013a. City of Burbank General Plan, Mobility Element.  |
| <del></del> . 2 | 2013b. City of Burbank General Plan, Noise Element.   |
|                 | 2016. Comprehensive Annual Financial Report for the Fiscal Year Ended June 30, 2015.<br>January 11, 2016. www.burbankca.gov/home/showdocument?id=34316 (accessed June<br>22, 2016).                         |
|                 | Street and Solid Waste Division." www.burbankca.gov/departments/public-works/street-and-sanitation (accessed September 1, 2016).  |
| City of G       | lendale. 2007. City of Glendale General Plan, Noise Element.  |
| <del></del> . 1 | 1993. City of Glendale General Plan, Open Space and Conservation Element.   |
| 1               | 2015. Comprehensive Annual Financial Report for the Fiscal Year Ended June 30, 2015.<br>November 30, 2015. www.glendaleca.gov/government/departments/finance/accounting/cafr-2015 (accessed June 22, 2016). |
| C               | 2016. Glendale Beeline Bus System. www.glendaleca.gov/government/departments/community-development/urban-design-mobility/public-transportation/beeline-bus (accessed August 29, 2016).                      |
|                 | No date-a. "Glendale Water and Power. About Us." www.glendaleca.gov/government/city-departments/glendale-water-and-power/about-us (accessed September 1, 2016).   |
| ç               | No date-b. "My Glendale PW: Integrated Waste Management." www.glendaleca.gov/government/departments/public-works/integrated-waste-management (accessed September 1, 2016).                                  |
|                 | os Angeles. 1996. <i>City of Los Angeles General Plan.</i> Land Use Section of the General Plan Framework. Re-adopted 2001.   |
| <del></del> . 1 | 1998. Boyle Heights Community Plan.   |
| ——. 1           | 1999a. City of Los Angeles General Plan, Noise Element.   |
| <del></del> . 1 | 1999b. Northeast Los Angeles Community Plan.  |
| <del></del> . 2 | 2000. Central City North Community Plan.  |
| ——. 2           | 2003. Central City Community Plan.  |
| ——. 2           | 2004a. Los Angeles Municipal Code, Chapter 1, General Provisions and Zoning.  |
| 2               | 2004b. Silver Lake/Echo Park/Elysian Valley Community Plan.   |
| 2               | 2013. Cornfield Arroyo Seco Specific Plan.  |
| <del></del> . 2 | 2015. City of Los Angeles General Plan, Mobility Plan 2035.   |



- ———. 2016. Comprehensive Annual Financial Report for the Fiscal Year Ended June 30, 2015. February 5, 2016. https://d3n8a8pro7vhmx.cloudfront.net/controllergalperin/pages/318/attachments/original/1454723577/FY15\_CAFR\_final.pdf?1454723577 (accessed June 22, 2016).
- City of Los Angeles Department of City Planning. 2011. 2010 Bicycle Plan: A Component of the City of Los Angeles Transportation Element. Adopted March 2011. http://bike.lacity.org/wp-content/uploads/2015/09/CityofLosAngeles\_2010BicyclePlan.pdf (accessed September 2016).
- City of Los Angeles Department of Neighborhood Empowerment. 2015. Neighborhood Councils Empower LA. http://empowerla.org/councils (accessed August 16, 2016).
- City of Los Angeles Sanitation Bureau. No date. "What We Do." https://www.lacitysan.org/san/faces/home/portal/s-lsh-wwd?\_adf.ctrl-state=xjyplugnm\_358&\_afrLoop=34390262509929702#! (accessed September 1, 2016).
- Council on Environmental Quality. 1997. Environmental Justice, Guidance Under the National Environmental Policy Act (NEPA). December 10, 1997. http://ceq.hss.doe.gov/nepa/regs/ej/justice.pdf (accessed June 14, 2016).
- County of Los Angeles. 2016. County of Los Angeles, California Comprehensive Annual Financial Report Fiscal Year Ended June 30, 2015. 2016. http://auditor.lacounty.gov/wp-content/uploads/2017/04/2015CAFRLACounty.pdf (accessed June 22, 2016).
- Diaz, Roderick. 1999. *Impacts of Rail Transit on Property Values*. In: Proceedings of the 1999 Commuter Rail/Rapid Transit Conference. American Public Transportation Association. May 1999.
- Dish Network. Home page. www.dish.com/ (accessed September 1, 2016).
- DRA. 2016. Right-of-Way Spreadsheets within Burbank to Los Angeles Project Section.
- EdSource, Inc. 2009. Question and Answer: The Basics of California's School Finance System. January 2009. https://www.cta.org/~/media/Documents/Issues%20%20Action/School%20Funding/EdSource%20%20Basics%20of%20Californias%20School%20Finance%20System%20109.pdf?dmc=1&ts=20160614T1652490265 (accessed August 2014).
- Frontier Communications. "About Us: Overview." https://frontier.com/about-us (accessed September 1, 2016).
- Google Earth. 2017. "Research on Historical Development Trends from 1995-2017."
- Google Maps. 2017. https://www.google.com/maps (accessed November 2017).
- Greyhound. Home page. https://www.greyhound.com/ (accessed August 2016).
- Hatch Mott MacDonald, URS, & Arup. 2008. Final LAUS to SR-134 Baseline Conditions Report and Potential Impact and Mitigation Table, Public Utilities. November 2008.
- InfoGroup. "Reference USA Database." www.referenceusagov.com/Static/Home (accessed November 2017).
- KCET. "Exploring the Remains of Little Italy." https://www.kcet.org/departures-columns/exploring-the-remains-of-las-little-italy (accessed September 21, 2016).
- LA Sanitation & Environment. "Hyperion Treatment Plant Virtual Tours." http://lasewers.org/ treatment\_plants/hyperion/tour/index.htm (accessed September 1. 2016).
- Little Tokyo Business Association/Business Improvement District. "Welcome to Little Tokyo." 2016. www.visitlittletokyo.com/ (accessed September 21, 2016).
- ——. 2016. "About LBTA." www.visitlittletokyo.com/About-LTBA.html (accessed September 21, 2016).



- Los Angeles World Airports. 10-Year Summary of Passengers. https://www.lawa.org/en/lawa-investor-relations/statistics-for-lax/10-year-summary/passengers (accessed February 13, 2019).
- Loopnet. 2017. www.loopnet.com/ (accessed November 2017).
- Los Angeles County. 2011. Bicycle Master Plan. December 2011.
- ——. 2014. Comprehensive Annual Financial Report, Fiscal Year Ended June 30, 2014. http://ceo.lacounty.gov/pdf/portal/CAFR%202014%20.pdf (accessed October 5, 2015).
- ——. 2015. *General Plan, as amended*. October 2015. http://planning.lacounty.gov/generalplan/generalplan (accessed June 2016).
- ——. n.d. Los Angeles County Code, Title 22, Planning and Zoning.
- Los Angeles County Assessor's Office. n.d. Parcel Data, Fiscal Year 2013 to 2014.
- Los Angeles County Economic Development Corporation. "Regions and Cities of LA County." http://laedc.org/wtc/chooselacounty/regions-of-la-county/ (accessed October 30, 2016).
- Los Angeles County Flood Control District. Home page. https://dpw.lacounty.gov/lacfcd/ (accessed September 1, 2016).
- Los Angeles County Geographical Information System (GIS) Data Portal. 2016. County-wide GIS Data.
- Los Angeles County Metropolitan Transportation Authority. 2009. *Long-Range Transportation Plan.*
- ——. 2012. "Download Bikeways Data." http://developer.metro.net/introduction/bikeways-data/download-bikeways-data/ (accessed September 2016)
- ——. 2015. "Bikeways Data: Planned Bikeways." Personal communication (April 2017).
- ———. "About Us." www.metro.net/about (accessed August 29, 2016).
- ——. "Facts at a Glance." www.metro.net/news/facts-glance/ (accessed August 29, 2016).
- Los Angeles County Office of the Auditor-Controller. n.d. Tax Rate Area Data, Fiscal Year 2013 to 2014. http://auditor.lacounty.gov/wps/portal/ac/!ut/p/b1/0 (accessed December 2015).
- Los Angeles Times. "Mapping LA: Chinatown." http://maps.latimes.com/neighborhoods/neighborhood/chinatown/ (accessed September 21, 2016).
- Los Angeles World Airports, Los Angeles International Airport. "Airport Information: General Description." www.lawa.org/welcome lax.aspx?id=40 (accessed August 29, 2016).
- Metrolink. "Welcome to Metrolink." http://metrolinktrains.com/ (accessed August 2016).
- Multiple Listing Service (MLS) Residential Vacancy research. http://www.mls.com/ (accessed November 2017).
- National Broadband Map. Home page. www.broadbandmap.gov (accessed September 1, 2016).
- National Geographic. 2016. GIS basemap information.
- National Railroad Passenger Corporation (Amtrak). Home page. www.amtrak.com/home (accessed August 24, 2016).
- Port of Los Angeles. "About the Port: Facts and Figures." https://www.portoflosangeles.org/about/facts.asp (accessed August 29, 2016).
- Realty Trac. Foreclosure Rate research. www.realtytrac.com/mapsearch/california-foreclosures.html (accessed October 8, 2019).
- ——. "Foreclosure Rates for the U.S." www.realtytrac.com/statsandtrends/foreclosuretrends/ (accessed February 17, 2016).



-. 2016. California Foreclosures & Foreclosed Homes for Sale." www.realtytrac.com/ mapsearch/california-foreclosures.html. Accessed February 17, 2016. Reconnecting America, Center for Transit-Oriented Development. 2008. Capturing the Value of Transit. Prepared for the U.S. Department of Transportation, Federal Transit Administration. Sanitation Districts of Los Angeles County. No date. "About the Sanitation Districts." www.lacsd.org/aboutus/default.asp (accessed September 1, 2016). -. "Puente Hills Landfill (Closed to All Waste Except Clean Dirt)." www.lacsd.org/solidwaste/ swfacilities/landfills/Puente hills/default.asp (accessed September 1, 2016). —. "Scholl Canyon Landfill." www.lacsd.org/solidwaste/swfacilities/landfills/scholl/ (accessed September 1, 2016). South Coast Air Quality Management District (SCAQMD). 2016. Final 2016 Air Quality Management Plan. March 2017. www.agmd.gov/docs/default-source/clean-air-plans/airquality-management-plans/2016-air-quality-management-plan/final-2016-agmp/ final2016aqmp.pdf?sfvrsn=15 (accessed August 2017). Southern California Association of Governments. 2012. GIS 2012 Los Angeles County Land Use Data. 2016a. 2016–2040 Regional Transportation Plan/Sustainable Community Strategy. April 2016. http://scagrtpscs.net/Pages/FINAL2016RTPSCS.aspx (accessed June 2016). —. 2016b. Adopted 2016 RTP Growth Forecast. April 2016. http://scagrtpscs.net/ Documents/2016/final/f2016RTPSCS DemographicsGrowthForecast.pdf (accessed June 14, 2016). Southern California Edison. Home page. www.sce.com (accessed September 1, 2016). Southern California Gas Company." Company Profile: About SoCalGas." https://www.socalgas.com/about-us/company-profile (accessed September 1, 2016). State of California Legislative Analyst's Office. 1996. Property Taxes: Why Some Local Governments Get More than Others. Policy Brief. August 21, 1996. www.lao.ca.gov/ 1996/082196 prop taxes/property tax differences pb82196.pdf (accessed June 2016). State of California, Office of Public School Construction. 2009. Enrollment Certification/Projection SCHOOL FACILITY PROGRAM SAB 50-01. Revised May 2009. www.documents.dgs.ca.gov/opsc/Forms/SAB 50-01.pdf (accessed August 2016). U.S. Census Bureau. 2000. Analysis of U.S. Census Bureau. ——. 2010a. "So, How do You Handle Prisons?" Director's Blog. March 1, 2010. https://www.census.gov/newsroom/blogs/director/2010/03/so-how-do-you-handleprisons.html (accessed September 26, 2016). 2010b. American Community Survey. —. 2010c. www.census.gov/ (accessed March 2015). —. 2010c. Analysis of U.S. Census Bureau. Various demographic data. https://factfinder.census.gov/ (accessed September 26, 2016). —. 2010-2014. 2010-American Community 5-Year Survey. Various demographic data. https://factfinder.census.gov/ (accessed September 26, 2016).

U.S. Department of Health and Human Services. 2014. Poverty Guidelines 2014. Institute for

Research on Poverty. www.irp.wisc.edu/faqs/faq1.htm#guidelines (accessed June 9,

2016).



- -. 2016. What are Poverty Thresholds and Poverty Guidelines. Institute for Research on Poverty. www.irp.wisc.edu/faqs/faq1.htm (accessed July 2016).
- U.S. Department of Transportation. 2012. Departmental Order 5610.2(a) Actions to Address Environmental Justice in Minority Populations and Low-Income Populations. www.fhwa.dot.gov/environment/environmental justice/ej at dot/orders/order 56102a/ index.cfm (accessed June 2016).
- Verizon. "Who We Are: Verizon at a Glance." www.verizon.com/about/our-company/verizonglance (accessed September 1, 2016).
- Zillow. 2017. https://www.zillow.com/ (accessed November 2017).

### Section 3.13: Station Planning, Land Use, and Development

- California Department of Finance. 2013. 1850–2010 Historical US Census Populations of Counties and Incorporated Cities/Towns in California. March 25, 2013. www.dof.ca.gov/ Reports/Demographic\_Reports/documents/2010-1850\_STCO\_IncCities-FINAL.xls (accessed February 16, 2018).
- 2016. E-5 Population and Housing Estimates for Cities, Counties, and the State, 2011– 2016 with 2010 Census Benchmark, Sacramento, www.dof.ca.gov/Forecasting/ Demographics/Estimates/E-5/ (accessed July 2016).
- California Employment Development Department. 2016. Employment Research. August 2016.
- California High-Speed Rail Authority and Federal Railroad Administration. 2005. Final Program Environmental Impact Report/Environmental Impact Statement (EIR/EIS) for the Proposed California High-Speed Train System. Vol. 1, Report. Sacramento, CA, and Washington, D.C.: California High-Speed Rail Authority and U.S. Department of Transportation, Federal Railroad Administration. August 2005. www.hsr.ca.gov/ Programs/Environmental Planning/EIR EIS/Vol1.html (accessed January 16, 2017).

| City of       | Burbank. 1997. <i>Burbank Center Plan.</i>  |
|---------------|---|
|               | 2013a. "Burbank History." www.burbankca.gov/about-us/burbank-history (accessed October 10, 2016).   |
|               | 2013b. Burbank2035 General Plan.  |
|               | 2014. linkBurbank: Strategies for continued prosperity in the Bob Hope Airport Area. August 2014. https://static1.squarespace.com/static/586fe3c0db29d6ae7c8509ba/t/5888e65abe6594bd4e00d153/1485366919708/140909_BobHope_FinalReport_lowres.pdf (accessed January 19, 2018). |
|               | 2017a. "Avion Project." www.burbankca.gov/departments/community-development/planning/current-planning/avion (accessed March 30, 2017).  |
| <u>.</u>      | 2017b. "Proposed Airport Hotels: 2500 N Hollywood Way." www.burbankca.gov/departments/community-development/planning/current-planning/proposed-airport-hotels (accessed March 30, 2017).  |
| <del></del> . | Under Development. Golden State Specific Plan.  |
| City of       | Glendale. 1998. <i>Glendale General Plan.</i> Updated 2002.   |
| <del></del> . | 2013. <i>Tropico Apartments Environmental Impact Report.</i> www.glendaleca.gov/home/showdocument?id=12094 (accessed March 30, 2017).   |
|               | 2016a. "Employment by Industry." www.glendaleca.gov/government/departments/community-development/neighborhood-services/glendale-quality-of-life-indicators/6-2-employment-by-industry (accessed October 10, 2016).  |

-. 2016b. "Overview of Glendale History." www.glendaleca.gov/visitors/overview-of-

glendale-history (accessed October 10, 2016).



- City of Los Angeles. 1996. Los Angeles General Plan. Land Use Section of the General Plan Framework, Re-adopted 2001: updated 2015. 1998. Boyle Heights Community Plan. https://planning.lacity.org/complan/pdf/bhtcptxt.pdf. —. 1999. Sun Valley-La Tuna Canyon Community Plan. https://www.nhnenc.org/wpcontent/uploads/2017/03/Sun-Valley-La-Tuna-Canyon-Community-Plan.pdf. 2003. Central City Community Plan. https://planning.lacity.org/odocument/2ddbdde0-a8fb-46e3-a151-f52fd09cc084/Central City Community Plan.pdf. 2016a. Draft Environmental Impact Reports (DEIRs). City of Los Angeles, Department of City Planning. http://planning.lacity.org/ (accessed November 11, 2016). 2016b. Final Environmental Impact Reports (FEIRs). City of Los Angeles, Department of City Planning. http://planning.lacity.org/ (accessed November 11, 2016). 2016c. History of Los Angeles. https://www.lacity.org/your-government/governmentinformation/history-los-angeles (accessed October 10, 2016). -. 2016d. Mobility Plan 2035: An Element of the General Plan. https://planning.lacity.org/ documents/policy/mobilityplnmemo.pdf (accessed April 20, 2017). ——. 2017. Bow Tie Yard Lofts Project Initial Study. https://planning.lacity.org/eir/nops/ BowTieYdLofts/initialStudy.pdf (accessed March 30, 2017). Forbes Media. 2016. "Los Angeles, CA." www.forbes.com/places/ca/los-angeles/ (accessed October 10, 2016). Los Angeles County Assessor's Office, Parcel Data, Fiscal Year 2013 to 2014. Los Angeles County Metropolitan Transportation Authority (Metro). 2016a. Union Station Master Plan Update. Staff report. November 9, 2016. https://media.metro.net/projects studies/ union station/images/union station master plan update 2016-1109.pdf (accessed January 19, 2018). —. 2016b. "Union Station." https://www.metro.net/about/union-station/ (accessed November 8, 2016). -. 2019. Link Union Station Final Environmental Impact Report. June 2019. Los Angeles County Regional Planning Commission. 1991. Los Angeles County Airport Land Use Plan. Overton Moore Properties. 2018. "Avion Burbank" [Marketing brochure]. http://avionburbank.com/ (accessed January 19, 2018). Southern California Association of Governments (SCAG). 2012. GIS 2012 Los Angeles County Land Use Data. 2016. 2016–2040 Regional Transportation Plan/Sustainable Communities Strategy. http://scagrtpscs.net/Pages/FINAL2016RTPSCS.aspx (accessed April 2, 2017). 2016. Regional Transportation/Sustainable Communities Strategy, Demographics and Growth Forecast Appendix, Table 11 - City Forecast 2040. http://scagrtpscs.net/ Documents/2016/draft/d2016RTPSCS DemographicsGrowthForecast.pdf (accessed April 20, 2017).
- Section 3.14: Agricultural Farmland and Forest Land

States: Experiences, Challenges, and Prospects.

California Department of Conservation, Farmland Mapping and Monitoring Program. 2014. Los Angeles County Important Farmland 2014.

Transit Cooperative Research Program. 2004. Transit-Oriented Development in the United



|                       | portant Farmland Categories." www.conservation.ca.gov/dlrp/fmmp/mccu/ap_categories.aspx (accessed March 29, 2017).  |
|-----------------------|---|
|                       | 2012. Zoning Map. www.burbankca.gov/departments/community-development//zoning-information.  |
| 2014. <i>Ви</i>       | rbank 2035 General Plan.  |
| City of Glendale.     | 1986. Glendale General Plan Land Use Element.   |
|                       | ning Map. www.glendaleca.gov/government/departments/community-<br>nent/planning-division/codes-and-regulations/find-zoning-information-for-a-                       |
| City of Los Angel     | les. 1995. Los Angeles General Plan Framework Element.  |
| ——. 1998. <i>Во</i> ј | yle Heights Community Plan.   |
| 1999a. <i>N</i>       | ortheast Los Angeles Canyon Community Plan.   |
| 1999b. <i>Si</i>      | un Valley-La Tuna Canyon Community Plan.  |
| 2000. Ce              | ntral City North Community Plan.  |
| 2003. Ce              | ntral City Community Plan.  |
| 2004. Silv            | ver Lake-Echo Park-Elysian Valley Canyon Community Plan.  |
| ——. 2015. <i>Lo</i> s | s Angeles Zone Information and Map Access System.   |
| Section 3.15: F       | Parks, Recreation, and Open Space   |
| https://w\            | ment of Parks and Recreation. 2009. Los Angeles State Historic Park brochure. ww.parks.ca.gov/pages/22272/files/losangeles_shp_web_31709.pdf (accessed er 7, 2016). |
|                       | os Angeles State Historic Park." www.parks.ca.gov/?page_id=22272 (accessed er 7, 2016).   |
|                       | Los Angeles State Park State Recreation Area." www.parks.ca.gov/?page_<br>7 (accessed November 6, 2016).  |
|                       | peed Rail Authority (Authority). 2018. Burbank to Los Angeles Project Section of Vibration Technical Report.  |
| City of Burbank.      | 1997. Burbank Center Plan.  |
| ——. 2009. <i>Cit</i>  | ty of Burbank Bicycle Master Plan.  |
| ——. 2013. <i>Ви</i>   | rbank2035 General Plan.   |
| City of Glendale.     | 1996. City of Glendale General Plan.  |
| ——. 2012. <i>Cit</i>  | ty of Glendale Bicycle Transportation Plan.   |
| City of Los Angel     | les. 1999. Northeast Los Angeles Community Plan.  |
| ——. 2001. <i>Cit</i>  | ty of Los Angeles General Plan.   |
| 2004. Sil             | ver Lake-Echo Park-Elysian Valley Community Plan.   |
| ——. 2007. <i>Lo</i>   | s Angeles River Revitalization Master Plan.   |
|                       | lelante Eastside Redevelopment Project.   |
| ——. 2016а. <i>В</i>   | Boyle Heights Community Plan.   |
| ——. 2016b. <i>C</i>   | Central City Community Plan.  |
| ——. 2017. Lo          | s Angeles Civic Center Master Development Plan.   |



- City of Los Angeles, Department of Recreation and Parks. "Downey Pool." www.laparks.org/ aquatic/summer/downey-pool (accessed November 7, 2016). -. "Downey Recreation Center." www.laparks.org/reccenter/downey (accessed November 7, 2016). . "Elysian Park." www.laparks.org/park/elysian (accessed November 7, 2016). ——. "Los Angeles Plaza Park." www.laparks.org/park/los-angeles-plaza (accessed November 7, 2016). —. "Rio De Los Angeles State Park (A.K.A. Taylor Yard)." www.laparks.org/reccenter/rio-delos-angeles-state (accessed November 6, 2016). City of Los Angeles Stormwater Program. 2012a. City Officials and Lincoln Heights Community Break Ground on New Stormwater Greenway Project. [Press Release.] October 12, 2012. www.lastormwater.org/wp-content/files mf/edp.reyesriverwaygroundbreaking.pdf (accessed November 7, 2016). -. 2012b. "Ed. P. Reyes Riverway Project Breaks Ground." October 12, 2012. www.lastormwater.org/blog/2012/10/ed-p-reyes-riverway-project-breaks-ground/ (accessed November 1, 2016) —. "Albion Riverside Park." www.lastormwater.org/green-la/proposition-o/albion-park/ (accessed November 7, 2016). Los Angeles County. 2012. County of Los Angeles Bicycle Master Plan. 2015. County of Los Angeles General Plan. Los Angeles County Department of Public Works. 2014. "Confluence Park." http://ladpw.org/wmd/ watershed/LA/projects/project view.cfm?projid=7 (accessed November 7, 2016). Los Angeles County Metropolitan Transportation Authority. 2015. Transforming Los Angeles Union Station. 2016. ConnectUS Action Plan. Los Angeles Parks Foundation. 2013. "LA Youth Athletic Club." www.laparksfoundation.org/EN/ park/188-los angeles youth athletic club.html (accessed November 7, 2016). Santa Monica Mountains Conservancy. "Egret, Oso, and Steelhead Park." www.lamountains.com/maps/riverMiniparks.pdf (accessed November 6, 2016). 2016a. "El Pueblo de Los Angeles Historic Monument." 2016. www.lamountains.com/ parks.asp?parkid=147 (accessed November 7, 2016). —. 2016b. "Los Angeles River Greenway." www.lamountains.com/maps/riverGreenway.pdf (accessed November 6, 2016). 2016c. "Marsh Park." www.lamountains.com/parks.asp?parkid=669 (accessed November 6, 2016). -. 2016d. "River Garden Park." www.lamountains.com/parks.asp?parkid=50 (accessed November 6, 2016) —. 2016e. "Elysian Valley Gateway Park." www.lamountains.com/maps/riverEVGateway.pdf (accessed November 6, 2016). -. 2016f "Los Angeles River Center and Gardens." www.lamountains.com/maps/ riverCenter.pdf (accessed November 6, 2016). Santa Monica Mountains Conservancy and Mountains Recreation Conservancy Authority. "Los Angeles River and Urban Parklands." 2016. www.lamountains.com/maps/MRCA%20Los
- %20Angeles%20River%20and%20Urban%20Parks.pdf (accessed November 6, 2016). Southern California Association of Governments. 2016. Southern California Association of Governments Regional Transportation Plan/Sustainable Communities Strategy.



### Section 3.16: Aesthetics and Visual Quality

- California Department of Transportation (Caltrans). 2016. List of Eligible and Officially Designated State Scenic Highways.
- California High-Speed Rail Authority (Authority). 2011a. *Urban Design Guidelines for the California High Speed Train Project*. March 2011. Sacramento, CA.
- ——. 2011b. *Technical Memorandum 200.06, Aesthetic Guidelines for Non-Station Structures.* Sacramento, CA.
- ——. 2014. Technical Memorandum 200.07, Aesthetic Design Review Process for Non-Station Structures.
- . 2015. Environmental Methodology Guidelines, Version 5.09. November 2015.
- ——. 2019a. Section 106 Finding of Effect. January 2019.
- ——. 2019b. Burbank to Los Angeles Section: Aesthetics and Visual Quality Technical Report.
- California High-Speed Rail Authority and Federal Railroad Administration (Authority and FRA). 2005. Final Program Environmental Impact Report/Environmental Impact Statement (EIR/EIS) for the Proposed California High-Speed Train System. Volume 1, Report. Sacramento, CA, and Washington, D.C.: California High-Speed Rail Authority and U.S. Department of Transportation, Federal Railroad Administration. August 2005. www.hsr.ca.gov/docs/programs/eir-eis/Archives/statewide\_final\_EIR\_vol1titlepg\_archive.pdf (accessed September 2016).
- ——. 2017. California High-Speed Rail Project EIR/EIS Environmental Methodology Guidelines, Version 5.09.
- ——. 2019. Burbank to Los Angeles Project Section Historic Architectural Survey Report. March 2019.
- California Transportation Commission. 2016a. "High Speed Passenger Train Bond Program (Proposition 1A)." http://catc.ca.gov/programs/hsb/ (accessed December 18, 2017).
- ———. 2016b. "High-Speed Rail Business Plans." www.hsr.ca.gov/About/Business\_Plans/ (accessed October 5, 2017).
- City of Burbank. 2013a. City of Burbank General Plan, Land Use Element.
- ——. 2013b. City of Burbank General Plan, Open Space and Conservation Element.
- City of Glendale. 1993. City of Glendale General Plan, Open Space and Conservation Element.
- City of Los Angeles. 2007. Los Angeles River Revitalization Master Plan.
- ———. 2012. City of Los Angeles Cornfield and Seco Specific Plan.
- ——. 2014. Northeast Los Angeles Community Plan.
- Federal Highway Administration (FHWA). 2015. *Guidelines for the Visual Impact Assessment of Highway Projects*. (FHWA-HEP-15-029). Washington, D.C.
- Federal Railroad Administration (FRA). 1999. Procedures for Considering Environmental Impacts. *Federal Register*, Vol. 64, No. 101, 28545–28556. May 26, 1999.
- Los Angeles County. 2015a. County of Los Angeles General Plan, Conservation and Natural Resources Element.
- ——. 2015b. Los Angeles County Planning. Significant Ecological Areas and Coastal Resource Areas Policy Map. http://planning.lacounty.gov/assets/upl/project/gp\_2035\_2014-FIG\_9-3\_significant\_ecological\_areas.pdf (accessed October 5, 2017).



#### Section 3.17: Cultural Resources

- Bean, Lowell John, and C.R. Smith. 1978. Gabrielino. In R. Heizer ed., Handbook of North American Indians, Volume 8, California, pp. 538-549, Washington, D.C.: Smithsonian Institution.
- Boscana, Gerónimo. 1978. Chiniqchinich: A Revised and Annotated Version of Alfred Robinson's Translation of Father Geronimo Boscana's Historical Account of the Beliefs, Usages, Customs and Extravagancies of the Indians of this Mission San Juan Capistrano Called the Acagchemen Tribe [1846]. Edited by P.T. Hanna. Reprinted Annotations by John P. Harrington, Banning, California: Malki Museum Press, Banning, California.
- California High-Speed Rail Authority (Authority). 2013a. Technical Guidance Memorandum #1: Setting the Area of Potential Effect Relative to Existing Rail Facilities. March 2013. -. 2016. Burbank to Los Angeles Project Section Supplemental Alternatives Analysis. April 2016. www.hsr.ca.gov/docs/brdmeetings/2016/brdmtg\_041216\_ltem8\_ATTACHMENT\_ Burbank to LA Supplemental Alternatives Analysis.pdf (accessed May 9, 2017). -. 2019c. Section 106 Finding of Effect. January 2019. California High-Speed Rail Authority and Federal Railroad Administration (Authority and FRA). 2011. Programmatic Agreement among the Federal Railroad Administration, the Advisory Council on Historical Preservation, the California State Historic Preservation Officer, and the California High-Speed Rail Authority Regarding Compliance with Section 106 of the National Historic Preservation Act. July 2011. -. 2017. Burbank to Los Angeles Project Section Archaeological Survey Report. August 2017. 2019a. Burbank to Los Angeles Project Section Archaeological Survey Report: Addendum 1. March 2019. 2019b. Burbank to Los Angeles Project Section Historic Architectural Survey Report. March 2019. City of Burbank. 1999. City of Burbank Historic Preservation Plan. 2013. City of Burbank General Plan, Land Use Element, Plan Realization Element. —. 2016. Municipal Code, Title 10, Chapter 1, Article 2, Zoning Ordinances and Definitions.
- —. 2004. Glendale Municipal Code, Title 30, Zoning. ——. 2007. City of Glendale, Downtown Specific Plan. City of Los Angeles. 1996. City of Los Angeles, Alameda District Specific Plan. ——. 1999a. City of Los Angeles General Plan, Sun Valley-La Tuna Canyon Community Plan. ——. 1999b. City of Los Angeles General Plan, Northeast Los Angeles Community Plan. 2000a. City of Los Angeles Cultural Heritage Master Plan. ———. 2000b. City of Los Angeles General Plan, Central City North Community Plan. —. 2001. City of Los Angeles General Plan, Conservation Element. 2004. Los Angeles Municipal Code, Chapter 1, General Provisions and Zoning. 2012. City of Los Angeles, Cornfield Arroyo Seco Specific Plan.

City of Glendale. 1993. City of Glendale General Plan, Open Space and Conservation Element.

—. 1997. City of Glendale General Plan, Historic Preservation Element.

Drover, Christopher E., Henry C. Koerper, and Paul E. Langenwalter III. 1983. Early Holocene Adaptation on the Southern California Coast: A Summary Report of Investigations at the



- Irvine Site (CA-ORA-64), Newport Bay, Orange County, California. *Pacific Coast Archaeological Society Quarterly* 19 (3&4):1–84.
- Federal Railroad Administration (FRA). 1999. *Procedures for Considering Environmental Impacts. Federal Register,* Vol. 64, No. 101, 28545–28556. May 26, 1999.
- Galvin Preservation Associates, Inc. 2009. *City of Burbank Citywide Historic Context Report. Report.* Prepared for the Burbank Heritage Commission and the City of Burbank Planning Division. September 2009. pp. 10, 15, 19, 21, 33, 43, 57, 60, 90–91, 104, 132–133, 135–136, 160.
- Hall, Matt C. 1988. For the Record: Notes and Comments on "Obsidian Exchange in Prehistoric Orange County." Pacific Coast Archaeological Society Quarterly 24(4):34–48.
- Heizer, Robert F., ed. 1978. *Handbook of North American Indians: California. Volume 8.* Washington, D.C.: Smithsonian Institution.
- Historic Resources Group. 2016. *Central City North Community Plan Area Historic Resources Survey Report*. Report prepared for the City of Los Angeles Department of City Planning, Office of Historic Resources. May 2016. p. 6–7, 10–11, 13–14, 49–51.
- Hudson, D. Travis. 1971. Proto Gabrielino Patterns of Territorial Organization in Southern Coastal California. *Pacific Coast Archaeological Society Quarterly* 7(2):449 476.
- Los Angeles County Department of Public Works. n.d. "History of the Los Angeles River". http://ladpw.org/wmd/watershed/LA/History.cfm (accessed August 2016).
- Los Angeles County Metropolitan Transportation Authority (Metro). 2019. *Link Union Station Project Final Environmental Impact Report/Environmental Impact Statement*.
- Lovret, Ruben. 1978. National Register of Historic Places Inventory Form: Los Angeles Union Passenger Terminal.
- McCawley, William. 1996. *The First Angelinos: The Gabrielino Indians of Los Angeles*. Banning, California, and Novato, California: Malki Museum Press and Ballena Press.
- Moratto, Michael J. 1984. California Archaeology. San Diego: Academic Press.
- National Conference of State Legislatures. 2016. List of Federal and State Recognized Tribes; California. Updated October 2016. www.ncsl.org/research/state-tribal-institute/list-of-federal-and-state-recognized-tribes.aspx (accessed November 2016).
- Prosser, Daniel. 2016. Los Angeles Citywide Historic Context Statement: Spanish Colonial Revival and Mexican Era Settlement, 1781–1849. Report prepared for the City of Los Angeles Department of City Planning, Office of Historic Resources. February 2016. pp. 15, 28–30.
- Thorne, Robert M. 1989. *Intentional Site Burial: A Technique to Protect Against Natural or Mechanical Loss.* Technical Brief No. 5. Washington, D.C.: National Park Service.
- Wallace, William J. 1955. A Suggested Chronology for Southern California Coastal Archaeology. Southwestern Journal of Anthropology, 11 (3). Reprinted in *The California Indians: A Source Book*, edited by R. Heizer and M. Whipple, pp 186–201. Berkeley: University of California Press. Second edition, 1971.

## Section 3.18: Regional Growth

- Bureau of Economic Analysis. 2015. Regional Input-Output Modeling System (RIMS II) Type II Multipliers, 2007 U.S. Benchmark I-O data and 2013 Regional Data. November 2015.
- California Department of Finance. 2016. *E-5 Population and Housing Estimates for Cities, Counties, and the State, 2011–2016 with 2010 Census Benchmark.* Sacramento. www.dof.ca.gov/Forecasting/Demographics/Estimates/E-5/ (accessed July 2016).



- California Department of Transportation and the California Economic Forecast. 2013. California County-Level Economic Forecast 2013-2040. Sacramento. October 2013.
- California Employment Development Department (EDD). 2010. *Final data, not seasonally adjusted.* State of California. July 2010. www.labormarketinfo.edd.ca.gov/msa/lalb.html (accessed April 5, 2017).
- ———. 2014. Employment Projections Industry Projections 2012-2022, Los Angeles-Long Beach-Glendale Metropolitan Division (Los Angeles County). Sacramento. www.labormarketinfo.edd.ca.gov/data/employment-projections.html (accessed June 13, 2016).
- ——. 2016a. Industry Employment and Labor Force Not Seasonally Adjusted (Annual Average). Sacramento. www.labormarketinfo.edd.ca.gov/data/employment-by-industry.html (accessed June 14, 2016).
- ——. 2016b. *Unemployment Rate and Labor Force Data Tables Not Seasonally Adjusted.* Sacramento. www.labormarketinfo.edd.ca.gov/data/unemployment-and-labor-force.html (accessed June 13, 2016).
- ——. 2016c. *Preliminary data, not seasonally adjusted.* State of California. July 2016. http://www.labormarketinfo.edd.ca.gov/msa/lalb.html (accessed April 5, 2017).
- California High-Speed Rail Authority (Authority). 2011. *Draft HST Station Area Development: General Principles and Guidelines*. February 2011. www.hsr.ca.gov/docs/programs/station\_communities/HST\_Station\_Area\_Development\_General\_Principles\_and\_Guidelines.pdf.
- -----. 2012a. Building California's Future, Revised 2012 Business Plan. Sacramento. April 2012.
- ———. 2013. Contribution of the High-Speed Rail Program to Reducing California's Greenhouse Gas Emission Levels. June 2013. www.hsr.ca.gov/docs/programs/green\_practices/ HSR\_Reducing\_CA\_GHG\_Emissions\_2013.pdf.
- ——. 2016a. Operations and Maintenance Cost Model Documentation, 2016 Business Plan: Technical Supporting Document. Sacramento. April 2016.
- ——. 2016b. 2016 Business Plan. Operations and Maintenance Cost Model Documentation.
- ——. 2017a. High-Speed Rail Operating and Maintenance Cost for Use in EIR/EIS Project-Level Analysis [Memorandum]. March 2017.
- ———. 2017b. Updated Environmental Methodology Guidelines for Regional Growth Estimates for Long-Term Employment and Population Increases Memorandum.
- ——. 2018. 2018 Business Plan, Ridership and Revenue Forecasting Technical Report. June 1, 2018. www.hsr.ca.gov/About/Business\_Plans/2018\_Business\_Plan.html.
- ———. 2019. Burbank to Los Angeles Project Section Community Impact Assessment. January 2019.
- California High-Speed Rail Authority and Federal Railroad Administration (Authority and FRA). 2005. Final Program Environmental Impact Report/Environmental Impact Statement (EIR/EIS) for the Proposed California High-Speed Train System. Volume 1, Report. Sacramento, CA, and Washington, D.C.: California High-Speed Rail Authority and U.S. Department of Transportation, Federal Railroad Administration. August 2005. www.hsr.ca.gov/docs/programs/eir-eis/Archives/statewide\_final\_EIR\_vol1titlepg\_archive.pdf (accessed September 2016).
- ——. 2014. Final Fresno to Bakersfield High-Speed Rail (HSR) Program Environmental Impact Report/Environmental Impact Statement (EIR/EIS). Sacramento and Washington, D.C. May 2014.







### **Section 3.19: Cumulative Impacts**

- Association of California Water Agencies. 2016. *President Signs WIIN Act.* www.acwa.com/news/infrastructure/president-signs-wiin-act (accessed May 31, 2017).
- Burbank Water and Power. 2016. 2015 Burbank Urban Water Management Plan. June 2016. https://www.burbankwaterandpower.com/images/water/downloads/2015\_UWMP\_Final\_0 6-24-2016.pdf (accessed December 15, 2016).
- California Air Resources Board. 2016. *California Greenhouse Gas Emission Inventory* 2016 *Edition*. June 2016. www.arb.ca.gov/cc/inventory/data/data.htm.
- ——. 2017. California's 2017 Climate Change Scoping Plan Update: The Strategy for Achieving California's 2030 Greenhouse Gas Target. https://www.arb.ca.gov/cc/scopingplan/scoping\_plan\_2017.pdf (accessed June 2018).
- California Department of Resources Recycling and Recovery (CalRecycle). 2012. Local Government Assistance Library Construction and Demolition Diversion Informational Guide.
- ——. 2016. "Listing of Solid Waste Facilities and Disposal Sites Under Enforcement Orders." Sacramento, CA. www.calrecycle.ca.gov/SwFacilities/Enforcement/Orders/default.aspx (accessed February 1, 2016).
- California Department of Transportation (Caltrans). 2011. *Volume 4 Standard Environmental Reference Handbook, Community Impact Assessment*. October 2011. www.dot.ca.gov/ser/vol4/downloads/vol4 entire.pdf (accessed September 7, 2016).
- ——. 2016. *Guidance for Preparers of Cumulative Impact Analysis*. www.dot.ca.gov/ser/cumulative\_guidance/approach.htm.
- California Department of Transportation (Caltrans) and the California Economic Forecast. 2013. California County-Level Economic Forecast 2013–2040. Sacramento. October 2013.
- California Department of Water Resources (DWR). 2004a. Coastal Plain of Los Angeles Groundwater Basin, Central Subbasin. www.water.ca.gov/groundwater/bulletin118/basindescriptions/4-11.04.pdf (accessed September 27, 2016).
- ——. 2004b. San Fernando Valley Groundwater Basin. www.water.ca.gov/groundwater/bulletin118/basindescriptions/4-12.pdf (accessed September 27, 2016).
- ———. 2009. Water Conservation Act of 2009 (Senate Bill SB X7-7). https://water.ca.gov/Programs/Water-Use-And-Efficiency/SB-X7-7.
- California's Drought Information Clearinghouse. 2017. *Drought Update: Monday January 9, 2017*. http://drought.ca.gov/pdf/archive/DroughtUpdate(01-09-17).pdf.
- California Employment Development Department. 2017. Preliminary data, not seasonally adjusted. www.labormarketinfo.edd.ca.gov/msa/lalb.html (accessed November 2017).
- California Energy Commission (CEC). 2015. California Energy Demand 2014–2024 Revised Forecast, Volume 1: Statewide Electricity Demand. September 2015.
- ——. 2016a. Transportation Energy Demand Forecast, 2016–2026. February 26, 2016. http://docketpublic.energy.ca.gov/PublicDocuments/15-IEPR-10/TN210539\_20160226 T101946\_Transportation\_Energy\_Demand\_Forecast\_20162026.pdf (accessed January 6, 2017).
- ——. 2016b. Tracking Progress Statewide Energy Demand. April 2016. www.energy.ca.gov/renewables/tracking\_progress/ (accessed November 30, 2016).
- ——. 2016c. 2015 Total Electricity System Power. July 2016. www.energy.ca.gov/almanac/electricity\_data/total\_system\_power.html (accessed November 30, 2016)



- 2016d. 2015 Electricity Consumption by County. http://ecdms.energy.ca.gov/ elecbycounty.aspx (accessed January 4, 2016). California High-Speed Rail Authority (Authority). 2011. Technical Memorandum 300.02, CHSTP Planning Stage Electromagnetic Compatibility Program Plan, Revision 0. Prepared by Parsons Brinckerhoff. August 15, 2011. -. 2012. Technical Memorandum 300.07, EIR/EIS Assessment of HSR Alignment EMF Footprint. -. 2016. Sustainability Policy. POLI-PLAN-03. July 29, 2016. https://www.hsr.ca.gov/docs/ programs/green practices/sustainability/Sustainability signed policy.pdf (accessed January 13, 2017). -. 2017. Public Utilities and Energy for Palmdale to Burbank Project Section. October 2017. —. 2019a. Burbank to Los Angeles Project Section: Community Impact Assessment. January 2019. 2019b. Burbank to Los Angeles Project Section Historic Architectural Survey Report. March 2019. 2019c. Burbank to Los Angeles Project Section Hydrology and Water Resources Technical Report. May 2019. California High-Speed Rail Authority and Federal Railroad Administration (Authority and FRA). 2005. Final Program Environmental Impact Report/Environmental Impact Statement (EIR/EIS) for the Proposed California High-Speed Train System. Volume 1, Report. Sacramento, CA, and Washington, D.C.: California High-Speed Rail Authority and U.S. Department of Transportation, Federal Railroad Administration. August 2005. 2017. Burbank to Los Angeles Project Section Archaeological Survey Report. August
- ———. 2017. Burbank to Los Angeles Project Section Archaeological Survey Report. August 2017.
- ——. 2019a. Burbank to Los Angeles Project Section Community Impact Assessment. January 2019.
- ——. 2019b. Burbank to Los Angeles Project Section Noise and Vibration Technical Report.
- California Independent System Operator. 2016. Summer Loads and Resources Assessment. www.caiso.com/Documents/2016SummerAssessment.pdf (accessed January 4, 2017).
- California Waterfix. 2017. Fixing California's Water System. https://www.californiawaterfix.com/.
- City of Burbank. 1997. Burbank2035 General Plan. Updated 2013.
- City of Glendale. 1996. City of Glendale General Plan.
- City of Glendale Water and Power. 2016. 2015 Urban Water Management Plan. April 2016. www.glendaleca.gov/home/showdocument?id=29585 (accessed December 15, 2016).
- City of Los Angeles. 2001. City of Los Angeles General Plan.
- City of Los Angeles and California Department of Transportation (Caltrans). 2011. North Spring Street Viaduct Widening and Rehabilitation Project Revised Final Environmental Impact Report/Finding of No Significant Impact with Environmental Assessment and Programmatic Section 4(f) Evaluation. June 2011.
- City of Los Angeles and U.S. Army Corps of Engineers. 2007. Los Angeles River Revitalization Master Plan Programmatic Environmental Impact Report/Environmental Impact Statement.
- City of Los Angeles Department of Public Works and Bureau of Engineering and U.S. Army Corps of Engineers (City of Los Angeles and USACE). 2007. *Programmatic*



- Environmental Impact Report/Programmatic Environmental Impact Statement for the Los Angeles River Revitalization Master Plan. April 2007.
- Council on Environmental Quality (CEQ). 1997. Considering Cumulative Effects under the National Environmental Policy Act. January 1997. Sacramento, CA.
- Electric Power Group. 2004. *California's Electricity Generation and Transmission Interconnection Needs under Alternative Scenarios.* www.electricpowergroup.com/Downloads/pFinalCAElecGenTransNeeds11-17T3.pdf.
- Federal Railroad Administration (FRA). 1999. *Procedures for Considering Environmental Impacts. Federal Register,* Vol. 64, No. 101, 28545–28556. May 26, 1999.
- ——. 2012. *High-Speed Ground Transportation Noise and Vibration Impact Assessment.* October 2012. Washington, D.C.: U.S. Department of Transportation.
- Galvin Preservation Associates, Inc. 2009. *City of Burbank Citywide Historic Context Report*. Report prepared for the Burbank Heritage Commission and the City of Burbank Planning Division. September 2009. pp. 10, 15, 19, 21, 33, 43, 57, 60, 90–91, 104, 132–133, 135–136, 160.
- Historic Resources Group. 2016. *Central City North Community Plan Area Historic Resources Survey Report*. Report prepared for the City of Los Angeles Department of City Planning, Office of Historic Resources. May 2016. p. 6–7, 10–11, 13–14, 49–51.
- Los Angeles County. 2015. County of Los Angeles General Plan.
- Los Angeles Department of Water and Power. 2016. 2015 Urban Water Management Plan.
- National Drought Mitigation Center, The. 2017. *U.S. Drought Monitor: California*. http://droughtmonitor.unl.edu/Home/StateDroughtMonitor.aspx?CA.
- Prosser, Daniel. 2016. Los Angeles Citywide Historic Context Statement: Spanish Colonial Revival and Mexican Era Settlement, 1781-1849. Report prepared for the City of Los Angeles Department of City Planning, Office of Historic Resources. February 2016. pp. 15, 28–30.
- Public Policy Institute of California. 2016. California's Future: Population. www.ppic.org/content/pubs/report/R 116HJ3R.pdf (accessed May 17, 2017).
- South Coast Air Quality Management District (SCAQMD). 2016. Final 2016 Air Quality Management Plan. March 2017. www.aqmd.gov/docs/default-source/clean-air-plans/air-quality-management-plans/2016-air-quality-management-plan/final-2016-aqmp/final2016agmp.pdf?sfvrsn=15 (accessed August 2017).
- Southern California Association of Governments (SCAG). 2016a. 2016b. 2016–2040 Regional Transportation Plan/Sustainable Communities Strategy. Adopted April 2016. http://scagrtpscs.net/Pages/FINAL2016RTPSCS.aspx (accessed June 2016).
- ——. 2016b. Final 2016-2040 Regional Transportation Plan/Sustainable Communities Strategy. Appendix: Demographics & Growth Forecast. April 2016. http://scagrtpscs.net/ Documents/2016/final/f2016RTPSCS\_DemographicsGrowthForecast.pdf (accessed August 2016).
- U.S. Census Bureau. 2010a. American Community Survey.
- ——. 2010b. Table DP-1. www.census.gov/ (accessed March 2015).
- U.S. Energy Information Administration. 2016. California Energy Profile.

# Chapter 4: Section 4(f) and Section 6(f) Evaluations

California Department of Transportation (Caltrans). 2014. *California Manual on Uniform Traffic Control Devices*. www.dot.ca.gov/trafficops/camutcd/docs/CAMUTCD2014\_rev1.pdf (accessed April 2017).



California High-Speed Rail Authority (Authority). 2017a. Burbank to Los Angeles Project Section Archaeological Survey Report. 2017b. Burbank to Los Angeles Project Section Findings of Effect (FOE). 2017c. Burbank to Los Angeles Project Section Historic Architectural Survey Report (HASR). California High-Speed Rail Authority and Federal Railroad Administration (Authority and FRA). 2005. Final Program Environmental Impact Report/Environmental Impact Statement (EIR/EIS) for the Proposed California High-Speed Train System. Volume 1, Report. Sacramento, CA, and Washington, D.C.: California High-Speed Rail Authority and U.S. Department of Transportation, Federal Railroad Administration. August 2005. www.hsr.ca.gov/docs/programs/eir-eis/Archives/statewide\_final\_EIR\_vol1titlepg\_ archive.pdf (accessed September 2016). City of Burbank. 2009. City of Burbank Bicycle Master Plan. December 2009. http://burbankca.gov/home/showdocument?id=5371 (accessed May 2017). City of Glendale. 2012. City of Glendale Bicycle Transportation Plan. September 2012. www.glendaleca.gov/home/showdocument?id=19862 (accessed May 2017). City of Los Angeles Department of Public Works, Bureau of Engineering. 2007. Los Angeles River Revitalization Master Plan. April 2007. http://boe.lacity.org/lariverrmp/ CommunityOutreach/pdf/02Chapter1-Inspiration42407.pdf (accessed July 2016). ESRI. 2017. World Imagery. http://goto.arcgisonline.com/maps/World Imagery (accessed April 2017). Los Angeles County GIS Data Portal. 2016. Assessor Parcels - 2015 Tax Roll. egis3.lacounty.gov/dataportal/2016/04/06/assessor-parcels-2015-tax-roll/ (accessed April Microsoft. 2017. Bing Maps Aerial. www.bing.com/maps (accessed April 2017). Chapter 5: Environmental Justice Microsoft. 2017. Bing Maps Aerial. 2014. www.bing.com/maps (accessed April 2017) California Department of Transportation. 2017. California Manual on Uniform Traffic Control Devices. April 7, 2017. www.dot.ca.gov/trafficops/camutcd/ (accessed April 2017). California High Speed Rail Authority (Authority). 2012a. Title VI Program Plan. February 2012. www.hsr.ca.gov/docs/programs/title VI/CHSRA%20Title%20VI%20Program%20Final%2 06-21-12.pdf (accessed March 2017). —. 2012b. Limited English Proficiency Plan. April 2012. www.hsr.ca.gov/docs/programs/ title VI/CHSRA%20LEP%20Plan%20Final.pdf (accessed March 2017). 2012c. Small and Disadvantaged Business Enterprise Policy (Policy Directive Number POLI-SB-01). August 20, 2012. www.hsr.ca.gov/docs/programs/small business/ SmallandDisadvantagedBusinessEnterprisePolicy.pdf (accessed January 2017). 2012d. Environmental Justice Policy. August 2012. www.hsr.ca.gov/docs/programs/ title VI/EJ%20Policy%208-20-12%202.pdf (accessed April 2017). 2012e. Community Benefits Policy (Policy Directive Number POLI-SB-05). December 7,

2012. www.hsr.ca.gov/docs/brdmeetings/2012/December/brdmtg1212 bot3.pdf

. 2012f. Final Bay Area to Central Valley High-Speed Train (HST) Partially Revised

2013. Community Benefits Agreement, California High-Speed Rail Authority and the State Building & Construction Trades Council of California and the Signatory Craft Councils

(accessed March, 2017).

Program Environmental Impact Report (EIR).



- and Local Unions. August 2013. www.hsr.ca.gov/docs/programs/construction/HSR13 06 Community Benefits Agreement Executed.pdf (accessed January 25, 2017). 2017. Project Environmental Impact Report/Environmental Impact Statement: Environmental Methodology Guidelines, Version 5.09. June 2017. 2019. Burbank to Los Angeles Project Section Community Impact Assessment. January 2019. California High-Speed Rail Authority and Federal Railroad Administration (Authority and FRA). 2005. Final Program Environmental Impact Report/Environmental Impact Statement (EIR/EIS) for the Proposed California High-Speed Train System. Volume 1, Report. Sacramento, CA, and Washington, D.C.: California High-Speed Rail Authority and U.S. Department of Transportation, Federal Railroad Administration. August 2005. www.hsr.ca.gov/docs/programs/eir-eis/Archives/statewide final EIR vol1titlepg archive.pdf (accessed September 2016). Council on Environmental Quality. 1997. Environmental Justice, Guidance Under the National Environmental Policy Act (NEPA). December 10, 1997. https://www.epa.gov/sites/ production/files/2015-02/documents/ej\_guidance\_nepa\_ceq1297.pdf (accessed April 2017). Los Angeles County Geographical Information System (GIS). 2016. Data Portal. Countywide GIS National Geographic. 2016. GIS basemap information. Southern California Association of Governments (SCAG). 2012. Data Portal. GIS 2012 Los Angeles County Land Use Data. 2016. Final 2016 Regional Transportation Plan/Sustainable Communities Strategy (RT/SCS). http://scagrtpscs.net/Pages/FINAL2016RTPSCS.aspx (accessed April 2016). U.S. Census Bureau. 1978. Office of Management and Budget. Statistical Policy Directive 14, Definition of Poverty for Statistical Purposes. May 1978. www.census.gov/hhes/povmeas/ methodology/ombdir14.html (accessed April 2017). 2000a. 2000 Census Data. www.census.gov/ (accessed December 2016). -. 2000b. Public Law 94-171. Census Redistricting Data. www.census.gov/rdo/data/ redistricting data.html (accessed December 2016). —. 2010. 2010 Census Data. www.census.gov/ (accessed November 2016). —. 2010–2014. 2010-2014 American Community 5-Year Survey. www.census.gov/ (accessed November 2016). —. 2014. Poverty Thresholds 2013. www.census.gov/ (accessed June 7, 2016). U.S. Department of Health and Human Services. 2014. Poverty Guidelines 2014. December 2014. Institute for Research on Poverty, www.irp.wisc.edu/faqs/faq1.htm#quidelines (accessed April 2017). —. 2017. What are Poverty Thresholds and Poverty Guidelines? Institute for Research on Poverty. www.irp.wisc.edu/faqs/faq1.htm (accessed April 2017).
- U.S. Department of Transportation (USDOT). 2012. Departmental Order 5610.2(a) Actions to Address Environmental Justice in Minority Populations and Low-Income Populations. www.fhwa.dot.gov/environment/environmental\_justice/ej\_at\_dot/orders/order\_56102a/dot 56102a.pdf (accessed May 2017).
- U.S. Department of Transportation and Federal Highway Administration (USDOT and FRA)

  Departmental Order 5610(a) Procedures for Considering Environmental Impacts
  (64 Federal Register 28556). https://www.fra.dot.gov/eLib/details/L02561 (accessed April 2017).



# **Chapter 6: Project Costs and Operations**

- California High-Speed Rail Authority (Authority). 2016a. *Ridership and Revenue Forecasting*. 2016 Business Plan: Technical Supporting Document. Sacramento, CA and Washington, D.C. April 8, 2016. www.hsr.ca.gov/docs/about/business\_plans/2016\_Business\_Plan\_Ridersihp\_Revenue\_Forecast.pdf (accessed April 8, 2017).
- ——. 2016b. Capital Cost Basis of Estimate Report. 2016 Business Plan: Technical Supporting Document. Sacramento, CA and Washington, D.C. April 2016. www.hsr.ca.gov/docs/ about/business\_plans/DRAFT\_2016\_Business\_Plan\_Basis\_of\_Estimate.pdf (accessed April 8, 2017).
- ———. 2016c. 2016 Business Plan. Sacramento, CA and Washington, D.C. May 1, 2016. www.hsr.ca.gov/docs/about/business\_plans/2016\_BusinessPlan.pdf (accessed April 8, 2017).
- ———. 2016d. Operations and Maintenance Cost Model Documentation. 2016 Business Plan: Technical Supporting Document. Sacramento, CA and Washington, D.C. www.hsr.ca.gov/docs/about/business\_plans/2016\_Business\_Plan\_Operations\_and\_ Maintenance\_Cost\_Model.pdf (accessed April 8, 2017).
- ——. 2017. High-Speed Rail Operating and Maintenance Cost for Use in EIR/EIS Project-Level Analysis. Memorandum from Matt Henley, Travel Demand Forecasting Manager. February 6, 2017.
- California High-Speed Rail Authority and Federal Railroad Administration (Authority and FRA). 2018. Burbank to Los Angeles Project Section Preliminary Engineering for Project Definition (PEPD) Record Set Capital Cost Estimate Report.
- U.S. Department of Transportation. 2015. "Buy America." *U.S. Department of Transportation*. Last modified March 4, 2015. www.transportation.gov/highlights/buyamerica (accessed April 8, 2017).

# **Chapter 7: Other CEQA/NEPA Considerations**

This section contained no references.

### **Chapter 8: Preferred Alternative and Station Site(s)**

- California High-Speed Rail Authority (Authority). 2007. Draft Los Angeles to Palmdale Project EIR/EIS: Scoping Report. June 2007.
- ——. 2010. Preliminary Alternatives Analysis Report for the Palmdale to Los Angeles Section. July 2010.
- ——. 2011. Supplemental Alternatives Analysis Report for the Palmdale to Los Angeles Subsection. March 2011.
- ——. 2014a. Supplemental Alternatives Analysis Report for the Palmdale to Los Angeles Section. May 2014.
- ——. 2014b. Burbank to Los Angeles Section: 2014 Scoping Report. November 2014.
- ——. 2014c. Notice of Preparation. July 2014.
- ———. 2016a. Supplemental Alternatives Analysis for the Burbank to Los Angeles Project Section. April 2016.
- ——. 2016b. Supplemental Alternatives Analysis for the Palmdale to Burbank Project Section. April 2016.
- California High-Speed Rail Authority and Federal Railroad Administration (Authority and FRA). 2005. Final Program Environmental Impact Report/Environmental Impact Statement (EIR/EIS) for the Proposed California High-Speed Train System. Volume 1, Report.

2019.



- Sacramento, CA, and Washington, D.C.: California High-Speed Rail Authority and U.S. Department of Transportation, Federal Railroad Administration. August 2005. www.hsr.ca.gov/docs/programs/eir-eis/Archives/statewide\_final\_EIR\_vol1titlepg\_archive.pdf (accessed September 2016).
- ——. 2018. Burbank to Los Angeles Project Section Preliminary Engineering for Project Definition (PEPD) Record Set Capital Cost Estimate Report.
- Federal Railroad Administration (FRA). 2014. Notice of Intent. July 2014.
- Federal Railroad Administration, U.S. Army Corps of Engineers, and U.S. Environmental Protection Agency (FRA et al.). 2010. NEPA/Section 404/Section 408 Integration Process memorandum of understanding with USACE and the U.S. Environmental Protection Agency. November 2010. https://www.hsr.ca.gov/docs/programs/eir\_memos/Proj\_Guidelines\_NEPA404\_408MOU.pdf.
- Los Angeles County Metropolitan Transportation Authority (Metro). 2019. Link Union Station Project Draft Environmental Impact Report/Environmental Impact Statement.

# **Chapter 9: Public and Agency Involvement**

California High-Speed Rail Authority (Authority). 2007. Draft Los Angeles to Palmdale Project EIR/EIS: Scoping Report. June 2007. www.hsr.ca.gov/docs/programs/statewide\_rail/proj\_sections/Palmdale\_LA/Palmdale\_to\_LA\_Draft\_Scoping\_Report\_7\_8\_09.pdf.

— . 2014. Burbank to Los Angeles Section: 2014 Scoping Report. November 2014. www.hsr.ca.gov/docs/programs/statewide\_rail/proj\_sections/Burbank\_LA/burbank\_LA\_2014\_Scoping\_Report\_12022014.pdf.

— . 2016. Burbank to Los Angeles Project Section Supplemental Alternatives Analysis. April 2016. www.hsr.ca.gov/docs/brdmeetings/2016/brdmtg\_041216\_Item8\_ATTACHMENT\_Burbank\_to\_LA\_Supplemental\_Alternatives\_Analysis.pdf (accessed May 9, 2017).

— . 2017. Burbank Airport Station Platform Configuration Options Memorandum.

-. 2019. Burbank to Los Angeles Project Section Community Impact Assessment. January