

Fresno - Bakersfield (2014 June+) - RECORD #336 DETAIL

Status : Action Pending Record Date : 1/16/2018

Response Requested :

Local Agency Affiliation Type: Interest As: Local Agency Submission Date : 1/16/2018 Submission Method: Project Email First Name : Christine Last Name : Wilson Professional Title : City Clerk Business/Organization: City of Shafter

Address: Apt./Suite No. :

City: Shafter State : CA Zip Code : 93263 Telephone: 661-746-5000 Email: cwilson@shafter.com

Email Subscription :

Cell Phone : 661-746-5006

Add to Mailing List:

Stakeholder Comments/Issues:

Attn: Draft Supplemental EIR/EIS for the Fresno to Bakersfield Project Section

336 Pacific Avenue

California High-Speed Rail Authority 770 L Street, Suite 620 MS-1 Sacramento, CA 95814

Christine Wilson, CMC

City Clerk City of Shafter 336 Pacific Avenue Shafter, CA 93263

cwilson@shafter.com<mailto:cwilson@shafter.com>

661-746-5000 (Main) 661-746-5006 (Direct) 661-746-0607 (Fax)

Pursuing our Vision

Please note that email correspondence with the City of Shafter, along with attachments, may be subject to the $\widetilde{\text{California Public Records Act, and therefore may be subject to disclosure unless otherwise exempt.}$

EIR/EIS Comment: Yes Official Comment Period : Yes

336_CityofShafter_email_011618_Attachment.pdf (5 mb)



336 Pacific Avenue, Shafter, California 93263

Via Electronic Delivery and U.S. Mail: Fresno Bakersfield@hsr.ca.gov

January 16, 2018

Fresno to Bakersfield Project Section Draft Supplemental EIR/EIS Comment California High Speed Rail 770 L Street, Suite 620 MS-1 Sacramento, CA 95814

RE: Fresno to Bakersfield Project Section Draft Supplemental EIR/EIS Comment.

Dear Sir or Madam:

The City of Shafter ("City") is a strong, progressive community dedicated to its approximately 18,868 residents. As the proposed Fresno to Bakersfield portion of the California High Speed Rail runs directly through the core of the City, as well as impacts properties and citizens within City boundaries, the City has a strong interest in ensuring that all impacts of the High Speed Rail project are adequately analyzed and mitigated. Upon review of the Draft Supplemental EIR/EIS ("SEIR/EIS") for the Fresno to Bakersfield Section of the High Speed Rail, which analyzes the Fresno to Bakersfield Locally Generated Alternative ("F-B LGA"), the City submits the following comments.

The SEIR/EIS proposes inadequate mitigation measures.

The SEIR/EIS is required to describe feasible measures which could minimize significant adverse impacts. (CEQA Guidelines Section 15126.4(a).) California High Speed Rail Authority's ("Authority") discussion of mitigation measures fails to comply with CEQA in several respects.

L001-1

Mitigation measures must be fully enforceable through permit conditions, agreements, or other legally binding instruments, such as a Mitigation Monitoring and Reporting/Enforcement Plan. (CEQA Guidelines Section 15126.4(a)(2).) The SEIR/EIS identifies mitigation measures, which are included in the Mitigation Monitoring and Enforcement Plan ("MMEP") in Appendix 2-G, as amended. (Draft SEIR/EIS, pp. 2-1, 2-44.) However, the MMEP in Appendix 2-G does not contain the amendments and additional measures imposed to mitigate impacts of the F-B LGA Alternative. The MMEP must be amended to include the revised and additional measures so that the revised and additional measures are fully enforceable in compliance with CEQA.

L001-2

Some of the mitigation measures, as written, are not enforceable. For instance, the noise mitigation guidelines in N&V MM#3 on page 3.4-43 include a provision where the Authority will work with the communities to identify how the use and height of sound barriers would be determined using jointly developed performance criteria. Such criteria is not yet developed and impacts associated

City Manager (661) 746-5000 Fax (661) 746-0607

(661) 746-5001 Fax (661) 746-1002

Human Resources (661) 746-5003 Fax (661) 746-2645 Planning/Building/Engineering (661) 746-5002 Fax (661) 746-9125

January 16, 2018

Fresno to Bakersfield Project Section Draft Supplemental EIR/EIS Comment

L001-3

L001-2

L001-4

use of agricultural lands and facilities" (SO MM#4, Draft SEIR/EIS, p. 3.12-63), or "mak[ing] every effort to locate suitable replacement properties that are comparable to those currently occupied by these residents, including constructing suitable replacement facilities if necessary.' (SO MM#1, Draft SEIR/EIS, p. 3.12-64.)

with the development of barriers cannot be analyzed. N&V MM#4 (Draft SEIR/EIS, p. 3.4-44) depends on future technology, which is currently unknown. N&V MM#7 provides recommendations, but is not enforceable (such as recommending enclosing as many of the

activities within the facility as possible). (Draft SEIR/EIS, p. 3.4-45.) Biological Resources

measures BIO MM#57 and #64 fail for similar reasons, as consultation with other jurisdictions is required and the form of mitigation is not known. The Socioeconomic mitigation measures are also unenforceable as mitigation depends on the Authority "evaluat[ing] with property owner input

the effectiveness of providing overcrossings or undercrossings of the HSR track to allow continued

The formulation of mitigation measures should not be deferred until some future time. (CEQA

Guidelines Section 15126.4(a)(1)(B).) Further, if mitigation measures would cause one or more significant effects, in addition to those that would be caused by the proposed project, those effects

must be discussed in the environmental document. (CEQA Guidelines Section 15126.4(a)(1)(D).)

The Authority has improperly deferred mitigation for a number of impacts, making it impossible

for the City to determine whether the impacts, as described, will be properly mitigated, and whether

the eventually developed mitigation measures will cause any additional significant effects. Where

the Authority has acknowledged that mitigation measures may cause residual significant effects,

those effects are not disclosed as mandated by CEQA. For instance, N&V MM#3 acknowledges

that other solutions may result in higher numbers of residual impacts. The Authority fails to

analyze such residual impacts or identify when such impacts would occur. BIO MM#66 on page 3.7-93 states that the FRA and HSR Authority will conduct habitat suitability determinations for

the Buena Vista Lake Shrew (BVLS) after project approval. Since the USFWS 2017 Biological

Opinion for the Project does not address the BVLS south of Shafter (see BVLS discussion below), the proposed mitigation violates CEQA by addressing potential significant impacts after project

L001-5

L001-6

L001-7

L001-8

The Authority has failed to impose all feasible mitigation measures to reduce impacts related to traffic, safety, aesthetics, and land use, particularly in regards to road closures in the City of Shafter related to the proposed F-B LGA Alternative. For example, the Beech Avenue/Los Angeles Avenue connection at Santa Fe Way/State Route 43 could remain open with an underpass for the HST (elevated at that location) and the BNSF crossing remaining at grade.

The SEIR/EIS fails to adequately analyze project impacts.

In evaluating the significance of the environmental effects of the HSR project, the Authority, as lead agency, has an obligation to consider direct physical changes in the environment which may be caused by the project, as well as reasonably foreseeable indirect physical changes in the environment which may be caused by the project. (CEQA Guidelines Section 15064(d).) Here, the SEIR/EIS provides that because the Fresno to Bakersfield Final EIR/EIS did not analyze the May 2014 Project as a discrete subsection of the Fresno to Bakersfield Project, it does not provide conclusions using intensity thresholds for the May 2014 Project (as it did for the Allensworth Bypass, for example). Therefore, intensity thresholds are not used to analyze impacts for the F-B

October 2019

California High-Speed Rail Authority



January 16, 2018
Fresno to Bakersfield Project Section Draft Supplemental EIR/EIS Comment
Page 3

L001-8

LGA, but the project's potential impacts are discussed in terms of context, intensity, and duration to provide an "apples-to-apples" comparison with the May 2014 Project. (See Draft SEIR/EIS, pp. 3.1-6, 3.9-4, 3.16-6.) The F-B LGA, however, is a discrete subsection of the Fresno to Bakersfield Project, like the Allensworth Bypass, and therefore should include a comparison to intensity thresholds to analyze impacts in addition to the current discussion as compares to the May 2014 Project. Such an evaluation would better inform the public as to potential impacts, particularly in the areas of aesthetics and geology, where technical studies were not updated from the prior May 2014 Project. To adequately identify and address impacts associated with the proposed F-B LGA, such studies should be updated to address this specific project.

Additionally, an EIR must be prepared with a sufficient degree of analysis to provide decision-makers with the information needed to make an intelligent judgment concerning a project's environmental impacts. (CEQA Guidelines Section 15151.) To that end, an EIR should provide a reasonable, good faith disclosure and analysis of the project's environmental impacts. (Laurel Heights Improvement Ass'n v. Regents of Univ. of Cal. (1988) 47 Cal.3d 376, 392.) The Authority has failed to provide a reasonable disclosure of the F-B LGA Alternative's environmental impacts. As such, the Authority cannot make an informed, intelligent judgment on the project's environmental impacts.

L001-9

For example, in Volume III, Alignment Plans, of the Draft Supplemental EIR/EIS ("SEIR/EIS"), from STA 6465 to STA 6513+94 (TT-D1022 to TT D1024), the Project will traverse through the northern portion of the City of Shafter's adopted Gossamer Grove Specific Plan and displace approximately 400 planned homes, two parks, and a school. The adopted Land Use Plan for Gossamer Grove is attached. Even more remarkable is the fact that the SEIR/EIS fails to identify or recognize that the Project will have significant aesthetic, noise, and circulation impacts on both existing and planned Gossamer Grove development. No sound barriers are proposed for the F-B LGA alignment through Gossamer Grove. The southern portion of Gossamer Grove Specific Plan is already developed with approximately 400 single family residential lots and a park. An additional 524 additional residential lots and a park have been approved for development. The approved and recorded tract maps for Gossamer Grove are as follows:

```
T 6762 – 149 buildable Lots: Ph 1 & Ph 2
T 6773 – 76 Buildable Lots
T 6982 – 87 Buildable Lots
T 6983 – 81 Buildable Lots
T 7115 – 93 Buildable Lots
TT 7314 – 153 Buildable Lots
TT 7315 – 78 Buildable Lots
TT 7319 – 207 Buildable Lots
Total = 924 Buildable Lots
```

The displacement of approximately 400 homes in the Gossamer Grove Specific Plan will also have a significant impact on Shafter's adopted 2015-2023 Housing Element. The City is responsible for meeting its identified housing needs under the adopted General Plan Element. As well, the removal of parks and a planned school will have a significant impact on the City's ability to meets its General Plan policies for such community goals and requirements.

January 16, 2018 Fresno to Bakersfield Project Section Draft Supplemental EIR/EIS Comment Page 4

L001-10

For biological impacts, Figure 3.7-8 (page 3.7-41) of the SEIR/EIS identifies the federally listed Buena Vista Lake Ornate Shrew (BVLS) as located on the City of Bakersfield's Kern Fan Water Recharge property within the Kern River Corridor (Figure 3.7-12, page 3.7-71). The City of Bakersfield acknowledges its adoption of a BVLS Habitat Management Plan for the Kern Fan Water Recharge property in the attached March 25, 2013 letter. The Final Rule for listing BVLS Critical Habitat (attached) also recognizes Bakersfield's adopted BVLS Habitat Management Plan (78 FR 39836, 39856, 39857). However, the SEIR/EIS fails to identify the BVLS Habitat Management Plan or the Project's potential significant impacts to the BVLS and BVLS Habitat Management Plan.

The SEIR/EIS states on page 3.7-92 that the BVLS was not considered in the USFWS 2014 Biological Opinion for the Project, but a new Biological Opinion was issued in 2017. However, the SEIR/EIS states on page 2-2 that the new USFWS 2017 Biological Opinion only addresses the BVLS to Poplar Avenue in Kern County. That is, the USFWS 2017 Biological Opinion does not address the BVLS south of Shafter. Both the F-B LGA and May 2014 Project traverse the Kern River Corridor south of Shafter. Thus, analysis of the Project's potential significant impacts on the BVLS are deficient and violate CEQA. In addition, the SEIR/EIS and Fresno to Bakersfield Final EIR/EIS do not identify the City of Bakersfield's BVLS Habitat Management Plan or analyze the potential significant effects of the Project on the BVLS and Bakersfield's adopted BVLS Habitat Management Plan.

It should be noted that the identified USFWS 2017 Biological Opinion is not available to the public online, e.g. the USFWS's webpage. The USFWS 2017 Biological Opinion is not provided in Appendix 3.7-A (Special-Status Species and Observed Habitats) or Appendix 3.7-B (Comparison of Impacts on Biological Resources by Alternative) of the SEIR/EIS. As referenced on page 2-2 of the Draft SEIR/EIS (USFWS 2017a), the USFWS 2017 Biological Opinion is not correctly cited in Chapter 12 (page 12-12) of the SEIR/EIS. The item listed for 2017a on page 12-12 is as follows:

2017a. Online Threatened and Endangered Species Lists. Sacramento Fish and Wildlife Office, Sacramento, California. Records search executed February 23, 2017.

Without the above information, the Project's potential significant impacts to the BVLS cannot be adequately considered or analyzed by decision makers and the public. To accomplish that goal and meet the requirements of CEQA, the information identified above needs to be provided and recirculated in the SEIR/FIS.

L001-11

Additionally, the F-B LGA provides several underpasses for Shafter's existing and adopted planned road ways but fails to provide underpasses for Shafter's West Beltway Freeway and North Beltway Freeway where their adopted alignments are traversed by the F-B LGA (Shafter Circulation Plan attached). The Freeways are designated for 210 feet of public right-of-way. The F-B LGA, as proposed, will prohibit the City of Shafter from implementing its adopted Circulation Plan. Therefore, unless the Authority constructs the underpasses prior to constructing the F-B LGA, the Project will prohibit the City of Shafter from adding capacity, reducing congestion, reducing air pollution, and reducing greenhouse gas emissions from the land use planned and adopted under Shafter's General Plan (attached). The F-B LGA provides an underpass for Verdugo Lane but only at 39' – 10½" in width. Verdugo Lane is designated as an Arterial (see attached Circulation Plan) and requires 110° wide public right-of-way. Moreover, the F-B LGA is

January 16, 2018 Fresno to Bakersfield Project Section Draft Supplemental EIR/EIS Comment Page 5

L001-11

displacing two arterials at the same location (see attached Circulation Plan). Thus, providing an arterial wide underpass for Verdugo Lane is not only important but necessary under Shafter's General Plan.

L001-12

The Authority is proposing a Maintenance of Infrastructure Facility (MOIF) on the eastside of State Route 43/BNSF, just north of Fresno Avenue. The Shafter General Plan designates single family residential land use adjacent to the east and west sides of the MOIF (see attached Shafter Land Use Plan). The MOIF is a large, intensive industrial land use that will have significant noise, aesthetic, lighting, hours of operation, air quality, and project related traffic environmental impacts. The subject MOIF was not proposed in the May 2014 Project. The SEIR/EIS does not identify Shafter's adjacent adopted residential land use or analyze the potential significant impacts of the MOIF on residential land use. Since the SEIR/EIS fails to identify Shafter's adopted residential land use adjacent to and near the MOIF, the traffic analysis for the Project fails to adequately identify and analyze the significant transportation impacts in the City of Shafter.

The Authority's analysis of cumulative impacts is incomplete, particularly regarding impacts associated with consistency with the City's General and Specific Plans and impacts to the community within the City of Shafter. As discussed above, the SEIR/EIS fails to fully account for the Gossamer Grove Specific Plan and, therefore, the Project's impacts on the Specific Plan. Similarly, the Draft Supplemental EIR/EIS ("SEIR/EIS") fails to identify the adopted Shafter residential land use adjacent to the MOIF north of Fresno Avenue. The MOIF is a new project that was not considered under the May 2014 Project and its impact to the adjacent residential land use will be substantial and significant. These examples illustrate that no cumulative analysis can be completed until the information is provided and recirculated in the Draft Supplemental EIR/EIS ("SEIR/EIS")

L001-13

For induced population growth, the SEIR/EIS states on page 3.18-18 that the "anticipated densification pattern projected to occur in the vicinity of HSR stations, including the F Street Station, would help reduce land use consumption as the population grows and support opportunities for transit-oriented development, which could reduce greenhouse gas emissions related to transportation." CHSRA has no local land use authority to require or implement such "anticipated densification" for any Project station location. As such, the transportation, air quality, greenhouse gas emissions, land use, water supply issues, housing, utilities, and public services significant impacts that will result from the unplanned induced growth could not be mitigated for the Project.

The Authority's discussion of growth inducing impacts also does not adequately analyze impacts associated with increased population growth in Kern County. The SEIR/EIS states that the HSR project induced growth would be 45,978 people in Kern County, which adjusts the 2035 population projection to 1,575,911 people. (Draft SEIR/EIS, p. 3.18-17.) The project induced growth exceeds current projections for Kern County, which is estimated at 1,302,000 persons by 2035, a 3.5 percent growth inducement. While acknowledging the increase in population, the SEIR/EIS concludes that the F-B LGA, like the May 2014 Project, will not induce substantial population growth beyond that already projected for the region and Kern County. (Id.) Increases in population may, however, tax existing community service facilities, or require the construction of new community service facilities, which may result in additional impacts. It cannot be assumed that

January 16, 2018

Fresno to Bakersfield Project Section Draft Supplemental EIR/EIS Comment

L001-13

SEIR/EIS concludes that the F-B LGA, like the May 2014 Project, will not induce substantial population growth beyond that already projected for the region and Kern County. (Id.) Increases in population may, however, tax existing community service facilities, or require the construction of new community service facilities, which may result in additional impacts. It cannot be assumed that growth in an area is of little significance to the environment. (CEQA Guidelines Section 15126.2(d).) The increase of nearly 46,000 people could impact transportation, air quality and GHG emissions, land use, water supply issues, housing, and utilities as well as public services within the City of Shafter. These potential impacts must be analyzed in regards to growth inducing impacts.

We appreciate the opportunity to comment on the SEIR/EIS for the F-B LGA and trust that the Authority will address the above comments. Please contact me should you have any questions or require additional information.

Sincerely

M Kott Hurlb Scott Hurlbert City Manager

Enclosures

- 1. City of Shafter adopted Gossamer Grove Specific Plan Figure 3-1 Land Use Plan.
- City of Bakersfield March 25, 2013 Letter to USFWS for Proposed BVLS Critical Habitat Designation.
- 3. Federal Register, USFWS Final Rule for BVLS Critical Habitat Designation July 2, 2013.
- 4. City of Shafter adopted 2005 General Plan Figure 3-1 Circulation Plan.
- 5. City of Shafter adopted 2005 General Plan Figure 2-1 Land Use Plan.







WATER RESOURCES DEPARTMENT
Art R. Chianello, P.E. • Water Resources Manager

March 25, 2013

VIA ELECTRONIC DELIVERY AND U.S. MAIL

Public Comments Processing Attention: No. FWS-R8-ES-2009-0062 Division of Policy and Directives Management U.S. Fish and Wildlife Service 4401 N. Fairfax Drive, MS 2042-PDM Arlington, VA 22203

> Re: Additional Comments of the City of Bakersfield to Proposed Rule, Revision and Reopening of Comment Period for the Critical Habitat Designation for Buena Vista Lake Shrew and Designation of Critical Habitat

Dear U.S. Fish and Wildlife Service ("USFWS"):

The City of Bakersfield ("City" or "Bakersfield") provides the following additional comments in response to the USFWS's March 5, 2013 reopening of the comment period for the revised proposal to designate critical habitat for the Buena Vista Lake Shrew ("BVLS") under the Endangered Species Act of 1973, as amended, published in the Federal Register on July 10, 2012 (77 FR 40706).

Through these comments the City refers to and incorporates herein its November 17, 2010, June 27, 2011 and September 10, 2012 comments regarding the proposed critical habitat designation, as well as all other correspondence and communications with USFWS regarding critical habitat for the BVLS.

As indicated in the City's prior comments, approximately 2,682 acres of the area currently proposed as critical habitat lies within Bakersfield's boundaries. That land, identified in the proposed rule as the Kern Fan Water Recharge (Unit 3) Site, is primarily used as a groundwater recharge and regulating facility within the City's 2800 Acre Recharge Facility (*2800 Acres*).

The City submits these additional comments to again express its strong support and encouragement for the exclusion of the Kern Fan Water Recharge (Unit 3) Site from critical habitat designation for the BVLS. As explained in prior comments, the City's enhanced Habitat Management Plan ("HMP") for the BVLS can and will provide

Water Resources Department • 1000 Buena Vista Road • Bakersfield • California 93311 (661) 326-3715 • Fax (661) 852-2127 • E-Mail: water@bakersfieldcity.us

U.S. Fish and Wildlife Service March 25, 2013 Page 2

significantly greater conservation benefits for the species than critical habitat designation. The City's enhanced HMP is vastly superior to critical habitat designation because it would provide for the conservation of the essential physical and biological features for the species, contains management strategies and actions which will be implemented into the future; contains effective conservation strategies; and includes a monitoring program and adaptive management strategies to ensure that the conservation methods are effective and can be adapted in the future in response to new information.

In 2004 the City adopted and implemented the original comprehensive HMP for the preservation and protection of the BVLS within property originally proposed for designation as critical habitat for the BVLS. Since the adoption of the HMP in 2004, the City, in conjunction with Dr. Rick A. Hopkins of Live Oak Associates, Inc., has diligently implemented and carried out the HMP. The City and Dr. Hopkins have prepared and filled detailed annual reports over the past eight years with the USPWS describing their efforts and accomplishments in connection with the HMP and the protection of the BVLS. The City Intends to continue these activities in connection with the implementation of the enhanced HMP.

The City previously demonstrated its commitment to the continued protection of the BVLS and its habitat by adopting and approving the enhanced HIMP. We previously provided USFWS with a copy of a November 9, 2011 Resolution (No. 01-11WB) of the Water Board Committee of the Bakersfield City Council adopting the enhanced HIMP and establishing a separate account in the City Water Department's annual operating budget solely devoted and dedicated to funding all future costs and charges necessary to implement and carry out the enhanced HIMP.

The Water Board Committee is empowered and authorized by the Bakersfield Municipal Code to take actions on behalf of the City in connection with the operation and management of the City's Water Department, including enter into agreements, retain consultants, and regulate and control expenditures of the Water Department. (City of Bakersfield Municipal Code §§ 2.18.10 et seq.) A resolution adopted by the Water Board Committee therefore represents and constitutes a final binding action on the part of the City of Bakersfield.

The City additionally agrees and represents that it will not take any action to modify, rescind or after Resolution No. 01-11WB without providing advance notice to USFWS. Similarly, the City will not revise, amend or rescind the enhanced HMP without giving notice to and consulting with USFWS.

Water Resources Department • 1000 Buena Vista Road • Bakersfield • California 93311 (651) 326-3715 • Fax (661) 852-2127 • E-Mail: water@bakersfieldcity.us

U.S. Fish and Wildlife Service March 25, 2013 Page 3

As explained in the original HMP adopted by the City in 2004, the City "olready manages the KFRWA site in such a way as to pramote the conservation of BVLS. Current management activities the City engages in include limiting public access to the site, cessation of grazing practices, protection of the site from development or encroachment, maintenance of the site as permanent open space which has been predominantly left in its natural vegetative state, and the spreading of ficod waters which promotes the moisture regime and wetrand and rigarian vegetation determined by USFWS to be essential for conservation of BVLS" (Section 3.1.).

Existing conditions within the 2800 Acres therefore directly benefit and protect the BVLS and its habitat. The City has no intention or plan to after physical conditions within the 2800 Acres or to use the property for any new or alternate purposes. As indicated, the City will also not contemplate or propose any material changes to the 2800 Acres, or the management of the 2800 Acres, without first giving notice to USFWS.

Based on these facts and circumstances. The City once again requests that USPWS exclude any and all portions of the City's 2800 Acres from the critical habitat designation, and instead allow the City to continue to implement the enhanced HMP.

If USFWS has any questions or concerns with regard to the information contained herein, please do not hesitate to give me a call. We look forward to continuing to meet and discuss with, and work with USFWS representatives with regard to the imprementation of the enhanced HMP. We once again thank you for your attention to this matter.

Sincerely,

Art Chianello, P.E. City of Bakersfield Water Resources Manage

cc: Water Board Committee of The City Councit, City of Bokersfield Alan Fandy, Bakersfield City Manager Virginia Gennoro, Bakersfield City Attorney Colin L. Pearce, Duone Monts Dr. Rick A. Hopkins. Live Ook Associates, Inc Ken Sonchez, U.S. Fish and Wildlife Service Hillary Swarts, U.S. Fish and Wildlife Service

Water Resources Department • 1000 Buena Vista Road • Bakersfield • California 93311 (661) 326-37.5 • Fax (661) 852-2127 • E-Mail: water@bakersfieldoty.us







FEDERAL REGISTER

Vol. 78

Tuesday,

No. 127

July 2, 2013

Part II

Department of the Interior

Fish and Wildlife Service

50 CFR Part 17

Endangered and Threatened Wildlife and Plants; Designation of Critical Habitat for Buena Vista Lake Shrew: Final Rule

39836

Federal Register/Vol. 78, No. 127/Tuesday, July 2, 2013/Rules and Regulations

DEPARTMENT OF THE INTERIOR

Fish and Wildlife Service 50 CFR Part 17

[Docket No. FWS-R8-ES-2009-0062; 4500030114]

Endangered and Threatened Wildlife and Plants; Designation of Critical Habitat for Buena Vista Lake Shrew

AGENCY: Fish and Wildlife Service,

ACTION: Final rule.

SUMMARY: We, the U.S. Fish and Wildlife Service (Service), designate critical habitat for the Buena Vista Lake shrew (Sorex ornatus relictus) under the Endangered Species Act (Act), In total, approximately 2,485 acres (1,006 hectares) in Kings and Kern Counties, California, fall within the boundaries of the critical habitat designation. The effect of this regulation is to conserve the Buena Vista Lake shrew's habitat

DATES: This rule becomes effective on August 1, 2013.

ADDRESSES: This final rule is available on the Internet at http://www.regulations.gov. at Docket No. FWS-R8-ES-2009-0062. Comments and materials received, as well as supporting documentation used in preparing this final rule, are available for public inspection, by appointment, during normal business hours, at the U.S. Fish and Wildlife Service, Sacramento Fish and Wildlife Office. 2800 Cottage Way, Sacramento, CA 95825; telephone 916–414–6600; facsimile 916-414-6713.

The coordinates or plot points, or both, from which the maps were generated are included in the dministrative record for this critical habitat designation and are available at http://criticalhabitat.fws.gov/crithab/, and at http://www.regulations.gov at Docket No. FWS-RS-ES-2009-0062, and at the Sacramento Fish and Wildlife
Office (see FOR FURTHER INFORMATION CONTACT). Any additional tools or supporting information that we developed for this critical habitat designation will also be available at the Fish and Wildlife Service Web site and Field Office set out above, and may also be included in the preamble or at http:// www.regulations.gov.

FOR FURTHER INFORMATION CONTACT: Karen Leyse, Listing Coordinator, U.S. Fish and Wildlife Service, Sacramento Fish and Wildlife Office, 2800 Cottage Way, Sacramento, CA, 95825; telephone

916-414-6600; facsimile 916-414-6713, that meet the definition of critical for the deaf (TDD) call the Federal Information Relay Service (FIRS) at 800–877–8339.

SUPPLEMENTARY INFORMATION:

Executive Summary

The critical habitat areas we are designating in this rule constitute our current best assessment of the areas that meet the definition of critical habitat for the Buena Vista Lake shrew. In total, we are designating approximately 2,485 acres (ac) (1,006 hectares (ha)), in six units in Kings and Kern Counties, California, as critical habitat for the subspecies. This is a final rule to designate critical habitat for the Buena Vista Lake shrew (shrew).

Why we need to publish a rule. Under the Endangered Species Act of 1973, as amended (16 U.S.C. 1531 et seq.) (Act), any species that is determined to be a threatened or endangered species requires critical habitat to be designated. to the maximum extent prudent and determinable. Designations and revisions of critical habitat can only be completed by issuing a rule. We listed the Buena Vista Lake shrew as an endangered species in 2002 (67 FR 10101; March 6, 2002), proposed critical habitat in 2004 (69 FR 51417; August 19 2004) and designated final critical habitat in 2005 (70 FR 3438; January 24, 2005). The previous final designation excluded all but 84 acres (ac) under the terms of a settlement agreement, we reproposed the areas originally proposed in 2004 (74 FR 53999; October 21, 2009). We subsequently received new information on additional areas occupied by the shrew, and so revised the proposed critical habitat on July 10. 2012, to include two additional areas and one modification to an existing unit (77 FR 40706). Based on the settlement agreement, we are to submit a final designation to the Federal Register by

June 29, 2013.

The basis for our action. Section 4(b)(2) of the Act states that the Secretary shall designate critical habitat on the basis of the best available scientific data after taking into consideration the economic impact. national security impact, and any other relevant impact of specifying any narticular area as critical habitat. The Secretary can exclude an area from critical habitat if she determines the benefits of exclusion outweigh the benefits of designation, unless the exclusion will result in the extinction of the species. The critical habitat areas we are designating in this rule constitute our current best assessment of the areas

If you use a telecommunications device habitat for the Buene Vista Lake shrew

We have prepared an economic analysis of the designation of critical habitat. In order to consider economic impacts, we have prepared an analysis of the economic impacts of the critical habitat designations and related factors. We announced the availability of the draft economic analysis (DEA) in the Federal Register on March 5, 2013 (78 FR 14245), allowing the public to provide comments on our analysis. We have incorporated the comments and have completed the final economic analysis (FEA) concurrently with this final determination.

Peer review and public comment. We sought comments from independent pecialists to ensure that our designation is based on scientifically sound data and analyses. We requested opinions from four knowledgeable individuals with scientific expertise to review our technical assumptions, analysis, and whether or not we had used the best available information. We received responses from two of the four peer reviewers. The peer reviewers that responded provided additional information, and suggestions to improve this final rule. Information we received from the peer reviews is incorporated in this final revised designation. We also considered all comments and nformation received from the public during the comment period.

Previous Federal Actions

We published a final rule listing the shrew as endangered in the Federal Register on March 6, 2002 (67 FR 10101). The final listing rule is available at http://www.fws.gov/policy/library/ 2005/05-982.pdf. Please refer to the final listing rule for information on Federal actions prior to March 6, 2002, and for additional information on the shrew and its habitat.

On January 12, 2004, the United States District Court for the Eastern District of California issued a Memorandum Opinion and Order (Kern County Farm Bureau et al. v. Anne Badgley, Regional Director of the United States Fish and Wildlife Service. Region 1 et al., CV F 02-5376 AWIDLB). The order required us to publish a proposed critical habitat determination for the shrew by July 12, 2004, and a final determination by January 12, 2005. On July 8, 2004, the court extended the deadline for submitting the proposed rule to the Federal Register to August 13, 2004. We submitted a proposed rule by the required date, which was published in the Federal Register on August 19, 2004 (69 FR 51417). We published a notice in the Federal

Federal Register/Vol. 78, No. 127/Tuesday, July 2, 2013/Rules and Regulations

39838

Federal Register/Vol. 78, No. 127/Tuesday, July 2, 2013/Rules and Regulations

Register making available the DEA for the proposed designation on November 30, 2004 (89 FR 69578), and then published a final critical habitat designation on January 24, 2005 (70 FR 3430). The final designation excluded four of the five proposed units, based on the Secretary of the interior's authority under section [6](2) of the Act, that the benefits of exclusion outweighed the benefits of inclusion, and that exclusion would not result in the extinction of the subspecies.

In response to a legal complaint and resulting settlement agreement (Center for Biological Diversity v. United States Fish and Wildlife, et al., Case No. 08– CV–01490–AWI–GSA), we published a new proposed designation, encompassing the same area as the 2004 proposed designation, on October 21. 2009 (74 FR 53999). We subsequently published a notice in the **Federal** Register on April 28, 2011 (76 FR 23781), announcing the availability of a new DEA, and the reopening of the comment period for the new proposed critical habitat designation, the associated DEA, and the amended required determinations. This document also announced a public hearing, which was held in Bakersfield, California, on June 8, 2011. On March 6, 2012, we were granted an extension by the Cour to consider additional information on the shrew prior to publishing our new final critical habitat designation (Center for Biological Diversity v. Kempthorne al., Case 1:08-cv-01490-AWI-GSA, filed March 7, 2012). We published a revised proposed rule on July 10, 2012 (77 FR 40706), in which we proposed to designate approximately 5,182 ac (2,098 ha) in seven units in Kings and Kern Counties, California, We published a notice in the Federal Register making available the revised DEA on March 5 2013 (78 FR 14245), and reopened the comment period on the revised proposed designation and revised DEA. We also announced a public hearing in that document, which took place in Bakersfield, California, on March 28.

Background

It is our intent to discuss below only those topics directly relevant to designating critical habitat for the Buena Vista Lake shrew in this final rule. For additional background information, please see the proposed designation of critical habitat for the Buena Vista Lake shrew published on July 10, 2017 OF FR 4070B), and available at http://discourse.intended to the Company of the Company of

Species Information. The Buena Vista Lake shrew is a mammal, approximately the size of a mouse. Like other shrews, the subspecies has a long snout, tiny bead-like eyes, ears that are concealed, or nearly concealed by soft fur, and five toes on each foot (Burt and Grosenheider 1964, p. 2; Ingles 1965, pp. 81–84). Shrews are active day or night. When they are not sleeping, they are searching for food (Burt and Grosenheider 1964, p. 3). The Buena Vista Lake shrew is one of nine subspecies within the ornate shrew (Sorex annatus) species complex known to occur in California (Hall 1981, pp. 37, 38; Owen and Hoffmann 1983, pp. 1–4; Maldonado 1992, p. 3).

Summary of Comments and Recommendations

We requested written comments from the public on the proposed designation of critical habitat for the Buena Vista Lake shrew during four comments of the previous which took plx says of the 2000 proposed 187 pr. 339894 the 2001 proposed 177 pr. 339894 the 2013 at 187 pr. 349894 pr. 3498944 pr. 349894 pr. 349894 pr. 349894 pr. 349894 pr. 349894 pr. 349

analysis during these comment periods.

During the first comment period, we received five comment letters addressing the proposed critical habitat designation. During the second comment period, we received eight comment letters addressing the roposed critical habitat designation or he 2011 draft economic analysis. During the June 8, 2011, public hearing, one individual provided written comments, but we did not receive oral comments directly addressing the proposed designation. During the third comment period, we received four comments directly addressing the 2012 revised proposed critical habitat designation or the 2011 DEA. During the fourth comment period, we received four comments addressing the 2012 revised proposed critical habitat signation or the 2013 DEA. During the March 28, 2013, public hearing, we received one oral comment addressing the 2012 revised proposed critical habitat designation or the 2013 DEA.

habitat designation or the 2013 DEA. All substantive information provided during comment periods has either beet incorporated directly into this final determination or addressed below. Comments received were grouped into general issues specifically relating to the proposed critical habitat designation for the shrew and are addressed in the following summary and incorporated into the final rule as appropriate. Peer Beview

In accordance with our peer review policy published on July 1, 1994 (59 FR 34270), we solicited expert opinions from four knowledgeable individuals with scientific expertise that included familiarity with the species, the geographic region in which the species occurs, and conservation biology principles. We received responses from

two of the peer reviewers.

We reviewed all comments received
from the peer reviewers for substantive
sisues and new information regarding
critical habitat for the shrew. The peer
reviewers provided additional
information, clarifications, and
suggestions to improve the final critical
habitat rule. We address the two peer
reviewers comments in the following
summary and have incorporated them
into the final rule as appropriate.

Peer Reviewer Comments

(1) Comment: One peer reviewer referred to the designation as essential to the conservation of the species, and indicated his agreement with our use of best available evidence, our methods, and our identification of essential habitat features (primary constituent elements (PCEs)). He stated that the rule appears to be supported by the latest entific information: that we have accurately described that information and that scientific uncertainties seem to have been clearly identified with the implications of those uncertainties lescribed. He also noted that he has no additional information regarding the shrew's conservation needs, or indicating the location of additional process of finalizing a genetic analysis of the shrew as compared to other subspecies in the San Joaquin Valley.

Our Response: We thank the reviewer for his comments. Should the genetic analysis provide significant new information regarding essential habitat or populations, we have the option of revising our designation in the future to take the information into account.

(2) Comment: The second peer reviewer state that, because the quantity of habitat necessary to conservable populations of the shrew is unknown, all remaining habitat known or suspected to be suitable should be protected. He concluded it was therefore appropriate and necessary to designate the 5,182 ac in 7 units that we had

Our Response: We are designating all occupied areas containing the specific physical and biological features (the primary constituent elements) essential to the shrew. We delineated each area according to the extent of those features on the landscape, thereby including contiguous areas with essential habitat features to which a shrew population could reasonably be expected to extend. When we learned of the additional occupied areas, we published a revised proposal to include those areas in the designation as well. We consider the proposed areas sufficient for the conservation of the shrew because the proposed areas contain a variety of habitats usable by the shrew, meet the recovery goals established for the shrew (Service 1998, p. 192), and are large enough to accommodate expanding populations.

populations.
Although we are excluding one of the seven proposed units (see Exclusions, below), we are doing so because we holow, be are doing so because we consider the second of the

benefit the shrew should be protected.

3) Comment: The peer reviewer
strongly recommended that we not
exclude Unit 3, because the City of
Bakersfield's habitat management plan
conditions for the shrew. Specifically,
the plan allows extended periods
without water, periodic flooding, and
periodic ground disturbance for
maintenance and repair of pumps and
other equipment. The reviewer also
noted that the City has not yet officially
adopted the management plan
doubted the management plan

adopted the management plan. Our Besponse: The City of Bakersfield has now submitted information to indicate it had officially adopted the management plan (Bakersfield Water Board Committee 2011, entire; Chianello 2013, p. 2). Although the habitat management plan may not be completely optimal for the shrew, we consider it to provide the best conservation option. Designation of the unit as critical habitat would not prevent the management drawbacks identified by the reviewer, since these drawbacks do not involve action by a Federal agency. We have worked with the City of Bakersfield over multiple years to address monitoring and protection of shrew habitat. We have consequently concluded that excluding

the unit from designation will assist our partnership with the City of Bakersfield to manage more effectively for the conservation of the shrew while still accommodating the City's use of the area as a groundwater recharge basin. For further analysis of the tradeoffs and benefits involved in our decision to exclude, see Exclusions Under Section 4(b)(2) of the Act—Kern Fan Water Recharge Area, below.

(4) Comment: The peer reviewer

suggested we consider designation of the Wind Wolves Preserve (WWP), in outhwestern Kern County, We had indicated in the proposed rule (77 FR 40709; July 10, 2012) that shrews in the Wind Wolves Preserve were expected to be adorned ornate shrews (Sorex ornatus ornatus), based on preliminary unpublished data from a mitochondria DNA analysis of a tissue sample taken from one shrew at that location. The reviewer indicated his understanding, based on conversations with the geneticist who conducted the analysis. that the Wind Wolves sample was actually more similar to Buena Vista Lake shrews than to adorned ornate shrews. The reviewer also noted that additional samples from Wind Wolves Preserve still remain to be statistically analyzed, and that these could potentially corroborate the hypothesis hat the chrowe at Wind Wolves Preserve are Buena Vista Lake shrews.

Our Response: In considering whether

to propose the Wind Wolves site as critical habitat for the Buena Vista Lake shrew, Service staff with expertise in genetics reviewed papers on shrew taxonomy and habitat by Dr. Maldonado and others, and noted that the historical ange of Buena Vista Lake shrew, as depicted by Owen and Hoffman (1983) shows the Buena Vista Lake shrew as embedded within the range of the more common California ornate shrew (S. ornatus ornatus), which occupies more upland areas. They also found that the mitochondrial DNA of the one shrew sample contained a genetic type that occurs in ornate shrews at Tranquility and Helm, but not in any Buena Vista Lake shrew occurrences, suggesting tha Wind Wolves Preserve might be the California ornate shrew. Our staff communicated with Dr. Maldonado. who supported our tentative conclusion that the Wind Wolves site contains California ornate shrews (Maldonado 2011, unpaginated). We are aware of the further genetic testing that Dr. Maldonado is conducting, and welcome further information from his study. However, we are responsible for using the best available information to complete the rule within the regulatory time-frame. When genetic analysis of

the Wind Wolves samples is completed if the analysis supports the presence of Buena Vista Lake shrews at the Wind Wolves Preserve, the critical habitat designation may be revised to take such data into account.

Comments From States

During the development of the proposed rule and this final rule, we coordinated with the appropriate State agencies regarding the designation. Section 4(!) of the Act states, "the Secretary shall submit to the State agency a written justification for his failure to adopt regulations consistent with the agency's comments or petition." We did not receive any comments from State agencies regarding this critical habitat designation.

Public Comments

(5) Comment: Several commenters asked us to exclude Unit 2 based on the implementation of a biological opinion (BO) that we issued in 2004 for a wetlands restoration and enhancement project funded though the North American Wetlands Conservation Act (NAWCA) within the historical lake bed of Goose Lake (Service 2004).

Our Response: The terms and conditions in the BO all applied to the means by which groundbreaking activities would be carried out for the project (Service 2004, pp. 20-22). There was thus little provision established for ongoing management of the property for the benefit of the shrew after completion of the project. The BO did include several conservation recommendations including: (1) that the effects of restoration activities on the shrew be monitored; (2) that an outreach and education program for the shrew be developed; and (3) that a programmatic BO be undertaken that would consider long-term seasonal wetlands maintenance actions. To our knowledge, none of these recommended servation actions have beer undertaken. In balancing the benefits of exclusion against the benefits of designation, we generally consider the extent to which exclusion would result in ongoing benefits that would not otherwise be realized. Because the NAWCA-funded wetlands improvemen project is a completed project, ongoing management plan has been established for the conservation benefit of the shrew under the associated BO, the Secretary is not exercising her discretion to exclude Unit 2 under section 4(b)(2) of the Act.

(6) Comment: Several commenters asked us to exclude Unit 3 based on the completion and implementation of a

October 2019

California High-Speed Rail Authority



Federal Register/Vol. 78, No. 127/Tuesday, July 2, 2013/Rules and Regulations

39840

Federal Register/Vol. 78, No. 127/Tuesday, July 2, 2013/Rules and Regulations

abitat management plan (HMP) for th

area. Our Response: The Secretary has determined that the benefits of exclusion outweigh the benefits of inclusion of the area identified in Unit 3 as critical habitat. As a result, she has excluded Unit 3 under section 4(b)(2) of the Act. See Exclusions below for further discussion of this exclusion.

noted that, contrary to our description, the shrew is included as a covered, species under the conservation easement establishing the Coles Levee Ecosystem Preserve, which overlaps most of Unit 4. One commenter added that the easement specifically benefits the shrew by establishing a year-round water supply to the artificial pond near which shrews were first found on the unit.

unit. Response: Although the easement agreement does not specifically use the shrew. The second species of specifically use the shrew, the shrew is listed in the session at agreement as a "species of concern" (ARCO and CDFG 1992a, p. 9. Exhibit Op. 5). This qualifies it for certain additional protections beyond those applicable under the agreement to native species generally (ARCO and CDFG 1992a, pp. 7–9). However, these additional measures primarily cover actions that must be taken in association and the second control of the second control of

permit under the ACL.

None of the provisions of the
conservation easement, or its associated
documents such as the management
permit, require or mention a year-round
water supply for the artificial pond near
which shrews were first found on the

unit.
(a) Comment: Two commenters asked us to exclude Unit 4 based on: (1) a habitat conservation plan (Elk Hills HCP), which they indicated is being prepared for the nearby Elk Hills Oil Fields; and (2) the location of the unit within the confines of the Coles Levee Econotists Procession.

Ecosystem Preserve.
Our Response: The Elk Hills HCP has been in preparation since approximately 2005, and is likely to require several more years for completion. Although the Buena Vista Lake shrew is likely to be a covered species, the Elk Hills HCP is intended primarily to minimize and mitigate impacts to upland species from oil and gas production in the Elk Hills Oil Fields (Live Oak Associates (LOA). 2006, pp. 1–3, 5). The Elk Hills Oil Fields area is a 75 square-mile (sq-mi) (194 square-kilometer (sq-kmi) area west of Unit 4. The Elk Hills HCP will encompass the Elk Hills Oil Fields, as

well as selected rights-of-way and conservation lands within a buffer area surrounding the oil fields (LOA 2006, pp. 5, 8, 9). Although Unit 4 lies within the buffer area, not all lands within that area will be covered by the Elk Hills. HCP. The best information currently available to us does not indicate whether Unit 4 will be among those areas afforded protection or not. Because the Elk Hills HCP is still unfinished with no expected date of completion and because it is unclear at this time whether the Elk Hills HCP wil apply to the Coles Levee Unit, we do not ider the Elk Hills HCP to add to the benefits of excluding the unit from critical habitat designation.
Accordingly, we are not recommending and the Secretary is not considering that the areas identified as critical habitat within the proposed Elk Hills HCP be excluded under section 4(b)(2) of the rhe 6,059-ac (2,452-ha) Coles Levee

Ecosystem Preserve was established in 1992 (Aera Energy 2011, p. 1), and is covered by a conservation easement held by the California Department of Fish and Wildlife (CDFW) (formerly the California Department of Fish and Game (CDFGI). Approximately 143 ac (58 ha). of the 270 ac (109 ha) in Unit 4 are within the Preserve. We interpret the comment to apply only to those areas of overlap. The purpose of the easement is to preserve the property in a natural condition, subject to oil and gas condition, subject to oil and gas operations of the property owner (ARCO and CDFG 1992a, pp. 1, 2; ARCO and CDFG 1992b, p. 1). The easement includes terms under which habitat disrupted or destroyed by oil and gas operations can be mitigated by designation of lands within the prope compensation lands, (ARCO and CDFG 1992a, pp. 3, 4). All lands not otherwise being used for oil and gas operations are subject to various wildlife protection provisions, some which likely benefit the shrew. Such provisions include: (1) Restrictions on use of the property to wildlife conservation, and to oil and gas exploration and production; (2) various operation restrictions designed to minimize impacts to wildlife; (3) reclamation provisions for areas no longer needed for oil or gas extraction and (4) phasing out of then-existing gricultural leases (ARCO and CDFG

agricultural leases (ARCO and LDFG 1992a, pp. 2, 4–6, 10). A management permit attached to the easement also requires biological monitoring for implementation of the wildlife mitigation measures, and an annual management meeting between CDFW and the landowner (ARCO and CDFG 1992a, Exhibit D, pp. 5, 6). These

provisions are still being carried out by Aera Energy, which obtained ownership of the property from ARCO in 1998 (Occidental of Elk Hills 2009, p. 3; Vance 2013, p. 1). However, Aera Energy does not have an active management permit for the area (Vance 2013, p. 1), so the requirements established by the management permit written for ARCO (Exhibit 10) are pressumably not enforceable against Aera.

In considering whether to exclude a particular area from designation, such as those portions of Unit 4 that are within the Coles Levee Ecosystem Preserve, we compare the benefits for the listed species of including the area, to the benefits for the listed species of excluding the area (see Exclusions, below). In this case, the shrew would be unlikely to benefit from exclusion. The conservation easement establishing the Coles Levee Ecosystem Preserve was not designed to protect or enhance riparian and wetland habitat. No partnerships exist between ourselves and other entities to advance shrew conservation in the area, so designation does not have the potential to disrupt such partnerships; and the Preserve will ontinue to operate in the same manner whether we exclude it from designation

or not. We have expressed concern in the past regarding the potential impacts of designation on CDFW's ability to manage for the shrew (70 FR 3457). CDFW is not currently managing for the shrew in the area, with the exception of avoidance measures established by the easement agreement related to groundbreaking activities (as discussed in our response to the previous comment) (Vance 2013, p. 1). Additionally, we expect incremental costs resulting from critical habitat costs resulting from critical nabitat designation in Unit 4 (in the form of additional time spent for Section 7 consultation) to be low, and to be borne primarily by ourselves, any other involved Federal agency, and the project proponent rather than by CDFW (IE) 2013, pp. 4–4, 4–5, 4–9, 4–10). We therefore expect any additional regulatory burden of critical habitat on CDFW to be minimal. In contrast, designation of the area may benefit the shrew by publicizing the shrew's presence and habitat requirements at the site, thereby allowing present and future landowners to better take those requirements into account in their landuse planning. Accordingly, we are not recommending and the Secretary is not considering that the areas identified as critical habitat within the Coles Level Unit be excluded under section 4(b)(2)

(9) Comment: Several commenters stated that certain proposed units should not be included in the final critical habitat designation because they are already subject to adequate management or protection, and therefore fail to meet the Act's definition of critical habitat as areas that "may require special management considerations or protection" (1st U.S.C. 152(5)(A)(1)). Another commenter considerations or protection" (1st U.S.C. 152(5)(A)(1)). Another commenter regardless of adequate management. The commenter noted that two courts, including the 9th Circuit, have indicated that adequate management is not a valid reason to avoid designation.

not a valid reason to avoid designation. Our Response: We no longer consider adequate management or protections to be a sufficient basis for not designating an area as critical habitat. However, if an area has adequate management or protections, and if designation of critical habitat in the area may compromise the conservation of the species in some manner. Then the Secretary the eccluding the area from designation outweigh the benefits of inclusion (see Exclusions Based on Other Relevant Impacts, below).

belowj.

(10) Comment: Several commenters a saked us to exclude portions of Units 2 through 5 based on expected economic impacts, and on perceived impacts to public health and safety. The public health and safety impacts would result from potential disruptions to water conveyance through the units, and to operation and maintenance of existing facilities such as natural gas pipelines. Other commenters asked us to designate all proposed critical habitat, and to make no exclusions.

make no exclusions.

Our Response: We are required by section 4(b)[2] of the Act to take into account the economic and other relevant impacts of critical habitat designation. The Secretary may account for those impacts by excluding any area for which the benefits of designation, so long as this will not result in extinction of the species. Areas that do not contain any physical or biological features for the species, but that are within critical habitat units, do not constitute critical habitat units, do not constitute critical

habitat and need not be excluded.
Critical habitat only directly affects
Federal agencies. It does not affect the
normal operation, maintenance, region
replacement of existing non-Federal
facilities unless activities involve
Federal agencies (permitting, funding).
The delivery of water through existing
pipes, on private or state land
constitutes the normal operation of

those structures, and would not trigger section 7 consultation regardless of whether those structures were located within critical habitat. Additionally, some facilities for which exclusions were requested lack all the physical or biological features identified for the shrew, and so do not constitute critical habitat despite being located within the boundaries of a unit (see comment 11, below). These areas were included within the boundaries of the uniting within the boundaries of the uniting these areas due to mapping constraints. Accordingly, with the exception of Unit 3 (see Exclusions below) the Secretary in exercising her discretion to exclude any areas based on economic or other impacts.

impacts.
[11] Comment: Various commenters asked us to redraw portions of Units 2 through 5 to avoid areas without any physical or biological features or their specific PCEs, such as vegetation-free cares. Additionally, one of the provided survey information to indicate that several basin areas in Unit 3 are without PCEs for the shrew. Another commenter stated that, based on his first-hand knowledge of the area, most of Unit 2 lacks an overstory of willows and cottonwoods, and that therefore the area does not qualify as critical habitat due to lack of a PCE.

Our Response: Based on the information provided, we reevaluated the proposed critical habitat boundaries in Units 2 through 5. As a result, we redrew the maps for Units 2 and 5 to remove two large, primarily concre lined canals that do not contain the physical or biological features required by the shrew, or any specific PCEs. In most cases, however, the redrawing of critical habitat units to avoid individua requested areas would require the use of impracticably fine mapping scales. Accordingly, we have removed such areas lacking the physical or biological features from the designation textually, by including the following paragraph in the regulatory description of Buena Vista Lake shrew critical habitat under the Regulation Promulgation section below: "Critical habitat does not include manmade structures (such as bu aqueducts, runways, roads, and other payed areas) and the land on which they are located" as of the effective date of the designation.

the designation.
An overstory of willows and cottonwoods is not a PCE for the Buena Vista Lake shrew. Rather, it is an example of plants that may be present in areas exhibiting the first PCE: riparian or wetland communities containing a complex vegetative structure, with a thick cover of leaf litter

or dense mats of low-lying vegetation Additionally, a given area need only support one of the three PCEs in orde to be eligible for designation as critical habitat. As discussed under *Unit 2*:

Goose Lake *Unit*, below, Unit 2 provides suitable moisture for the shrew (PCE 2), as indicated by its scattered freshwater marsh and rinarian areas (some of which have been recently restored), and by the intermittent use of the area as a groundwater recharge basin. It also supports a complex vegetative structure (PCE 1) in many areas, including Frankenia spp. (frankenia), Allenrolfea occidentalis (iodine bush), and Suaeda spp. (seepweed) along the slough channels; Typha spp. (cattails), Scirpus spp. (bulrushes), and Distichilis spp. (saltgrass) in intermittently saturated areas; and dense mats of saltgrass and other shrubs in the southern portion of the unit. As is true of all the units, we lack direct evidence of a consistent and diverse supply of prey for the shrew in the unit (PCE 3), but reasonably infer such a supply based on the existence in the unit of habitat that would support it. Such habitat is demonstrated by the resence of the other two PCEs Because we are excluding Unit 3 in its entirety under section 4(b)(2) (see Exclusions, below), we do not reach the question of whether the unit should be drawn to reflect a lack of PCEs in

certain basins. (12) Comment: Several commenters asked us to redraw Unit 5 to avoid the New Rim Ditch, levee, and adjacent roadway. One commenter also disagreed with our statement in the proposed designation that the moisture regime in Unit 5 is maintained by runoff from the New Rim Ditch, and submitted a report from an engineer who inspected the site and concluded such runoff or seepage was unlikely because, based on the high water mark in the ditch, the water in the ditch remains lower than the

out tellaris ower than the surrounding land.

Our Response: The bounds of Unit 5, as drawn for the proposed rule and finalized here, do not include the New Rim Ditch and its associated levee and roadway. We have removed reference to runoff from the New Rim Ditch as a contributing factor to the moisture regime in the unit.

rigine in the unit.

(13) Comment: Several commenters expressed concern that critical habitat designation would limit various land use practices including: mosquito abatement procedures: groundwater recharge practices around Bakersfield; water conveyance to surrounding farmland; oil and gas development; and

flood management.

Our Response: Critical habitat
designations do not affect ongoing land

Federal Register/Vol. 78, No. 127/Tuesday, July 2, 2013/Rules and Regulations

Federal Register/Vol. 78, No. 127/Tuesday, July 2, 2013/Rules and Regulations

use practices conducted without the involvement of a Federal agency. Consultation on critical habitat is only triggered when there is a Federal nexus (action carried out, funded, or authorized by a Federal agency). None of the activities listed above require Federal permits or other direct Federal action when carried out on non-Federal permits or other direct Federal action when carried out on non-Federal permits or other direct Federal action when carried out on non-Federal permits or other direct reduction of the control of

(14) Comment: One commenter indicated that, based on recent trapping surveys, only 6.5 ac (2.6 ha) of habitat in Unit 2 was occupied by the shrew, and the shrew trapped at those locations may have been the adorned ornate shrew (Sorex ornatus).

Our Response: The report for the

trapping survey in question states that it was not possible from the trapping effort to determine the abundance or distribution of shrews on the site, but that the distance between capture points suggested they may be widely distributed (Uptain et al. 2004, p. 8), We drew the bounds of Unit 2 to encompass those areas in the vicinity of the trapping locations that exhibit at least one of the three PCEs essential to the Buena Vista Lake shrew. We characterize shrews trapped in that area as Buena Vista Lake shrews because the area is within the mesic (moist) lower elevation range of the Buena Vista Lake shrew rather than the semi-arid higher elevation range of the adorned ornate shrew (77 FR 40709). Genetic tests conducted in 2006 on samples from the Goose Lake population are consistent with this characterization (Maldonado 2006, p. i; Service 2011, pp. 9, 10). (15) Comment: One commenter

(15) Comment: One commenter expressed concern that no standardized survey methodology was employed for the identification of areas occupied by Buena Vista Lake shrews.

Our Response: We are required by section 4(b)(2) of the Act to designate critical habitat on the basis of the best sclentific data available. The surveys and other information we used to determine occupied locations constitut those best data, despite the lack of a standardized survey methodology. (16) Comment: Two commenters

(16) Comment: Two commenters thought we should include additional habitat in the designation to provide for recovery. One of those commenters noted that the areas proposed do not meet the recovery recommendations of our recovery plan for Upland Species of the San Joaquit valley, California ("Recovery Plan", Service 1998, p. 192). Our Response: We note that.

Our Response: We note that, normally, it is not necessary for critical habitat to coincide with recovery plan recommendations in order to meet its requirements under the Act. Recovery plans, when available, constitute part of the best scientific evidence that we must consider when designating critical habitat. However, recovery plans do not themselves identify areas with features sesential to the conservation of a species. They can therefore inform, but may not determine, the critical habitat designation process. In addition, the comment regardine.

the recovery plan was made in response to our 2009 proposed designation, which included approximately 4,649 ac (1,881 ha) in five units. The Recovery Plan recommended three or more disjunct occupied sites comprising a total of 4,940 ac (2,000 ha). Our revised proposed designation of July, 2012 (77 FR 40705) included two additional units, and also increased the acreage of one of the existing units (Unit 4). Accordingly, the revised proposal included approximately 5,182 ac (2,098 ha) in 7 units, and thus met the acreage recommendations of the Recovery Plan. We are completely excluding one of those units (Unit 3) from critical habitat designation (see Exclusions, below), but the site retains the physical and biological habitat features that the shrew requires, and will be managed for the shrew's conservation. We therefore consider the final critical habitat designation to comport well with the recovery plan recommendations.

(17) Comment: One commenter requested the legal descriptions of the units.

Our Response: The maps in this entry, as modified by any accompanying regulatory text, establish the boundaries of the critical habital designation. The coordinates or plot points or both on which each map is based are available to the public at http://criticalhabitat.fws.gov/crithab/, and at http://
www.regulations.gov at Docket No. FWS-R8-ES-2009-0002. and if the Sacramento Fish and Wildlife Office (see FOR FURTHER INFORMATION CONTACT, above).

(18) Comment: One commenter noted that the DEA was not available during the comment period immediately following publication of the 2012 revised proposed critical habitat designation (27 FR 40708). The commenter was concerned that: (1) We would proceed with critical habitat designation without completing the DEA; (2) commenters on the proposed rule would not have the benefit of information provided by the DEA; and (3) the opening of a separate comment period subsequent to completion of the DEA would improperly incrementalize the notice and comment process.

Our Response: We published a notice in the Federal Register making available our completed DEA on March 5, 2013 (ZF RT 14245). The notice opened a 60-day comment period for comments on either the DEA or on the July 10, 2012, proposed designation (77 FR 40706). Commenters therefore have had the benefit of reviewing both the proposed designation and a completed DEA during an open comment period and were able to comment on the proposed rule, the revised proposed rule, the DEA, and all associated documents in a nonincrementalized fashion.

(19) Comment: Several commenters stated that the critical habitat designation provides no conservation benefit for the shrew, as indicated both by our statements to that effect in our 2004 proposed and 2005 final designations, and by the fact that the DEA estimates critical habitat to result in no additional conservation actions beyond those that would have been implemented due to the shrew's status as an endangered species.

Our Response: Our 2004 and 2005

documents indicated our opinion at the time that critical habitat provides ittle" additional protection "in most circumstances." The statement thus does not indicate that critical habitat provides no additional protection to the shrew. Additionally, while the DEA does state that we are "unable to foresee a circumstance in which critical habitat would change the conservation efforts ended for the shrew" (IEc 2013 ES-4), that does not account for benefits resulting from the educational and notification value of critical habitat. For instance, by identifying and publishing here the physical and biological habitat features required by the shrew, we inform landowners and Federal agencies of the shrew's habitat needs prior to the beginning of any subsequent consultations, thereby allowing them to plan for, and better incorporate, appropriate avoidance and minimization measures into their initial roject descriptions.
(20) Comment: Several commenters

(20) Comment: Several commenters noted that section 2C(s)2 of the Act requires us to "cooperate with State and local agencies to resolve water resource issues in concert with the conservation of endangered species." The commenters stated that critical habitat designation for the shrew would raise such issues, and that we must therefore cooperate with State and local agencies (to a greater extent than we have already in order to resolve them.

Our Response: We do not expect the designation of critical habitat for the shrew to raise water resource issues. Water deliveries through existing canals

in designated units constitute non-Federal actions, and so do not require consultation for impacts to critical habitat. Construction of new canals within critical habitat would potentially affect the shrew directly, and so would trigger consultation regardless of critical habitat designation.

39842

(21) Comment: One commenter stated that we did not vigorously defend our 2005 final critical habitat designation, and that in reaching a settlement agreement to repropose critical habitat we excluded many affected parties from the process.

Our Response: By reaching a settlement agreement on the designation of critical habitat, we have not excluded any affected parties from the overall process of critical habitat designation. In fact the opposite may be true as we have had four comment periods totaling 140 days and two public hearings on the 2009 proposed critical habitat and 2012 revision.

(22) Comment: One comment stated that the economic analysis should provide an analysis of the monetary benefits of critical habitat designation. The comment describes, that while Executive Order 12866 directs Federal agencies to provide an assessment of both the social costs and benefits of proposed regulatory actions, the Draft Economic Analysis (DEA) fails to evaluate the benefits and only calculates the costs. The comment further stated that methodologies exist to calculate both direct and ancillary benefits, such as maintaining open space, maintaining or revegetating riparian areas for protecting and improving water quality and quantity, preservation of native habitat and migration corridors for other species, and protection of clean air Because these and other benefits of critical habitat designation were not quantified or detailed qualitatively, the omment asserted that the DEA is inadequate and the Secretary should not rely on it to exclude any areas from

Our Response: As described in Chapter 5 of the DEA, critical habitat designation is not expected to generate. I) Additional conservation measures for the Buena Vista Lake shrew; (2) changes in economic activity or (3) changes to land management. Absent any changes in the above, incremental economic benefits are not expected to result from the designation of critical

habitat.
(23) Comment: One comment stated that the term "ancillary benefits" in the DEA appears to minimize the importance of all coincident benefits of critical habitat designation.

Our Response: The DEA defines "ancillary benefits" consistent with the Office of Management and Budget's (OMB's) Circular A-4, which provides Federal Agencies with guidelines for conducting economic analyses in the DEA defines ancillary benefits as, "favorable impacts of a rulemaking that are typically unrelated, or secondary, to the statutory purpose of the rulemaking." Chapter 5 of the DEA clarifies that the primary intended purpose of the critical habitat conservation of the Buena Vista Lake shew. Thus, any other potential benefits would be considered ancillary benefits of the rulemaking.

benefits of the rulemaking.

(24) Comment: Two comments stated
that the DEA does not analyze the
cumulative effects of critical habitat
designation. One commenter stated that
there would be indirect and cumulative
economic and social effects of lost local
water resources. In addition, a comment
stated that there will be cumulative
effects on water management activities,
farming, and other activities on
neighboring properties of designating all
foor units collectively.

naming, and other activities on meighboring properties of designating all four units collectively.

Our Response: Chapter 1 of the DEA describes that the geographic scope of the analysis includes all the units of proposed critical habitat, as described in the proposed critical habitat, as critical habitat for the spaceies. Further, as discussed in Chapter 4 of the DEA, we are unable to foresee a circumstance in which critical habitat designation would change the conservation efforts recommended for the shrew. Consequently, the incremental impacts quantified in the DEA are limited to additional administrative costs of section 7 consultation. Critical habitat designation is not anticipated to affect water management, farming and other activities within or adjacent to the critical habitat area.

critical habitat area. (25) Comment: One comment stated that the economic analysis should include all occupied and suitable the unoccupied habitat and not rely on the proposed rule. Another comment asserted that the economic analysis fails to include all critical habitat areas for the recovery of the species. Our Response: The economic analysis

Our Response: The economic analysis evaluates potential impacts of critical habitat designation in the areas in which we have proposed critical habitat in the proposed rule. The proposed rule did not include any proposed, unoccupied habitat for the species;

accordingly, the economic analysis does not consider impacts of designating these areas as critical habitat. We have determined that the areas designated as critical habitat are sufficient to meet the standards of conserving the species and its habitat and other unoccupied areas were not needed for the species. (26) Comment: One comment stated

that the conclusion in the DEA that

conservation efforts under the Draft Kern County Valley Floor Habitat Conservation Plan (HCP) are unlikely to change due to critical habitat designation is incorrect. The commen asserts that, when critical habitat is designated, we and California Department of Fish and Wildlife staff review designated lands under heightened scrutiny, resulting in greater survey, take avoidance, and mitigat requirements for any potential project Similarly, the comment states, both agencies will view properties that are ximate to critical habitat lands as being subject to similar scrutiny and will be concerned about higher mitigation and avoidance requirements Our Response: As discussed in Section 4.2.6 of the DEA, we anticipate that the same conservation efforts for the shrew will be recommended for the Kern County Valley Floor HCP regardless of whether critical habitat is designated. Specifically, because

change any survey, mitigation, or other conservation efforts that we recommend be incorporated into the HCP for the shrew.

(27) Comment: According to one comment provided on the DEA, critical habitat could adversely affect agricultural productivity and the ability of the affected agricultural and urban water districts to operate if water deliveries are restricted. The comment further stated that the entire City of Bakersfield Kern Pan Water Recharge Unit is proposed for designation and that designation would result in restricted groundwater recharge practices that would adversely affect the ability of the City to provide adequate

locations occupied by the shrew are so rare, we expect to recommend protection of such locations for the HCP

whether or not CH is designated. As such, critical habitat is not expected to

public drinking water supplies. The commenter stated that the analysis as should consider the economic impacts of restricting water supply operations and maintenance upstream of the proposed critical habitat. Our Response: As described in Section 3.3 of the DEA, the City of Rakersfield owns all acress included in

proposed Unit 3, which is located entirely within the Kern Fan Water

October 2019

California High-Speed Rail Authority



Federal Register/Vol. 78, No. 127/Tuesday, July 2, 2013/Rules and Regulations

39843

Federal Register/Vol. 78, No. 127/Tuesday, July 2, 2013/Rules and Regulations

Recharge Area (KFWRA). The City operates the site for the purposes of flood control, wildlife conservation, limited access public uses, water conservation, and mineral production. In 2004, the City developed a Buena sta Lake shrew management plan for the site and has managed the area according to this plan since 2005, including surveying for the specie limiting public access, terminating livestock grazing, zoning and managi the entire area as open space, and engaging in water-spreading activities. We do not expect review of this management plan following critical habitat to result in recommendations for changes in shrew conservation. As a result, no additional restrictions to groundwater recharge practices or water supply operations and maintenance are anticipated to result from the designation of critical habitat for the

shrew. (28) Comment: One comment pressed concern that the critical habitat designation may adversely affect the duties of the District to manage the Outlet Canal of the Coles Levee in Unit 4 for the purposes of water delivery an flood control. The comment noted that the current management regime of the Canal and Coles Levee Preserve alread provide conservation benefits to the shrew and that the District is in the process of preparing a detailed management plan for the shrew. In addition, the comment stated that the current management of the artificial pond on the Coles Levee Preserve according to a conservation easement neld by the California Department of Fish and Wildlife is designated to

penefit the shrew.

Our Response: Section 3.4 of the DEA identifies Aera Energy, Inc. as the manager of 223 ac (90 ha) of proposed critical habitat in Unit 4. Consistent with this comment letter, the Environmental Health and Safety Advisor of Aera Energy, Inc. confirmed that the proposed critical habitat is located in a slough within which preserve managers implement onservation for several species including the shrew. The DEA also describes that wells within the proposed Unit are managed under a conservation easement agreement that incorporates conservation practices that are similar those that we recommended through section 7 consultation for other activities. This comment letter adds that management of the Outlet Canal also considers impacts on shrews. It is because activities in Unit 4 are already managed for the conservation of the species that no section 7 consultations have taken place in Unit 4 that consider

the shrew. In the case that a Federal nexus exists triggering section consultation on activities in this area in the future, we may review these activities, including operations of the Outlet Canal or management of the artificial pond or energy developments However, we do not anticipate that critical habitat designation will significantly change the outcome of any section 7 consultations. Although we will fully evaluate the effects of future ederal actions being consulted upon to ensure that the action does not result in adverse modification to designated critical habitat, we expect any recommendations we make to avoid jeopardy to the species will also in most instances avoid adverse modification to critical habitat. (29) Comment: One comment noted

that the DEA statement in section 3.4 that, "Unit 4 is located entirely within the Coles Levee Ecosystem Preserve," incorrect. The commenter stated that therefore the economic analysis likely gnores economic impacts to other andowners and easement holders in

Our Response: The referenced entence in Section 3.4 is corrected in the Final Economic Analysis (FEA) to reflect that Aera Energy manages a portion of Unit 4 as the Coles Levee Consystem Preserve, Activities occurr within Unit 4, however, are currently managed with shrew conservation in mind under various conservation easements and management plans, as described above. Further, we expect that any conservation recommendations we may make as part of consultation on activities in this area in the future would be made regardless of critical habitat designation. Consequently, the error highlighted in this comment does not affect the conclusions of the DEA.
(30) Comment: A comment stated that
the DEA underestimates economic impacts of critical habitat designation, asserting that critical habitat designation restricts the free use of property, including water and water rights, and therefore imposes an opportunity cost on property owners

Our Response: Chapter 2 of the DEA describes the regulatory requirements of critical habitat designation as follows "When critical habitat is designated, section 7 requires Federal agencies to ensure that their actions will not result in the destruction or adverse modification of critical habitat (in addition to considering whether the actions are likely to jeopardize the continued existence of the species)." As such, critical habitat designation does not directly restrict or regulate private activities occurring on private lands

absent Federal funding or permitting. In the case of Buena Vista Lake shrew critical habitat, activities that may result in the destruction or adverse modification of critical habitat would likely also result in jeopardy to the species. Critical habitat is therefore not expected to result in additional ommendations for conservation for the species and does not further restrict, for example water rights, beyond effects generated by the listing of the species. The DEA acknowledges that, in some cases, critical habitat may generate indirect impacts on property owners, for example in the case that the designation riggers changes in State or local regulations or land management practices. The DEA did not, however, dentify such changes as likely to resul from critical habitat designation for the Buena Vista Lake shrew. (31) Comment: A comment stated that

the DEA fails to address the economic report prepared by Dr. Sunding and submitted as a comment to the previous (2004) proposed critical habitat and associated economic analysis. Dr. Sunding concluded that critical habitat for the Buena Vista Lake shrew could "have the potential to exceed \$21.8 llion annually with a present value of

over \$311 million."

Our Response: The analysis developed by Dr. Sunding is based on assumptions regarding restrictions on water access due to the designation of critical habitat. Specifically, the analysis considers a scenario in which the banked water from the Kern River and Friant-Kern Canal in Unit 3 are made unavailable to the Pioneer Project, Kern Water Bank, and Berrenda Mesa Project. The analysis then estimates the "replacement value" of this water at a rate of \$209 per acre-foot for a total of \$9.1 million per year (43,337 acre-feet banked annually). The analysis then evaluates "secondary impacts" resulting from timing of water supply and economic dislocation, assuming a evenue multiplier of 2.2 (essentially bringing the \$209 per acre-foot estimate to \$500 per acre-foot). The resulting sent-value impacts are in excess of \$311 million (\$21.8 million annually)
As described above and detailed in

Chapter 4 of the DEA, critical habitat designation is not anticipated to result in additional conservation for the shrew (i.e., we do not anticipate critical habitat to result in additional restrictions on water access). The assumption that the banked water from the Kern River and Friant-Kern Canal in Unit 3 would b inaccessible because of critical habitat designation is therefore not an expected Consequently, the results of Dr.

Sunding's evaluation are not considered the DEA

39844

comment, proposed Unit 5 consists of two separate legal parcels separated by a north south canal that is capable of receiving water flows through the New Rim Ditch and conveying supplements water to 940 ac (380 ha) of nearby land. In the case that the designation results in the canal becoming not usable, up to 6,400 ac (2,590 ha) of farm ground will be affected. The comment asserted tha this could result in hundreds of thousands of dollars in reconstruction costs for an alternate delivery system in addition to the impact on the 6,400 ac (2,590 ha) of farmland

Our Response: As described above and in Chanter 4 of the DEA critical habitat designation for the shrew is not expected to result in additional restrictions on water use or access. As such, we do not anticipate the need to reconstruct alternate delivery systems because of critical habitat designation

(34) Comment: One comment stated that the DEA fails to appreciate the loss inherent in the need for buffer zones around the critical habitat, which in essence become "unofficial" critical habitat requiring another buffer and so

Our Response: The DEA evaluates potential economic impacts on projects or activities that may result in the destruction or adverse modification of critical habitat. This includes projects or activities outside of the critical habitat area that may affect the primary constituent elements within the critical habitat area. The designation of critical habitat does not inherently result in the creation of buffer zones in areas adjacent to the designated critica habitat, and so would not properly be a subject of analysis in the Economic Analysis at either the draft or final stage. (35) Comment: A comment submitted

by Southern California Gas (SoCalGas) arifies that the San Joaquin Valley (SJV) HCP, if finalized, will incorpo conservation for the Buena Vista Lake shrew as the species is known to occur in this area. The comment notes that page 3–13 of the DEA describes our uncertainty with respect to the nature of Buena Vista Lake shrew conservation measures that SoCalGas plans to incorporate into the HCP. SoCalGas commented that it intends to perform reactivity surveys in suitable Buena Vista Lake shrew habitat, establish exclusion zones around suitable habitat and provide biological monitors during construction, as well as restore or compensate for disturbed habitat

Our Response: The FEA incorporates impacts of critical habitat designation in the clarifications from SoCalGas with respect to the SIV HCP.

36) Comment: One comment stated that the DEA does not recognize costs to selves resulting from the cycle of critical habitat rulemaking and litigation that we identified in the 2005 final rule as taking up a significant portion of the our budget.

Our Response: The purpose of the economic analysis is to identify the ncremental impacts associated with the designation of critical habitat. Although he costs of revising or re-doing critical habitat based on litigation is of concern and can require significant time and resources, we cannot predict when these costs may occur or to what degree in the future. Additionally, identifying and including these types of costs are outside the scope of our requirements for determining the economic impacts for a specific critical habitat

Summary of Changes From the Proposed Rule

In preparing our final designation of critical habitat for the Buena Vista Lake shrew, we reviewed comments received regarding the 2009 proposed designation, the 2012 revised proposed designation, the initial DEA of 2011, and the revised DEA of 2013. We revised the map unit labels in our 2013 document noticing the availability of the revised DEA, and we keep those revised labels in this final designation Additionally, this final designation reflects minor clarifications in the text of the 2012 revised proposal, as well as the following more substantive changes

(1) Under section 4(b)(2) of the Act, the Secretary is excluding proposed Unit 3 (the Kern Fan Recharge Unit), For Based on Other Relevant Impacts,

(2) We have refined our mapping boundaries by removing large canals lacking PCEs from Units 2 and 5 (Goo: Lake and Coles Levee Units).

(3) We evaluated any suggested changes and clarifications we rece from the public during our public comment periods and incorn those changes into this final designation as appropriate

Critical Habitat

Background

Critical habitat is defined in section 3 of the Act as:

(1) The specific areas within the geographical area occupied by the species, at the time it is listed in accordance with the Act, on which are ound those physical or biological (a) Essential to the conservation of the

ecies, and (b) Which may require special management consideration

geographical area occupied by the species at the time it is listed, upon a letermination that such areas a essential for the conservation of the

Conservation, as defined under section 3 of the Act, means to use and the use of all methods and procedures that are necessary to bring an endangered or threatened species to the point at which the measures provided pursuant to the Act are no longer cessary. Such methods and ocedures include, but are not limited to, all activities associated with scientific resources management such a search, census, law enforcement habitat acquisition and maintenance propagation, live trapping, and transplantation, and, in the extraordinary case where population pressures within a given ecosystem cannot be otherwise relieved, may include regulated taking. Critical habitat receives protection

under section 7 of the Act through the requirement that Federal agencies ensure, in consultation with ourselves that any action they authorize, fund, or carry out is not likely to result in the destruction or adverse modification of critical habitat does not affect land ownership or establish a refuge, wilderness, reserve, preserve, or other conservation area. Such designation does not allow the government or public to access private lands, Such designation does not require implementation of restoration, recovery, or enhancement measures by non-Federal landowners. Where a landowner requests Federal agency funding or authorization for an action that may affect a listed species or critical habitat, the consultation requirements of section 7(a)(2) of the Act would apply, but even the event of a destruction or adverse modification finding, the obligation of the Federal action agency and the landowner is not to restore or recover the species, but to implement reasonable and prudent alternatives to avoid destruction or adverse

modification of critical habitat.
Under the first prong of the Act's
definition of critical habitat, areas within the geographical area occupied by the species at the time it was listed are included in a critical habitat designation if they contain physical or

Federal Register/Vol. 78, No. 127/Tuesday, July 2, 2013/Rules and Regulations

Federal Register/Vol. 78, No. 127/Tuesday, July 2, 2013/Rules and Regulations

biological features (1) which are essential to the conservation of the species and (2) which may require special management considerations or rotection. For these areas, critical habitat designations identify, to the extent known using the best scientific and commercial data available, those physical or biological features that are essential to the conservation of the species (such as space, food, cover, and protected habitat). In identifying those physical or biological features within an rea, we focus on the principal biological or physical constituent elements (primary constituent element such as roost sites, nesting grounds, seasonal wetlands, water quality, tide, soil type) that are essential to the conservation of the species. Primary constituent elements are those specific elements of the physical or biological eatures that provide for a species history processes and are essential to

the conservation of the species.

Under the second prong of the Act's definition of critical habitat, we can designate critical habitat in areas outside the geographical area occupied by the species at the time it is listed, upon a determination that such areas are essential for the conservation of the species. For example, an area currently occupied by the species had that was not occupied at the time of listing may be species and may be included in the critical habitat designation. We designate critical habitat in areas outside the geographical area occupied by a species only when a designation limited to its range would be inadequate to ensure the conservation of the onservation of the other order order or other ord

Section 4 of the Act requires that we designate critical habitat on the basis of the best scientific and commercial data available. Further, our Policy on Information Standards Under the Endangered Species Act (published in the Federal Register on July 1, 1994 (59 FR 34271)), the Information Quality Act (section 515 of the Treasury and General Government Appropriations Act for Fiscal Year 2001 (Pub. L. 106-554: H.R. 5658)), and our associated Information Quality Guidelines provide criteria, establish procedures, and provide guidance to ensure that our decisions are based on the best scientific data available. They require our biologists, to the extent consistent with the Act and with the use of the best scientific data available, to use primary and original sources of information as the basis for commendations to designate critical

When we are determining which areas should be designated as critical habitat, special management considerations

our primary source of information is generally the information developed during the listing process for the species. Additional information sources may include the recovery plan for the species, articles in peer-reviewed journals, conservation plans developed yournels, conservation plans developed states and counties, scientific status surveys and studies, biological assessments, other unpublished materials, or experts' opinions or personal knowledge.

Habitat is dynamic, and species may move from one area to another over time. We recognize that critical habitat designated at a particular point in time may not include all of the habitat areas that we may later determine are necessary for the recovery of the species. For these reasons, a critical habitat designation does not signal that habitat outside the designated area is unimportant or may not be needed for recovery of the species. Areas that are important to the conservation of the species, both inside and outside the critical habitat designation, will continue to be subject to: (1) Conservation actions implemented under section 7(a)(1) of the Act. (2) regulatory protections afforded by the requirement in section 7(a)(2) of the Act for Federal agencies to insure their actions are not likely to jeopardize the continued existence of any endangered or threatened species, and (3) section 9 of the Act's prohibitions on taking any individual of the species, including taking caused by actions that affect habitat. Federally funded or permitted projects affecting listed species outside their designated critical habitat areas may still result in jeopardy findings in some cases. These protections and conservation tools will continue to contribute to recovery of this species Similarly, critical habitat designations made on the basis of the best available information at the time of designation will not control the direction and substance of future recovery plans, habitat conservation plans (HCPs), or ther species conservation planning efforts if new information available at the time of these planning efforts calls for a different outcome.

Physical or Biological Features

In accordance with section 3(5)(A(1)) and 4(b)(1)(A) of the Act and regulation at 50 CFR 424.12, in determining which areas within the geographical area occupied by the species at the time of listing to designate as critical habitat, we consider the physical or biological features essential to the conservation of the species and which may require special management considerations or

protection. These include, but are not limited to:

(1) Space for individual and

(1) Space for individual and population growth and for normal behavior;

(2) Food, water, air, light, minerals, or other nutritional or physiological requirements;

(4) Sites for breeding, reproduction, or rearing (or development) of offspring; and

(5) Habitats that are protected from disturbance or are representative of the historical, geographical, and ecological distributions of a species.

distributions of a species.

We derive the specific physical or biological features essential for the Buena Vista Lake shew from studies of this species' habitat, ecology, and life history as described in the Critical Habitat section of the revised proposed rule to designate critical habitat published in the Federal Register on July 10, 2012 (77 FR 40706), and in the information presented below. Additional information can be found in the final listing rule published in the Federal Register on March 5, 2002 (67 FR 10101); in the 2011 5- Year Review and in the Recovery Plain for Upland Species of the San Josquin Valley. California (http://ecos.)ive.gov/j. We have determined that the Buena Vista Lake

Space for Individual and Population Growth and Normal Behavior

Historically, the Buena Vista Lake shrew was recorded in association with perennial and intermittent wetland. nabitats along riparian corridors, marsh edges, and other palustrine (marsh type) abitats in the southern San Joaquir Valley of California. The shrew esumably occurred in the mois habitat surrounding wetland margins in the Kern, Buena Vista, Goose, and Tulare Lakes on the valley floor below elevations of 350 feet (ft) (107 m (m)) (Grinnell 1932, p. 389; Hall 1981, (m) (dilline 1932, p. 393, Hall 1991, p. 38; Williams and Kilburn 1984, p. 953; Williams 1986, p. 13; Service 1998, p. 163). With the draining and conversion of the majority of the Buena Vista Lake shrew's natural habitat from wetland to agriculture, and the channelization of riparian corridors for water conveyance structures, the getative communities associated with the Buena Vista Lake shrew were lost or degraded, and nonnative plant species replaced those associated with the shrew (Grinnell 1932, p. 389; Merce and Morgan, 1991 p. 9; Griggs 1992, p 11; Service 1998, p. 163). Open water does not appear to be necessary for the survival of the shrew. The habitat where

the shew has been found contains areas with both open water and mesic environments (Maldonado 1902, p. 3; Williams and Harpster, 2001 p. 12). However, the availability of water contributes to improved vegetation structure and diversity, which improves cover availability. The presence of water also attracts potential prey species, improving prey diversity and availability.

Current survey information has identified eight areas where the Buena Vista Lake shrew has been found in recent years (Maldonado 2006, p. 16; Williams and Harpster 2001, p. 1; ESRP 2005, p. 11): the former Kern Lake Preserve (Kern Preserve) on the old Kern Lake bed, the Kern Fan water recharge area, the Coles Levee Ecological Preserve (Coles Levee), the Kern National Wildlife Refuge (Kern NWR), the Goose Lake slough bottoms (Goose Lake) the Atwell Island land retirement demonstration site (Atwell Island), the Lemoore Wetland Reserve, and the Semitropic Ecological Reserve (also known as Main Drain or Chicca and Sons). Based on most areas in which Buena Vista Lake shrews have been found, the shrew appears to strongly prefer marshy areas or areas with mois

The single occupied site lacking these characteristics is Atwell Island, which has no standing water or riparian vegetation, and which is surrounded by intensively farmed cropland. As discussed in our proposed critical habitat designation (77 FR 40706), we speculate that shrews may persist at Atwell Island by inhabiting rodent burrows and deep cracks in the soil, both of which may provide additional moisture, invertebrate prey, and cover for the shrews. However, we currently lack sufficient information to determine the long-term suitability of this habitat type for Breast Vista Lake shrews, and of a batterial season of the species and so have not designated the Atwell Island site as critical habitat is essential to the conservation of the species and so have not designated the Atwell Island site as critical abatita.

Food, Water, Air, Light, Minerals, or Other Nutritional or Physiological Requirements

The specific feeding and foraging habits of the Buena Vista Lake shrew are not well known. In general, shrews primarily feed on insects and other animals, mostly invertebrates (flar sanimals, mostly invertebrates (flar sanimals, mostly invertebrates) of the shrew must forage periodically day and night to maintain its high metabolic rate (Burt and Grossenheider 1944, p. 31.

Vegetation in the marshy and moist provide a diversity of structural layers and plant species and likely contribute to the availability of prey for shrews. Therefore, conservation of the shrew should include consideration of the habitat needs of prey species, including structural and species diversity and seasonal availability. Shrew habitat must provide sufficient prey base and cover from which to hunt in an appropriate configuration and proximity to nesting sites. The shrew feeds indiscriminately on available larvae and adults of several species of aquatic and terrestrial insects. An abundance of invertebrates is associated with moist habitats, such as wetland edges, riparian habitat, or edges of lakes, ponds, or drainages that possess a dense vegetative cover (Owen and Hoffmann 1983, p. 3). Therefore, based on the information above, we identify a consistent and diverse supply of invertebrate prey to be an essential component of the biological features essential for the conservation of the Buena Vista Lake shrow

Cover or Shelter

The vegetative communities associated in general with Buena Vista Lake shrew occupancy are characterized by the presence of (but are not limited to): Populus fremontii (Fremont tonwood), Salix spp. (willows). Salicornia spp. (glasswort), Elymus spp. (wild-rye grass), Juncus spp. (rush grass), and other emergent vegetation Service 1998, p. 163). These communities are present at all sites but Atwell Island. In addition, Maldonado (1992 n. 6) found shrews in areas of moist ground that was covered with lea litter and near other low-lying vegetation, branches, tree roots, and fallen logs; or in areas with cool, moist soil beneath dense mats of vegetation that were kept moist by proximity to the water line. He described specific habitat features that would provide suitable habitat for the shrew: (1) Dense vegetative cover; (2) a thick, three dimensional understory layer of vegetation and felled logs, branches, and detritus or debris; (3) heavy understory of leaf litter with duff overlying soils: (4) rimity to suitable moisture; and (5) a year-round supply of invertebrate ev. Williams and Harnster (2001 n 12) determined that, although moist soil in areas with an overstory of willows or cottonwoods appeared to be favored, they doubted that such overstory was

The communities in which Buena Vista Lake shrews have primarily been found are characterized by dense mats of leaf litter or herbaceous vegetation. The insect prey of the shrew also thrives in the dense matted vegetation. Although shrews have also been found at Atwell Island, in an area largely devoid of vegetation but characterized by deep cracks in the soils, little is currently known of the shrew or habitat needs at this site.

meets a tims air.

The Bunna Visita Lake shrew is preyed upon by small mammalian predators as well as by avian predators (Maidonado 1992, p. 7). Dense vegetative structure provides the cover or shelter essential for evading predators. It also serves as habitat for breeding and reproduction, and allows for the protection and rearing of offspring and the growth of adult shrews. Therefore, based on the information above, we identify riparian and wetland communities, and areas with suitable soil moisture that support a complex vegetative structure with a thick cover of leaf litter or dense mats of low-lying vegetation to be the essential components of the physical and biological features essential to the conservation of the species.

Sites for Breeding, Reproduction, or Rearing (or Development) of Offspring

Little is known about the reproductive needs of the Buena Vista Lake shrew. The breeding season begins in February or March and ends in May or June, but can be extended depending on habitat quality and available moisture (Paul Collins 2000, p. 12). The edges of wetland or marshy habitat provide the shrew with a sheltered and hospitable environment, and provide a prey base that enables the shrew to give birth and raise its young. The drase vegetative also lates the shrew to give birth and raise its young. The drase vegetative also allows for the soil moisture necessary for a consistent supply of terrestrial and quatet insect prey (Freas 1990, p. 8; Kirkland 1991, p. 15; Maldonado 1992, p. 3; Maldonado 1992, p. 3; Maldonado 1992, p. 3; Maldonado 21, 213).

Habitats Protected From Disturbance of Representative of the Historical, Geographic, and Ecological Distributions of the Species

Preserving what little habitat remains for the Bunon Vista Lake shrew is crucial to the survival of the species. Many factors negatively impact and restrict the shrew and its habitat, including selenium toxicity, habitat fragmentation, urban development, and the effects of climate change. The combined effects of climate change and habitat fragmentation have pur timmense pressure on species in highly altered or developed areas like the San Incomin



Federal Register/Vol. 78, No. 127/Tuesday, July 2, 2013/Rules and Regulations

Federal Register/Vol. 78, No. 127/Tuesday, July 2, 2013/Rules and Regulations

Valley (Hannah et al. 2005, p. 4). Development, draining of wetlands, or the conversion of areas to agriculture has restricted the species to small islands of habitat with little to no connectivity or opportunity for expansion of its range. Climate change is a particular challenge for a variety of species because the interaction be additional stressors associated with climate change and current stressor could push species beyond their ability to survive (Lovejov 2005, pp. 325-326) including the Buena Vista Lake shrew.

Our analyses under the Endangered Species Act include consideration of ongoing and projected changes in climate. The terms "climate" and "climate change" are defined by the Intergovernmental Panel on Climate Change (IPCC). The term "climate" refers to the mean and variability of different types of weather conditions over time, with 30 years being a typica period for such measurements, although shorter or longer periods also may be used (IPCC 2007a, p. 78). The term "climate change" thus refers to a change in the mean or variability of one or more measures of climate (such as, temperature or precipitation) that persists for an extended period. typically decades or longer, whether the change is due to natural variability, human activity, or both (IPCC 2007a, p

Scientific measurements spanning several decades demonstrate that changes in climate are occurring, and that the rate of change has been faster since the 1950s. Examples include warming of the global climate system, and substantial increases in precipitation in some regions of the world and decreases in other regions. (For these and other examples, see IPCC 2007a, p. 30; and Solomon et al. 2007. pp. 35–54, 82–85). Results of scientific analyses presented by the IPCC show that most of the observed increase in global average temperature since the mid-20th century cannot be explained by natural variability in climate, and is "very likely" (defined by the IPCC as 9 percent or higher probability) due to the observed increase in greenhouse gas (GHG) concentrations in the atmosphere as a result of human activities. particularly carbon dioxide emissions from use of fossil fuels (IPCC 2007a, pp. 5-6 and figures SPM.3 and SPM.4: Solomon et al. 2007, pp. 21–35). Further confirmation of the role of GHGs comes from analyses by Huber and Knutti (2011, p. 4), who concluded it is ly likely that approximately 75

ent of global warming since 1950 as been caused by human activities Scientists use a variety of climate models, which include consideration natural processes and variability, as well as various scenarios of potential levels and timing of GHG emissions, to evaluate the causes of changes already observed and to project future changes in temperature and other climate conditions (Meehl *et al.* 2007, entire; Ganguly *et al.* 2009, pp. 11555, 15558; Prinn *et al.* 2011, pp. 527, 529). All combinations of models and emissions cenarios vield very similar projection: measure of climate change, average global surface temperature (commonly known as global warming), until about 2030. Although projections of the magnitude and rate of warming differ after about 2030, the overall trajectory of all the projections is one of increased global warming through the end of this century, even for the projections based on scenarios that assume that GHG ssions will stabilize or decline Thus, there is strong scientific support for projections that warming will continue through the 21st century, and that the magnitude and rate of change will be influenced substantially by the extent of GHG emissions (IPCC 2007a, pp. 44–45; Meehl *et al.* 2007, pp. 760–764 and 797–811; Ganguly *et al.* 2009, pp. 15555–15558; Prinn *et al.* 2011, pp. a summary of other global projections climate-related changes, such as frequency of heat waves and changes in precipitation; and IPCC 2011 (entire) for a summary of observations and projections of extreme climate events)

Various changes in climate may have direct or indirect effects on species. These effects may be positive, neutral or negative, and they may change over time, depending on the species and other relevant considerations, such as interactions of climate with other variables (e.g., habitat fragmentation) (IPCC 2007, pp. 8–14, 18–19). Identifying likely effects often involves aspects of climate change vulnerability analysis. Vulnerability refers to the degree to which a species (or system) is susceptible to, and unable to cope with, adverse effects of climate change including climate variability and extremes. Vulnerability is a function of the type, magnitude, and rate of climate change and variation to which a species is exposed, its sensitivity, and its adaptive capacity (IPCC 2007a, p. 89; see also Glick *et al.* 2011, pp. 19–22). There is no single method for conducting such analyses that applies to all situations (Glick et al. 2011, p. 3). We use our expert judgment and

appropriate analytical approaches to weigh relevant information, including incertainty in our consideration of

rarious aspects of climate change.

Current climate change projections for terrestrial areas in the Northern Hemisphere indicate warmer air temperatures, more intense recipitation events, and increased summer continental drying (Field et al. 1999, pp. 1–3; Hayhoe et al. 2004, p. 12422; Cavan et al. 2005, p. 6; IPCC 2007, p. 1181). Climate change may lead to increased frequency and duration of severe storms and droughts (McLaughlin et al. 2002, p. 6074; Cook et al. 2004, p. 1015; Golladay et al. 2004 p. 504). Climate projections for smaller subregions such as California remain incertain. However, modeling of hydrological responses to potential climate change in the San Joaquin watershed suggests that the hydrological system is very sensitive to climatic variations on a monthly and annual basis, with changes in crop phenology and water use suggested (Ficklin et al 2009, pp. 25-27). Use of downscaled climate modeling

for the Sacramento-San Joaquin River Basin shows projected warming, with substantial decadal and interannual riability and altered streamflow seasonality in the southern San Joaquin Valley, suggesting that water infrastructure modifications would be needed to address changing conditions (Vanrheenen et al. 2004, pp. 1, 265– 279). Due to the Buena Vista Lake shrew's reliance on dense riparian vegetation and adequate moisture in wetland areas, either increased drying of its home range or changes in water delivery practices that reduce water runoff could negatively affect the shrew while increases in runoff could benefit the shrew. Regardless of the uncertainty of the specific effects of climate change on the Beuna Vista Lake shrew, the current information does point to the general negative effects of areas being dryer and more unpredictable as far as precipitation and water availability. As a result, the effects of climate change overall will most likely be negative for the shrew and its habitat.

Primary Constituent Elements for the Buena Vista Lake Shrew

Under the Act and its implementing regulations, we are required to identify the physical or biological features essential to the conservation of the shrew in areas occupied at the time of listing, focusing on the features' primary constituent elements, Primary constituent elements are those specific elements of the physical or biological features that provide for a species' life

the conservation of the species.

Based on our current knowledge of the physical or biological features sustain the species' life-history processes, we determine that the primary constituent elements specific to

39848

Permanent and intermittent riparian or wetland communities that contain: A complex vegetative structure with a thick cover of leaf litter or dense mats of low-lying vegetation. Associated plant species can include, but are not limited to, Fremont cottonwoods, willows, glasswort, wild-rye grass, and rush grass. Although moist soil in areas with an overstory of willows or cottonwoods appears to be favored, such

overstory may not be essential.

• Suitable moisture supplied by a shallow water table, irrigation, or smalow water table, Irrigation, of proximity to permanent or semipermanent water; and • A consistent and diverse supply of

prey. Although the specific prey species used by the Buena Vista Lake shrew have not been identified, ornate shrews are known to eat a variety of terrestrial and aquatic invertebrates, including amphipods, slugs, and insects.

Special Management Considerations or

When designating critical habitat, we assess whether specific areas within the geographical area occupied by the species at the time of listing contain conservation of the species and which may require special management considerations or protection (16 U.S.C. 1536(3)(5)(A)(i))

All designated critical habitat units
will require some level of managemen to address the current and future threats to the physical and biological features essential to the conservation of the Buena Vista Lake shrew, Special management considerations or protection may be required to minip habitat destruction, degradation, or fragmentation associated with such threats as the following: Changes in the water supply allocations, water diversions, flooding, oil and gas extraction, nonnative vegetation, and agriculture. For example, the Coles Levee area is within the boundaries of a proposed oil and gas exploration proposal. Agricultural pressures to convert land to agriculture remain in the southern San Joaquin Valley, with agricultural conversion to orchards noted to have occurred recently in the general area. The designated units are located in

areas characterized by large-scale

agricultural production, and consequently, the units may be expose to a number of pesticides, which could detrimentally impact the species. The Buena Vista Lake shrew currently exists on small remnant patches of natural habitat in and around the margins of a landscape that is otherwise dominated by agriculture. The Buena Vista Lake shrew could be indirectly exposed to pesticides from drift during spraying o crops where pesticide application measures to prevent drift are not followed, or potentially directly exposed during herbicide treatment of canal zones and ditch banks, wetland or riparian edges, or roadsides where shrews might exist. Reduced reproduction in Buena Vista Lake shrews could be directly caused by pesticides ingested through grooming, and secondarily from feeding on contaminated insects (Sheffield and toxicants, including pesticides and heavy metals, have been shown to negatively affect insectivores, including shrews, that have a high basal metabolism and tight energy balance Treatment-related decreases in invertebrate prev availability may be especially significant to such insectivore populations (Ma and Talmage 2001, pp. 133–152).

The Buena Vista Lake shrew also faces high risks from random catastrophic events (such as floods or drought) (Service 1998, p. 163). The low numbers of Buena Vista Lake shrews located in small isolated areas increases the risk of a random catastrophic event eliminating entire populations or severely diminishing Buena Vista Lake shrew numbers to the point that recovery is precluded. These threats and others mentioned above could render the habitat less suitable for the Buena Vista Lake shrew by washing away leaf litter and complex vegetation structure (floods) or drying wetland habitat so that vegetative and prev communities die (drought), and special management may be needed to address these threats. In summary, the critical habitat units

identified in this designation may require special management considerations or protection to provide a functioning hydrological regime to maintain the requisite riparian and wetland habitat, which is essential in providing the space and cover necessar o sustain the entire life-cycle needs of the shrew, as well as its invertebrate prey. Changes in water supply could result in the alteration of the moisture regime, which could lead to reduced water quality or hydroperiod, loss of suitable invertebrate supply for feeding, and loss of complex vegetative structure special management considerations due o ongoing pressures for agricultural conversion and oil and gas exploration, and pesticide use, and vulnerabilities associated with low population size and population fragmentation.

Criteria Used To Identify Critical

As required by section 4(b)(2) of the Act, we used the best scientific data available to designate critical habitat We reviewed available information pertaining to the habitat requirements of this species. We designated units based elements of physical or biological features being present to support the shrew's life processes.

In accordance with the Act and its implementing regulation at 50 CFR 424.12(e), we considered whether designating additional areas—outside those occupied at the time of listing would be necessary to ensure the nservation of the species. At the time of listing, we were aware of four locations (Kern Lake, Kern National Wildlife Refuge, Coles Levee, and the Kern Fan Water Recharge Area) where the Buena Vista Lake shrew was extant, but we also noted that additional remnant patches of wetland and riparian habitat within the Tulare Basir had not been surveyed and might support the shrew (67 FR 10101, 10103) We considered the geographical area occupied by the species to include all areas of remnant wetland and riparian habitat within the Tulare Basin. Shrews were also known from Atwell Island 'ulare County (Williams and Harpster 2001, pp. 13, 14), but had not been identified as Buena Vista Lake shrews at that time. In January 2003, a fifth site, Goose Lake, was surveyed and Buena Vista Lake shrews were also identified at this location (ESRP 2004, p. 8). The Goose Lake Unit was included in the original proposal to designate critical habitat (69 FR 69578). The Lemoore and Semitropic sites were first surveyed for the Buena Vista Lake shrew in April 2005, and Buena Vista Lake shrew were captured at these sites (ESRP 2005

We are only designating areas within the geographical area occupied by the ies at the time of listing in 2002. We include as occupied those areas that meet the following two conditions: (1) They contain the physical or biological features that are essential to the conservation of the species, and (2) they were identified as occupied in th original listing documents or later confirmed to be occupied after 2002

Federal Register/Vol. 78, No. 127/Tuesday, July 2, 2013/Rules and Regulations

We consider critical habitat units in which shrews were first found after 2002 (units 2, 6 and 7) to have been occupied at time of listing, because the likelihood of dispersal to such areas after listing is very low, and because no surveys had been conducted in those areas prior to listing. Shrews, in general, have small home ranges in which they spend most of their lives, and generally exhibit a high degree of site-attachment Males and juveniles of some species have been documented to disperse during the breeding season, with movement within a season varying between species from under 10 feet (a few meters) to, in one case, documenter movement of 0.5 mi (800 meters) within a year (Churchfield 1990, pp. 55, 56). single year, half a mile would be the most we would reasonably expect a group of shrews (or a pregnant female) to disperse. No critical habitat unit is in such close proximity to other units or occupied areas. Accordingly, any shrev populations found in a given unit after listing can be assumed to have been present in those areas prior to listing, barring evidence to the contrary such as prelisting surveys. All proposed units retain wetland or riparian features and are within the Tulare Basin, the described historical range of the Buena

Vista Lake shrew.
We identified the designated lands based on the presence of the primary constituent elements described above, coupled with occupancy by the shrew (as established by sighting of shrews at the location). These criteria yielded seven units, which we proposed for designation on July 10, 2012 (77 FR 40706). As discussed above, the only occupied site not proposed for designation was Atwell Island, because of its lack of the physical or biological features determined to be essential to the conservation of the species. Because we consider all designated units to have been occupied at the time of listing, we consider them to meet all the first pron of the Act's definition of critical habitat (16 U.S.C. (3)(5)(A)(i), see Background

We also consider all such designated areas to be essential for the conservation of the shrew. Within the historical range of the shrew, these seven units represent the only known remaining areas that contain both extant shrew populations and the PCEs on which the conservation of those populations depends. Additionally, by protecting a variety of habitats and conditions that contain the PCEs, we will increase the ability of the shrew to survive stochastic environmental events (fire, drought, or flood), or demographic (low

recruitment), or genetic (inbreeding) problems. Suitable habitat within the historical range is limited, although conservation of substantial areas of remaining habitat in the Semitropic ar is expected to benefit the shrew emaining habitats are vulnerable to both anthropogenic and natural threats. Also, these areas provide habitats essential for the maintenance and growth of self-sustaining populations of shrews throughout their range. Because all the units are essential to the conservation of the shrew, any units that may subsequently be determined to have been unoccupied at time of listing (based on new information, for nstance), will continue to function as critical habitat under the second prong of the Act's critical habitat definition (16 U.S.C. (3)(5)(A)(ii)).

Methodology Overview

As required by section 4(b)(2) of the Act and regulations at 50 CFR 424.12, we used the best scientific and commercial data available to determine the specific areas within the geographical area occupied by the species at the time of listing, on which are found those physical and biological features that are essential to the onservation of the shrew and which may require special management. This included data and information contained in, but not limited to, the proposed and final rules listing the shrew (65 FR 35033 June 1 2000: 67 FR 10101, March 6, 2002); the Recovery Plan for Upland Species of the San Joaquin Valley, California (Service 1998); the original proposed critical habitat designation (69 FR 51417. August 19, 2004); the 5-year status review for the shrew (Buena Vista Lake Ornate Shrew 5-Year Review: Summary and Evaluation, Service 2011); research and survey observations published in peer-reviewed articles (Grinnell 1932 1933; Hall 1981; Owen and Hoffman 1983; Williams and Kilburn 1984; Williams 1986: Maldonado et al. 2001 and Maldonado et al. 2004); habitat and wetland mapping and other data collected and reports submitted by biologists holding section 10(a)(1)(A) recovery permits; biological assessmen provided to us through section 7 consultations; reports and documents that are on file in our field office (Center for Conservation Biology 1990; Maldonado et al. 1998; ESRP 1999 ESRP 2004; ESRP 2005; and Maldonado 2006); personal discussions with experts inside and outside of our agency with extensive knowledge of the shrew and habitat in the area; and information received during all previous comment

originally proposed were delineated by creating roughly defined areas for each unit by screen-digitizing polygons (map units) using ArcView (Environmental Systems Research Institute, Inc. (ESRI)), a computer Geographic Information System (GIS) program. The polygons were created by overlaying current an historical species location points (California Natural Diversity Database (CNDDB) 2004), and mapped wetland habitats (California Department of Water Resources 1998) or other wetland imagery (satellite aerial photography (CNES/SPOT Image Corporation 1993– 2000) and Digital Ortho-rectified Quarter Quadrangles (DOQQs) (USGS 1993–1998) for areas containing the Buena Vista Lake shrew. We utilized GIS data derived from a variety of Federal, State, and local agencies, and from private organizations and individuals. To identify where essential habitat for the shrew occurs, we evaluated the GIS habitat mapping and species occurrence information from the CNDDB (2004). We presumed occurrences identified in CNDDB to be extant unless there was affirmative documentation that an occurrence had been extirpated. We also relied on unpublished species occurrence data contained within our files, including section 10(a)(1)(A) reports and biological assessments, on site visits and on visual habitat evaluation in areas known to have shrews, and in areas within the historical ranges that had potential to contain shrew habitat.

For the five units, the polygons of identified habitat were furthe evaluated. Several factors were used to more precisely delineate the proposed critical habitat units from within these roughly defined areas. We reviewed any information in the Recovery Plan for Upland Species of the San Joaquin Valley, California (Service 1998), other peer-reviewed literature or expert inion for the shrew to determine if the designated areas would meet the species' needs for conservation and whether these areas contained the appropriate primary constituent ements. We refined boundaries using satellite imagery, soil type coverages, vegetation land cover data, and agricultural or urban land use data to eliminate areas that did not contain the appropriate vegetation or associated native plant species, as well as features such as cultivated agriculture fields, development, and other areas that are unlikely to contribute to the

conservation of the shrew.

For the revision of the Coles Levee Unit, and the addition of the Lemoore

Federal Register/Vol. 78, No. 127/Tuesday, July 2, 2013/Rules and Regulations

and Semitropic Units, we used shrew and Semitropic Units, we used shrew occurrence data collected by ESRP (Maldonado 2006, pp. 24–27; Phillips 2011), projected data within ArcView (ESRI), and delineated unit polygons. The polygons were created by overlaying species location points (Phillips 2011) onto NAIP imagery (aerial photography) (National Agriculture Imagery Program 2012) to identify wetland and vegetation features, such as vegetated canals. canals with cleared vegetation, vegetated sloughs, agricultural fields, and general changes in vegetation and land type. We also projected the original proposed units onto NAIP imagery and gain used additional GIS data derived m a variety of Federal, State, and local agencies.

39850

When determining critical habitat boundaries within this final rule, we made every effort to avoid including developed areas such as lands covered by buildings, pavement, and other structures because such lands lack physical or biological features for the shrew. The scale of the maps we

prepared under the parameters for publication within the Code of Federal Regulations may not reflect the exclusion of such developed lands. Any such lands inadvertently left inside critical habitat houndaries shown on the maps of this final rule have been excluded by text in the rule and are not designated as critical habitat. Therefore a Federal action involving these lands will not trigger section 7 consultation with respect to critical habitat and the requirement of no adverse modification unless the specific action would affect the physical or biological features in the adjacent critical habitat.

The critical habitat designation is defined by the map or maps, as modified by any accompanying regulatory text, presented at the end of this document in the rule portion. We include more detailed information on the boundaries of the critical habitat designation in the preamble of this document. We will make the coordinates or plot points or both on which each map is based available to the public on http://

www.regulations.gov at Docket No. FWS-R8-ES-2009-0062, on our Internet sites http://ecos.fws.gov/ speciesProfile/profile/ peciesProfile.action?spcode=A0DV, nd at the field office responsible for the designation (see FOR FURTHER INFORMATION CONTACT above)

Final Critical Habitat Designation

We are designating six units as critica habitat for the Buena Vista Lake shrew. The critical habitat areas described low constitute our best assessment at this time of areas that meet the definition of critical habitat. Those six units are: (1) Kern National Wildlife Refuge Unit, (2) Goose Lake Unit, (4) Coles Levee Unit, (5) Kern Lake Unit, (6) Semitropic Ecological Reserve Unit, and (7) Lemoore Wetland Reserve Unit. Note that proposed Unit 3 (the Kern Fan Water Recharge Unit) has been excluded from final designation due to the existing habitat conservation plan (see Exclusions, below). All units are occupied by the subspecies

TABLE 1-CRITICAL HABITAT UNITS FOR THE BUENA VISTA LAKE SHREW

Critical habitat unit	Size of area in acres (Hectares)				
	Total	Federal	State	Local	Private
Kern National Wildlife Refuge Unit					
Subunit 1A	274 (111)	274 (111)			
Subunit 1B	66 (27)	66 (27)			
Subunit 1C	47 (19)	47 (19)			
2. Goose Lake Unit					
Subunit 2A	159 (64)				159 (64)
Subunit 2B	1,115 (451)				1,115 (451
Coles Levee Unit	270 (109)		46 (19)	6 (2)	217 (88)
5. Kern Lake Unit				- (-)	()
Subunit 5A	34 (14)				34, (14)
Subunit 5B	51 (21)	***************************************			51 (21)
Semitropic Ecological Reserve Unit	372 (151)		3456 (140)		27 (11)
7. Lemoore Wetland Reserve Unit	97 (39)				97 (39)
Total	2,485 (1,006)	387 (157)	391 (159)	6 (2)	1,700 (688)

Note: Area sizes may not sum due to rounding

We present brief descriptions of all units, and reasons why they meet the definition of critical habitat for the Buena Vista Lake shrew below

Unit 1: Kern National Wildlife Refuge

Unit 1 consists of a total of approximately 387 ac (157 ha). The Kern NWR Unit is completely comprised of Federal lands, and is located within the Kern NWR in northwestern Kern County. The Kern NWR Critical Habitat Unit consists of approximately 274 ac (111 ha); subunit

1B is 66 ac (27 ha); and subunit 1C is 47 ac (19 ha). The unit was occupied at the time of listing, is currently occupied, and contains the physical and biological features that are essential to the conservation of the shrew. Shrew habitat in Unit 1 receives water from the California Aqueduct. One of the areas where Buena Vista Lake shrews are present has standing water from September 1 through approximately April 15. After that time, the trees in the area may receive irrigation water so the area may possibly remain damp through approximately 3 months during the

summer. Another area of known Buena Vista Lake shrew occurrences has standing water from the second week of August through the winter and into early July, and is only dry for a short time during the summer. Buena Vista Lake shrew have been captured in remnant riparian and slough habitat at the Refuge (Service 2005, pp. 48, 49).

Like all the critical habitat units we are designating here (see Criteria Used to Designate Critical Habitat, above), this unit is essential to the conservation of the shrew because it is occupied, and because the subunits include riparian habitat that contain the appropriate

October 2019

California High-Speed Rail Authority



Federal Register/Vol. 78, No. 127/Tuesday, July 2, 2013/Rules and Regulations

Federal Register/Vol. 78, No. 127/Tuesday, July 2, 2013/Rules and Regulations

physical or biological features and primary constituent elements for the shrew. Populus fremontil trees (Fremont cottonwood) and Salix spp. (willow) are the dominant woody plants in riparian areas. Additional plants include bulrushes, cattalls, funcus spp. (rushes), Heleocharis polustris (spike rush), and Sogittaria longiloba (arrowhead). Other plant communities on the refuge that support shrews are valley iodine bush scrub, dominated by iodine bush, seepweed, Frankenia salina (alkali heath), and saliced are strub, which is dominated by Tamarix spp. (salt cedar), beth of these communities occupy sites with moist, alkaline soils.

The Kern NWR completed a

Comprehensive Conservation Plan (CCP) for the Kern and Pixley NWRs in February 2005 (Service 2005, pp. 1– 103). The CCP provides objectives for maintenance and restoration of Buena Vista Lake shrew habitat on the Kern NWR. Objectives listed in the CCP include: completing baseline censuse and monitoring for the shrew; enhancement and maintenance of the 215-ac (87-ha) riparian habitat through regular watering to provide habitat for riparian species including the shrew and additional restoration of 15 ac (6 ha of riparian habitat along canals in a portion of the Refuge to benefit the shrew and riparian bird species (Ser 2005, pp. 84, 85). The physical and biological features essential to the conservation of the species in this unit may require special management considerations or protection to address threats from nonnative species such as salt cedar, and from changes in hydrology due to offsite water management.

Unit 2: Goose Lake Unit

The Goose Lake Unit consists of a total of approximately 1,274 ac (515 ha) of private land, and is located about 10 mi (16 km) south of Kern NWR in northwestern Kern County, in the historical lake bed of Goose Lake. The Goose Lake Unit consists of two subunits: Subunit 2A contains 159 ac (64 ha), and Subunit 2B contains 1.115 ac (451 ha). We consider that the unit was occupied at the time of listing and assume that it was not identified as cupied at that time because it had not vet been surveyed for small mammals. In January 2003, when the area was first surveyed for small mammals, approximately 6.5 ac (2.6 ha) of potential shrew habitat located along he Goose Lake sloughs were surveyed (ESRP 2004, p. 8), resulting in the capture of five Buena Vista Lake shrew The maximum distance between two hrew captures was 1.6 mi (2.6 km),

suggesting that Buena Vista Lake shrews are widely distributed on the site. The unit has been determined to have the necessary physical or biological features present and therefore meets the definition of critical habitat under section 3[5](A)(i) of the Act. The unit was included in the 2004 proposed critical habitat designation.

Although we continue to presume

Although we continue to presume that the unit meets the definition of critical habitat under section 3(5)(A)(1) of the Act (prong 1), we are also designating the unit under section 3(5)(A)(1) of the Act (prong 2). As discussed above under Criteria Used Testing Used

In the past, Buena Vista Lake shrew habitat in this unit experienced widespread losses due to the diversion of water for agricultural purposes. However, small, degraded examples of freshwater marsh and riparian communities still exist in the area of Goose Lake and Jerry Slough (a portion of historical Goose Slough, an overflow channel of the Kern River), allowing shrews to persist in the area. Dominant vegetation along the slough channels ncludes frankenia, iodine bush, and eepweed. The northern portion of the unit consists of scattered mature joding bush shrubs in an area that has relatively moist soils. The southern portion of the unit is characterized by dense mat of saltgrass and clumps of iodine bush and seepweed. A portion of the unit currently exhibits inundation and saturation during the winter months. Dominant vegetation in these reas has included cattails, bulrushes, nd saltgrass.

The area consisting of the former bed

and the second state of the former bed of Coose I ske is managed by the Semitropic Water Storage District (WSD) as a ground-water recharge basin. Water from the California Aqueduct is transferred to the Goose Lake area in years of abundant water, where it is allowed to recharge the aquifer that is used for irrigated agriculture. At the time that the unit was originally proposed, the landowners, in cooperation with Ducks Unlimited, Inc. and Semitropic WSD, proposed to create and restore habitat for waterfowl in the unit area; wetland restoration that we expected to substantially increase the

quantity and quality of Buena Vista Lake shrew habita on the site. Restoration activities were completed the last 6 years. The physical and biological features essential to the conservation of the species in this unit may require special management considerations or protection to address threats from nonnative species such as salt cedar, from recreational use, and from changes in hydrology due to water management and maintenance of water conveyance facilities. No conservation agreements currently cover this land.

Unit 3: Kern Fan Recharge Unit

The Kern Fan Recharge Unit was excluded under section 4(b)(2) of the Act. See Exclusions section below.

Unit 4: Coles Levee Unit

approximately 270 ac (109 ha) in Kern County, of which 217 ac (88 ha) is owned by Aera Energy. An additional 46 ac (19 ha) are State lands within the Tule Elk Reserve, and 6 ac (2 ha) are part of a Kern County park. The unit is located northeast of Tupman Road near the town of Tupman, is directly northeast of the California Aqueduct, and is largely within the Coles Levee Ecosystem Preserve, which was stablished as a mitigation bank in 1992. in an agreement between Atlantic Richfield Company (ARCO) and CDFW. The preserve serves as a mitigation bank to compensate for the loss of habitat for listed upland species; the Buena Vista Lake shrew is not a covered species. ARCO had been issued an incidental take permit under section 10(a)(1)(B) of the Act for the Coles Levee Ecological Preserve Area (Service 2001, p. 1). However, the take authorizat provided by the permit lapsed when ARCO sold the property to the current owner and the permit was not transferred. Habitat on the preserve consists mostly of highly degraded upland saltbush and mesquite scrub and is interlaced with slough channels for the historical Kern River fan where the river entered Buena Vista Lake from the northeast. Most slough channels are dry except in times of heavy flooding. This site runs parallel to the Kern River bed and contains approximately 2 mi (3.2 km) of much-degraded riparian vegetation along the Kern River.

A manmade pond, which was constructed in the late 1990s or early 2000s, is located within the unit. Water from the adjacent oil fields is constantly pumped into the basin. Vegetation includes bulrushes. Urtica dioica (stinging nettle). Baccharis salicifolia (mulefat), salt grass. Atriplex lentiformis (quailbush), and Conium maculatum

(poison hemlock). A few willows and Fremont cottonwoods are scattered throughout the area.

39852

througnoit the area.

In the 2009 proposed rule (74 FR in the 2009 proposed 214 ac (87 ha) of critical habitat as the Coles Levee Unit. In this unit, Buena Vista Lake shrews were unit, Buena Vista Lake shrews were unit that was adjacent to a stough, and were close to the vater's edge where there was abundant ground cover but little or no camopy cover. The unit is delineated in a general southeast to northwest direction, along both sides of the Kern River Flood Channel and Outlet Canal, which runs through the Preserve.

During a construction project in the summer of 2011, two Buena Vista Lake shrews were found just north of the previous northerly boundary of the unit. We have therefore extended the unit boundary along both sides of the canal to encompass the contiguous riparian habitat to the point where water is no longer retained and riparian vegetation essentially stops, thereby including riparian habitat along the Outlet Canal within the Tule Elk Reserve.

This unit is essential to the conservation of the species because it was occupied at the time of listing (87 FR 10102), is considered currently occupied, and includes willow-cottonwood riparian habitat that contains the PCEs. The physical and biological features essential to the conservation of the species in this unit may require special management considerations or protection to address associated with projects to tie-in water conveyance facilities to the California Aqueduct and oil and gas-related activities, including pipeline projects. The area adjacent to Coles Levee is a site of active gas and oil production, and the Coles Levee Int is within an area that was recently proposed for additional oil and gas exploration.

Unit 5: Kern Lake Uni

The Kern Lake Unit is approximately 85 a (25 ha) in size, and is located at the edge of the historical Kern Lake, approximately 16 miles south of Bakersfield in southwestern Kern County. This unit lies between Hwy 99 and Interstate 5, south of Herring Road near the New Kim Ditch. The Kern Lake Unit consists of two subunits: Subunit 56 contains 51 ac (21 ha). The unit was coupled at the time of listing, is of contains 51 ac (21 ha). The unit was coupled at the time of listing, is of contains 51 ac (21 ha). The unit was coupled at the case of two subunits: Subunit for the conservation of the Buena Vista Lake shew. Since the advent of reclamation

and development, the surrounding lands have seen intensive cattle and sheep ranching and, more recently, cotton and alfalfa farming. Currently, Kern Lake itself is generally a dry lake bed; however, the unit contains wet alkali meadows and a spring-fed pond known as "Gator Pond," which is located near the shoreline of the lake bed. A portion of the runoff from the surrounding hills travels through underground aquifers, surfacing as artesian springs at the pond. The heavy clay soils support a distinctive assemblage of native species, providing an island of native vegetation situated among agricultural lands. The unit contains three ecologically significant natural communities: freshwater marsh, alkali meadow, and foline bush scrub.

This unit is essential to the conservation of the species because it is currently occupied and includes habitat that contains the PCEs identified for the shrew. The Kern Lake area was formerly managed by the Nature Conservancy for the J.G. Boswell Company, and was once thought to contain the last venating population of the Buena Vista Lake shrew.

The physical and biological features sesential to the conservation of the species in this unit may require special management considerations or protection to address threats from reductions in water delivery, from effects of surrounding agricultural use, and from industrial and commercial development. This area does not have a conservation easement and is managed by the landowners. We are unaware of any plans to develop this site; however, it is within a matrix of lands managed for agricultural production.

Unit 6: Semitropic Ecological Reserve

The Semitropic Ecological Reserve Unit is approximately 372 ac (151 ha) in size and is located about 7 mi (11 km) south of Ken NWR and 7 mi (11 km) north of the Goose Lake Unit along the Main Drain Canal in Kern County, It is bordered on the south by State Route 46, approximately 2 mi (2 km) east of the intersection with Interstate 5. The CDFW holds 345 ac (140 ha) under fee title, and manages the area as part of the Semitropic Ecological Reserve. An additional 27 ac (11 ha) of the unit are private land.

We consider that the unit was occupied at the time of listing and assume that it was not identified as occupied at that time because it had not yet been surveyed for small mammals (see Criteria Used To Identify Critical Habitat). Buena Vista Lake shrews were identified in the unit on April 27, 2005,

when it was first surveyed for small mammals (ESRP 2005, pp. 10–13). At that time, Buena Vista Lake shrews were found in the southwestern portion of the unit, next to the Main Drain Canal. The unit has been determined to have the necessary PCEs present and therefore meets the definition of critical habitat inder section 3(5)(A)(i) of the Act Although we presume that the unit meets the definition of critical habitat under section 3(5)(A)(i) of the Act, we are also designating the unit under section 3(5)(A)(ii) of the Act. Even if the unit was not occupied at the time of listing, it is essential for the conservation of the Buena Vista Lake shrew due to its location approximately midway between Units 1 and 2, and location near the southern edge of remnant natural wetland and riparian habitat. The unit is also essential for the conservation of the shrew because it is considered to be currently occupied, and contains a matrix of riparian and wetland habitat, including riparian habitat both along the canal and within and adjacent to oxbow and slough

The major vogetative associations at the site are valley salithush scrub and valley sink such. Valley salithush scrub sis found within the relatively well-drained soils at slightly higher deviations, and the valley sink scrub is found in the heavier clay soils of sound in the heavier clay soils found in the heavier clay soils found in the heavier clay soils bound in the site of the bound of the heavier clay soil bound in the site of the bound of the heavier clay soil bound in the said b

The physical and biological features essential to the conservation of the species in this unit may require special management considerations or protection to address threats from ongoing oil and gas exploration and development, ongoing conversion of natural lands for agricultural development, the construction of the contract of the contract of the contract lands of the contract of the contract lands are subject to coccasional range trespass by sheep and cattle (CDFW 2012). State lands in the unit were acquired under the provisions of the Metro Bakersfield Habitat Conservation Plan (HCP), and are managed for listed upland species. Location of the Main Drain Canal in the unit, and the presence of welfand

Federal Register / Vol. 78, No. 127 / Tuesday, July 2, 2013 / Rules and Regulations

39854

Federal Register/Vol. 78, No. 127/Tuesday, July 2, 2013/Rules and Regulations

features are expected to benefit the shrew, although the shrew is not a covered species under the HCP. The State does not yet have a managemen plan for the Semitropic Ecological

Unit 7: Lemoore Wetland Reserve Unit

The Lemoore Wetland Reserve Unit, 97 ac (39 ha) in size, is located east of the Lemoore Naval Air Station and is mi (6 km) west of the City of Lemoore in Kings County. The unit is bounded along the southern border by State Route 198, and on the north and west sides by a bare water-conveyance canal The unit is managed by the Natural Resources Conservation Service for waterfowl enhancement. We consider that the unit was

occupied at the time of listing and that it was not identified as occur time because it had not yet been surveyed for small mammals (see Criteria Used To Identify Critical Habitat). Buena Vista Lake shrews were identified in the unit in April 2005. when it was first surveyed for small mammals (ESRP 2005, pp. 10-13). The unit has been determined to have the necessary PCEs present and, therefore meets the definition of critical habitat under section 3(5)(A)(i) of the Act. Although we presume that the unit meets the definition of critical habitat under section 3(5)(A)(i) of the Act, we are also designating the unit under section 3(5)(A)(ii) of the Act. The unit is essential for the conservation of the shrew due to its location at the northernmost extent of the subspecies range and its geographic isolation from other units, due to occupancy, and due o remnant natural wetland and riparia

habitat that contains the PCEs.

The site is part of an area that was created to provide a place for city storn water to percolate and drop potential contaminants to shield the Kings River during years of flood runoff. Portions of the area are flooded periodically, forming fragmented wetland

communities throughout the area.

The plant communities of the
Lemoore Wetland Reserve Unit include a mixture of vegetation communities: nonnative grassland, vernal marsh, and elements of valley sink scrub. Commonly occurring plants include Brassica nigra (black mustard), red brome, B. hardeaceus (soft chess). saltgrass, alkali heath, rushes, Lactuce serriola (prickly lettuce), rabbitfoot rass, cottonwood, Rumex crispus (curl ock), Salix ssp. (willow), Scirpus ssp (bulrush), Sonchus oleraceus (commo sowthistle), cattails, foxtail fescue and Xanthium strumarium (cocklebur). This unit is essential to the conservation of

the species because it is currently identified for the shrew

Effects of Critical Habitat Designation Section 7(a)(2) of the Act require

Section 7 Consultation

Federal agencies, including ourselves, t ensure that any action they fund authorize, or carry out is not likely to jeopardize the continued existence of any endangered or threatened species or result in the destruction or adverse modification of designated critical habitat of such species. In addition, section 7(a)(4) of the Act requires Federal agencies to confer with us on any agency action which is likely to jeopardize the continued existence of any species proposed to be listed under the Act or result in the destruction or adverse modification of proposed critical habitat.

Decisions by the 5th and 9th Circuit Courts of Appeals have invalidated our regulatory definition of "destruction or dverse modification" (50 CFR 402.02) see Sierra Club v. U.S. Fish and Wildlife Service et al. 245 F 3d 434 442 (5th Cir. 2001) and Gifford Pinchot Task Force v. U.S. Fish and Wildlife Service, 378 F. 3d 1059 (9th Cir. 2004)), and we lo not rely on this regulatory definition when analyzing whether an action is likely to destroy or adversely modify critical habitat. Under the statutory provisions of the Act, we determine destruction or adverse modification on the basis of whether, with implementation of the proposed Federal action, the affected critical habitat would continue to serve its intended servation role for the species.

If a Federal action may affect a listed species or its critical habitat, the responsible Federal agency (action agency) must enter into consultation with us. Examples of actions that are subject to the section 7 consultation process are actions on State, tribal ocal, or private lands that require a Federal permit (such as a permit from the U.S. Army Corps of Engineers unde ection 404 of the Clean Water Act (33 U.S.C. 1251 et seq.) or a permit from ourselves under section 10 of the Act) or that involve some other Federal ion (such as funding from the Federa Highway Administration, Federal Aviation Administration, or the Federal Emergency Management Agency). Federal actions not affecting listed pecies or critical habitat, and actions on State, tribal, local, or private lands that are not federally funded or authorized, do not require section 7

As a result of section 7 consultation we document compliance with the requirements of section 7(a)(2) through our issuance of

(1) A concurrence letter for Federal actions that may affect, but are not likely to adversely affect, listed species or critical habitat; or

(2) A biological opinion for Federa actions that may affect, and are likely to adversely affect, listed species or critical

When we issue a biological opinion concluding that a project is likely to icopardize the continued existence of a isted species, or destroy or adversely modify critical habitat, we provide reasonable and prudent alternatives for the project, if any are identifiable. The alternatives identify how the likelihood of jeopardy to the species, or destruction or adverse modification of critical nabitat, may be avoided. We define asonable and prudent alternatives (at 50 CFR 402.02) as alternative actions ntified during consultation that:

(1) Can be implemented in a manne asistent with the intended purpose of

(2) Can be implemented consistent with the scope of the Federal agency's legal authority and jurisdiction

(3) Are economically and technologically feasible, and

(4) Would, in the Director's opinion avoid the likelihood of jeopardizing the continued existence of the listed species or avoid the likelihood of destroying or adversely modifying critical habitat

Reasonable and prudent alternatives can vary from slight project modifications to extensive redesign or relocation of the project. Costs associated with implementing a reasonable and prudent alternative are similarly variable.

Regulations at 50 CFR 402.16 require Federal agencies to reinitiate consultation on previously reviewed actions in instances where we have isted a new species or subsequent designated critical habitat that may be affected and the Federal agency has retained discretionary involvement or control over the action (or the agency's discretionary involvement or control is authorized by law). Consequently, Federal agencies sometimes may need to us on actions for which formal consultation has been completed, if those actions with discretionary involvement or control may affect subsequently listed species designated critical habitat.

Application of the "Advers Modification" Standard

The key factor related to the adverse modification determination is whether. with implementation of the proposed Federal action, the affected critical habitat would continue to serve its intended conservation role for the species. Activities that may destroy or adversely modify critical habitat are those that alter the essential physical o biological features to an extent that appreciably reduces the conservation value of critical habitat for the Buena Vista Lake shrew

Section 4(b)(8) of the Act requires us to briefly evaluate and describe, in any proposed or final regulation that designates critical habitat, activities involving a Federal action that may destroy or adversely modify such habitat, or that may be affected by such designation. We list examples of such activities below. All such activities would also trigger consultation in the absence of critical habitat, as required by section 7(a)(2) of the Act, in order to avoid jeopardizing the continued existence of the subspecies. Activities that may affect critical habitat, when carried out, funded, or authorized by a Federal agency, should result in consultation for the shrew. These activities include, but are not limited to

(1) Actions carried out, permitted or unded by Federal agencies that would affect the delivery of water to riparian or wetland areas within critical habitat. Such activities could include damming, diversion, and channelization. These tivities could eliminate or reduce the habitat necessary for the reproduction. sheltering, or growth of Buena Vista Lake shrews.

(2) Groundbreaking activities within critical habitat, as carried out, nermitted or funded by Federal agencies. Such activities could include construction of roads or communication towers, Superfund site cleanup, and projects to control erosion or flooding. These activities could eliminate or reduce the complex vegetative structure, soil moisture, or prey base necessary for reproduction, sheltering, foraging, or growth of Buena Vista Lake shrews.

(3) Activities carried out, permitted, or funded by Federal agencies that could affect water quality within critical habitat, including the deposition of silt. Such activities could include placement of fill into wetlands or discharge of oil or other pollutants into streams. These activities could eliminate or reduce the habitat and prey base necessary for the reproduction, feeding, or growth of Buena Vista Lake shrews

(4) Activities carried out on critical bitat designated on Federal lands (Unit 1) that could reduce the complex prey base of critical habitat. Such activities could include fire management actions or invasive species removal. These activities could eliminate or reduce the habitat or prev base necessary for reproduction sheltering, foraging, or growth of Buena Vista Lake shrews

Exemptions

Application of Section 4(a)(3) of the Act

The Sikes Act Improvement Act of 1997 (Sikes Act) (16 U.S.C. 670a) required each military installation that ncludes land and water suitable for the conservation and management of natural resources to complete an integrated natural resources management plan (INRMP) by November 17 2001 An INRMI integrates implementation of the military mission of the installation with stewardship of the natural resources found on the base. Each INRMP

(1) An assessment of the ecological needs on the installation, including the need to provide for the conservation of

(2) A statement of goals and priorities;
(3) A detailed description of
management actions to be implemented to provide for these ecological needs;

(4) A monitoring and adaptive

management plan.

Among other things, each INRMP must, to the extent appropriate and applicable, provide for fish and wildlife management; fish and wildlife habitat enhancement or modification; wetland protection, and presented and protection, enhancement, and restoration where necessary to suppor fish and wildlife; and enforcement of

applicable natural resource laws. The National Defense Authorization Act for Fiscal Year 2004 (Pub. L. 108– 136) amended the Act to limit areas lightle for designation as critical habitat. Specifically, section 4(a)(3)(B)(i) of the Act (16 U.S.C. 1533(a)(3)(B)(i)) designate as critical habitat any lands or other geographical areas owned or controlled by the Department of Defense, or designated for its use, that are subject to an integrated natural resources management plan prepared under section 101 of the Sikes Act (16 U.S.C. 670a), if the Secretary determine in writing that such plan provides a benefit to the species for which critical habitat is proposed for designation." There are no Department of Defense

lands within the proposed critical

habitat designation. Therefore, we are not exempting lands from this final designation of critical habitat for the section 4(a)(3)(B)(i) of the Act.

Application of Section 4(b)(2) of the Act

Section 4(b)(2) of the Act states that the Secretary shall designate and make revisions to critical habitat on the basis of the best available scientific data after taking into consideration the economic impact, national security impact, and any other relevant impact of specifying any particular area as critical habitat. The Secretary may exclude an area from ritical habitat if she determines that the penefits of such exclusion outweigh the benefits of specifying such area as part of the critical habitat, unless she determines, based on the best scientific data available, that the failure to designate such area as critical habitat will result in the extinction of the species. In making that determination the statute on its face, as well as the legislative history, are clear that the retary has broad discretion regarding which factor(s) to use and how much weight to give to any factor.

In considering whether to exclude a particular area from the designation, we identify the benefits of including the area in the designation, identify the benefits of excluding the area from the designation, and evaluate whether the benefits of exclusion outweigh the benefits of inclusion. If the analysis indicates that the benefits of exclusion utweigh the benefits of inclusion, the Secretary may exercise her discretion to exclude the area only if such exclusion ould not result in the extinction of the

When identifying the benefits of inclusion for an area, we consider the additional regulatory benefits that area would receive from the protection from adverse modification or destruction as a result of actions with a Federal nexus; the educational benefits of mapping essential habitat for recovery of the listed species; and any benefits that may result from a designation due to State of Federal laws that may apply to critical

When identifying the benefits of exclusion, we consider, among other things, whether exclusion of a specific area is likely to result in conservation the continuation, strengthening, or encouragement of partnerships; or implementation of a management plan that provides equal to or more conservation than a critical habitat designation would provide



Federal Register/Vol. 78, No. 127/Tuesday, July 2, 2013/Rules and Regulations

9855

Federal Register/Vol. 78, No. 127/Tuesday, July 2, 2013/Rules and Regulations

In the case of the Buena Vista Lake shrew, the benefits of critical habitat include public awareness of the shrew's presence and the importance of habitat protection, and in cases where a Federal nexus exists, increased habitat protection for the shrew due to the protection from adverse modification or destruction of critical habitat. When we evaluate the existence of a

when we evaluate the existence on a management plan when considering the benefits of exclusion, we consider a variety of factors, including by that old without provides for the conservation of the testing plan is finally plan in the conservation of the testing plan in the conservation of the testing plan in the conservation management strategies and actions contained in a management plan will be implemented into the future; whether the conservation strategies in the plan are likely to be effective; and whether the plan contains a monitoring program or adaptive management to ensure that the conservation measures are effective and can be adapted in the future in response to me information.

response to new information.
After identifying the benefits of inclusion and the benefits of exclusion, we carefully weigh the two sides to evaluate whether the benefits of exclusion outweigh these of inclusion. If our analysis indicates that the benefit of exclusion outweigh the benefit of exclusion outweigh the benefit of exclusion of the property of the exclusion of an area from critical habitat will result in extinction, if an area from critical habitat will result in extinction, we will not exclude it from the designation.

Summary of Exclusions

Based on the information provided by entities seeking exclusion, as well as additional public comments and information received, we evaluated whether certain lands in the proposed critical habitat (Units 2, 3, 4, and 7 in their entirety, and portions of Units 2, 3, 4, 5, and 7) were appropriate for exclusion from this final designation pursuant to section 4(b)(2) of the Act. We identified Units 3 (Eur Tan Water Racharge Unit) in its entirety (2,687 ac (1,088 hal)) for exclusion from critical habitat designation for the shrew. We are excluding this area because we

We are excluding this area because vibelieve that:

(1) Its value for conservation will be preserved for the foreseeable future by existing protective actions, and.

therefore:
(2) It is appropriate for exclusion
under the "other relevant impacts"

provisions of section 4(b)(2) of the Act.

Under section 4(b)(2) of the Act, we

specifying any particular area as critical habitat. In order to consider economic impacts, we prepared a draft economic analysis (DEA) of the proposed critical habitat designation and related factors (Industrial Economics (IEc.) 2013a) (available at http://www.regulations.gov. Docket No. FWS-Re-SS-2009-0062). We then opened a public comment period announcing the availability of the DEA (78 FR 14245; March 5, 2013.) and subsequently completed a final economic analysis (FEA) (IEc 2013b) (also available at http://www.regulations.gov.) Docket No. FWS-Re-SS-2009-0062), on which we base our determination of economic

The intent of the FEA is to quantify the economic impacts of all potential conservation efforts for the Buena Vista Lake shrew. Some of these costs will likely be incurred regardless of whether we designate critical habitat (baseline). The economic impact of the final critical habitat designation is analyzed by comparing scenarios both "with critical habitat" and "without critical habitat," The "without critical habitat" scenario represents the baseline for the analysis, considering protections already in place for the species (e.g., under the Federal listing and other Federal, State, and local regulations). The baseline, therefore, represents the costs incurred regardless of whether critical habitat is designated. The "with critical habitat" scenario describes the incremental impacts associated cifically with the designation of critical habitat for the species. The incremental conservation efforts and associated impacts are those not expected to occur absent the designati-of critical habitat for the species. In other words, the incremental costs are those attributable solely to the designation of critical habitat above and beyond the baseline costs; these are the costs we consider in the final designation of critical habitat. The analysis looks retrospectively at baseline impacts incurred since the species was listed, and forecasts both baseline and incremental impacts likel to occur with the designation of critical

The FEA also addresses how potential economic impacts are likely to be distributed, including an assessment of any local or regional impacts of habitat conservation and the potential effects of conservation activities on government agencies, private businesses, and individuals. The FEA measures lost economic efficiency associated with residential and commercial development and public projects and activities, such as economic impacts on

water management and transportation projects, Federal lands, small entities, and the energy inclustry. Decisionmakers can use this information to assess whether the effects of the designation might unduly burden a particular group or economic sector. Finally, the FeA looks retrospectively at costs that have been incurred since 2002 (the year of the species' listing) (8° FR 10101), and considers those costs that may occur in the 20 years following the designation of critical habitat, which was determined to be the appropriate period for analysis because limited to the appropriate period for the control of the contr

Buena Vista Lake shrew conservation efforts associated with various economic activities, including: (1) Water management: (2) agricultural oduction; and (3) energy evelopment. Incremental impacts (attributable to critical habitat) are expected to result from the need for additional consultations between urselves and other Federal agencies seeking to fund or permit new projects in critical habitat units. The tota stimated incremental economic impac or all areas proposed as revised critical habitat over the next 20 years is \$130,000 (\$11,000 annualized), assuming a 7 percent discount rate. More than half of those impacts (\$79,000) are estimated to apply to Unit 3, which we are excluding based on an established habitat management plan for the area (see Exclusions Based on Other Relevant Impacts below). Please refer to the FEA for a comprehensive discussion of all potential impacts. Because the impacts of critical habitat

Because the impacts of critical habitate estimated by the FFA are relatively low, and not distributed in such a way as to unduly burden any particular area or group, the Secretary is not exercising her discretion to exclude any units based on economic impacts. A copy of the FEA with supporting documents may be obtained by contacting the Sacramento Fish and Wildlife Office (see ADDRESSES) or by downloading from the Internet at www.regulations.gov, (Docket No. FWS-

R8-ES-2009-0062). Exclusions Based on National Security

Under section 4(b)(2) of the Act, we consider whether there are lands owned or managed by the Department of Defense (DOD) where a national security impact might exist. We have determined that the lands within Buena Vista Lake shrew critical habitat units are not owned or managed by the Department of

Defense, and, therefore, we anticipate no impact on national security. Consequently, the Secretary is not exercising her discretion to exclude any areas from this final designation based on impacts on national security.

Exclusions Based on Other Relevant Impacts

Under section 4(b)(2) of the Act, we consider any other relevant impacts, in addition to economic impacts and impacts on antional security. We consider a number of factors including whether the landowners have developed any HCPs or other management plans for the area, or whether any conservation partnerships would be encouraged by designation of, or exclusion from, critical labitat. Not appeared to the control of the contr

Land and Resource Management Plans, Conservation Plans, or Agreements based on Conservation Partnerships

We consider a current land management or conservation plan to provide adequate management or protection if it meets the following criteria:

(1) The plan is complete and provides the same or better level of protection from adverse modification or destruction than that provided through a consultation under section 7 of the Act;

"2) There is a reasonable expectation that the conservation management strategies and actions will be implemented for the foreseeable future, based on past practices, written guidance, or regulations; and (3) The plan provides conservation

(3) The plan provides conservation strategies and measures consistent with currently accepted principles of conservation biology.

We consider the habitat management

We consider the habitat management plan operated by the City of Bakersfield for the Kern Fan Water Recharge Area (Kern Fan Habitat Management Plan (HMP)) to fulfill the above criteria, and the Secretary is therefore excluding non Federal lands covered by this plan (all of Unit 3) that provide for the conservation of the Buena Vista Lake shrew.

Exclusions Under Section 4(b)(2) of the Act—Kern Fan Water Recharge Area

Proposed Unit 3 is covered in its entirety by the Kern Fan Water Recharge Area, which is owned and operated by the City of Bakersfield. The Water Recharge Area consists of approximately

2,800 ac (1,133 ha) west of Bakersfield, on which the City spreads water, as available, from the Kern River and State Water Project (LOA 2004, p. 8). By spreading water over the Recharge Area, the City is able to buffer downstream flooding and allow for the recharge of underground aquifers. Water used in this fashion also supports the physical or biological features essential to the shrew. The City has worked closely with us since 2004 to develop and implement a habitat management plan (Kern Fan HMP) for the conservation of the shrew (LOA 2004, entire).

The Kern Fan HMP benefits the shrew in several ways. First, it incorporates several preexisting beneficial management practices, thereby making those practices more likely to persist, and giving us input regarding any future proposals to change them. The practices include limitation of public access to the site, cessation of livestock grazing, and maintenance of the site as open space left predominantly in its natura vegetative state (LOA 2004, pp. 20, 21). Second, it applies the results of a baseline habitat survey to establish priorities according to which available waters will be spread so as to most benefit the shrew (LOA 2004, pp. 22-24). Third, it establishes a monito program involving yearly habitat surveys (LOA 2004, pp. 25–27). And fourth, it incorporates adaptive management provisions by establishing goals for various areas and adjusting management to meet those goals as ecessary (LOA 2004, pp. 24, 27-28). The plan requires monitoring result be shared with us, and provides for yearly meetings between ourselves and the City to discuss adaptive management options (LOA 2004, p. 28).

management options (LOA 2004, p. 28). The Gity of Bakersfield has carried out the terms of this plan since 2005 (LOA 2006, entire; LOA 2006, entire; LOA 2007, entire; LOA 2007, entire; LOA 2007, entire; LOA 2007, entire; LOA 2010, entire; LOA 2011, with our input, the City proposed an addendum, referred to as the "Enhanced Management Plan," under which monitoring efforts would be expanded to include prey-base surveys and trapping surveys for presence of the shrew (LOA 2011, p. 8). The Enhanced Management Plan also provided Additional assurances that the plan would continue to be carried out, by calling for funding provisions and for the establishment of a City resolution to codify the City's long-term commitment (LOA 2011, p. 7). That resolution has been passed, subject to a condition that we exclude the Kern Fan Water

designation (Bakersfield Water Board Committee 2011, entire).

Benefits of Inclusion—Kern Fan Water Recharge Area The potential benefits to the shrew of

designating the proposed Kern Fan Water Recharge Unit as critical habitat include increased oversight of Federal agencies to assure that they do not permit, fund, or carry out actions in the area that could destroy or adversely modify critical habitat. However, because Buena Vista Lake shrews occur the proposed unit, Federal agencies carrying out actions affecting the area would be required to consult with us if their actions might affect the shrew, even in the absence of critical habitat (IEc 2013, p. 4–3). Critical habitat may result in additional protective measures from consultation due to the additional emphasis it places on habitat, and due to the different standard used under the Act for judging impacts to that habitat. However, in this particular case, we expect that additional protective ures resulting from critical habitat would be rare. Any such benefits would also be limited to ameliorating the notential impacts of Federal actions They would not extend to proactive, ongoing management of the habitat to maintain or increase essential habitat

Critical habitat designation would also serve to alert the public and State agencies of the presence of the shrew in the area. However, the City of Bakersfield's habitat management plan for the shrew would also serve that purpose to some extent.

Benefits of Exclusion—Kern Fan Water Recharge Area

The benefits of exclusion, in this case. would include the continued participation of the City of Bakersfield in its established habitat management plan (LOA 2004, entire), and the adoption by the city of additional improvements as specified in the Enhanced Management Plan (LOA 2011 entire). As discussed above, this would mean habitat protection, monitoring of conditions, and adaptive management to benefit the shrew on an ongoing basis, regardless of actions by Federal agencies in the area. In considering the potential benefits of any management plan we must also consider the likelihood that the plan will continue to be plemented in the future. The City of Bakersfield has demonstrated a commitment to continued implementation by consistently carrying out the terms of the 2004 management plan since its inception. The City's prospective adoption of the Enhanced

Federal Register/Vol. 78, No. 127/Tuesday, July 2, 2013/Rules and Regulations

39858

Federal Register/Vol. 78, No. 127/Tuesday, July 2, 2013/Rules and Regulations

Management Plan, and its passage of a conditional resolution indicating commitment to that plan and continued funding, also provide strong indications that the City will implement the plan into the indefinite future.

Additional benefits of exclusion include the building of a working relationship between ourselves and the City of Bakersfield, which may foster an atmosphere of mutual trust and input by both sides into shrew conservation actions. Successful establishment of such a relationship can increase the likelihood that other landowners may be willing to enter similar relationships for the benefit of threatened and endangered species.

Benefits of Exclusion Outweigh Benefits of Inclusion—Kern Fan Water Recharge Area

Both designation and exclusion of the Kern Fan Recharge Area provide direct and indirect benefits for the shrew.

which we must weigh against each other while taking into account the likelihood that such benefits will actually be realized. In this case, we consider the direct benefits of exclusion to outweigh those of designation, because exclusion can lead to ongoing adaptive conservation management under the Kern Fan HMP. In contrast, designation can only protect the shrew against cortain Federal actions, and because the sare is occupied year-round by the shrew, most of those actions are already covered by the Act's prohibition against jeopardizing the continued existence of a listed species (16 U.S.C. 13867/9a/[2]).

a instea spleties (16 USAC: 1356/1/60/22).
Similarly, the indirect benefits of exclusion (the fostering of a workship of the conservation of the sakersfield to provide for the conservation of the shrew), outweigh the indirect benefits of designation (alerting the public to the hardway presence of the area show a presence of the area show a presence of the area shows a presence of the area of the sakers of

specifically.
Finally, although the benefits of designating the Kern Fan area are sesentially certain, the benefits of exclusion are also very likely to occur. The City of Bakersfield has established a long-standing practice of following its habitat management plan for the conservation benefit of the shrew. They have also worked closely with us to improve the plan, and have passed a city ordinance to codify their intent to carry out the terms of the improved plan into the indefinite future. Accordingly, we find that the conservation benefits of

excluding the Kern Fan Water Recharge Area from critical habitat designation outweigh the conservation benefits of specifying the area as part of the shrew's critical habitat.

Exclusion Will Not Result in Extinction of the Subspecies

Because of the conservation benefits and habitat protections discussed above that the City of Bakersfield will implement, with our input, in the absence of critical habitat designation and because the shrew is known from seven existing locations, six of which we are designating as critical habitat, we conclude that exclusion of the Kern Fan Water Recharge Area (proposed Unit 3) will not result in extinction of the subspecies. Therefore, based on the above discussion, the Secretary is exercising her discretion to exclude approximately 2.687 ac (1.088 ha) of land in the Kern Fan Water Recharge Area from this final revised critical habitat designation.

Required Determinations

Regulatory Planning and Review (Executive Orders 12866 and 13563)

Executive Order 12866 provides that the Office of Information and Regulatory Affairs (OIRA) in the Office of Management and Budget will review all significant rules. The Office of Information and Regulatory Affairs has determined that this rule is not significant.

Executive Order 13563 reaffirms the principles of E.O. 12866 while calling for improvements in the nation's regulatory system to promote predictability, to reduce uncertainty, and to use the best, most innovative and least burdensome tools for achieving regulatory ends. The executive order directs agencies to consider regulatory approaches that reduce burdens and maintain flexibility and freedom of choice for the public where these approaches are relevant, feasible, and consistent with regulatory objectives. E.O. 13563 emphasizes further that regulations must be based on the best available science and that the rulemaking process must allow for public participation and an open exchange of ideas. We have developed this rule in a manner consistent with these requirements.

Regulatory Flexibility Act (5 U.S.C. 601 et seq.)

Under the Regulatory Flexibility Act (RFA; 5 U.S.C. 601 et seq.), as amended by the Small Business Regulatory Enforcement Fairness Act of 1996 (SBREFA; 5 U.S.C. 801 et seq.),

whenever an agency is required to publish a notice of rulemaking for any proposed or final rule, it must prepare and make available for public commen a regulatory flexibility analysis that describes the effects of the rule on small entities (i.e., small businesses, small ganizations, and small government risdictions). However, no regulatory lexibility analysis is required if the lead of an agency certifies the rule will not have a significant economic impac on a substantial number of small entities. The SBREFA amended the RFA to require Federal agencies to provide a certification statement of the factual basis for certifying that the rule will no have a significant economic impact on substantial number of small entities In this final rule, we are certifying that the critical habitat designation for the Buena Vista Lake shrew will not have significant economic impact on a substantial number of small entities The following discussion explains our rationale. According to the Small Business

Administration, small entities include small organizations, such as independent nonprofit organizations: small governmental jurisdictions, including school boards and city and town governments that serve fewer than 50,000 residents; as well as small businesses. Small businesses include manufacturing and mining concerns with fewer than 500 employees, wholesale trade entities with fewer than 100 employees, retail and service businesses with less than \$5 million in annual sales, general and heavy construction businesses with less than \$27.5 million in annual business, special trade contractors doing less than \$11.5 million in annual business, and agricultural businesses with annual sales less than \$750,000. To determine if potential economic impacts on these small entities are significant, we consider the types of activities that might trigger regulatory impacts under this rule, as well as the types of project modifications that may result. In general, the term "significant economic impact" is meant to apply to a typical small business firm's business

To determine if the final designation of critical habitat for the shrew would significantly affect a substantial number of small entities, we consider the number of small entities, we consider activities of small entities affected within particular types of economic activities (e.g., energy, local government). We apply the "substantial number" test individually to each industry to determine if certification is appropriate. However, the SBREFA does not explicitly define "substantial number"

or "significant economic impact."
Consequently, to assess whether a
"substantial number" of small entities is
affected by this designation, this
analysis considers the relative number
of small entities likely to be impacted in
an area. In some circumstances,
especially with critical habitat we may
designation of small and both and the second of the s

affects activities authorized, funded, or carried out by Federal agencies. Some kinds of activities are unlikely to have any Federal involvement and so will not be affected by critical habitat designation. In areas where the species is present, Federal agencies already are required to consult with us under section 7 of the Act on activities they authorize, fund, or carry out hat may affect the Buena Vista Lake shrew. Federal agencies also must consult with us if their activities may affect critical habitat, Designation of critical habitat, therefore, could result in an additional economic impact on small entities due to the requirement to relinitate consultaint on or ongoing Federal activities (see Application of the "Adverse Modification Standard" "Adverse Modification Standard"

section).

In our final economic analysis of the critical habitat designation, we evaluated the potential economic effects on small business entities resulting from conservation actions related to the listing of the Buena Vista Lake shrew and the designation of critical habitat. The analysis is based on the estimated impacts associated with the rulemaking as described in Chapters 3 through 5 and Appendix A of the analysis and and Appendix A of the analysis and impacts related to: (1) Water management (availability and delivery); (2) agricultural production; and (3) energy development.

The incremental impacts for this designation are expected to consist almost entirely of administrative costs. These costs are likely to be borne by city and county governmental jurisdictions, as well as several energy utilities. Exhibit A-1 of the FEA describes entities that may potentially be affected by critical habitat designation and assesses whether they are considered small entities under the RFA based on the applicable small entity thresholds by North American industry Classification System (NAICS) code. While there is a potential for other third

party involvement, these are the entities we foresee potentially participating in consultation. As shown in Exhibit A-1, none of the entities expected to bear incremental impacts is considered to be small under the RFA. Potentially, some incremental impacts borne by the energy utilities may be passed on to individual customers in the form of increased energy prices. However, given the small size of the impacts, such an

outcome is unlikely. In summary, we considered whether this designation would result in a significant economic effect on a substantial number of small entities. Based on the above reasoning and currently available information, we concluded that this rule would not result in a significant economic impact on a substantial number of small entities. None of the entities potentially affected in any significant way by such costs qualify as small entities under the SRREFA. Therefore, we are certifying that the designation of critical habitat for the Buena vista Lake shrew will not have a significant economic impact a substantial number of small entities, and a regulatory flexibility analysis is not required.

Energy Supply, Distribution, or Use— Executive Order 13211

Executive Order 13211 (Actions Concerning Regulations That Significantly Affact Energy Supply, Distribution, or Use) requires agencies to prepare Statements of Energy Effects to prepare Statements of Energy Effects when undertaking certain actions. OMB has provided guidance for implementing this Executive Order that outlines nine outcomes that may constitute "a significant adverse effect" when compared to not taking the regulatory action under consideration:

- Reductions in crude oil supply in excess of 10,000 barrels per day (bbls);
 Reductions in fuel production in excess of 4,000 barrels per day;
- Reductions in coal production in excess of 5 million tons per year;
 Reductions in natural gas production in excess of 25 million mcf
- per year;
 Reductions in electricity production in excess of 1 billion kilowatt-hours per year or in excess of 500 megawatts of installed capacity;
 Increases in energy use required by
- Increases in energy use required the the regulatory action that exceed the thresholds above:
- Increases in the cost of energy production in excess of one percent;
 Increases in the cost of energy distribution in excess of one percent; or
- Other similarly adverse outcomes. Although two energy companies operate facilities within the designation

Placific Gas and Electric (PC&E) and Southern California Cas Company (SoCal Cass)), we do not anticipate recommending additional shrew conservation measures on their activities due to the designation of critical habitat claical habitation of critical habitation of critical habitation of critical habitation of distribution. Additional administrative time spent consulting with us due to companies \$2.00 on an annualized basis, which is less than 0.01 percent of the annual revenues of either PC&E or SoCal Gas.

In addition, our analysis concludes

and not the constraint of the

Accordingly, the FEA finds that none of the potential outcomes listed above are likely to result from this designation of critical habitat (IEC 2013, Appendix A). Thus, based on information in the economic analysis, energy related impacts associated with Buena Vista Lake shrew conservation activities within critical habitat are not expected. As such, the designation of critical habitat is not expected to significantly affect energy supplies, distribution, or use. Therefore, this action is not a significant energy action, and no Statement of Energy Effects is required.

Unfunded Mandates Reform Act (2 U.S.C. 1501 et seq.)

Mandates Reform Act (2 U.S.C. 1501 et sep.), we make the following findings: (1) This rule will not produce a Federal mandate. In general, a Federal mandate is a provision in legislation, statute, or regulation that would impost an enforceable duty upon State, local, or tribal governments, or the private sector, and includes both "Federal intergovernmental mandates" and "Federal private sector mandates." These terms are defined in 2 U.S.C. (565(5)-(7). "Federal intergovernmental")

October 2019

California High-Speed Rail Authority



Federal Register/Vol. 78, No. 127/Tuesday, July 2, 2013/Rules and Regulations

39859

Federal Register/Vol. 78, No. 127/Tuesday, July 2, 2013/Rules and Regulations

mandate" includes a regulation that "would impose an enforceable duty upon State, local, or tribal governments tions. It excludes " condition of Federal assistance." It also excludes "a duty arising from participation in a voluntary Federal program," unless the regulation "relates to a then-existing Federal program under which \$500,000,000 or more is provided annually to State, local, and tribal governments under entitlement authority," if the provision would increase the stringency of conditions of assistance" or "place caps upon, or otherwise decrease, the Federal Government's responsibility to provide funding," and the State, local, or tribal governments "lack authority" to adjust accordingly. At the time of enactment, these entitlement programs were: Medicaid; Aid to Families with Dependent Children work programs Child Nutrition; Food Stamps; Social Services Block Grants; Vocational Rehabilitation State Grants: Foster Care Adoption Assistance, and Independen Living; Family Support Welfare Services; and Child Support Enforcement. "Federal private sector mandate" includes a regulation that 'would impose an enforceable duty upon the private sector, except (i) a condition of Federal assistance or (ii) a duty arising from participation in a

voluntary Federal program."

The designation of critical habitat does not impose a legally binding duty on non-Federal Government entities or private parties. Under the Act, the only egulatory effect is that Federal agencie must ensure that their actions do not destroy or adversely modify critical habitat under section 7. While non-Federal entities that receive Federal funding, assistance, or permits, or that otherwise require approval or authorization from a Federal agency fo an action, may be indirectly impacted by the designation of critical habitat, the legally binding duty to avoid destruction or adverse modification of critical habitat rests squarely on the Federal agency. Furthermore, to the extent that non-Federal entities are indirectly impacted because they receive Federal assistance or participate in a voluntary Federal aid program, the Unfunded Mandates Reform Act would not apply, nor would critical habitat shift the costs of the large entitlement programs listed above onto State

governments.
(2) We do not believe that this rule will significantly or uniquely affect small governments because the designation of critical habitat imposes no obligations on State or local governments. By definition, Federal

agencies are not considered small entities, although the activities they fund or permit may be proposed or carried out by small entities. Also, this rule would not produce a Federal mandate of \$100 million or greater in any year; that is, it is not a "significant regulatory action" under the Unfunded Mandates Reform Act. The FEA concludes incremental impacts may occur due to administrative costs of section 7 consultations; however, these are not expected to significantly affect small governments.

Consequently, we do not believe that this critical habitat designation will significantly or uniquely affect small government entities. As such, a Small Government Agency Plan is not required.

Takings—Executive Order 12630

In accordance with Executive Order 12630 (Government Actions and Interference with Constitutionally Protected Private Property Rights), we have analyzed the potential takings implications of designating critical habitat for the Buena Vista Lake shrev in a takings implications assessment. As discussed above, the designation of critical habitat affects only Federal actions. Although private parties that receive Federal funding, assistance, or require approval or authorization from Federal agency for an action may be indirectly impacted by the designation of critical habitat, the legally binding duty to avoid destruction or adverse modification of critical habitat rests squarely on the Federal agency. The FEA has concluded that this critical habitat designation does not affect landowner actions that do not require Federal funding or permits, nor does it preclude development of habitat nservation programs or issuance of incidental take permits to permit actio that do require Federal funding or ermits to go forward. The takings implications assessment concludes that this designation of critical habitat for the Buena Vista Lake shrew does not e significant takings implications for lands within or affected by the

Federalism—Executive Order 13132

In accordance with Executive Order 3132 (Federalism), this rule does not have significant federalism effects. A federalism impact summary statement is not required. In keeping with Department of the Interior and Department of Commerce policy, we specifically met with, requested information from, and coordinated development of this critical habitat designation with appropriate State

resource agencies in California. We did not receive comments from State agencies. The designation of critical habitat in areas currently occupied by the Buena Vista Lake shrew may impose nominal additional restrictions to those currently in place and, therefore, may have little incremental impact on State and local governments and their activities. The designation may have some benefit to these governments in that the areas that contain the physical or biological features essential to the conservation of the species are more clearly defined, and the elements of the features of the habitat necessary to the conservation of the species are specifically identified. This information does not alter where and what federally sponsored activities may occur. However, it may assist local rnments in long-range planning (rather than having them wait for case by-case section 7 consultations to

occur). Where State and local governments a require approval or authorization from a Federal agency for actions that may affect critical habitat, consultation under section 7(a)(2) would be required. While non-Federal entities that receive Federal funding, assistance, or permits, or that otherwise require approval or authorization from a Federal agency for an action, may be indirectly impacted by the designation of critical habitat, the legally binding duty to avoid destruction or adverse modification of critical habitat rests squarely on the Federal agency.

Civil Justice Reform—Executive Order

In accordance with Executive Order 12988 (Civil Justice Reform), the Office of the Solicitor has determined that the rule does not unduly burden the judicial system and that it meets the applicable standards set forth in sections \$(a)\$ and \$(b)(2)\$ of the Order. We are designating critical habitat in accordance with the public in understanding the habitat needs of the species, the rule identifies the elements of physical or biological features assemblated to the conservation of the Buena Vista Lake shirew. The designated areas of critical habitat are presented so were allogated and the the interested public to obtain more detailed location information, if desired.

Paperwork Reduction Act of 1995 (44 U.S.C. 3501 et seq.)

This rule does not contain any new collections of information that require approval by OMB under the Paperwork Reduction Act of 1995 (44 U.S.C. 3501 et seq.). This rule will not impose recordkeeping or reporting requirements on State or local governments, individuals, businesses, or organizations. An agency may not conduct or sponsor, and a person is not required to respond to, a collection of information unless it displays a currently valid OMB control number.

National Environmental Policy Act (42 U.S.C. 4321 et sea.)

It is our position that, outside the jurisdiction of the U.S. Court of Appeals for the Tenth Circuit, we do not need to prepare environmental analyses pursuant to the National Environmental Policy Act (PEPA; 42 U.S.C. 4221 et seq.) in connection with designating critical ababita under the Act. We published a notice outlining our reasons for this determination in the Federal Register on October 25, 1983 (48 FR 4244). This position was upheld by the U.S. Court of Appeals for the Nimth Circuit (Douglass County v. Babbitt, 48 F.3d 1495 (9th Cir. 1995), cert. denied 516 U.S. 1042 (1996)).

Government-to-Government Relationship With Tribes

In accordance with the President's memorandum of April 29, 1994 (Government-to-Government Relations with Native American Tribal Governments; 59 FR 22951), Executive Order 13175 (Consultation and Coordination With Indian Tribal Governments), and the Department of the Interior's manual at 512 DM 2, we readily acknowledge our responsibility to communicate meaningfully with recognized Federal Tribes on a government-to-government basis. In accordance with Secretarial Order 3206 of June 5, 1997 (American Indian Triba Rights, Federal-Tribal Trust Responsibilities, and the Endangered Species Act), we readily acknowledge our responsibilities to work directly with tribes in developing programs for healthy ecosystems, to acknowledge that tribal lands are not subject to the same controls as Federal public lands, to emain sensitive to Îndian culture, and to make information available to tribes

We determined that there are no tribal lands occupied by the Buena Vista Lake shrew at the time of listing that contain the physical or biological features essential to conservation of the species, and no tribal lands unoccupied by the shrew that are essential for the conservation of the species. Therefore, we are not designating critical habitat for the shrew on tribal lands.

References Cited

A complete list of all references cited is available on the Internet at http://
www.regulations.gov and upon request from the Sacramento Fish and Wildlife Office (see FOR FURTHER INFORMATION CONTACT).

Author(s)

The primary authors of this rulemaking are the staff members of the Sacramento Fish and Wildlife Office.

List of Subjects in 50 CFR Part 17

Endangered and threatened species, Exports, Imports, Reporting and recordkeeping requirements, Transportation.

Regulation Promulgation

Accordingly, we amend part 17, subchapter B of chapter I, title 50 of the Code of Federal Regulations, as set forth helow:

PART 17—[AMENDED]

- 1. The authority citation for part 17 continues to read as follows:
- Authority: 16 U.S.C. 1361–1407; 1531–
- 2. In § 17.95, amend paragraph (a) by revising the entry for "Buena Vista Lake Shrew (Sorex ornatus relictus)", to read as follows:

§ 17.95 Critical habitat—fish and wildlife.

- (a) Mammals.
- Buena Vista Lake Shrew (Sorex
- ornatus relictus)
 (1) Critical habitat units are depicted for Kings and Kern Counties, California on the maps below.
- (2) Within these areas, the primary constituent elements of the physical or

biological features essential to the conservation of the Buena Vista Lake shrew consist of permanent and intermittent riparian or wetland communities that contain: (i) A complex vegetative structure

(i) A complex vegetative structure with a thick cover of leaf litter or dense mats of low-lying vegetation. Associated plant species can include, but are not limited to, Fremont cottonwoods, willows, glasswort, wild-rye grass, and rush grass. Although moist soil in areas with an overstory of willows or cottonwoods appears to be favored, such overstory may not be essential.

(ii) Suitable moisture supplied by a shallow water table, irrigation, or proximity to permanent or semipermanent water.

(iii) A consistent and diverse supply of prey. Although the specific prey species used by the Buena Vista Lake shrew have not been identified, ornate shrews are known to eat a variety of terrestrial and aquatic invertebrates, including amphipods, slugs, and insects.

(3) Critical habitat does not include mammade structures (such as buildings, aqueducts, runways, roads, and other paved areas) and the land on which they are located existing within the legal boundaries on the effective date of this

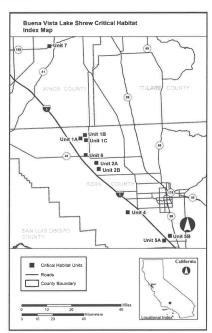
(4) Critical habitat map units. Data layers defining map units were created on a base of USCS 7.5 quadrangles, and critical habitat units were them mapped using Universal Transverse Mercator (UTM) coordinates. The maps in this entry, as modified by any accompanying regulatory text, establish the boundaries of the critical habitat designation. The coordinates or plot points or both on which each map is based are available to the public at http://www.regulations.gov at Docket No. FWS-R8-ES-2009-0062, and at the field office responsible for this designation. You may obtain field office location information by contacting one of our regional offices, the addresses of which are listed at 50 CFR 2.5.

Federal Register/Vol. 78, No. 127/Tuesday, July 2, 2013/Rules and Regulations

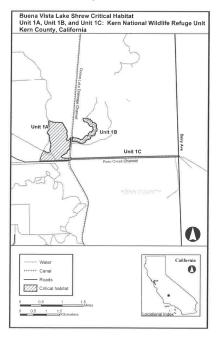
39861

Federal Register/Vol. 78, No. 127/Tuesday, July 2, 2013/Rules and Regulations

(5) Index map of Buena Vista Lake shrew critical habitat units follows:



(6) Unit 1: Kern National Wildlife Refuge Unit, Kern County, California, Note: Map of Unit 1, Kern National Wildlife Refuge Unit, follows:



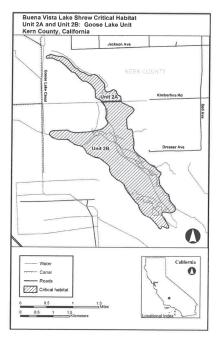


Federal Register/Vol. 78, No. 127/Tuesday, July 2, 2013/Rules and Regulations

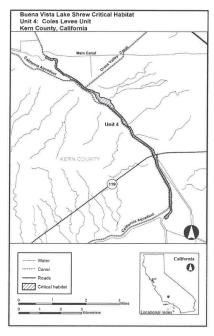
39863

Federal Register/Vol. 78, No. 127/Tuesday, July 2, 2013/Rules and Regulations

(7) Unit 2: Goose Lake Unit, Kern County, California. Note: Map of Unit 2, Goose Lake Unit, follows:



(8) Unit 4: Coles Levee Unit, Kern County, California. Note: Map of Unit 4, Coles Levee Unit, follows:



Federal Register/Vol. 78, No. 127/Tuesday, July 2, 2013/Rules and Regulations

39865

(9) Unit 5: Kern Lake Unit, Kern County, California. Note: Map of Unit 5, Kern Lake Unit, follows:

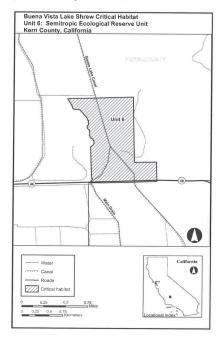


39866

Federal Register/Vol. 78, No. 127/Tuesday, July 2, 2013/Rules and Regulations

(10) Unit 6: Semitropic Ecological
Reserve Unit, Kern County, California.

Note: Map of Unit 6, Semitropic Ecological Reserve Unit, follows:





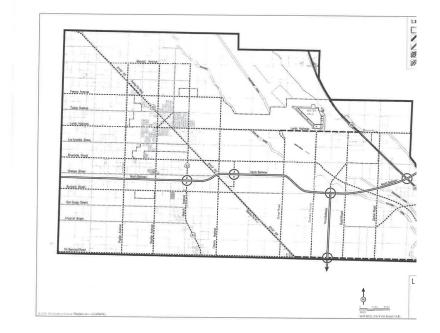
39867

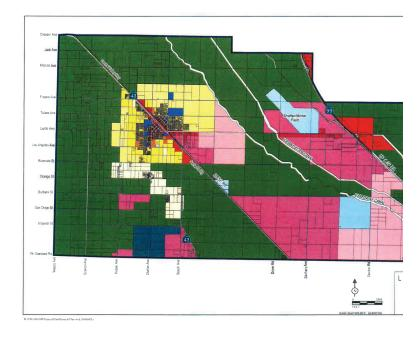
Tederal Register/Vol. 78, No. 127/Tuesday, July 2, 2013/Rules and Regulations

(11) Unit 7: Lemoore Wetland Reserve Map of Unit 7, Lemoore Wetland Reserve Unit, follows:

| Buena Vista Lake Shrew Critical Habitat Unit 7: Lemoore Wetland Reserve Unit Kings County, California
| Rings County, California | National Parks | National

[FR Doc. 2013-15586 Filed 7-1-13; 8:45 am]





October 2019



L001-1

Refer to Standard Response FB-LGA-Response-BIO-01: Mitigation Measures (Resources, Details and Phasing, Responsibilities and Future Planning).

The commenter indicates that mitigation measures must be fully enforceable through permit conditions, agreements or other legally binding instruments, such as Mitigation Monitoring and Reporting/Enforcement Plans. The commenter indicates that Appendix 2-G provides an MMEP. That MMEP is associated with the Fresno to Bakersfield Project approval in 2014. The commenter requests that the existing MMEP be amended to include the revised and additional measures applicable to the F-B LGA so they are fully enforceable and in compliance with CEQA.

The commenter questions the enforceability of the mitigation measures for the Draft Supplemental EIR/EIS. The Draft Supplemental EIR/EIS mitigation measures are sufficient. CEQA requires the Authority to analyze the potential impacts of the HSR (specifically for the May 2014 Project and F-B LGA in the Draft Supplemental EIR/EIS) and identify enforceable mitigation for each significant effect of the project and to mitigate or avoid the significant effects on the environment by adopting feasible mitigation measures as part of the project (Public Resources Code Section 21001.2). NEPA requires that all relevant, reasonable mitigation measures are to be identified, even if they are outside the jurisdiction of the lead agency or the cooperating agencies, and thus would not be committed as part of the Record of Decision (RODs) of these agencies (40 C.F.R. 1502.16(h), 1505.2(c)). Based on CEQA and NEPA requirements, the Draft Supplemental EIR/EIS mitigation measures are sufficient.

Refer to Section 3.1 of the Draft Supplemental EIR/EIS which summarizes the Authority's and FRA's approach to avoid and minimize potential impacts of the F-B LGA through planning, and thoughtful design, informed by decisions made at the conclusion of the Statewide Program EIR/EIS process, including the adopted mitigation strategies. The Draft Supplemental EIR/EIS, throughout Chapter 3, summarizes mitigation measures for the HSR System and the Fresno to Bakersfield Section and as applicable mitigation measures are identified specifically for the F-B LGA, proposed station location, maintenance facilities, and power conveyance facilities. The NEPA Mitigation Monitoring and Enforcement Plan (MMEP) and CEQA Mitigation Monitoring and Reporting Program (MMRP) will be amended to include new F-B LGA mitigation

L001-1

measures as applicable or revised mitigation measures applicable to the F-B LGA.

L001-2

The commenter indicates that some of the mitigation measures, as written, are not enforceable. Specifically, the commenter cites N&V MM #3 on page 3.4-43 and N&V MM #4 on page 3.4-44 of the Draft Supplemental EIR/EIS.

The commenter questions the enforceability of the mitigation measures for the Draft Supplemental EIR/EIS. The Draft Supplemental EIR/EIS mitigation measures are sufficient. CEQA requires the Authority to analyze the potential impacts of the HSR (specifically for the May 2014 Project and F-B LGA in the Draft Supplemental EIR/EIS) and identify enforceable mitigation for each significant effect of the project and to mitigate or avoid the significant effects on the environment by adopting feasible mitigation measures as part of the project (Public Resources Code Section 21001.2). NEPA requires that all relevant, reasonable mitigation measures are to be identified, even if they are outside the jurisdiction of the lead agency or the cooperating agencies, and thus would not be committed as part of the Record of Decision (RODs) of these agencies (40 CFR 1502.16(h), 1505.2(c)). Based on CEQA and NEPA requirements, the Draft Supplemental EIR/EIS mitigation measures are sufficient.

Refer to Section 3.1 of the Draft Supplemental EIR/EIS which summarizes the Authority's and FRA's approach to avoid and minimize potential impacts of the F-B LGA through planning, and thoughtful design, informed by decisions they made at the conclusion of the Statewide Program EIR/EIS process, including the adopted mitigation strategies. The Draft Supplemental EIR/EIS, throughout Chapter 3, summarizes mitigation measures for the system-wide HSR and the Fresno to Bakersfield Section and as applicable mitigation measures are identified specifically for the F-B LGA, proposed station location, maintenance facilities, and power conveyance facilities. The NEPA MMEP and CEQA MMRP will be amended to include new F-B LGA mitigation measures as applicable or revised mitigation measures applicable to the F-B LGA.

The commenter suggests that the Draft Supplemental EIR/EIS has inappropriately deferred the identification of the detailed mitigation measures necessary to address the significant effects that may result from construction of the F-B LGA. The Draft Supplemental EIR/EIS does not defer development of specific mitigation measures to address impacts. In addition to the enforceable Impact Avoidance and Minimization Measures identified to avoid and minimize adverse impacts, the Draft Supplemental

L001-2

EIR/EIS provides an extensive set of enforceable mitigation measures to address impacts. In those cases, such as biological, noise impacts, and socioeconomic and communities impacts where the specific site for implementing a mitigation measures is not yet identified, the mitigation measures provide specific performance standards to be achieved. Performance standards establish specific measurable parameters that must be achieved by a mitigation measure. Under CEQA, where development of specific mitigation may rely upon information not yet available, an EIR may take a phased approach to the development of specific mitigation, provided that it has analyzed the impact and made a significance determination, commits to mitigation in the form of a mitigation measure for the significant effect, and specifies "performance standards which would mitigate the significant effect of the project and which may be accomplished in more than one specified way" (14 CCR 15126.4(a)(1)(b)). The same is true under NEPA. The EIS must discuss mitigation "in sufficient detail to ensure that environmental consequences have been fairly evaluated," but it is not necessary to formulate and adopt a complete mitigation plan (Robertson v. Methow Valley Citizens Council, 490 U.S. 332, 352 [1989]). The mitigation measures identified in the Draft Supplemental EIR/EIS meet these requirements.

Refer specifically to FB-LGA-Response-N&V-03 regarding mitigation for noise and vibration impacts, including the role of consultation with affected communities.

Consistent with the Authority's and FRA's practice for the Merced to Fresno Section EIR/EIS and the Fresno to Bakersfield Section Final EIR/EIS, it is anticipated that the lead agencies will adopt the mitigation measures identified in the Draft Supplemental EIR/EIS in conjunction with their decisions about the Fresno to Bakersfield Section as well as a monitoring plan. If the Authority approve the F-B LGA, the design/build contractor will reach a level of final design and, in conjunction with necessary permit requirements, the Authority will work closely with regulatory agencies and partner agencies to identify specific mitigation sites and how adopted mitigation measures with specific performance standards will be achieved. Specifically, the Authority will pursue necessary permits and approvals from other agencies, such as the U.S. Army Corps of Engineers (USACE) (Section 404 water quality permit) and California Department of Fish and Wildlife (CDFW) (Section 1600 et seq. streambed alteration agreement and Section 2081 incidental take permit), as described in Chapters 1 and 2 of the Draft



L001-2

Supplemental EIR/EIS. Such measures ensure the enforceability and success of the mitigation measures with performance standards.

L001-3

The commenter indicates that BIO-MM #57 and BIO-MM # 64 in the Supplemental EIR/EIS, as written, are not enforceable as consultation with other jurisdictions is required and the form of mitigation is not known.

The mitigation measures have been designed to mitigate impacts to biological resources and provide the necessary measures to implement such mitigation in coordination with agencies and local jurisdictions (refer to BIO-MM #57 and BIO-MM #64). With implementation of the MMEP, biological resources avoidance, minimization, and mitigation will be achieved. As an example, BIO-MM #57 includes the type of activities that would be implemented to mitigate impacts to biological resources (i.e., purchase credits from an agency-approved mitigation bank, permittee-responsible mitigation), coordination with USFWS and/or CDFW to ensure mitigation is in compliance with agency requirements, and how the mitigation would be approved (e.g., the Authority will submit a memorandum to the USFWS and/or CDFW to document compliance with the measure). Furthermore, Appendix B of the Supplemental Checkpoint C Summary Report (Supplemental Compensatory Mitigation Plan) provides additional detail specific to how compensatory mitigation requirements will be met, including proposed mitigation ratios and acreages based on previous consultation and negotiations with USFWS and CDFW, potential mitigation bank options, and proposed permittee-responsible mitigation properties. The USACE and USEPA provided concurrence with the Checkpoint C Summary Report prior to the circulation of the Draft Supplemental EIR/EIS, and the Authority and FRA have concluded Endangered Species Act Section 7 consultation with the USFWS.

As stated in BIO-MM #64, the Authority will compensate for impacts to naturally occurring native protected trees, landscape or ornamental protected trees in accordance with local regulatory agencies. The Authority acknowledges that local regulations allow for a number of potential mitigation opportunities that would be implemented under BIO-MM #64 (e.g., transplant directly affected protected trees, replace directly affected trees at a 3:1 ratio for native trees and 1:1 ratio for landscape/ornamental trees, and, contribute to tree-planting fund). The Authority will coordinate with the local jurisdiction to implement the most adequate mitigation and will submit a memorandum to the local agency to document compliance with such measures.

L001-3

Refer to FB-LGA-Response-BIO-01 regarding mitigation for biological resources.

L001-4

The commenter indicates that SO-MM #4 and SO-MM #1 in the Draft Supplemental EIR/EIS, as written, are not enforceable.

The commenter questions the enforceability of the mitigation measures for the Draft Supplemental EIR/EIS. CEQA requires the Authority to analyze the potential impacts of the HSR (specifically for the May 2014 Project and F-B LGA in the Draft Supplemental EIR/EIS) and identify enforceable mitigation for each significant effect of the project and to mitigate or avoid the significant effects on the environment by adopting feasible mitigation measures as part of the project (Public Resources Code Section 21001.2). NEPA requires that all relevant, reasonable mitigation measures are to be identified, even if they are outside the jurisdiction of the lead agency or the cooperating agencies, and thus would not be committed as part of the Record of Decision (RODs) of these agencies (40 C.F.R. 1502.16(h), 1505.2(c)). Based on CEQA and NEPA requirements, the Draft Supplemental EIR/EIS mitigation measures are sufficient.

Refer to Section 3.1 of the Draft Supplemental EIR/EIS which summarizes the Authority's and FRA's approach to avoid and minimize potential impacts of the F-B LGA through planning, and thoughtful design, informed by decisions they made at the conclusion of the Statewide Program EIR/EIS process, including the adopted mitigation strategies. The Draft Supplemental EIR/EIS, throughout Chapter 3, summarizes mitigation measures for the system-wide HSR and the Fresno to Bakersfield Section and as applicable mitigation measures are identified specifically for the F-B LGA, proposed station location, maintenance facilities, and power conveyance facilities. The NEPA MMEP will be amended to include new F-B LGA mitigation measures as applicable or revised mitigation measures applicable to the F-B LGA.

The commenter suggests that the Draft Supplemental EIR/EIS has inappropriately deferred the identification of the detailed mitigation measures necessary to address the significant effects that may result from construction of the F-B LGA. The Draft Supplemental EIR/EIS does not defer development of specific mitigation measures to address impacts. In addition to the Impact Avoidance and Minimization Measures identified to avoid and minimize adverse impacts, the Draft Supplemental EIR/EIS provides an extensive set of enforceable mitigation measures to address impacts. In those cases, such as biological, noise impacts, and socioeconomic and communities



L001-4

impacts where the specific site for implementing a mitigation measures is not yet identified, the mitigation measures provide specific performance standards to be achieved. Performance standards establish specific measurable parameters that must be achieved by a mitigation measure. Under CEQA, where development of specific mitigation may rely upon information not yet available, an EIR may take a phased approach to the development of specific mitigation, provided that it has analyzed the impact and made a significance determination, commits to mitigation in the form of a mitigation measure for the significant effect, and specifies "performance standards which would mitigate the significant effect of the project and which may be accomplished in more than one specified way" (14 CCR 15126.4(a)(1)(b)). The same is true under NEPA. The EIS must discuss mitigation "in sufficient detail to ensure that environmental consequences have been fairly evaluated," but it is not necessary to formulate and adopt a complete mitigation plan (Robertson v. Methow Valley Citizens Council, 490 U.S. 332, 352 [1989]). The mitigation measures identified in the Draft Supplemental EIR/EIS meet these requirements.

Specifically, SO-MM #4 will be effective because it will maintain access to farmland for farmers whose property is bisected (Draft Supplemental EIR/EIS, Section 3.12.6.1). SO-MM #1 is also effective, particularly in context with the avoidance and minimization measure SOCIO-IAMM#2 regarding relocation.

Consistent with the Authority's and FRA's practice for the Merced to Fresno Section EIR/EIS and the Fresno to Bakersfield Section Final EIR/EIS, it is anticipated that the lead agencies will adopt the mitigation measures identified in the Draft Supplemental EIR/EIS in conjunction with their decisions about the Fresno to Bakersfield Section as well as a monitoring plan. If the Authority approved the F-B LGA, the design/build contractor will reach a level of final design and, in conjunction with necessary permit requirements, the Authority will work closely with regulatory agencies and partner agencies to identify specific mitigation sites and how adopted mitigation measures with specific performance standards will be achieved. Specifically, the Authority will pursue necessary permits and approvals from other agencies, such as the U.S. Army Corps of Engineers (USACE) (Section 404 water quality permit) and California Department of Fish and Wildlife (CDFW) (Section 1600 et seq. streambed alteration agreement and Section 2081 incidental take permit), as described in Chapters 1 and 2 of the Draft

L001-4

Supplemental EIR/EIS. Such measures ensure the enforceability and success of the mitigation measures with performance standards.

L001-5

The commenter indicates that where the Authority has acknowledged that mitigation measures may cause residual significant effects, those effects are not disclosed as mandated by CEQA. The commenter provides N&V-MM #3 specifically as an example.

Section 3.4.6 of the Draft Supplemental EIR/EIS (pages 3.4-55 and 3.4-56) provides a discussion and analysis of potential residual significant effects that may occur due to implementation of N&V-MM #3. Specifically, the text describes potential residual effects to biological resources (wildlife corridors) and aesthetic/visual resources from implementation of N&V-MM #3. The Draft Supplemental EIR/EIS also discusses the potential for residual significant noise effects once installation of noise barriers occurs. If severe noise impacts would remain with the installation of the noise barriers prescribed in N&V-MM #3, noise measurements would be taken during the testing and certification phase of the HSR F-B LGA to determine whether sound insulation would reduce noise impacts in interior spaces to an acceptable level. If noise impacts would remain severe after the installation of sound insulation, then a noise easement would be negotiated with the property owner. As such, the Authority has provided analysis and has disclosed residual significant effects that could potentially occur due to mitigation measure implementation (specifically N&V-MM #3).

L001-6

The commenter indicates that BIO-MM#66 violates CEQA by addressing potential significant impacts after project approval since the USFWS 2017 Biological Opinion for the Project does not address BVLOS south of Shafter.

The Authority will comply with Public Resources Code 21104.2, regarding agency consultation issues with respect to species issues (and Section 21104.2 regarding consultation generally). As such, the Project has initiated preparation of a supplemental Biological Assessment based on recent BVLOS site assessments that were conducted as part of the Draft Supplemental EIR/EIS. BIO-MM #66 is a mitigation measure from the Supplemental Biological Assessment, included in the Draft Supplemental EIR/EIS for comment and response by the public agencies with jurisdiction, including USFWS. Furthermore, BIO-MM #66 meets the requirements of CEQA in that it implements as mitigation measures applicable to the F-B LGA and the May 2014 Project measures contained in the 2017 USFWS Biological Opinion.

L001-7

The Beech Avenue/Los Angeles Avenue connection at SR 43 cannot remain open following implementation of the F-B LGA due to the requirement to grade separate the BNSF. The existing crossing is at the north end of the new switching lead and BNSF will not allow a crossing in this location. This is not a feasible mitigation measure. Safety is the Authority's highest priority in designing the HSR System. The HSR System will be designed in accordance with all applicable federally mandated safety laws and FRA implementing regulations, applicable state safety laws and regulations, and safety policies and procedures of other train systems as may be applicable, including those establishing clearance requirements for track separation, overpass structures, and similar matters. No revisions have been made to the Final Supplemental EIS in response to this comment.

L001-8

The commenter indicates that the Draft Supplemental EIR/EIS fails to adequately analyze project impacts associated with the F-B LGA since it has been analyzed under NEPA in terms of context, intensity, and duration rather than the use of intensity thresholds as provided in the Fresno to Bakersfield Section Final EIR/EIS for the other alternatives that were studied.

As stated in Title 40 C.F.R., Section 1508.27, to analyze whether environmental impacts would significantly affect the quality of the human environment, an environmental document must consider both context and intensity. Because the FRA had issued a Record of Decision for the Fresno to Bakersfield Section and because the FRA's decision document did not consider discrete segments of the Preferred Alternative, but rather the alignment as a whole, the Draft Supplemental EIR/EIS considers the same approach. Potential impacts are described for the May 2014 Project and the F-B LGA in terms of context, intensity, and duration, but conclusions determining intensity of the overall impacts are not made. The NEPA analysis presented in the Draft Supplemental EIR/EIS is consistent with requirements in 40 C.F.R Section 1502.14 and allows decision makers and the public to make an informed choice on which alignment (either the May 2014 Project or F-B LGA) is the Preferred Alternative for the segment of the Fresno to Bakersfield Section between Poplar Avenue and Oswell Street. The NEPA analyses focus on the context and intensity of potential impact.

The commenter also indicates that the public would be better informed of F-B LGA impacts if technical studies for aesthetics and geology had been updated from the Fresno to Bakersfield Section Final EIR/EIS.

As described in Section 3.1 of the Draft Supplemental EIR/EIS (page 3.1-2) the Authority and FRA determined that several of the technical reports prepared for the Fresno to Bakersfield Section Final EIR/EIS contained sufficient detail and comparable regional analysis to use for the F-B LGA, and therefore, were not updated exclusively for the F-B LGA. Examples of technical reports from the Fresno to Bakersfield Section Final EIR/EIS that were not updated for the F-B LGA include: Aesthetics and Visual Resources; Geology, Soils, and Seismicity; Paleontological Resources; and, Geoarchaeological Investigation. Other technical reports (e.g., Air Quality Technical Report, Biological Assessment, Noise and Vibration Technical Report, Hazardous



L001-8

Materials and Wastes Technical Report, and the Transportation Technical Report) that were lacking information to complete a full analysis of the F-B LGA were updated as part of the Draft Supplemental EIR/EIS. Finally, the commenter makes a general suggestion that they were not provided a reasonable disclosure of the project's environmental impacts. Refer to Section 3.1 of the Draft Supplemental EIR/EIS, which summarizes the Authority's and FRA's approach to thoroughly analyzing the project's environmental effects, and to Chapter 8 of the Draft Supplemental EIR/EIS focusing on the comparison of alternatives.

L001-9

Although the Gossamer Grove Specific Plan area would be traversed by the F-B LGA alignment in the northeast corner, no homes, businesses, schools, parks, or other community facilities have been constructed in this area. As such, although the analysis discloses the Gossamer Grove Specific Plan (see Technical Appendix 3.13-A of the Draft Supplemental EIR/EIS) the analysis does not evaluate potential relocation or noise impacts to these properties. This approach is consistent with the methodology used for the Fresno to Bakersfield Section Final EIR/EIS and other sections of the HSR system. Revisions to Section 3.16 include the planned residences in the consideration of visual impacts to the Shafter Town Landscape Unit.

The residential units in the Gossamer Grove community currently being developed are located more than 2,500 feet from the centerline of the proposed alignment, which is the limit of the study area for the noise analysis. The study area for noise was designed based on FRA guidance to capture all areas that may experience noise impacts. Therefore the new residences in the Gossamer Grove community are located far enough away that they are not anticipated to experience noise impacts.

The primary roadway that serves to access the Gossamer Grove community is 7th Standard Road. Section 3.2, Transportation, of the Draft Supplemental EIR/EIS evaluates traffic at the 7th Standard Road interchange with SR 99, which is where the road would cross the HSR alignment. As part of the HSR project, 7th Standard Road would be raised to cross over the HSR, and therefore circulation would not be adversely impacted. Therefore, the Gossamer Grove community is not anticipated to experience traffic and circulation impacts as a result of the HSR.

Commenter claims that the new homes in Gossamer Grove were not considered in the aesthetics analysis, and that there would be a significant aesthetic impact to the newly constructed units.

Section 3.16 in the Draft Supplemental EIR/EIS does not analyze the visual impact of HSR facilities on the Gossamer Grove Specific Plan area because this area was undeveloped agricultural land at the time of preparation of the environmental document. Currently, residential units in the Specific Plan area are being developed and are at least 2,500 feet from the centerline of the proposed alignment. This portion of the Specific

L001-9

Plan area is located outside of the visual resource study area analyzed in Section 3.16, which extends 0.5 mile from the alignment centerline in rural areas. However, planned development in Gossamer Grove would occur adjacent to the alignment. Therefore, page 3.16-17 in the Draft Supplemental EIR/EIS has been amended as follows to account for the visual character and viewer sensitivity of residential development in Gossamer Grove:

Viewers in the Rural San Joaquin Valley landscape unit are few, and viewer activities are predominantly work-oriented. Viewer sensitivity is moderate for motorists and moderately low for workers. However, scattered rural residents and planned suburban residential development in the Gossamer Grove Specific Plan area located within the 0.5-mile foreground distance have high visual sensitivity. Viewer exposure of rural residents in the valley varies primarily by distance because there is often little to screen or filter views. Overall, viewer exposure in the valley is moderated by a low density of viewers

In addition, page 3.16-56 of the Draft Supplemental EIR/EIS has been amended as follows to discuss visual impacts to the Gossamer Grove area:

Although the overall number of residents in the Rural San Joaquin Valley landscape unit is small, they would have high viewer sensitivity to these visual effects. Planned suburban residential development in the Gossamer Grove Specific Plan area also would introduce residents with high viewer sensitivity adjacent to the HSR alignment near Verdugo Lane. A moderate decline in visual quality in an area with high viewer sensitivity would represent a significant impact under CEQA.

While future Gossamer Grove residents located within the visual resource study area would be highly sensitive to the F-B LGA's visual effects, the impact on residences in the Rural San Joaquin Valley Landscape Unit would remain significant. The response to this comment does not introduce substantial new information or identify a substantial increase in the severity of an environmental impact that cannot be reduced to a level of insignificance; therefore, recirculation is not required.

The commenter also stated that displacement of approximately 400 homes in the Gossamer Grove Specific Plan will also have a significant impact on Shafter's adopted

L001-9

Gossamer Grove Specific Plan will also have a significant impact on Shafter's adopted 2015-2023 Housing Element.

The Gossamer Grove Specific Plan states, "During the tentative map stage of design, the actual number of dwelling units allocated to a particular residential planning area may slightly differ from the numbers presented in Table 3-1. Up to 15% of the detached units in a particular planning area may be transferred to another detached planning area, provided that the maximum unit count for the Specific Plan as a whole does not exceed 3,432 units." Therefore, in the event that a parcel that has been identified in the Housing Element is proposed to be permanently converted as a result of the F-B LGA, the residential units could be allocated elsewhere in the Specific Plan area.



L001-10

The commenter states that the Draft Supplemental EIR/EIS fails to identify the Bakersfield BVLOS Habitat Management Plan and the potential impacts the Project could have on the plan as well as BVLOS. The commenter also references the USFWS 2017 Biological Opinion and indicates that it is not available on the USFWS website nor is it available as a Technical Appendix to Volume II of the Supplemental EIR/EIS. The commenter also indicates that the USFWS 2017 Biological Opinion does not discuss BVLOS south of Shafter. The commenter concludes that based on the lack of information about the BVLOS in the Draft Supplemental EIR/EIS, CEQA requirements are not met.

The BVLOS Habitat Management Plan associated with the Kern Fan Water Recharge Area is not located in the biological resources study areas for the F-B LGA and May 2014 Project as the Recharge area is approximately 8 miles from the F-B LGA alignment and 5 miles from the May 2014 Project. As such, the Draft Supplemental EIR/EIS does not provide an analysis on potential effects to the Kern Fan Water Recharge Area or the Bakersfield BVLOS Habitat Management Plan due to the distance from the F-B LGA and May 2014 Project alignments.

The USFWS 2017 Biological Opinion is a permit and is not required as an appendix to the Draft Supplemental EIR/EIS as it is not part of the environmental document. The USFWS 2017 Biological Opinion can be requested from the USFWS Regional Office where the Fresno to Bakersfield Section of the HSR is located.

The Authority will comply with Public Resources Code 21104.2, regarding agency consultation with respect to species issues (and Section 21104.2 regarding consultation generally). As such, the Project prepared a supplemental Biological Assessment to address BVLOS as a result of recent studies indicating that the range of this species overlaps the Fresno to Bakersfield Section alignment. The USFWS issued an amendment to the Biological Opinion for the Fresno to Bakersfield Section on July 28, 2017 that incorporates impacts to BVLOS. Section 3.7 of the Draft Supplemental EIR/EIS provides a discussion of the BVLOS and includes mitigation measures (BIO-MM#66 and BIO-MM#67) that are consistent with the amended Biological Opinion to reduce impacts to the BVLOS.

L001-10

L001-11

The commenter references planned roadways/planned roadway expansions located in rural agricultural areas. Although the HSR project is not required to be consistent with local plans, the Draft Supplemental EIR/EIS discloses the existence of Shafter's General Plan and evaluates the project's consistency with Shafter's General Plan in Technical Appendix 3.13-A of the Draft Supplemental EIR/EIS in order to provide a context for the HSR project. With respect to generalized concerns about roadway crossings, the Fresno to Bakersfield Final EIR/EIS and the Draft Supplemental EIR/EIS describe the Authority's evaluation of potential impacts to changes in vehicle movements and flow on highways and roadways, and approach to ensuring adequate traffic circulation following implementation of the project. For example, page 3.2-80 of the Fresno to Bakersfield Final EIR/EIS explains that road crossings in rural areas would occur approximately every two miles. See also page 3.2-54 of the Draft Supplemental EIR/EIS for a similar discussion. Specific information related to roadway segments and intersections, both in the City of Shafter and in Kern County, is further disclosed in the Draft Supplemental EIR/EIS (see pages 3.2-54 -60 of the Draft Supplemental EIR/EIS). The Authority has consulted with the City of Shafter extensively, including through Technical Working Group meetings, as the roadway crossing locations and specific design of roadway crossings have been developed. The minutes of each Technical Working Group meeting are available for review.

L001-12

The Draft Supplemental EIR/EIS evaluates a Maintenance of Infrastructure Facility (MOIF) for both the May 2014 Project and the F-B LGA, as described in Chapter 2 of the Draft Supplemental EIR/EIS. Year 2035 traffic projections in the City of Shafter were developed using the Kern Council of Governments (COG) Travel Demand Model, which takes into account all land uses (residential/non-residential) to be constructed by year 2035. This includes residential uses planned in and around the proposed MOIF, as well as the uses proposed in the Gossamer Grove Specific Plan. With respect to other issues raised by the commenter regarding impacts of the MOIF, no residences appear to have been constructed in the areas adjacent to the MOIF, notwithstanding any applicable General Plan land use designations. Thus, the analysis does not evaluate potential relocation or noise impacts to these properties, although the analysis discloses Shafter's General Plan. (Refer to Technical Appendix 3.13-A of the Draft Supplemental EIR/EIS.) No revisions have been made to the Final Supplemental EIS in response to this comment. Finally, the Draft Supplemental EIR/EIS includes in Section 3.19 a thorough treatment of cumulative impacts that discusses the Gossamer Grove development, along with the growth of the cities of Shafter and Bakersfield as reflected in their General Plans. Revisions to Section 3.16 include the planned residences in the consideration of visual impacts to the Shafter Town Landscape Unit. No other revisions have been made to the Final Supplemental EIS in response to this comment.

L001-13

The commenter states that the CHSRA has no local land use authority to require or implement such "anticipated densification" for any Project station location. As such, the transportation, air quality, greenhouse gas emissions, land use, water supply issues, housing, utilities, and public services significant impacts that will result from unplanned induced growth could not be mitigated by the Project.

While the commenter's assertion regarding CHSRA's local land use authority is correct, as noted on page 3.18-17 of the Draft Supplemental EIR/EIS, the densification pattern is likely to emerge in the vicinity of HSR stations under regular market forces, consistent with the Metropolitan Bakersfield General Plan and KCOG RTP/SCS. As with the May 2014 Project, the F-B LGA would not meaningfully induce substantial population growth beyond that already projected for the region, and would, therefore, be consistent with regional growth management plans.

As noted on page 3.18-14 of the Draft Supplemental EIR/EIS, the Cambridge Systematics study evaluated current land use trends that would likely change with the presence of the HSR system, which is expected to result in additional population and employment near stations and to indirectly influence the regional development pattern. The research conducted found that market forces and complementary, regulatory-style efforts by other cities to encourage increased density and a mix of land uses near rail stations have been effective in attracting higher-density development. Operation of the HSR system would encourage increased densities that would result in compact urban development around the HSR stations, and would consolidate currently projected growth and new regional employment and population around these stations.

Compared to the No Project Alternative examined in the Fresno to Bakersfield Section Final EIR/EIS, operation of the HSR system would encourage more compact, efficient land use in the region by serving as an economic driver for higher-density infill development around downtown HSR stations. These effects would support anticipated regional land use policies consistent with the Sustainable Communities and Climate Protection Act of 2008 (Senate Bill 375), which aims to reduce greenhouse gas emissions from automobiles and light trucks through transit-oriented design, and would assist communities in realizing goals set out in the regional transportation plans developed under Senate Bill 375.



L001-13

The commenter also states that the HSR's projected induced growth of 45,978 people in Kern County exceeds the 2035 projections. The commenter states that it cannot be assumed that growth in an area is of little significance to the environment per CEQA Guidelines Section 15126.2(d).

Although this is a Final Supplemental EIS, this NEPA document responds to this comment. Per, CEQA Guidelines Section 15126.2(d), which require that a project EIR discuss the ways in which the proposed project could foster economic or population growth, or construction of additional housing, either directly or indirectly, in the surrounding environment, Section 3.18 of the Draft Supplemental EIR/EIS provides a complete evaluation of growth inducing impacts. Specifically, in regard to the increased population of 45,978, which represents a 3 percent increase in Kern County's population over the No Project Alternative, page 3.18-13 of the Draft Supplemental EIR/EIS discusses this increase in the context of the overall population increase projected under the No Project scenario from Existing, which is a 76.1 percent increase between 2010 and 2035. This section concluded that although operation of the HSR system would attract some new residents to the region, it would not lead to a wholesale shift in residential locations from the Bay Area and Los Angeles into the Central Valley, and any interregional shifts in residential locations are expected to be a small portion of the growth expected for the region. Furthermore, the projected increase in populations of 3 percent in the County would be consistent with regional growth management plans, as noted above.

Submission L002 (Karen King, Golden Empire Transit, December 29, 2017)

Fresno - Bakersfield (2014 June+) - RECORD #231 DETAIL

Status: Action Pending Record Date : 1/2/2018 Response Requested:

Affiliation Type: Local Agency Interest As: Local Agency Submission Date: 12/29/2017 Submission Method: Project Email First Name : Karen Last Name : King

Professional Title : Business/Organization:

1830 Golden State Avenue

Apt./Suite No.:

City: Bakersfield State: 93301-1012 Zip Code: Telephone: 661-324-9874

Fmail Subscription : Cell Phone : Add to Mailing List: Stakeholder Comments/Issues

Fmail ·

Please see attached comments. EIR/EIS Comment : Official Comment Period :

Attachments : 231 King email 122917 Original.pdf (1 mb)

kking@getbus.org



California High Speed Rail Authority

From: Karen H. King, CEO, Golden Empire Transit District

Date: December 28, 2017

Subject: Fresno to Bakersfield Project Section Draft Supplemental EIR/EIS Comment

Thank you for the opportunity to comment on the Fresno to Bakersfield Project Section Draft Supplemental EIR/EIS. Prior to 2014, Golden Empire Transit District (GET) in Bakersfield had no opposition to the California High Speed Rail Project. Our only concern was that the station design and access accommodate intermodal transfers from the train to local bus service. While we are still concerned about that access to transit, our focus has shifted to the new alignment, the Locally Generated Alternative, which has been proposed and studied in the Supplemental EIR/EIS.

The Fresno to Bakersfield Locally Generated Alternative (LGA) locates the Bakersfield station at F Street and State Route 204 where GET's present maintenance and operations facility is located. In 2013 and 2014 GET designed a new maintenance and operations facility to be located on vacant property owned by the District and adjacent to its existing facilities. Approximately \$2 million was expended in this effort. The project was in its final construction drawing preparation phase when it was put on hold due to the agreement of the California High Speed Rail Authority (CHSRA) to study the LGA, which passes through GET's property. As a result, GET has missed it's opportunity to move into new state of the art facilities for maintaining and operating its transit fleet. Considerable resources have been subsequently expended on the existing facilities to make then useable for existing operations. Now the LGA appears to be the preferred alternative, GET has significant sunk costs for which we believe we are entitled to be compensated

In discussions with the CHSRA in 2015, 2016 and 2017, GET was led to believe that the CHSRA could and would acquire GET's property once the Draft SEIR/EIS was released. We are prepared for that to happen immediately so that we may move forward with rebuilding and relocating our operations. We have compiled the following list of costs for which we believe we should be compensated:

- 1. Replacement of our maintenance and operations facility as planned for expansion
- 2. Compensation for number one should be in year of construction dollars
- 3. Purchase of new property
- 4. Relocation costs
- 5. presently conceived new facility

L002-1

- 7. Costs of making improvements to the existing facility to extend its useful life, including, but not limited to:
 - a. Repiping facilities
 - b. Adding modular buildings to add office space
 - c Adding sentic facilities
 - d. Adding parking facilities

1830 Golden State Avenue - Bakersfield, California 93301-1012 phone (661) 324-9874 fax (661) 869-6394 www.getbus.org

October 2019

California High-Speed Rail Authority



Submission L002 (Karen King, Golden Empire Transit, December 29, 2017) - Continued

Golden Empire Transit District
Fresno to Bakersfield Project Section Draft Supplemental EIR/EIS Comment
Page 2 of 3

L002-1

- e. Reroofing the administration building
- f. Repaving the parking lot
- g. Adding maintenance bays to accommodate 45 foot buses
- h. New paint booth
- New bus wash
- Lost opportunity for implementing BRT because we cannot service 60 foot buses at existing facility
- 9. Cost of leasing office space or adding additional temporary buildings to accommodate staff growth
- 10. Lost value of CNG station upgrade that was recently completed
- Replacement of newer shop equipment (e.g. hoists) that was going to be transferred into the new facility
- 12. Lost federal grants that were funds programmed for the new facility
- 13. Lost revenue because we can't expand service because we can't expand fleet
- 14. Potential increase in operating costs if the new facility location is not as efficient as this location
- 15. Replacement of the CNG fuel equipment and station
- 16. Potential demo/abatement of existing structures on new property
- Depending on the new site location, increased operational costs because of the distance to/from the existing routes
- Public Outreach expenses to inform and promote GET services from the new location, i.e. quality of services will not change/be reduced because of facilities relocation, etc.
- 19. Costs for new environmental studies of a new site
- 20. Potential environmental mitigation requirements of the project for a new site
- Cost of workplace inefficiencies for having GET staff working from multiple temporary trailers and /or leased office spaces
- 22. Change management costs for the operational transition and training of staff into a new campus facility
- New site utilities supply/access, i.e. natural gas supply (approximately 400 psi), power requirements (240-480 volt) for compression operations, water
- 24. New site security costs
- 25. Potential current location de-valuation, (CHSRA and GET negotiations)
- Loss of Federal Transit Administration appropriations funding caused by CHSRA alignment determination delays, (unable to obligate funding for new projects due to site changes)

L002-2

GET respectfully requests action on the part of the CHSRA to initiate acquisition of the District's property immediately so that we may resolve our maintenance and operations facility issues efficiently and effectively.

L002-3

Regarding the station area design, GET continues to be concerned that station design adequately consider public transit access and egress as well as through put to facilitate intermodal transfer from the high speed trains to local public transit. The station area design should also not impede the smooth operations of local transit in the downtown area for those routes not serving the F Street station directly. The SEIR/EIS discusses transit connection between the F Street station and the Amtrak Station and a downtown circulator service. It does not, however, articulate how these services would be funded

L002-4

Golden Empire Transit District
Fresno to Bakersfield Project Section Draft Supplemental EIR/EIS Comment
Page 3 of 3

L002-5

Golden Empire Transit District and Kern Council of Governments Metropolitan Bakersfield Transit System Long-Range Plan (2012) calls for the implementation of Bus Rapid Transit on Chester Avenue by 2020. Because of GET's new maintenance and operations facility delay, implementation of BBT on Chester Ave. will be delayed beyond that 2020 period. The BRT is a GET project, not a City of Bakersfield project as identified in the SEIR/EIS. Should the BRT be implemented before the high speed train station is developed, it will be important that the station construction not disrupt the BRT service and that the design of the Chester Street access to the station not interfere with the BRT alignment and operation.

L002-7

L002-6

GET is anxious to get a resolve to its facility issues. The three years it has taken to prepare the SEIR/EIS for the LGA has had a negative impact on the District, our facilities and our plans for the future. It has also put the District at risk of losing federal grant funds from the Federal Transit Administration that were programmed to be used for certain construction aspects of a new maintenance and operations facility. GET urges the CHSRA to honor its commitment to early acquisition of GET's

or who would operate them

Response to Submission L002 (Karen King, Golden Empire Transit, December 29, 2017)

L002-1

The commenter has compiled a list of items for which Golden Empire Transit (GET) are requesting compensation. The list includes items such as purchase, build, and move to a new facility as well as temporary upkeep of current facility.

The Authority would acquire the land of property owners whose land is directly affected by the project in accordance with the Uniform Relocation Assistance and Real Property Acquisition Policies Act of 1970 (42 U.S.C. sec. 4601 et seq.) (Uniform Act). The Uniform Act establishes minimum standards for treatment and compensation of individuals whose real property is acquired for a federally funded project. For more information on the Uniform Act, see Appendix 3.12-A of the Fresno to Bakersfield Section Final EIR/EIS and FB-Response-SO-01 of the Fresno to Bakersfield Section Final EIR/EIS. Information about acquisition, compensation, and relocation assistance is also available on the Authority's website, please see, Your Property, Your High-Speed Rail Project (Authority 2013).

If the facility is acquired, coordination with GET will comply with SO-MM#3, found in Section 3.12.6.2 of the Draft Supplemental EIR/EIS. The measure states:

The Authority will minimize impacts resulting from the disruption to key community facilities. [...] The Authority will consult with the appropriate respective parties before land acquisition to assess potential opportunities to reconfigure land use and buildings and/or relocate affected facilities, as necessary, to minimize the disruption of facility activities and services, and also to ensure relocation that allows the community currently served to continue to access these services. Because many of these community facilities are located in Hispanic communities, the Authority will continue to implement a comprehensive Spanish-language outreach program for these communities as land acquisition begins. This program will facilitate the identification of approaches that would maintain continuity of operation and allow space and access for the types of services currently provided and planned for these facilities. Also, to avoid disruption to these community amenities, the Authority will ensure that all reconfiguring of land uses or buildings, or relocating of community facilities is completed before the demolition of any existing structures.

L002-2

The Authority acknowledges GET's planning and funding challenges resulting from the consideration of the F-B LGA. Consistent with the requirements of the Uniform Relocation Act, if the F-B LGA is approved, the Authority is committed to continuing to work closely and proactively with GET to facilitate GET's ability to plan ahead and address issues of concern related to right-of-way acquisition.

Right-of-way acquisition is scheduled to begin in late 2018. The Authority will continue to make every effort to coordinate with GET to minimize the disruption of GET facility activities and services. The Authority's relocation assistance documents in Appendix 3.12-A of the Fresno to Bakersfield Section Final EIR/EIS, available on the Authority's website, outline compensation and acquisition procedures in detail.



Response to Submission L002 (Karen King, Golden Empire Transit, December 29, 2017) - Continued

L002-3

Refer to Standard Response FB-LGA-Response-GENERAL-05: Proximity of F Street Station to Downtown and Amtrak Station.

The traffic flow in and out of the station was developed based on select zone runs developed for the project using the KernCOG Travel Demand Model. Where impacts to traffic flows were identified, mitigation measures are provided to address these impacts. Internal circulation within the site was not analyzed consistent with the methodology followed in the Fresno to Bakersfield Section Final EIR/EIS. However, as described in Chapter 2, F-B LGA Description, of the Draft Supplemental EIR/EIS, the design of the circulation network around the F Street Station would be organized to maximize separation of flows of private vehicle and public transit circulation to reduce delays of public transit caused by traffic congestion. The existing transit center to the east of F Street, where a future bus rapid transit line would be constructed, would also be connected to the primary building of the F Street Station with a dedicated bike/pedestrian walkway that is grade-separated at F Street. These features are examples of how the station design considers public transit access/egress and throughput to facilitate transfer from HSR trains to other modes of transport. Also, as described in Section 3.13, Station Planning, Land Use and Development, the F Street Station would be designed as a multi-modal transportation hub that would maximize intermodal transportation opportunities, meeting overall project objectives consistent with the voter-approved Proposition 1A.

Avoidance and Minimization Measure TRA-AM#7, Maintenance of Public Transit Access and Routes, requires that the Authority coordinate with the appropriate transit jurisdiction prior to limiting access during the construction phase of the project. Potential actions that would impact access to transit include, but are not limited to, relocating or removing bus stops, limiting access to bus stops or transfer facilities, or otherwise restricting or constraining public transit operations. Public transit access and routing will be maintained during construction, where feasible, through implementation of this measure.

Finally, FB-LGA-Response-GENERAL-05: Proximity of F Street Station to Downtown and Amtrak Station, provides additional information regarding the Authority's HST Station Area Development: General Principles and Guidelines (2011), which call for transit accessibility and proximity to transit corridors in the selection and design of the

L002-3

HSR stations. The response also describes the ongoing Station Area planning process being undertaken by the City of Bakersfield, which would link the F Street Station to the rest of the downtown area including through multimodal connectivity.

No revisions to the Final Supplemental EIS have been made in response to this comment.

L002-4

The City of Bakersfield Making Downtown Bakersfield Vision Plan (May 2018; Vision Plan), available on the City's website, illustrates the City's plan for the revitalization of Downtown Bakersfield in conjunction with the Bakersfield HSR Station. The City's mass transit vision is included in Section 3.4 of the Vision Plan, and contains additional information pertaining to the proposed Bus Rapid Transit upgrades, circulator shuttle, and new mobility hubs. The City's phased development strategy, included in Chapter 4 of the Vision Plan, addresses possible funding sources.

L002-5

The Authority acknowledges the delay in the implementation of Golden Empire Transit's Bus Rapid Transit (BRT) Project. The commenter suggests that the Draft Supplemental EIR/EIS identifies the BRT as a City of Bakersfield project. The reference to BRT is on page 3.13-15 of the Draft Supplemental EIR/EIS. City of Bakersfield Planning Director Jacqui Kitchen is cited as the source of this information, though the BRT project is not listed as a City project. Text clarifying that BRT is a GET project has been added to Section 3.13, Station Planning, Land Use, and Development of the Final Supplemental EIS. Refer to Volume I Changes to the Draft Supplemental EIS (Errata) of the Final Supplemental EIS.

L002-6

Per Avoidance and Minimization Measure TRA-AM-#7, Maintenance of Public Transit Access and Routes, in Section 3.2.5 of the Draft Supplemental EIR/EIS, should construction of the station interfere with BRT service, the Authority will work with GET to identify temporary, alternate routes for safe and efficient operation of the BRT service.

Response to Submission L002 (Karen King, Golden Empire Transit, December 29, 2017) - Continued

L002-7

The Authority acknowledges GET's planning and funding challenges resulting from the consideration of the F-B LGA. Consistent with the requirements of the Uniform Relocation Act, if the F-B LGA is approved, the Authority is committed to continuing to work closely and proactively with GET to facilitate GET's ability to plan ahead and address issues of concern related to right-of-way acquisition.

Right-of-way acquisition is scheduled to begin in late 2018. The Authority will continue to make every effort to coordinate with GET to minimize the disruption of GET facility activities and services. The Authority's relocation assistance documents in Appendix 3.12-A of the Fresno to Bakersfield Section Final EIR/EIS, available on the Authority's website, outline compensation and acquisition procedures in detail.



Submission L003 (Paul Candelaria, Kern County Public Works, January 16, 2018)

Fresno - Bakersfield (2014 June+) - RECORD #338 DETAIL

Status: Record Date : Action Pending 1/16/2018

Response Requested: Affiliation Type : Interest As: Submission Date:

Local Agency Local Agency 1/16/2018 Project Email

First Name : Paul Last Name : Candelaria

Professional Title: Business/Organization

Submission Method:

Address : Apt./Suite No. City: State:

Zip Code: Telephone: Email:

661-862-8869 paulc@kerncounty.com

Email Subscription: Cell Phone : Add to Mailing List:

Stakeholder Comments/Issues

To Whom It May Concern,

Please see the attached PDF for comments on the Draft Supplemental EIT/EIS

Thank you,

Paul Candelaria

Engineer III

Kern County Public Works Department.

Building & Development Division (661) 862-8869 Direct

(661) 862-8851 Fax

paulc@kerncounty.com

FIR/FIS Comment Official Comment Period

Attachments : 338_KernCountyPublicWorksDept_email_011618_Attachment.pdf (104 kb) KERN COUNTY PUBLIC WORKS DEPARTMENT CRAIG M. POPE, P.E., DIRECTOR

ADMINISTRATION & ENGINEERING **BUILDING & DEVELOPMENT** OPERATIONS & MAINTENANCE

2700 "M" STREET, SUITE 400 BAKERSFIELD, CA 93301-2370

January 16, 2018

Fresno to Bakersfield Project Section Draft Supplemental EIR/EIS Comment 770 L Street, Suite 600 Sacramento, CA 95814

Subject: California High Speed Rail - Fresno to Bakersfield Section Supplemental EIR/EIS

To Whom It May Concern,

L003-1

L003-2

This department has reviewed the Draft Supplemental Environmental Impact Report/Environmental Impact Statement and Analysis of the Comparable Section and has the following comments:

- 1) Regarding the timeframe given to review the DEIR/EIS and the time of availability. Additional time to review a project of this magnitude would have been appreciated, especially considering the time of the year i.e. - holidays.
- 2) The Environmental Footprint of the project should not be restricted as part of this review since the final design is not complete and could not be adequately reviewed within the limited comment period as noted above. Additional comments should be able to be made during each stage of design.
- 3) Per Appendix 3.19-B; Table B-2 Planned Transportation Projects Kern County, page 3.19-B-4. T#9 needs to be revised. Landco Drive north of Hageman Road is a local road.
- 4) Appendix 8-A; Table 8-A-1 Transportation Impact Comparison between the May 2014 Project and F-B LGA, page 8-A-14. Column May 2014 Project lists 1 intersection would experience significant impact. Yet the paragraph following states 11. Please review and revise.
- 5) Under the section 3.2 Transportation, please take a look at the tables from page 3.2-27 thru 3.2-62 and make sure the roadway segments and intersection numbers match. For instance, on page 3.2-32 Table 3.2-8 Existing Conditions and page 3.2-59 Table 3.2-23 (2035) Plus Project. The intersection numbers do not match. This is very confusing.
- 6) Section 3.2 Transportation; Table 3.2-13 Year 2035 No Project Intersections Operating at Levels-of-Service E or F - Kern County. Please explain how the intersection of Olive Drive and Knudsen Drive not make the list.

Submission L003 (Paul Candelaria, Kern County Public Works, January 16, 2018) - Continued

L003-3

 Section 3.2 Transportation, page 3.2-55 after Table 3.2-18. Please revise, Error! Not a valid bookmark self-reference.

Comments for design layout of Plans

L003-4

- 8) Consider eliminating the Golden State Highway connection to 7th Standard Road and improve the intersection of Snow Road at Golden State Highway. This would also allow for improvement of the on/off-ramps at that location.
- 9) The Design Speed on 7th Standard Road should be at least 45 mph.
- 10) The 7th Standard bridge width over the railroad and State Route 99 should be Arterial width.
- 11) The raised median should be at least 14 feet, but at Arterial intersections, similar to Coffee Road, the median should follow Kern County Development Standards, Plate number R35.
- 12) Design elements will need to be dealt with later.

Thank you for the opportunity to comment on this project. If you have any questions or comments, please contact me at this department.

fullow

Paul Candelaria

L003-3

7) Section 3.2 Transportation, page 3.2-55 after Table 3.2-18. Please revise, Error! Not a valid bookmark self-reference.

Comments for design layout of Plans

L003-4

- 8) Consider eliminating the Golden State Highway connection to 7th Standard Road and improve the intersection of Snow Road at Golden State Highway. This would also allow for improvement of the on/off-ramps at that location.
- 9) The Design Speed on 7th Standard Road should be at least 45 mph.
- 10) The 7th Standard bridge width over the railroad and State Route 99 should be Arterial width.
- 11) The raised median should be at least 14 feet, but at Arterial intersections, similar to Coffee Road, the median should follow Kern County Development Standards, Plate number R35.
- 12) Design elements will need to be dealt with later.

Thank you for the opportunity to comment on this project. If you have any questions or comments, please contact me at this department.

Paul Candelaria



Response to Submission L003 (Paul Candelaria, Kern County Public Works, January 16, 2018)

L003-1

The commenter indicates that the timeframe given to review the Draft Supplemental EIR/EIS and its availability was not adequate and indicates additional review time would have been appreciated. The commenter also indicates that the Environmental Footprint of the Project should not be restricted as part of this review since the final design is not complete. The commenter indicates that additional comment opportunities should be made during each stage of design. The Fresno to Bakersfield Section Draft Supplemental EIR/EIS was circulated for 60 days as required by CEQA (CEQA Guidelines §15080-15088).

In accordance with CEQA, the Draft Supplemental EIR/EIS was circulated for 60 days. The CEQA Guidelines provide:

The public review period for a draft EIR shall not be less than 30 days nor should it be longer than 60 days except under unusual circumstances. When a draft EIR is submitted to the State Clearinghouse for review by state agencies, the public review period shall not be less than 45 days, unless a shorter period, not less than 30 days, is approved by the State Clearinghouse. (14 C.C.R. 15105)

Likewise, Section 13(c)(9) of the FRA Procedures for Considering Environmental Impacts provides:

The draft EIS shall be made available for public and agency comment for at least 45 days from the Friday following the week the draft EIS was received by EPA. The time period for comments on the draft EIS shall be specified in a prominent place in the document, but comments received after the stated time period expires should be considered to the extent possible. (64 FR 101, page 28545, May 26, 1999)

The Authority and FRA believe the time provided was sufficient for the public to review and provide comments on the Fresno to Bakersfield Section Draft Supplemental EIR/EIS. A formal public hearing was held in Bakersfield on December 19, 2017, at which written and verbal comments were accepted on the Draft Supplemental EIR/EIS.

Per the requirements set out by the CEQA Guidelines 15086 and 15087, the Authority and FRA provided widespread notice of the availability of the Draft Supplemental EIR/EIS to ensure that members of the public and local, state and federal agencies had

L003-1

the opportunity to review and provide comments. The Authority and FRA provided broad notice of the availability of the Supplemental EIR/EIS in the following ways: by mailing a notice to all individuals/organizations that have requested notice in writing; AND publication in newspaper(s) of general circulation; by directing mailing to owners/occupants of property within 300 feet of the F-B LGA footprint and the May 2014 Project footprint; via direct mailing to agencies, elected officials, tribes, etc.; via direct mailing to all on the project mailing list; by submitting copies to State Clearinghouse for state agency review; and via publication in the federal register. The Authority and FRA provided access to the Draft Supplemental EIR/EIS in the following ways: the entire Draft Supplemental EIR/EIS, Volumes I through III, were made available on the Authority's website; CDs containing these documents were made available to anyone who requested them (in writing), free of charge; and by making CDs and printed copies available in public libraries in the vicinity of the affected alignments and the Authority offices. The Authority and FRA facilitated awareness of the availability of the Draft Supplemental EIR/EIS in the following ways: by providing information during monthly agency meetings and regular consultations; by holding general public meetings as well as individual meetings with stakeholders; by holding a public meeting; and by using mailed announcements.

Chapter 10 of the Draft Supplemental EIR/EIS lists the agencies, Native American tribes, elected officials, and organizations and businesses that were provided mailed notice of the availability of the document. Between November 3 and November 9, 2017, the Authority published a press release in all major newspapers in the area advising the public of the availability of the Draft Supplemental EIR/EIS on the Authority's website. The Authority used the County Assessors' rolls in Kern County to identify and provide notice to owners of land affected or within a 300-foot buffer of the May 2014 Project and F-B LGA rights-of-way property acquisition.

The public was given the opportunity to comment in any of several ways. Comments could be submitted to the Authority and FRA by card or letter (including cards and letters submitted at the public hearing), verbally at the public hearing, and by means of e-mail. The Authority and FRA have considered comments received after January 16, 2018 on the Draft Supplemental EIR/EIS. These comments are reproduced here in Chapters 19 through 25 of this Final Supplemental EIS. A total of 286 submission letters (a

Response to Submission L003 (Paul Candelaria, Kern County Public Works, January 16, 2018) - Continued

L003-1

submission letter by an individual or organization could consist of one or multiple comments) were submitted on the Draft Supplemental EIR/EIS. These submissions were provided via e-mail, via mailed letters, and via the Authority's website.

Refer to Section 3.1 of the Draft Supplemental EIR/EIS (pages 3.1-5 and 3.1-6) for a description of the resource study areas evaluated for the F-B LGA analysis. The specific study areas applicable to the resource topics are also defined in the following sections:

- •3.2 Transportation (Section 3.2.3)
- •3.3 Air Quality and Global Climate Change (Section 3.3.3)
- •3.4 Noise and Vibration (Section 3.4.2)
- •3.5 Electromagnetic Fields and Electromagnetic Interference (Section 3.5.2.3)
- •3.6 Public Utilities and Energy (Section 3.6.3)
- •3.7 Biological Resources and Wetlands (Section 3.7.2.3)
- •3.8 Hydrology and Water Resources (Section 3.8.2.2)
- •3.9 Geology, Soils, Seismicity, and Paleontological Resources (Section 3.9.2)
- •3.10 Hazardous Materials and Wastes (Section 3.10.2.1)
- •3.11 Safety and Security (Section 3.11.2.3)
- •3.12 Socioeconomics and Communities (Sections 3.12.3.1 and 3.12.3.2)
- •3.13 Station Planning, Land Use and Development (Section 3.13.2)
- •3.14 Agricultural Land (Section 3.14.3)
- •3.15 Parks, Recreation and Open Space (Section 3.15.2)
- •3.16 Aesthetics and Visual Resources (Section 3.16.2)
- •3.17 Cultural Resources (Section 3.17.2.1)
- •3.18 Regional Growth (Section 3.18.2.1)
- •3.19 Cumulative Impacts (Section 3.19.2)
- •Chapter 4 Section 4(f)/6(f) Evaluation (Section 4.2.2.1)
- Chapter 5 Environmental Justice (Section 5.4.1)

L003-2

The suggested corrections have been reviewed and Appendix 3.19-B has been revised as appropriate. Refer to Volume II Changes to the Draft Supplemental EIS (Errata) of this Final Supplemental EIS.

Table 8-A-1 lists one study intersection that would have significant impacts during the Construction Period, but eleven intersections that would experience a significant impact under Future (Year 2035) with Project Conditions (operational). In the paragraph below, the summary specifies that in the Bakersfield station area, the May 2014 Project would have significant impacts on eleven study intersections, while the F-B LGA would have significant impacts on nine study intersections. The text and table have not been changed.

Pages 3.2-27 through 3.2-62 were reviewed, and no mismatched numbers were found.

Table 3.2-13 shows intersections evaluated in Kern County. Olive Drive and Knudsen Avenue was evaluated as part of the Station Area analysis and is included in Table 3.2-16

The requested changes would not materially change the findings of the assessment or add new information required to inform the decision makers and as such the requested change has not been made.

L003-3

The error message included under Impact TR#11 has been corrected. Refer to Volume I Changes to the Draft Supplemental EIS (Errata) of this Final Supplemental EIS.



Response to Submission L003 (Paul Candelaria, Kern County Public Works, January 16, 2018) - Continued

L003-4

- 8) The FB-LGA represents Preliminary Engineering for Project Definition. Additional design development and opportunities for review of and comment on the engineering documents will be available in future stages, and the Authority will continue to coordinate with local agencies regarding these design details.
- 9) Increasing the speed on 7th Standard Road over SR 99 will increase the length of the vertical curve near the Lerdo Canal channel. The existing Lerdo Canal Bridge would require replacement resulting in additional impacts to state waters. The higher speed would also require additional impacts to the Northbound SR 99 on/off ramps/Quinn Road intersections and potentially adjacent properties.
- 10) The arterial cross section width of 110 feet right-of-way to right-of-way will be provided at a minimum. Within the interchange, the road and right-of-way width will vary with roadway and ramp geometric constraints.
- 11) The project will provide County standard roadway transition R35, where appropriate.
- 12) The Authority will continue discussions with local authorities as the project design is finalized.

Submission L004 (Paul Candelaria, Kern County Public Works, January 16, 2018)

Fresno - Bakersfield (2014 June+) - RECORD #351 DETAIL

Status: Action Pending Record Date : 1/16/2018 Response Requested: Affiliation Type : Local Agency Interest As: Local Agency Submission Date: 1/16/2018 Submission Method: Website First Name : Paul Last Name : Candelaria

Business/Organization: Kern County Public Works

Engineer

Address :

Apt./Suite No.

Professional Title :

 City:
 Bakersfield

 State:
 CA

 Zip Code:
 93301

 Telephone:
 661-862-8869

 Email:
 paulc@kerncounty.com

Email Subscription :

Cell Phone :

Add to Mailing List: No Stakeholder Comments/Issues:

Please see the attached PDF for Kern County Comments

EIR/EIS Comment : Yes

Official Comment Period :

Attachments: 351_Candelaria_website_011618_Attachment.pdf (104 kb)

KERN COUNTY PUBLIC WORKS DEPARTMENT CRAIG M. POPE, P.E., DIRECTOR

ADMINISTRATION & ENGINEERING BUILDING & DEVELOPMENT FINANCE OPERATIONS & MAINTENANCE



2700 "M" STREET, SUITE 400 BAKERSFIELD, CA 93301-2370

> Phone: (661) 862-8850 FAX: (661) 862-885 Toll Free: (800) 552-5376 Option 5

January 16, 2018

Fresno to Bakersfield Project Section Draft Supplemental EIR/EIS Comment 770 L Street, Suite 600 Sacramento, CA 95814

Subject: California High Speed Rail - Fresno to Bakersfield Section Supplemental EIR/EIS

To Whom It May Concern,

This department has reviewed the Draft Supplemental Environmental Impact Report/Environmental Impact Statement and Analysis of the Comparable Section and has the following comments:

- Regarding the timeframe given to review the DEIR/EIS and the time of availability. Additional
 time to review a project of this magnitude would have been appreciated, especially considering
 the time of the year i.e. holidays.
- 2) The Environmental Footprint of the project should not be restricted as part of this review since the final design is not complete and could not be adequately reviewed within the limited comment period as noted above. Additional comments should be able to be made during each stage of design.
- Per Appendix 3.19-B; Table B-2 Planned Transportation Projects Kern County, page 3.19-B-4. T#9 needs to be revised. Landco Drive north of Hageman Road is a local road.
- 4) Appendix 8-A; Table 8-A-1 Transportation Impact Comparison between the May 2014 Project and F-B LGA, page 8-A-14. Column May 2014 Project lists 1 intersection would experience significant impact. Yet the paragraph following states 11. Please review and revise.
- 5) Under the section 3.2 Transportation, please take a look at the tables from page 3.2-27 thru 3.2-62 and make sure the roadway segments and intersection numbers match. For instance, on page 3.2-32 Table 3.2-8 Existing Conditions and page 3.2-59 Table 3.2-23 (2035) Plus Project. The intersection numbers do not match. This is very confusing.
- 6) Section 3.2 Transportation; Table 3.2-13 Year 2035 No Project Intersections Operating at Levels-of-Service E or F - Kern County. Please explain how the intersection of Olive Drive and Knudsen Drive not make the list.

L004-2

L004-1

California High-Speed Rail Authority

October 2019



Submission L004 (Paul Candelaria, Kern County Public Works, January 16, 2018) - Continued

L004-3

 Section 3.2 Transportation, page 3.2-55 after Table 3.2-18. Please revise, Error! Not a valid bookmark self-reference.

Comments for design layout of Plans

L004-4

- 8) Consider eliminating the Golden State Highway connection to 7th Standard Road and improve the intersection of Snow Road at Golden State Highway. This would also allow for improvement of the on/off-ramps at that location.
- 9) The Design Speed on 7th Standard Road should be at least 45 mph.
- 10) The 7th Standard bridge width over the railroad and State Route 99 should be Arterial width.
- 11) The raised median should be at least 14 feet, but at Arterial intersections, similar to Coffee Road, the median should follow Kern County Development Standards, Plate number R35.
- 12) Design elements will need to be dealt with later.

Thank you for the opportunity to comment on this project. If you have any questions or comments, please contact me at this department.

DUIN

Paul Candelaria

L004-3

7) Section 3.2 Transportation, page 3.2-55 after Table 3.2-18. Please revise, Error! Not a valid bookmark self-reference.

Comments for design layout of Plans

L004-4

- 8) Consider eliminating the Golden State Highway connection to 7th Standard Road and improve the intersection of Snow Road at Golden State Highway. This would also allow for improvement of the on/off-ramps at that location.
- 9) The Design Speed on 7th Standard Road should be at least 45 mph.
- 10) The 7th Standard bridge width over the railroad and State Route 99 should be Arterial width.
- 11) The raised median should be at least 14 feet, but at Arterial intersections, similar to Coffee Road, the median should follow Kern County Development Standards, Plate number R35.
- 12) Design elements will need to be dealt with later.

Thank you for the opportunity to comment on this project. If you have any questions or comments, please contact me at this department.

Paul Candelaria

Response to Submission L004 (Paul Candelaria, Kern County Public Works, January 16, 2018)

L004-1

The commenter indicates that the timeframe given to review the Draft Supplemental EIR/EIS and its availability was not adequate and indicates additional review time would have been appreciated. The commenter also indicates that the Environmental Footprint of the Project should not be restricted as part of this review since the final design is not complete. The commenter indicates that additional comment opportunities should be made during each stage of design. The Fresno to Bakersfield Section Draft Supplemental EIR/EIS was circulated for 60 days as required by CEQA (CEQA Guidelines §15080-15088).

In accordance with CEQA, the Draft Supplemental EIR/EIS was circulated for 60 days. The CEQA Guidelines provide:

The public review period for a draft EIR shall not be less than 30 days nor should it be longer than 60 days except under unusual circumstances. When a draft EIR is submitted to the State Clearinghouse for review by state agencies, the public review period shall not be less than 45 days, unless a shorter period, not less than 30 days, is approved by the State Clearinghouse. (14 C.C.R. 15105)

Likewise, Section 13(c)(9) of the FRA Procedures for Considering Environmental Impacts provides:

The draft EIS shall be made available for public and agency comment for at least 45 days from the Friday following the week the draft EIS was received by EPA. The time period for comments on the draft EIS shall be specified in a prominent place in the document, but comments received after the stated time period expires should be considered to the extent possible. (64 FR 101, page 28545, May 26, 1999)

The Authority and FRA believe the time provided was sufficient for the public to review and provide comments on the Fresno to Bakersfield Section Draft Supplemental EIR/EIS. A formal public hearing was held in Bakersfield on December 19, 2017, at which written and verbal comments were accepted on the Draft Supplemental EIR/EIS.

Per the requirements set out by the CEQA Guidelines 15086 and 15087, the Authority and FRA provided widespread notice of the availability of the Draft Supplemental EIR/EIS to ensure that members of the public and local, state and federal agencies had

L004-1

the opportunity to review and provide comments. The Authority and FRA provided broad notice of the availability of the Draft Supplemental EIR/EIS in the following ways: by mailing a notice to all individuals/organizations that have requested notice in writing; AND publication in newspaper(s) of general circulation; by directing mailing to owners/occupants of property within 300 feet of the F-B LGA footprint and the May 2014 Project footprint; via direct mailing to agencies, elected officials, tribes, etc.; via direct mailing to all on the project mailing list; by submitting copies to State Clearinghouse for state agency review; and via publication in the federal register. The Authority and FRA provided access to the Draft Supplemental EIR/EIS in the following ways: the entire Draft Supplemental EIR/EIS, Volumes I through III, were made available on the Authority's website; CDs containing these documents were made available to anyone who requested them (in writing), free of charge; and by making CDs and printed copies available in public libraries in the vicinity of the affected alignments and the Authority offices. The Authority and FRA facilitated awareness of the availability of the Draft Supplemental EIR/EIS in the following ways: by providing information during monthly agency meetings and regular consultations; by holding general public meetings as well as individual meetings with stakeholders; by holding a public meeting; and by using mailed announcements.

Chapter 10 of the Draft Supplemental EIR/EIS lists the agencies, Native American tribes, elected officials, and organizations and businesses that were provided mailed notice of the availability of the document. Between November 3 and November 9, 2017, the Authority published a press release in all major newspapers in the area advising the public of the availability of the Draft Supplemental EIR/EIS on the Authority's website. The Authority used the County Assessors' rolls in Kern County to identify and provide notice to owners of land affected or within a 300-foot buffer of the May 2014 Project and F-B LGA rights-of-way property acquisition.

The public was given the opportunity to comment in any of several ways. Comments could be submitted to the Authority and FRA by card or letter (including cards and letters submitted at the public hearing), verbally at the public hearing, and by means of e-mail. The Authority and FRA have considered comments received after January 16, 2018 on the Draft Supplemental EIR/EIS. These comments are reproduced here in Chapters 20 through 26 of this Draft Supplemental EIR/EIS. A total of 286 submission letters (a



Response to Submission L004 (Paul Candelaria, Kern County Public Works, January 16, 2018) - Continued

L004-1

submission letter by an individual or organization could consist of one or multiple comments) were submitted on the Draft Supplemental EIR/EIS. These submissions were provided via e-mail, via mailed letters, and via the Authority's website.

Refer to Section 3.1 of the Draft Supplemental EIR/EIS (pages 3.1-5 and 3.1-6) for a description of the resource study areas evaluated for the F-B LGA analysis. The specific study areas applicable to the resource topics are also defined in the following sections:

- •3.2 Transportation (Section 3.2.3)
- •3.3 Air Quality and Global Climate Change (Section 3.3.3)
- •3.4 Noise and Vibration (Section 3.4.2)
- •3.5 Electromagnetic Fields and Electromagnetic Interference (Section 3.5.2.3)
- •3.6 Public Utilities and Energy (Section 3.6.3)
- •3.7 Biological Resources and Wetlands (Section 3.7.2.3)
- •3.8 Hydrology and Water Resources (Section 3.8.2.2)
- •3.9 Geology, Soils, Seismicity, and Paleontological Resources (Section 3.9.2)
- •3.10 Hazardous Materials and Wastes (Section 3.10.2.1)
- •3.11 Safety and Security (Section 3.11.2.3)
- •3.12 Socioeconomics and Communities (Sections 3.12.3.1 and 3.12.3.2)
- •3.13 Station Planning, Land Use and Development (Section 3.13.2)
- •3.14 Agricultural Land (Section 3.14.3)
- •3.15 Parks, Recreation and Open Space (Section 3.15.2)
- •3.16 Aesthetics and Visual Resources (Section 3.16.2)
- •3.17 Cultural Resources (Section 3.17.2.1)
- •3.18 Regional Growth (Section 3.18.2.1)
- •3.19 Cumulative Impacts (Section 3.19.2)
- •Chapter 4 Section 4(f)/6(f) Evaluation (Section 4.2.2.1)
- Chapter 5 Environmental Justice (Section 5.4.1)

L004-2

The suggested corrections have been reviewed and revisions have been made to the document, as necessary. Refer to Volume I Changes to the Draft Supplemental EIS (Errata) of this Final Supplemental EIS.

Table 8-A-1 lists one study intersection that would have significant impacts during the Construction Period, but eleven intersections that would experience a significant impact under Future (Year 2035) with Project Conditions (operational). In the paragraph below, the summary specifies that in the Bakersfield station area, the May 2014 Project would have significant impacts on eleven study intersections, while the F-B LGA would have significant impacts on nine study intersections. The text and table have not been changed.

Pages 3.2-27 through 3.2-62 were reviewed, and no mismatched numbers were found.

Table 3.2-13 shows intersections evaluated in Kern County. Olive Drive and Knudsen Avenue was evaluated as part of the Station Area analysis and is included in Table 3.2-16

The requested changes would not materially change the findings of the assessment or add new information required to inform the decision makers and as such the requested change has not been made.

L004-3

The error message included under Impact TR#11 has been corrected. Refer to Volume I Changes to the Draft Supplemental EIS (Errata) of this Final Supplemental EIS.

Response to Submission L004 (Paul Candelaria, Kern County Public Works, January 16, 2018) - Continued

L004-4

- 8) The FB-LGA represents Preliminary Engineering for Project Definition. Additional design development and opportunities for review of and comment on the engineering documents will be available in future stages, and the Authority will continue to coordinate with local agencies regarding these design details.
- 9) Increasing the speed on 7th Standard Road over SR 99 will increase the length of the vertical curve near the Lerdo Canal channel. The existing Lerdo Canal Bridge would require replacement resulting in additional impacts to state waters. The higher speed would also require additional impacts to the Northbound SR 99 on/off ramps/Quinn Road intersections and potentially adjacent properties.
- 10) The arterial cross section width of 110 feet right-of-way to right-of-way will be provided at a minimum. Within the interchange, the road and right-of-way width will vary with roadway and ramp geometric constraints.
- 11) The project will provide County standard roadway transition R35, where appropriate.
- 12) The Authority will continue discussions with local authorities as the project design is finalized.



Submission L005 (Lauren Bauer, Kern County Water Agency, January 16, 2018)

Fresno - Bakersfield (2014 June+) - RECORD #281 DETAIL

Status: Action Pending
Record Date: 1/16/2018
Response Requested:
Affiliation Type: Local Agency

Interest As: Local Agency
Submission Date: 1/16/2018
Submission Method: Project Email
First Name: Lauren
Last Name: Bauer

Professional Title: Water Resources Planner
Business/Organization: Kern County Water Agency

Address :
Apt./Suite No. :
City :
State :
Zip Code :

 Telephone :
 (661) 634-1411

 Email :
 Ibauer@kcwa.com

Email Subscription : Cell Phone : Add to Mailing List : Stakeholder Comments/Issues

To Whom It May Concern:

Please find attached the Kern County Water Agency's comments on the subject document.

If you have any questions or are unable to access the attachment, please let me know.

Thank you, Lauren

Lauren Bauer

Water Resources Planner Kern County Water Agency Office: (661) 634-1411 Fax: (661) 634-1401

lbauer@kcwa.com<mailto:lbauer@kcwa.com>

EIR/EIS Comment: Yes
Official Comment Period: Yes

Attachments: 281_KernCountyWaterAgency_011618_Attachment.pdf (284 kb)



Directors:

Ted R. Page President Division 1

Bruce Hafenfeld Division 2

Martin Milobar Division 3

> Philip Cerro Division 4

Charles (Bill) W. Wulff, Jr. Division 5

> Royce Fast Vice President Division 6

Gene A. Lundquist Division 7

Curtis Creel General Manager

Amelia T. Minaberrigarai

(661) 634-1400

Mailing Address
P.O. Box 58

Bakersfield, CA 93302-0058

L005-1

Street Address 3200 Rio Mirada Drive Bakersfield, CA 93308 January 16, 2018

Fresno to Bakersfield Project Section Draft Supplemental DSEIR/EIS Comment 770 L Street, Suite 620 MS-1 Sacramento, CA 95814

Re: California High-Speed Rail Fresno to Bakersfield Project Section Draft Supplemental DSEIR/EIS

To Whom It May Concern:

The Kern County Water Agency (Agency) would like to thank you for the opportunity to review and comment on the California High-Speed Rail (HSR) Fresno to Bakersfield Project Section (Project) Draft Supplemental Environmental Impact Report/Environmental Impact Statement (OSEIR/EIS).

The Agency was created by the California State Legislature in 1961 to contract with the California Department of Water Resources for State Water Project water. The Agency has contracts with water districts throughout Kern County to deliver SWP water. The Agency's Improvement District No. 4 (ID4) also contracts with multiple urban water purveyors to provide potable water supplies to the greater Bakersfield area. Additionally, the Agency maintains and operates the Cross Valley Canal (CVC). Therefore, the Agency is uniquely qualified to provide comments on the Project.

In addition to the comments below, the Agency has previously provided comments on the HSR in our August 21, 2012 letter and in meetings with HSR staff of February 13, 2015 and January 27, 2016. The Agency's comments below are intended to respond to the DSEIR/EIS, but necessarily reiterate previously provided comments that have not been adequately addressed.

Comment 1: The DSEIR/EIS does not contain sufficient information to evaluate impacts to Agency facilities.

The Agency owns, operates and/or maintains multiple water delivery and treatment facilities within the proposed Project area. These facilities include, but are not limited to, the Agency's Stuart T. Pyle Water Resources Center, ID4's Henry C. Garnett Water Purification Plant and the CVC. These facilities including a variety of surface and subsurface buildings, structures and utilities. The Stuart T. Pyle Water Resources Center houses the Agency's administrative

Submission L005 (Lauren Bauer, Kern County Water Agency, January 16, 2018) - Continued

California High-Speed Rail Authority
Fresno to Bakersfield Project Section Draft Supplemental DSEIR/EIS
January 16, 2018
Page 2 of 4

L005-1

facilities. ID4's Henry C. Garnett Water Purification Plant provides potable water to multiple urban purveyors in the greater Bakersfield area. The Henry C. Garnett Water Purification Plant operates 24 hours per day, seven days per week. Additionally, many of ID4's delivery points do not include redundant systems to provide alternative water supplies should the Henry C. Garnett Water Purification Plant's operations be interrupted. The proposed Project's construction and operation has the potential to significantly impact the Agency's facilities, including the Henry C. Garnett Water Purification Plant's operation, in a multitude of ways. However, the DSEIR/EIS does not provide sufficient information, including an adequate Project description, construction risk analysis or mitigation measures, to identify the potential risks and assess the adequacy of potential mitigation measures to ensure the Agency's facilities and operations will not be interrupted or unduly impacted by the design (including field investigations), construction and operation of the Project. Therefore, the DSEIR/EIS should be revised to include discussion and analysis of the potential risks and assess to the Agency's 'facilities and operations. Further, as a matter of public health and safety, the DSEIR/EIS should demonstrate that ID4's Henry C. Garnett Water Purification Plant operations will not be interrupted by the design (including field investigations), construction and operation of the Project.

L005-2

Comment 2: The DSEIR/EIS does not contain sufficient information to determine the Project's potential impacts to ingress and egress of the Agency's facilities.

The Agency's property and facilities, including its water treatment facilities, in the Project area are bisected by Highway 204. These facilities are connected by a single lane vehicle tunnel under Highway 204. The Project description and preliminary plans in the DSEIR/EIS indicated that construction and operation of the Project are likely to impact ingress and egress to the Agency's various facilities by Agency staff and its contractors and vendors. However, the DSEIR/EIS does not contain sufficient information for Agency staff to determine the full extent of the potential impacts. Further, the DSEIR/EIS does not include sufficiently descriptive mitigation measures to ensure the Agency's operations are not interrupted. Therefore, the DSEIR/EIS should be revised to include a detailed description and analysis of the potential impacts to ingress and egress of the Agency's facilities and the incorporation of appropriate mitigation measures.

L005-3

Comment 3: The DSEIR/EIS does not contain sufficient information to analyze the potential impacts of operation of the Master Interlocking House to Agency's operations, including operational costs.

Drawings TT-D1034 and -D1035 of the preliminary design show the construction of a Master Interlocking House and an associated access road through ID4's property. The Project's preliminary design proposes to construct the Master Interlocking House over one of ID4's existing precipitation solids basins. Eliminating the basin will impact the ID4's ability to manage its precipitation solids on-site, leading to an increase in ID4's operation costs. Additionally, during meetings held February 28, 2015 and January 27, 2016, Agency staff notified HSR staff that proposed access road through ID4's property was unacceptable due to site safety and security risks and potential operational impacts and alternate routes were presented.

California High-Speed Rail Authority Fresno to Bakersfield Project Section Draft Supplemental DSEIR/EIS January 16, 2018 Page 3 of 4

L005-3

The DSEIR/EIS does not include information regarding the operation and maintenance, including access frequency, of the Master Interlocking House and access road. Further, the DSEIR/EIS does not identify, describe or analyze alternate routes for the access road. As a result, Agency staff is unable to determine the impacts to ID4's operations, including operational costs and site security. Therefore, the DSEIR/EIS should be revised to include a describe and analysis of an alternate access road route that does not traverse ID4's property and the construction, operations and maintenance of the Master Interlocking House. Further, the DSEIR/EIS should be revised to include appropriate mitigation measures.

L005-4

 ${\bf Comment~4:~The~DSEIR/EIS~does~not~discuss~or~mitigate~the~potential~impacts~to~ID4's~solar~photovoltaic~facility.}$

Drawing TT-D1034 of the preliminary design shows an elevated track adjacent to ID4's solar photovoltaic facility. Shading from the elevated track will reduce solar power generation, leading to an increase in ID4 operational costs. The DSEIR/EIS does not include a discuss of the potential impact, nor does it propose any mitigation measures. Therefore, the DSEIR/EIS should be revised to include a discussion and mitigation of the impact to ID4's solar photovoltaic facility.

L005-5

Comment 5: The DSEIR/EIS does not include mitigation measures to compensate for the potential loss of ID4's soil stockpiling site.

Drawings TT-D1036, -D1048 and -D1050 of the preliminary design indicate a section of elevated track will be constructed over a portion of ID4's property that is used for stockpiling and borrowing soil, as needed. Loss of the use of this site would lead to an increase in operational costs. Therefore, the DSEIR/EIS should be revised to describe and analyze the potential impacts to ID4 and include an appropriate mitigation measure.

L005-6

Comment 6: The DSEIR/EIS does not include sufficient information, including mitigation measures, regarding sound attenuation during construction and operation of the Project.

The DSEIR/EIS does not include sufficient detail for Agency staff to determine how sound will be attenuated during construction and operation of the Project to minimize the impact the Agency's facilities, including the Stuart T. Pyle Water Resources Center and the Henry C. Garnett Water Purification Plant buildings. Therefore, the DSEIR/EIS should be revised to include a description and analysis of sound attenuation, including mitigation measures.

L005-7

Comment 7: The Project field investigations and design should demonstrate that ID4's Henry C. Garnett Water Purification Plant operations will not be interrupted by the construction and operation of the Project.

Although drawings UT-C1034 and -C1035 indicate the Agency's existing utilities will be protected in place, the DSEIR/EIS indicates additional field investigations and project design details are forthcoming. Therefore, the Agency requests the Project field investigations and final design will need to address how the Agency's existing utilities will be located and relocated, if required. Proposed field investigations



Submission L005 (Lauren Bauer, Kern County Water Agency, January 16, 2018) - Continued

California High-Speed Rail Authority Fresno to Bakersfield Project Section Draft Supplemental DSEIR/EIS January 16, 2018 Page 4 of 4

L005-7

prior to construction and utility relocations during construction must demonstrate that ID4's Henry C. Garnett Water Purification Plant operations will not be interrupted.

L005-8

Comment 8: The DSEIR/EIS does not include sufficient information to evaluate the potential impacts to water delivery facilities, such as the CVC and Calloway Canal, to ID4's Henry C. Garnett Water Purification Plant.

As a matter of public health and safety, water deliveries to ID4's Henry C. Garnett Water Purification Plant shall not be interrupted during construction and operation of the Project. The DSEIR/EIS does not include sufficient information to describe, assessing and mitigate potential impacts to water delivery facilities, such as the CVC and Calloway Canal, during construction and operation of the Project. For example, Agency staff has previously expressed concern that groundborne vibrations from construction and operation of the Project could damage a CVC siphon located near Highway 204 that is a primary source of water supply deliveries to Henry C. Garnett Water Purification Plant. Therefore, the DSEIR/EIS should be revised to include a description and analysis of the potential impacts to water delivery facilities, such as the CVC and Calloway Canal. Further, the SDEIR/EIS should identify appropriate mitigation measures to ensure water supply deliveries to ID4's and Cawelo Water District (Cawelo) are not interrupted.

L005-9

Comment 9: The DSEIR/EIS does not include sufficient information regarding the coordination of the Project planning and construction activities with the Hageman Flyover project.

Agency staff has been working with the project proponents and consultants for the Hageman Flyover project to ensure adequate protection and operation of Agency facilities, including uninterrupted service to ID4 and Cawelo. The DSEIR/EIS does not include sufficient information for Agency staff to determine if the proposed Project will conflict with the Hageman Flyover project, including its utility mitigation measures. Therefore, the DSEIR/EIS should be revised to include a description of the Project's coordination with Hageman Flyover project.

Agency staff is available to meet with California High-Speed Rail Authority staff to ensure the Agency's concerns are addressed and its facilities are adequately protected. If you have any question, please contact Michael McGovern, of my staff, at (661) 634-1400.

Sincerely

Curtis Creel
General Manager

prior to construction and utility relocations during construction must demonstrate that ID4's Henry C. Garnett Water Purification Plant operations will not be interrupted.

L005-8

Comment 8: The DSEIR/EIS does not include sufficient information to evaluate the potential impacts to water delivery facilities, such as the CVC and Calloway Canal, to ID4's Henry C. Garnett Water Purification Plant.

As a matter of public health and safety, water deliveries to ID4's Henry C. Garnett Water Purification Plant shall not be interrupted during construction and operation of the Project. The DSEIR/EIS does not include sufficient information to describe, assessing and mitigate potential impacts to water delivery facilities, such as the CVC and Calloway Canal, during construction and operation of the Project. For example, Agency staff has previously expressed concern that groundborne vibrations from construction and operation of the Project could damage a CVC siphon located near Highway 204 that is a primary source of water supply deliveries to Henry C. Garnett Water Purification Plant. Therefore, the DSEIR/EIS should be revised to include a description and analysis of the potential impacts to water delivery facilities, such as the CVC and Calloway Canal. Further, the SDEIR/EIS should identify appropriate mitigation measures to ensure water supply deliveries to ID4's and Cawelo Water District (Cawelo) are not interrupted.

L005-9

Comment 9: The DSEIR/EIS does not include sufficient information regarding the coordination of the Project planning and construction activities with the Hageman Flyover project.

Agency staff has been working with the project proponents and consultants for the Hageman Flyover project to ensure adequate protection and operation of Agency facilities, including uninterrupted service to ID4 and Cawelo. The DSEIR/EIS does not include sufficient information for Agency staff to determine if the proposed Project will conflict with the Hageman Flyover project, including its utility mitigation measures. Therefore, the DSEIR/EIS should be revised to include a description of the Project's coordination with Hageman Flyover project.

Agency staff is available to meet with California High-Speed Rail Authority staff to ensure the Agency's concerns are addressed and its facilities are adequately protected. If you have any question, please contact Michael McGovern, of my staff, at (661) 634-1400.

Sincerely,

Curtis Creel General Manager

Response to Submission L005 (Lauren Bauer, Kern County Water Agency, January 16, 2018)

L005-1

As indicated in Chapter 3.6 under impact analysis PU&E 12: Potential conflicts with water facilities (considered a low-risk utility, as described in the Fresno to Bakersfield Section Final EIR/EIS [Authority and FRA 2014]) could occur through physical alterations to water supply facilities or through the introduction of water supply reliability concerns.

As with the May 2014 Project, there would be a number of potential low-risk utility conflicts associated with the proposed F-B LGA alignment and facilities, including water lines. As discussed in Section 3.6.5.3 of the Fresno to Bakersfield Section Final EIR/EIS (Authority and FRA 2014), the majority of water line crossings would occur in urban areas where the HSR would be on an elevated guideway, making it likely that disturbance will be avoided. The F-B LGA would not, however, be elevated through Shafter. This configuration could result in increased conflicts with existing water lines, compared to the elevated guideway configuration used in other portions of the alignment. Where conflicts would occur between the proposed alignment and existing water lines, the water lines would be relocated away from HSR facilities in order to ensure continued service. The Authority would work with the appropriate city public works departments to move affected lines and water facilities with minimal disruption to existing service.

Additionally, the Authority held several meetings with Kern County Water Agency staff at the Henry C. Garnett Water Purification Plant on 5/7/15, 5/14/15, 1/27/16, and 6/6/16, in which the alignment and the impacts to the facility were discussed.

Finally, implementation of PUE-IAMM#1: Minimization of Utility Interruption would reduce impacts to public utility interruptions by coordinating planned interruptions providing utility users an opportunity to plan appropriately for the service interruption. Prior to construction in areas where utility service interruptions are unavoidable, the contractor will notify the public through a combination of media in that jurisdiction (e.g., phone, email, mail, newspaper notices) and the affected service providers of the planned outage.

L005-2

The columns are clearly shown on Sheets ST-J1024 to ST-J1027, and include the aerial background. The tunnel is shown on sheet ST-J1025 at station 6810+40.

Additionally, per PUE-IAMM#1: Minimization of Utility Interruption: This obligation reduces impacts to public utility interruptions by coordinating planned interruptions providing utility users an opportunity to plan appropriately for the service interruption. Prior to construction in areas where utility service interruptions are unavoidable, the contractor will notify the public through a combination of media in that jurisdiction (e.g., phone, email, mail, newspaper notices) and the affected service providers of the planned outage. The notification will specify the estimated duration of the planned outage and would be published no less than seven days prior to the outage. Construction will be coordinated to avoid interruptions of utility service to hospitals and other critical users. The contractor will submit the public communication plan to the Authority in advance of the work for verification that appropriate notification was provided.

This measure reduces impacts to public utility interruptions by coordinating planned interruptions providing utility providers an opportunity to plan appropriately for the service interruption. Prior to construction the contractor shall prepare a technical memorandum documenting how construction activities will be coordinated with service providers to minimize or avoid interruptions,



Response to Submission L005 (Lauren Bauer, Kern County Water Agency, January 16, 2018) - Continued

L005-3

The commenter states that the Supplemental EIR/EIS does not contain sufficient information to analyze the potential impacts of operations on their facility from the Master Interlocking House proposed by the F-B LGA and which would interfere with their existing precipitation solids basins. Additionally, the commenter is concerned with how access will work to the Master Interlocking House.

The access to the Master Interlocking House would come from Airport Drive to Nadine Lane to enter the HSR right-of-way before crossing the bridge over the Calloway Canal. HSR Signal Maintainers would travel under/adjacent to the viaduct until reaching the settling ponds. Existing plant roadways would be avoided until reaching the ponds.

The Authority has worked closely with government agencies, businesses, and individuals to refine the F-B LGA design to avoid or minimize impacts, including property acquisitions, to the maximum extent possible in light of the performance criteria for the high-speed rail. This refinement process will continue throughout final design for the selected alternative. The next step will be to negotiate reimbursement agreements to provide Kern County Water Agency design coordination and then construction coordination. With that agreement in place the agency will be engaged in the resolution of utilities conflicts.

L005-4

The commenter suggests that shading from the elevated HSR tracks near ID4's solar photovoltaic facility would reduce solar power generation, resulting in higher operational costs.

The Authority has worked closely with government agencies, businesses, and individuals to refine the F-B LGA design to avoid or further minimize impacts to the maximum extent possible in light of the performance criteria for the high-speed rail. This included a meeting with the Kern County Water Agency on May 7, 2015, where this issue was discussed with the Agency and it was understood that a portion of the solar facility may be subject to potential shading. This issue will be resolved during the right-of-way reconciliation process and is not considered an environmental impact under CEQA. CEQA requires the identification of the physical adverse effects of a project on the environment and not the economic impacts of a project, such as the Agency's higher operating costs.

L005-5

The commenter states that the Supplemental EIR/EIS does not include mitigation measures to compensate for the potential loss of ID4's soil stockpiling site.

The Authority has worked closely with government agencies, businesses, and individuals to refine the F-B LGA design to avoid or minimize impacts, including property acquisitions, to the maximum extent possible in light of the performance criteria for the high-speed rail. This refinement process will continue throughout final design for the selected alternative.

L005-6

Section 3.4 of the Supplemental EIR/SEIS addresses Noise and Vibration impacts and evaluated office and industrial noise receptors within 2,500 feet of the HSR and vibration receptors within 275 feet. Implementation of mitigation measures N&V-MM#1 through 7 would reduce noise impacts to less than significant.

Response to Submission L005 (Lauren Bauer, Kern County Water Agency, January 16, 2018) - Continued

L005-7

Field investigations will be performed to verify the type and location of existing utilities and whether relocation is required prior to final design. To the extent practicable, operations will not be interrupted during utilities relocation.

L005-8

Impact PU&E#12 in Section 3.6 of the Draft Supplemental EIR/EIS discusses potential conflicts with water facilities that could occur through physical alterations to water supply facilities or through the introduction of water supply reliability concerns. As discussed, the Authority would work with irrigation districts and landowners to protect irrigation systems as they intersect the HSR. When relocating an irrigation facility is necessary, the Authority shall ensure that, where feasible, the new facility is operational prior to disconnecting the original facility to help alleviate the potential for service interruptions. In addition, avoidance and minimization measure PUE-IAMM#1 requires that when relocating an irrigation facility is necessary, the Contractor will provide a new operational facility prior to disconnecting the original facility where feasible. Irrigation facility relocation preferences are included in the design-build contract and reduce unnecessary impacts to continued operation of irrigation facilities. This obligation reduces impacts to public utility interruptions by coordinating planned interruptions providing utility users an opportunity to plan appropriately for the service interruption.

In response to the specific comment regarding vibration impacts, per mitigation measure NV-MM#2: building damage from construction vibration is only anticipated from impact pile driving at very close distances to buildings. If pile driving occurs more than 77 feet from fragile or historic buildings, 55 feet from residential structures, 25 to 50 feet from buildings, or if alternative methods such as push piling,or auger piling, or cast-in-drill-hole (CIDH) can be used, damage from construction vibration is not expected to occur. Other sources of construction vibration do not generate high enough vibration levels for damage to occur. When a construction scenario has been established, pre-construction surveys are conducted at locations within 50 feet of pile driving to document the existing condition of buildings in case damage is reported during or after construction. The Authority will arrange for the repair of damaged buildings or will pay compensation to the property owner.

Although vibration impacts would occur during construction activities, the construction activities are considered temporary, as they would cease after completion. The construction vibration impacts would be substantially lessened or avoided, and reduced to a less-than-significant impact under CEQA, with implementation of Mitigation Measure N&V-MM #2.



Response to Submission L005 (Lauren Bauer, Kern County Water Agency, January 16, 2018) - Continued

L005-8

Additionally, specific restrictions to vibrations during construction adjacent to the CVC siphon can be discussed and included in the contract documents as well as water deliveries to the plant.

L005-9

The commenter states that the Draft Supplemental EIR/EIS does not include sufficient information regarding the coordination of the Project planning and construction activities with the Hageman Flyover project. Under existing conditions the Hageman Flyover does not exist and has not been considered. Based on the KernCOG RTP, the flyover exists under year 2035 conditions and has been included in the analysis. No revisions have been made to the Final Supplemental EIS in response to this comment.

The Authority has developed the FB-LGA alignment in coordination with Caltrans regarding the Hageman Flyover project to avoid impacts.

Submission L006 (L. Mark Mulkay, Kern Delta Water District, January 4, 2018)

BOARD OF DIRECTORS

Rodney Palla, President David L. Kaiser, Vice President Richard Tillema, Scerelary Kevin Antongiovanni, Treasure Donald Collins Ross E. Spitzer Fred Garone John Bidart Joey Mendonca Kern Delta Water District 501 TAFT HIGHWAY BAKERSFELD, CALIFORNIA 93307-6247 TREPRICE (661) 838-4656 FAX (661) 836-4705



OFFICERS & STAFF

L. Mark Mulkay General Manager Chris Bellue Assistant General Manager Bryan C. Duncan Controller McMurtrey, Hartsock & Worth

January 4, 2018

California High-Speed Rail Authority 770 L Street, Suite 620 MS-1 Sacramento, CA 95814

Subject: Fresno to Bakersfield Project Section Draft Supplemental EIR/EIS Comment

To whom it may concern:

L006-1

Kern Delta Water District (Kern Delta) appreciates the opportunity to comment on the "Fresno to Bakersfield Project Section Draft Supplemental EIR/EIS" (EIR). It appears from the documents provided that the California High-Speed Rail Authority (CAHSRA) plans to cross over two of Kern Delta's facilities, the Kern Island Main Canal north of Golden State Highway and the Eastside Canal at Edison Highway. Kern Delta will require, at minimum, the following:

- 1. \$5,000 Engineering and Legal Review Fee per crossing
- 2. \$500 Encroachment Permit Fee per crossing
- 3. Common Use Agreement with exhibits to be prepared by CAHSRA for each crossing
- 4. Approval of any location or relocation of existing utilities within its rights-of-way
- 5. All columns and their footings are to be located outside Kern Delta rights-of-way

Kern Delta will need further clarification on plans to East California Avenue (Drawing No. CV-R1025) east of Quantico Street as it appears East California Avenue is being relocated on top of the Eastside Canal's northerly bank. If this is true, additional fees and requirements may apply. Kern Delta looks forward to working with the CAHSRA as this project moves forward. If you have any questions, please contact Staff Engineer, Daniel Deleon at (661) 834-4656.

Sincerely,

L. Mark Mulkay Kern Delta Water District General Manager

dld

January 4, 2018
California High-Speed Rail Authority
770 L Street Suite 620 MS- 1
Sacramento, CA 95814

Subject: Fresno to Bakersfield Project Section Draft Supplemental EIR/EIS Comment

To whom it may concern:

L006-1

Kern Delta Water District (Kern Delta) appreciates the opportunity to comment on the "Fresno to Bakersfield Project Section Draft Supplemental EIR/EIS"" (EIR). It appears from the documents provided that the California High-Speed Rail Authority (CAHSRA) plans to cross over two of Kern Delta's facilities, the Kern Island Main Canal north of Golden State Highway and the Eastside Canal at Edison Highway. Kern Delta will require, at minimum, the following:

- 1. \$5,000 Engineering and Legal Review Fee per crossing
- 2. \$500 Encroachment Permit Fee per crossing
- 3. Common Use Agreement with exhibits to be prepared by CAHSRA for each crossing
- 4. Approval of any location or relocation of existing utilities within its rights-of-way
- 5. All columns and their footings are to be located outside Kern Delta rights-of-way

Kern Delta will need further clarification on plans to East California Avenue (Drawing No. CVR1025) east of Quantico Street as it appears East California Avenue is being relocated on top of the Eastside Canal's northerly bank. If this is true, additional fees and requirements may apply. Kern Delta looks forward to working with the CAHSRA as this project moves forward. If you have any questions, please contact Staff Engineer, Daniel Deleon at (661) 834-4656.

Sincerely, L. Mark Mulkay Kern Delta Water District General Manager



Response to Submission L006 (L. Mark Mulkay, Kern Delta Water District, January 4, 2018)

L006-1

The commenter notes that the F-B LGA would cross over two facilities owned by the Kern Delta Water District. The commenter outlines fee requirements and coordination effort requirements for the HSR to cross these facilities. Refer to Section 3.6.5 of the Draft Supplemental EIR/EIS, for a full description of Avoidance and Minimization Measure PUE-IAMM#1. This measure requires that when relocation of an irrigation facility is necessary, if feasible the Contractor will provide a new operational facility prior to disconnecting the original facility, where feasible. Irrigation facility relocation preferences will be included in the design-build contract and would reduce unnecessary impacts to continued operation of irrigation facilities. Additionally, this measure "reduces impacts to public utility interruptions by coordinating planned interruptions... [and] notif[ying] affected service providers." The coordination and relocation requirements would satisfy the Kern Delta Water District's requests for coordination and permit fee payment, as necessary.

The commenter also states that it appears that E California Avenue is being relocated to the Eastside Canal's northerly bank, and that if true, fees and requirements above and beyond those described in the first part of the comment would apply. According to Roadway Layout Drawing CV-R1025, E California Avenue is not being relocated. The drawing depicts this road along its existing configuration.

Submission L007 (Mark Montelongo, San Joaquin Valley Air Pollution Control District, January 16, 2018)

Fresno - Bakersfield (2014 June+) - RECORD #335 DETAIL

Status: Action Pending Record Date : 1/16/2018 Response Requested : Affiliation Type: Local Agency Interest As: Local Agency Submission Date: 1/16/2018 Submission Method: Project Email First Name : Mark Last Name : Montelongo

Professional Title : Senior Air Quality Specialist

Business/Organization: San Joaquin Valley Air Pollution Control District

Address: 1990 E. Gettysburg Avenue

Apt./Suite No. :

 City:
 Fresno

 State:
 CA

 Zip Code:
 93726-0244

 Telephone:
 559-230-5905

Email: Mark.Montelongo@valleyair.org

Email Subscription :
Cell Phone :
Add to Mailing List :
Stakeholder Comments/Issues :

Good Afternoon,

Please find attached, an electronic copy of the San Joaquin Valley Air Pollution Control District's comments on the above referenced project. Please note a hard-copy will follow in the mail and thank you for the opportunity to provide comments

Regards,

Mark Montelongo

Senior Air Quality Specialist

San Joaquin Valley Air Pollution Control District

1990 E. Gettysburg Avenue Fresno, CA 93726-0244 (559) 230-5905 (Phone) (559) 230-6061 (Fax)

Mark.Montelongo@valleyair.org<mailto:Mark.Montelongo@valleyair.org>

[cid:image001.png@01D38EE4.0D9DCF10]http://www.healthyairliving.org/

EIR/EIS Comment : Yes
Official Comment Period : Yes

Attachments: 335_SJVAirPollutionContDist_email_011618_Attachment.pdf (77 kb)





January 16, 2018

Fresno to Bakersfield Project Section Draft Supplemental EIR/EIS Comment 770 L Street, Suite 600 Sacramento, California 95814

Project: Draft Supplemental Environmental Impact Report/Environmental Impact

Statement for the Fresno to Bakersfield Section

District CEQA Reference No: 20171253

To Whom It May Concern:

The San Joaquin Valley Unified Air Pollution Control District (District) has reviewed the Draft Supplemental Environmental Impact Statement for the Fresn to Bakersfield Section (Draft EIR/EIS) which consists of evaluating the environmental impacts associated with the Fresno to Bakersfield Locally Generated Alternative (F-B LGA). The F-B LGA extends from Poplar Avenue north of Shafter, continues on retained fill through the City of Shafter, and transitions to elevated structure (viaduct) into the City of Bakersfield (Project). In Bakersfield, the High-Speed Rail Station associated with the F-B LGA would be located at the intersection of F Street and State Route 24 (Golden State Avenue). The District offers the following comments:

Construction Impacts

L007-1

1) The Draft EIR/EIS identifies several Air Quality Mitigation Measures that will be implemented to reduce Project air quality impacts to a less than significant level. Many of those measures, such as AQ-MM#4 (Offset Project Construction Emissions through an SJVAPCD VERA) address the comments the District has previously made on the entire High-Speed Rail Project throughout the San Joaquin Valley.

The High-Speed Rail Authority (HSRA) has worked closely with the District to address air quality impacts and has committed to mitigating NOx, VOC, PM10, and PM2.5 construction emissions to net zero for the entire High-Speed Train Project throughout the San Joaquin Valley. The Draft EIR/EIS AQ-MM#4 points to the commitment the HSRA has made, which is the HSRA will enter into a Voluntary Emission Reduction Agreement (VERA) with the District for the Project (see the commitment in the Draft EIR/EIS AQ-MM#4).

Seyed Sadredin Executive Director/Air Pollution Control Officer

Northern Region 4800 Enterprise Way Modesto, CA 95356-8718 Tel: (209) 557-6400 FAX: (209) 557-6475 Central Region (Main Office) 1990 E. Gettysburg Avenue Fresno, CA 93726-0244 Tel: 1559) 230-6000 FAX: (559) 230-6061 Southern Region 34946 Flyover Court Bakersfield, CA 93308-9725 Tel: 661-392-5500 FAX: 661-392-5585

www.valleyair.org www.healthyairliving.com

Printed on recycled paper.

October 2019

California High-Speed Rail Authority



Submission L007 (Mark Montelongo, San Joaquin Valley Air Pollution Control District, January 16, 2018) - Continued

District CEQA Reference No: 20171253

Page 2

I 007-1

7-1 Construction Air Quality Emissions Analysis Methodology

L007-1

L007-1

Construction Air Quality Emissions Analysis Methodology

2) While the VERA requires full mitigation of construction air quality impacts regardless of the quantification methodology, the District recommends the HSRA acknowledge that the quantification methodology in the Draft EIR/EIS for evaluating construction air quality emissions impacts is outdated. For example, the California Air Resources Board Emission Factor (CARB EMFAC) year 2011was used for estimating emissions versus a newer version which is CARB EMFAC year 2014.

The District appreciates the HSRA ongoing commitment to working with the District and appreciates the opportunity to aid the HSRA in identifying and mitigating impacts on air quality. If you have any questions or require further information, please contact Mark Montelongo, Senior Air Quality Specialist at (559) 230-6000.

Sincerely,

Arnaud Marjollet Director of Permit Services

Brian Clements Program Manager

AM: mm

2) While the VERA requires full mitigation of construction air quality impacts regardless of the quantification methodology, the District recommends the HSRA acknowledge that the quantification methodology in the Draft EIR/EIS for evaluating construction air quality emissions impacts is outdated. For example, the California Air Resources Board Emission Factor (CARB EMFAC) year 2011was used for estimating emissions versus a newer version which is GARB EMFAC year 2014.

The District appreciates the HSRA ongoing commitment to working with the District and appreciates the opportunity to aid the HSRA in identifying and mitigating impacts on air quality. If you have any questions or require further information, please contact Mark Montelongo, Senior Air Quality Specialist at (559) 230-6000.

Sincerely, Arnaud Marjollet Director of Permit Services Brian Clements Program Manager

AM: mm

Response to Submission L007 (Mark Montelongo, San Joaquin Valley Air Pollution Control District, January 16, 2018)

L007-1

EMFAC 2011 was the latest version of the EMFAC model when the analysis of construction air quality emissions was initially conducted for the May 2014 Project, as reflected in the Fresno to Bakersfield Section Final EIR/EIS. The analysis in the Draft Supplemental EIR/EIS is consistent with the Fresno to Bakersfield Section Final EIR/EIS.

Consistent with the commenter's request, a footnote has been added to Section 3.3.3.2, Statewide and Regional Emissions Calculations, of the Draft Supplemental EIR/EIS to acknowledge that although there is a more current EMFAC model available, the analysis was based on EMFAC 2011 to provide a consistent evaluation and comparison of air quality emissions for the May 2014 Project and the F-B LGA.