


APPENDIX A: KEY VIEWPOINTS

This appendix provides an aerial map locating each Key Viewpoint analyzed in the Aesthetics and Visual Resources Technical Report and images depicting the existing view and a photosimulation of the same view with the HSR project.




Source: 37°05'50.06" N 120°39'58.45" W. Google Earth. April 12, 2015. July 8, 2016.

FINAL - JULY 10, 2016

Figure A-1 KVP#1 - Henry Miller Road, SR 152 (North) to Road 13, SR 152 (North) to Road 19 Wye, and SR 152 (North) to Road 11 Alternatives



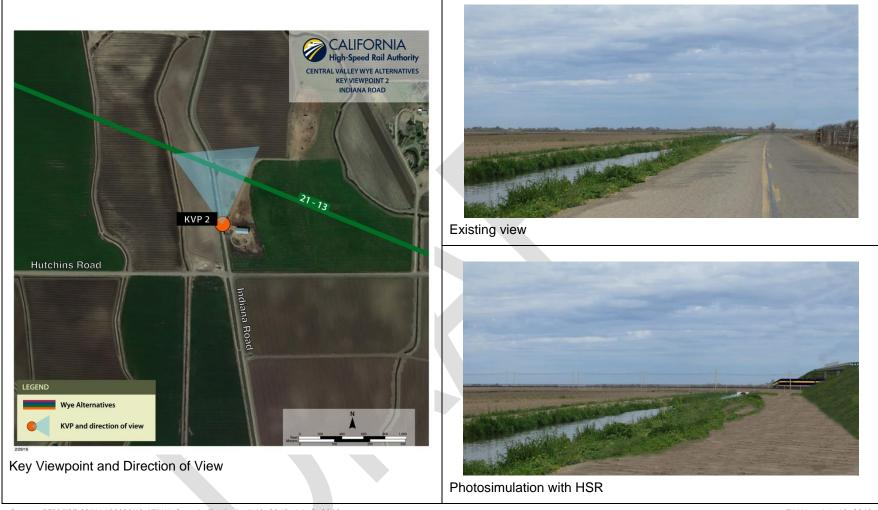


Source: 37°05'50.06" N 120°39'58.45" W. Google Earth. April 12, 2015. July 8, 2016.

FINAL - JULY 10, 2016

Figure A-2 KVP#1 – Henry Miller Road, Avenue 21 to Road Wye Alternative





Source: 37°05'27.02" N 120°36'12.17" W. Google Earth. April 12, 2015. July 8, 2016.

Figure A-3 KVP#2 – Indiana Road, Avenue 21 to Road 13 Wye Alternative





Source: 37°01'49.83" N 120°25'19.06" W. Google Earth. March 18, 2015. July 8, 2016.

Figure A-4 KVP#3 – Avenue 21 near Road 7, Avenue 21 to Road 13 Wye Alternative





Source: 37°09'32.67" N 120°16'32.54" W. Google Earth. March 31, 2015. July 8, 2016.

Figure A-5 KVP#4 – South Minturn Road, SR 152 (North) to Road 19 Wye Alternative



Source: 37°05′04.05″ N 120°11′46.72″ W. **Google Earth.** March 18, 2015. July 8, 2016.

Figure A-6 KVP#5 - Road 19 1/2, SR 152 (North) to Road 13, SR 152 (North) to Road 19, and SR 152 (North) to Road 11 Wye Alternatives



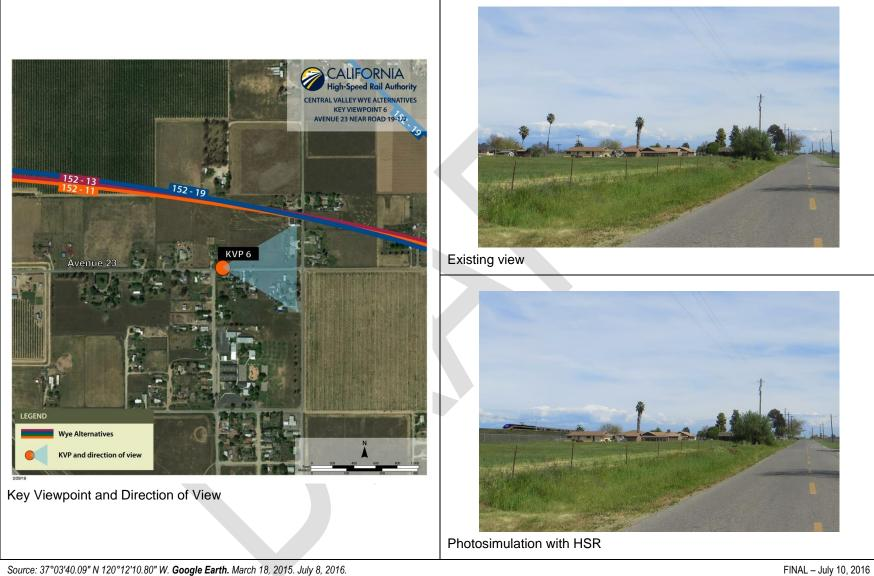
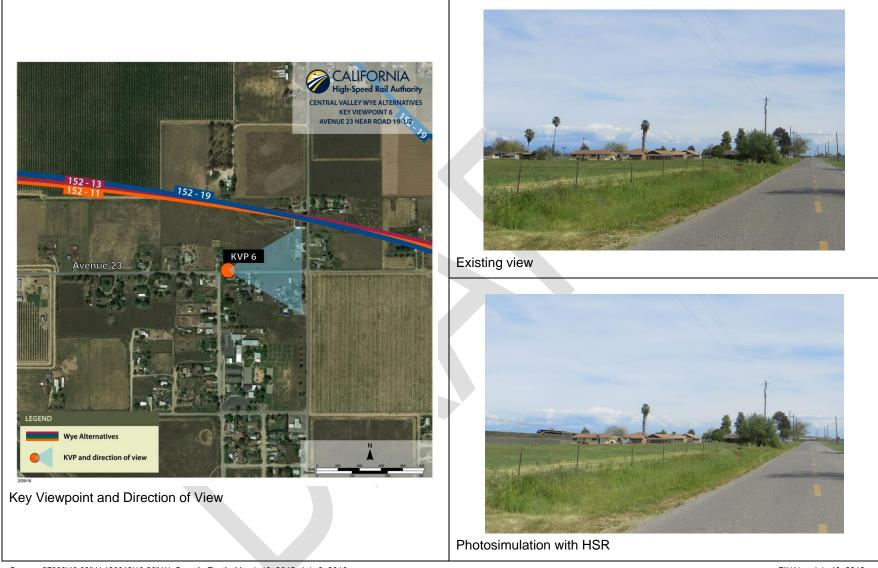


Figure A-7 KVP#6 - Avenue 23 near Road 19 1/2, SR 152 (North) to Road 13 and SR 152 (North) to Road 11 Wye Alternatives






Source: 37°03'40.09" N 120°12'10.80" W. Google Earth. March 18, 2015. July 8, 2016.

Figure A-8 KVP#6 - Avenue 23 near Road 19 1/2, SR 152 (North) to Road 19 Wye Alternative






Source: 37°06'08.07" N 120°19'13.03" W. Google Earth. March 18, 2015. July 8, 2016.

Figure A-9 KVP#7 – Avenue 25 near Road 13, SR 152 (North) to Road 13 Wye Alternative





Source: 37°06'08.07" N 120°19'13.03" W. Google Earth. March 18, 2015. July 8, 2016.

Figure A-10 KVP#7 – Avenue 25 near Road 13, Avenue 21 to Road 13 Wye Alternative






Figure A-11 KVP#8 -Road 13 near Avenue 25 1/2, SR 152 (North) to Road 13 Wye Alternative






Key Viewpoint and Direction of View



Existing view

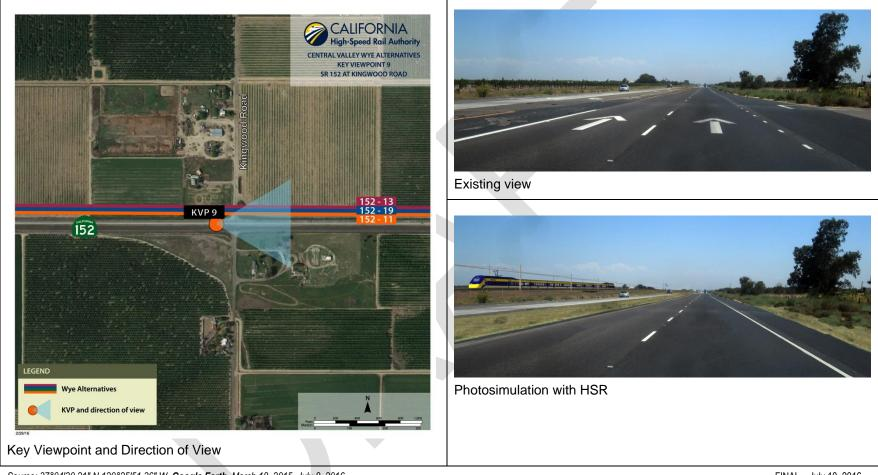


Photosimulation with HSR

Source: 37°06'12.33" N 120°19'31.42" W. Google Earth. March 18, 2015. July 8, 2016.

Figure A-12 KVP#8 – Road 13 near Avenue 25 1/2, Avenue 21 to Road 13 Wye Alternative





Source: 37°04'30.21" N 120°25'51.36" W. **Google Earth.** March 18, 2015. July 8, 2016.

Figure A-13 KVP#9 – SR 152 at Kingwood Road, SR 152 (North) to Road 13, SR 152 (North) to Road 19, and SR 152 (North) to Road 11

Wye Alternatives



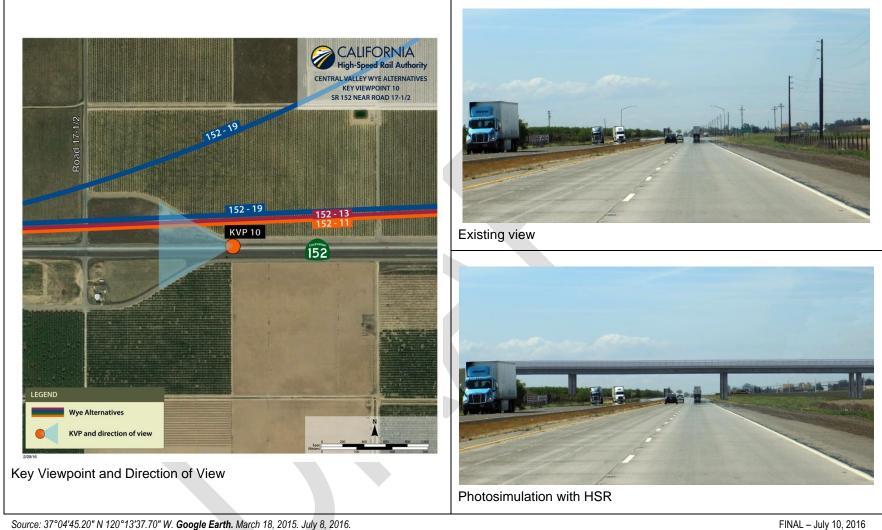
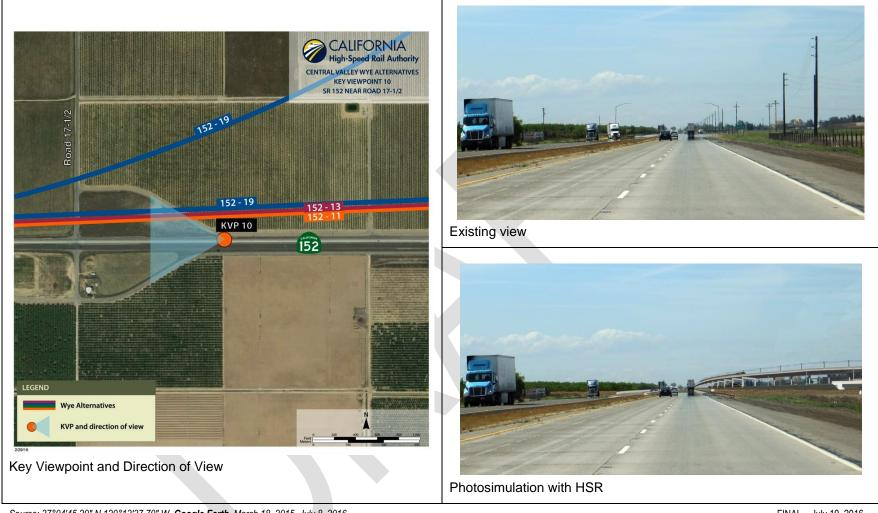


Figure A-14 KVP#10 - SR 152 near Road 17 1/2, SR 152 (North) to Road 13 Wye and SR 152 (North) to Road 11 Wye Alternatives





Source: 37°04'45.20" N 120°13'37.70" W. Google Earth. March 18, 2015. July 8, 2016.

Figure A-15 KVP#10 - SR 152 near Road 17 1/2, SR 152 (North) to Road 19 Wye Alternative





Source: 37°12'19.48" N 120°21'59.28" W. Google Earth. March 31, 2015. July 8, 2016.

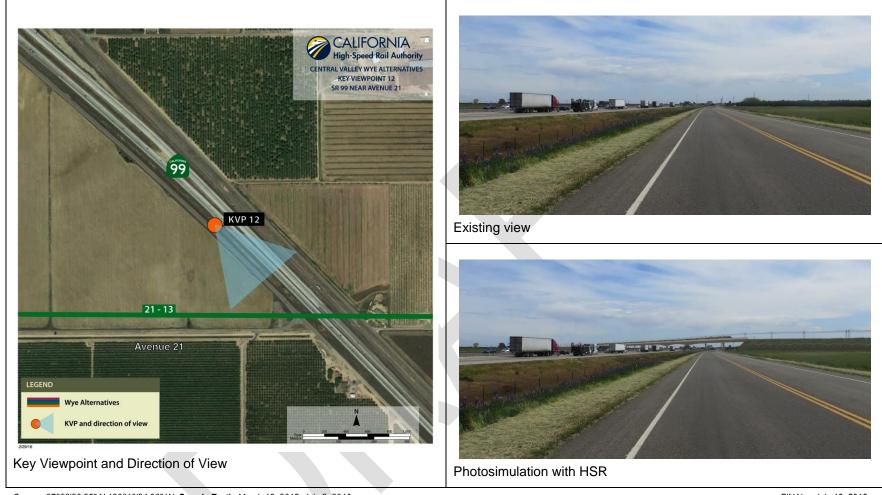
Figure A-16 KVP#11 – SR 99 near Ranch Road, SR 152 (North) to Road 13, SR 152 (North) to Road 19, and Avenue 21 to Road 13 Wye Alternatives





Source: 37°12'19.48" N 120°21'59.28" W. Google Earth. March 31, 2015. July 8, 2016.

Figure A-17 KVP#11 - SR 99 near Ranch Road, SR 152 (North) to Road 11 Wye Alternative



Source: 37°03'28.25" N 120°10'24.26" W. Google Earth. March 18, 2015. July 8, 2016.

Figure A-18 KVP#12 – SR 99 near Avenue 21, Avenue 21 to Road 13 Wye Alternative





Source: 37°04'46.80" N 120°18'00.78" W. Google Earth. March 18, 2015. July 8, 2016.

Figure A-19 KVP#13 - Robertson Boulevard, SR 152 (North) to Road 13 Wye Alternative

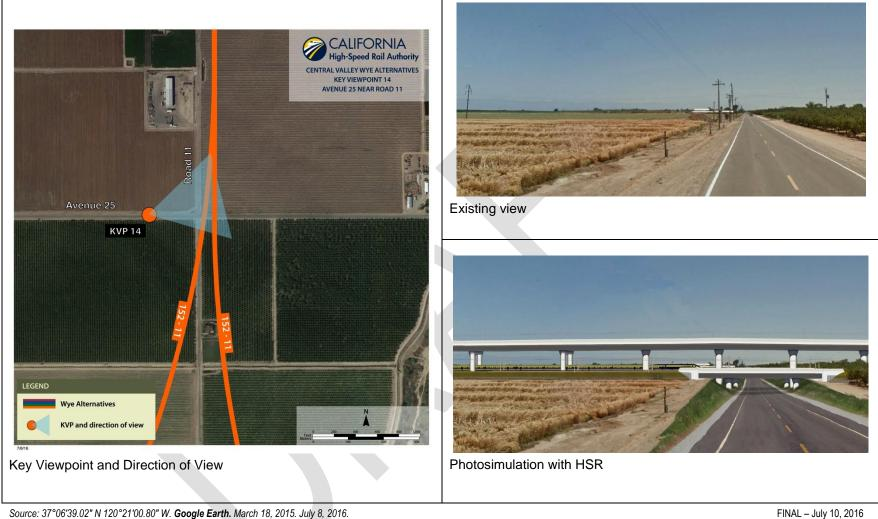




Source: 37°04'46.80" N 120°18'00.78" W. Google Earth. March 18, 2015. July 8, 2016.

Figure A-20 KVP#13 - Robertson Boulevard, SR 152 (North) to Road 19 and SR 152 (North) to Road 11 Wye Alternatives





Source: 37°06'39.02" N 120°21'00.80" W. Google Earth. March 18, 2015. July 8, 2016.

Figure A-21 KVP#14 - Avenue 25 near Road 11, SR 152 (North) to Road 11 Wye Alternative