

# **APPENDIX 2-D.4: BIOLOGICAL RESOURCES SURVEY SUMMARY**



#### **MEMORANDUM**

Date December 13, 2016

To Serge Stanich

From Jennifer Johnson, Mike Eng, Ted Thayer, Shannon Hickey

Project Electrical Interconnections and Network Upgrades: Sites 6 and 7

Subject Biological Resources Survey Summary

#### **OVERVIEW**

This memorandum summarizes the results of biological surveys conducted within the study area for electric interconnection and network upgrade (EINU) components associated with Traction Power Substation Sites 6 and 7 of the High Speed Rail project required to support the Central Valley Wye (Wye) alternatives of the Merced to Fresno Project Section (Exhibit 1).

#### Components

The power supply system is comprised of two potential electrical infrastructure categories: 1) interconnection facilities proposed to be designed and constructed by the Authority starting in 2021 that would connect the HSR to the statewide electrical grid; and 2) network facilities owned by PG&E that would require upgrades beginning in 2031 to serve the increased electrical load from implementation of the HSR system. Interconnection facilities (i.e., Site 6 – El Nido, TPSS, Switching Station, and Tie-Line) are included within the footprint of the Wye alignments as well as the previously analyzed Merced to Fresno Project Section (i.e., Site 7 – Wilson, TPSS and portion of a Tie-Line) and therefore, are not discussed further in this document.

EINU components by site are described below.

#### Site 6 - El Nido

#### Site 6 supports all Wye alternatives.

#### Network Upgrade

The network upgrades would be common to all alternatives.

- El Nido Substation: Expand the existing El Nido Substation by approximately 3.0 acres.
- Oro Loma Panoche Junction 115 kV Power Line: Reconductor approximately 16.9 miles of the existing Oro Loma – Panoche Junction 115 kV Power Line from Panoche Junction to the Oro Loma Substation.
- Los Banos Oro Loma Canal 70 kV Power Line: Reconductor approximately 13.3 miles of the Los Banos – Oro Loma – Canal 70 kV Power Line from the Oro Loma Substation to the Mercy Springs Switching Station.

#### Site 7 - Wilson

Site 7 – Wilson would support the SR 152 (North) to Road 13, Avenue 21 to Road 13, and SR 152 (North) to Road 11 Wye alternatives.

#### Interconnection

- 230 kV Tie-Line: Construct an approximately 2.3 mile-long, double-circuit 230 kV transmission line.
- Wilson Substation: Reconfigure the Wilson Substation within the existing substation fence line.

#### **Network Upgrades**

None



#### Site 7 - Le Grand Junction/Sandy Mush Road

Site 7 – Le Grand Junction/Sandy Mush Road would support the SR 152 (North) to Road 19 alternative.

#### Interconnection

- Dutchman Switching Station: Construct the new Dutchman Switching Station at the corner of East Sandy Mush Road and South Bliss Road.
- 115 kV Tie-Line: Construct an approximately 2.5 mile-long, double-circuit 115 kV power line

#### Network Upgrade

- Warnerville Wilson 230 kV Transmission Line: Reconductor approximately 38.4 miles of the Warnerville – Wilson 230 kV Transmission Line from the Warnerville Substation to the Wilson Substation.
- Wilson Dairyland (idle) 115 kV Power Line: Reconductor approximately 11.3 miles of the Wilson –
  Dairyland (idle) 115 kV Power Line from the Dairyland Substation to the new Dutchman Switching
  Station.

### **Survey Methodology**

#### **Background Review**

Prior to conducting field surveys, Ascent biologists reviewed the Final Biological Resources and Wetland Technical Report, Merced to Fresno Section: Central Valley Wye (Biological Resources and Wetlands Technical Report) (Authority and FRA 2016)] and Central Valley Wye Biological Resources and Wetlands Survey Plan (Biological Resources and Wetlands Survey Plan) (Authority and FRA [2009] 2011). To determine species with potential to occur within the special-status plant study area and core habitat study area, Ascent biologists also conducted searches of the California Department of Fish and Wildlife's (CDFW) California Natural Diversity Database (CNDDB) and the California Native Plant Society (CNPS) Inventory of Rare and Endangered Plants. CNDDB was searched to determine the special-status plant and wildlife species documented as occurring within a 10-mile radius of the EINU footprint (CDFW 2016). The CNPS inventory was searched to identify the plant species documented as occurring on the following additional (i.e., in addition to guads considered for the Wye alignments) U.S. Geological Survey 7.5minute quadrangles (quads): Oakdale, Waterford, Paulsell, Montpelier, Winton, Turlock Lake, Cressey, Yosemite Lake, Chaney Ranch, Broadview Farms, and Hammonds Ranch (CNPS 2016). GIS-based analysis was conducted using the U.S. Fish and Wildlife Service's (USFWS) Environmental Conservation Online System (ECOS) to determine whether critical habitat was present within the study area (USFWS 2016).

Habitat and land cover types used for field mapping are consistent with those described in Table 5-2 Wildlife Habitat Types, Land Uses and Typical Vegetation, as well as Section 5.1.2.1 (Agricultural Lands), Section 5.1.2.2 (Developed Areas) and Section 5.1.2.3 (Natural and Seminatural Areas) of the *Biological Resources and Wetlands Technical Report*. Descriptions of agricultural lands and developed areas are based on *A Guide to Wildlife Habitats of California* (Mayer and Laudenslayer 1988). Descriptions of natural and seminatural habitat types were developed from classification systems including the *Manual of California Vegetation* (Sawyer et. al 2009), *Preliminary Descriptions of the Terrestrial Natural Communities of California* (Holland 1986), and *Classifications of Wetlands and Deeper Habitats of the United States* (Cowardian et. al 1979). A summary of plant communities, aquatic habitats, and land cover types documented during field surveys are presented in Table 1, Results Section, below.

The mapping area is composed of the EINU construction footprint and a 350-foot buffer. Due to the limited permanent and temporary nature of direct and indirect impacts from EINU components, a 350-foot buffer, rather than the 1,000-foot buffer used for the Wye alignments was used. This mapped area includes the following biological resource study areas (RSAs) to evaluate direct and indirect impacts from implementation of EINU components: the special-status plant species study area (comprised of a 100-foot buffer around the EINU construction footprint), and the core habitat study area and the wetland study area (both comprised of a 250-foot buffer around the construction footprint). The RSAs are described in greater detail in Section 4.2 of the *Biological Resources and Wetlands Technical Report*.



#### Field Surveys

Field surveys were conducted consistent with the methods described in the *Biological Resources and Wetlands Survey Plan* to identify and record habitats within the RSAs. The Site 7 – Le Grand Junction/Sandy Mush Road, Warnerville – Wilson 230 kV Transmission Line and Wilson – Dairyland (idle)115 kV Power Line, and Site 7 – Wilson, 230 kV Tie-Line were surveyed on April 12, 13, and 14, 2016. The Site 6 – El Nido, Oro Loma – Panoche Junction 115 kV Power Line and Los Banos – Oro Loma – Canal 70 kV Power Line were surveyed on April 26, 2016. Primarily, biologists drove along publicly accessible roadways and existing Pacific Gas & Electric easements adjacent to EINU components to conduct windshield surveys of the study area. The study area was surveyed visually for land cover types from adjacent public roadways. Portions of areas that were not entirely visible from public roadways, including the Site 6 – El Nido, El Nido Substation, were confirmed via review of 2016 aerial imagery on Google Earth. Ascent biologists conducted pedestrian surveys at all stream and riparian crossings and sensitive natural communities that were adjacent to public roadways. In addition to the field mapping of wildlife habitat, general wildlife surveys were conducted and any species of interest were noted. The wildlife habitat assessment was general in nature; it was not intended to be a substitute for protocol-level surveys.

#### **Impact Analyses**

The methods used for evaluating impacts to habitats, land cover types, special-status plants and wildlife, from implementation of EINU components are consistent with those outlined in Section 4, Methods for Evaluation Effects, of the *Biological Resources and Wetlands Technical Report* (Authority and FRA 2016) with the exception of indirect effects. Indirect impacts on the auxiliary habitat study area, supplemental habitat study area, and wildlife movement study area were analyzed qualitatively rather than by using a 1,000-foot, 10-mile, or 20-mile buffer. Because of the smaller permanent impact footprint of EINU components and the temporary nature of the majority of impacts (e.g., reconductoring of electrical lines and replacement of structures). Direct, indirect, and indirect bisected impacts were quantified as follows:

- Direct impacts were quantified by component based on the construction period (temporary) and
  project period (permanent) footprints used for the GIS analysis. Direct impacts, both temporary and
  permanent, were calculated by digitally overlaying the mapped land cover types/habitat types
  estimated construction footprint boundaries, using ArcGIS software. All impacts on vernal pools are
  considered permanent and were calculated using GIS resource layers.
- Indirect impacts, both temporary and permanent, were assessed by digitally overlaying RSA boundaries and estimated construction footprint boundaries between the footprint boundary and the RSA buffer.
- Indirect bisected impacts apply in circumstances where a vernal pool falls partially within the footprint and extends into adjacent areas, including areas beyond 250 feet, and includes impacts on jurisdictional waters as well as special-status vernal pool plant and wildlife species. Neither indirect impacts nor indirect bisected impacts were quantified for this analysis.

#### **Survey Results**

#### **Habitat and Land Cover Types**

Habitat and land cover types mapped within the vicinity of EINU components are consistent with those described in the *Biological Resources and Wetlands Technical Report* and include agricultural habitats, aquatic habitats, developed areas, and natural and seminatural areas, though they primarily traverse agricultural lands and rural residential communities. Natural and seminatural vegetation communities are fragmented and limited in the study area due to development and disturbance related to the agricultural industry. Habitats and land cover types mapped in the study area are described in Table 1 below. Associated figures are presented in Appendix A of this memorandum.

Agricultural lands in the study area primarily consist of row crops, field crops, and orchards. Other agricultural land cover types include pastures, vineyards, inactive agricultural fields, dairies, and rural residences. Vegetation other than the managed crop generally includes weedy species adapted to high levels of disturbance and is often actively managed with herbicides, mowing, and/or tilling. Sparse annual



grasses and weedy forbs may be present within hay fields and along the crop edges (Authority and FRA 2016).

Aquatic habitat in the study area consists of man-made and naturally occurring aquatic features including constructed basins and constructed watercourses (e.g., agricultural ditches and canals), as well as natural watercourses and seasonal wetlands. Open water habitat is also included in this grouping and is primarily present along rivers in the study area. Several habitat types; rice field, fallow field and valley sink scrub were not previously identified in the *Biological Resources and Wetlands Technical Report* were mapped within 350 feet of the Site 6 – El Nido, Los Banos – Oro Loma – Canal 70 kV Power Line. Rice field was classified as its own land cover type because, though it is a row crop, when flooded it can support wetland-associated species including giant garter snake (*Thamnophis gigas*), which is listed as threatened under the California Endangered Species Act and the Federal Endangered Species Act. Fallow field was mapped within 350 feet of all EINU components with the exception of the Site 6 – El Nido, El Nido Substation. Fallow filed is consists of agricultural land that was not currently planted in a crop but that was estimated to have been recently in cultivation (during the past 3 years). Valley sink scrub was mapped along the Site 6 – El Nido, Los Banos – Oro Loma – Canal 70 kV Power Line and consists of low, open to dense succulent shrublands characterized by alkali-tolerant plants in the Chenopodiaceae family, especially iodine bush.

The vernal pools and vernal swales documented along Site 7 – Le Grand Junction/Sandy Mush Road, Warnerville – Wilson 230 kV Transmission Line (Appendix A; Site 7 – Le Grand Junction/Sandy Mush Road, Warnerville – Wilson 230 kV Transmission Line; Figures 3 and 17 – 19), and described in Table 1, are likely northern hardpan vernal pools, a sensitive biological community described in the *Biological Resources and Wetlands Technical Report*. For the purpose of this document, these aquatic features are simply referred to as "vernal pools" and "vernal swales."

Table 1 Terrestrial Habitats, Aquatic Habitats, and Land Uses in the Study Area

Land Cover/Habitat Type	Description
Agricultural Habitat	
Dairy	Large industrial-scale farming operations; barns, farm buildings, feedlots
Inactive Agriculture	Agricultural land not cropped the current or previous crop season, usually supports dense growth of non-native annual grasses
Pasture	Mix of annual and perennial grasses and forbs that provide forage for domestic livestock
Field Crop	Wheat, alfalfa
Row Crop	Sweet potatoes, tomatoes, beans, safflower, cotton
Rice Field	Flooded rice fields
Vineyard	Grapes
Fallow Field	Agricultural land that is not currently planted in a crop but that is estimated to have been in cultivation during the past 3 years
Orchard	Deciduous and evergreen trees: almond, walnut, pistachio, orange, lemon
Aquatic Habitat	
Constructed Basin	Stormwater and agricultural retention basins, tailwater ponds; mostly devoid of vegetation
Constructed Watercourse	Irrigation canals and ditches
Natural Watercourse	Rivers, creeks, natural ephemeral and perennial drainages
Open Water	Shallow depressions (scrapes, tire ruts) bare of vegetation with ephemeral hydroperiod
Seasonal Wetland	Shallow depressions with seasonal inundation, supporting native and non-native hydrophytic vegetation
Vernal Pool	Vernal pools and the swales that often connect vernal pools are a type of seasonal wetland underlain by a clay hardpan bottom, that support specific flora and fauna (including a number of special-status species) associated with a seasonal water cycle. The swales that connect pools may support many special-status plant species, but do not tend to hold water long enough to support the fauna associated with vernal pools.



Land Cover/Habitat Type	Description
Developed Areas	
Transportation Corridor	Roads, bridges, railways
Urban	High density residential areas and parks that include homes, various buildings, grass lawns, ornamental trees, hedges
Commercial/Industrial	Urban shops, businesses, warehouses, industrial plants, factories, junk yards, equipment storage yards, airports
Barren	Open plots of rock, gravel, or soil completely devoid or with sparse (< 2%) vegetation
Natural and Seminatural Areas	
Other Riparian*	Other riparian woodlands such as arroyo willow thickets, cottonwood-willow riparian, black walnut riparian. Also riparian areas dominated by Himalayan blackberry brambles and giant reed
California Annual Grassland	Mix of mostly non-native grasses such as wild oats, brome species, barley, annual fescues, and herbaceous species, such as mustards, wild radish, poppies
Ruderal	Vegetated areas, dominated by common weeds
Eucalyptus	Dense Eucalyptus forest
Great Valley Mixed Riparian*	Dense winter deciduous, broad-leafed riparian forest; tree, shrub and vine species include cottonwood, box elder, willows, buttonbush, poison oak, wild grape, and Western white clematis
Freshwater Marsh*	Cattails, rushes, and sedges
Valley Sink Scrub*	Low, open to dense succulent shrublands characterized by alkali-tolerant plants in the Chenopodiaceae family, especially iodine bush

<sup>\*</sup>Sensitive Biological Communities

With the exception of Urban, developed areas are land cover types in the study area that do not support vegetation communities. Urban areas, including residential neighborhoods, parks, and schools, may include landscaped areas, yards, gardens, and ornamental shade trees. Other developed land cover types include transportation corridors, commercial and industrial parks, and barren areas that are unvegetated.

Natural and seminatural areas consist of California annual grassland, ruderal, eucalyptus woodlands, Great Valley mixed riparian, natural watercourses, freshwater marsh, vernal pools, vernal swales, seasonal wetlands, and valley sink scrub. Natural and seminatural areas are sporadic throughout the Site 6 and Site 7 study areas as compared to agricultural lands and are distinguished from other land uses by the degree of current human influence on the vegetation composition and structure. While the natural and seminatural vegetation types have been altered to some extent by past and present human activities, the composition and structure of these communities is generally not actively managed or controlled (Authority 2012). California annual grassland is present along the Site 6 – El Nido, Los Banos – Oro Loma – Canal 70 kV Power Line and Site 7 – Le Grand Junction/Sandy Mush Road, 115 kV Tie-Line; as well as Site 7 – Le Grand Junction/Sandy Mush Road, Warnerville – Wilson 230 kV Transmission Line. Ruderal is present within the study area for all EINU components. Eucalyptus woodlands are present in Site 7 – Le Grand Junction/Sandy Mush Road, the Warnerville – Wilson 230 kV Transmission Line study area. The rest of the natural areas are discussed in further detail under Habitats of Concern below.

Typical native fauna occurring in natural and seminatural areas as well as other land cover types in the study area include western toad (*Anaxyrus boreas*), Sierran treefrog (*Pseudacris sierra*), western fence lizard (*Sceloporus occidentalis*), side-blotched lizard (*Uta stansburiana*), gopher snake (*Pituophis catenifer*), common garter snake (*Thamnophis sirtalis*), great egret (*Ardea alba*), red-winged blackbird (*Agelaius phoeniceus*), mourning dove (*Zenaida macroura*), American crow (*Corvus brachyrhynchos*), red-tailed hawk (*Buteo jamaicensis*), American kestrel (*Falco sparverius*), American robin (*Turdus migratorius*), western scrub jay (*Aphelocoma californica*), turkey vulture (*Cathartes aura*), Brewer's blackbird (*Euphagus cyanocephalus*), American coot (*Fulica americana*), California ground squirrel (*Otospermophilus beecheyi*), and Botta's pocket gopher (*Thomomys bottae*) (Authority 2016).



#### **Habitats of Concern**

Habitats of concern are described in Section 4.1.2 of the *Biological Resources and Wetlands Technical Report* and are mostly consistent with those observed in the study area. They are: special-status plant communities, also referred to as sensitive natural communities; jurisdictional waters, including wetlands and riparian areas; and critical habitat. Other habitats of concern identified in the *Biological Resources and Wetlands Technical Report* are either not present in the study area, such as conservation easements and mitigation banks, or else will not be impacted as a result of construction, such as protected trees and essential fish habitat, and therefore are not discussed further in this memorandum.

#### Sensitive Natural Communities

Of the natural habitats mapped in the special-status plant study area, four are sensitive natural communities that are described in *A Manual of California Vegetation* (Sawyer et al. 2009). They are: Great Valley mixed riparian, other riparian, freshwater marsh, and valley sink scrub. Additionally, vernal pools and vernal swales support special-status plant communities.

Great Valley mixed riparian forest mostly occurs on the banks of natural waterways along EINU components, including streams, sloughs, and rivers, and is generally composed of several species including Fremont cottonwood (*Populus fremontii*), sycamore (*Platanus racemosa*), California black walnut (*Juglans hindsii*), Goodding's willow (*Salix gooddingii* var. *variabilis*), red willow (*Salix laevigata*), yellow willow (*Salix lasiandra*), and box elder (*Acer negundo* var. *californicum*) in the overstory (Holland, R.F. and C.L. Roye 1988). Great Valley mixed riparian is present along the Site 7 – Le Grand Junction/Sandy Mush Road, Warnerville – Wilson 230 kV Transmission Line. Other riparian occurs primarily on the banks of streams and is typically dominated by open to dense woodlands, dominated by willows (*Salix* sp.) with taller trees intermixed, including cottonwoods, California black walnut, and oaks (*Quercus* sp.). Other riparian vegetation is present along the Site 7 – Le Grand Junction/Sandy Mush Road, Warnerville – Wilson 230 kV Transmission Line, and the Wilson – Dairyland (idle) 115 kV Power Line.

Freshwater marsh occurs primarily in agricultural ditches where cattail (*Typha* sp.) has established. Freshwater marsh is present at the southernmost end of the study area of the Site 6 – El Nido, Oro Loma – Panoche Junction 115 kV Power Line, and along the Site 7 – Le Grand Junction/Sandy Mush Road, Warnerville – Wilson 230 kV Transmission Line and the Wilson – Dairyland (idle) 115 kV Power Line.

Valley sink scrub occurs in one location along the Site 6 – EL Nido, Oro Loma – Panoche Junction 115 kV Power Line. Valley sink scrub is characterized by low, open to dense succulent shrublands dominated by alkali-tolerant plants in the Chenopodiaceae family, especially iodinebush (*Allenrolfea occidentalis*) and several seepweed (*Sueda*) species. These habitats are also considered to be special-status plant communities. Vernal pools are also listed in this category because these specialized habitats support endemic flora and fauna (including a number of special-status species) associated with a seasonal water cycle. Vernal pools are present along the Site 7 – Le Grand Junction/Sandy Mush Road, Warnerville – Wilson 230 kV Transmission Line and immediately north of Sandy Mush Road, across the road from the 115 kV Tie-Line.

#### Jurisdictional Waters

Jurisdictional waters in the study area are described in Section 4.1.2.2 of the *Biological Resources and Wetlands Technical Report* and include wetlands and other waters. Confirmation of these waters as jurisdictional by the USACE, the SWRCB, and the CDFW will be obtained through the regulatory permitting process. Wetlands found within the wetland study area for EINU component are; vernal pools, seasonal wetlands, freshwater marshes, mixed riparian, and other riparian. Other waters within the study area are natural watercourses, open waters, constructed basins, constructed watercourses, and rice fields.

Rivers, natural watercourses, and seasonal wetlands are present along the Site 7 – Le Grand Junction/Sandy Mush Road, Warnerville – Wilson 230 kV Transmission Line and Wilson – Dairyland (idle) 115 kV Power Line. Vernal pools are present, within the wetland study area, along the Site 7 – Le Grand Junction/Sandy Mush Road, Warnerville – Wilson 230 kV Transmission Line and immediately north of Sandy Mush Road, across the road from the 115 kV Tie-Line.



#### **Designated Critical Habitat**

Critical habitat is designated for eight species within the core habitat study area for the EINU (Table 2). Critical habitat for the following five species is present within the study area along the Warnerville – Wilson 230 kV Transmission Line (Appendix A; Site 7 – Le Grand Junction/Sandy Mush Road, Warnerville – Wilson 230 kV Transmission Line; Figures 17 through 21): vernal pool fairy shrimp (*Branchinecta lynchi*), Conservancy fairy shrimp (*Branchinecta conservation*), central valley steelhead (*Oncorhynchus mykiss irideus*), fleshy owl's clover (*Castilleja campestris* ssp. *succulenta*), Greene's tuctoria (*Tuctoria greenei*), and San Joaquin Valley orcutt grass (*Orcuttia inaequalis*). Critical habitat for vernal pool tadpole shrimp (*Lepidurus packerdi*) and vernal pool fairy shrimp is also present north of Sandy Mush Road along the Site 7 – Le Grand Junction/Sandy Mush Road, 115 kV Tie-Line (Appendix A; Site 7 – Le Grand Junction/Sandy Mush Road, Dutchman Switching Station and Wilson – Dairyland (idle) 115 kV Power Line; Figure 1).

#### Wildlife Movement Corridors

The San Luis Canal-Kesterson National Wildlife Refuge ECA identified by Spencer et al. (2010) is within the core habitat study area and crossed by the existing Site – 6 El Nido, Los Banos – Oro Loma – Canal 70 kV Power Line, proposed to be reconductored. The Eastman Lake–Bear Creek ECA occurs within the core habitat study area for the Site 7 – Le Grand Junction/Sandy Mush Road, Dutchman Switching Station and 115 kV Tie-Line. Due to the physical nature of these EINU components (intermittent structures), they do not pose a barrier to wildlife movement. Therefore, the continued crossing of the San Luis Canal-Kesterson National Wildlife Refuge ECA and Eastman Lake-Bear Creek ECA by the Site 6 – El Nido, Los Banos – Oro Loma – Canal 70 kV Power Line, and Site 7 – Le Grand Junction/Sandy Mush Road, Dutchman Switching Station and 115 kV Tie-Line are not discussed further.

#### **Special-Status Plant and Wildlife Species**

Searches of the CNDDB (CDFW 2016), and CNPS Inventory of Rare and Endangered Plants (CNPS 2016) databases were conducted as part of the pre-field survey investigation. The likelihood of special-status plant and special-status wildlife occurrence within their respective RSAs is based on these inquiries and the sensitive natural communities and agricultural land cover types present within those RSAs, and is presented in Appendix B of this memorandum.

Swainson's hawk (*Buteo swainsonii*) were observed flying over fallow fields and whimbrel (*Numenius phaeopus*) were observed foraging in row crops along the Site 7 – Le Grand Junction/Sandy Mush Road, Warnerville – Wilson 230 kV Transmission Line. Swainson's hawk is listed as threatened by the State of California. Whimbrel is a bird of conservation concern (BCC) under the Federal Endangered Species Act. No other special-status species were observed during the field surveys.



Table 2 Acreage of Critical Habitat within the EINU Core Habitat Study Area

			Component	(acres	of desig	nated critic	cal habi	tat/ acres of a	quatic habitat v	vithin Cor	e Habitat Study	Area)	
		Site 6-	El Nido		Si	te 7 – Wilse	on	Site 7 – Le	e Grand Junctio	n/Sandy	Mush Road		<u></u>
Land Cover Type	El Nido Substation	Los Banos – Oro Loma – Canal 70 kV Power Line	Oro Loma – Panoche Junction 115 kV Power Line	Total	230 kV Tie-Line	Additional Study Area	Total	Dutchman Switching Station and 115 kV Tie-Line	Warnerville – Wilson 230 kV Transmission Line	Wilson – Dairyland (idle) 115 kV Power Line	Total	Total Site 6 – El Nido and Site 7 – Wilson	Total Site 6 – El Nido and Site 7 – Le Grand Junction/Sandy Mush Road
Conservancy fairy shrimp	0.00	0.00	0.00	0.00	0.00	0.00	0.00	0.00	345.34/5.03	0.00	345.34/5.03	0.00	345.34/5.03
Vernal pool fairy shrimp	0.00	0.00	0.00	0.00	0.00	0.00	0.00	18.71/0.00	345.34/5.03	0.00	364.05/5.03	0.00	364.05/5.03
Vernal pool tadpole shrimp	0.00	0.00	0.00	0.00	0.00	0.00	0.00	18.71/0.00	0.00	0.00	18.71/0.00	0.00	18.71/0.00
Central Valley Steelhead	0.00	0.00	0.00	0.00	0.00	0.00	0.00	0.00	0.81/0.81	0.00	0.81/0.81	0.00	0.81/0.81
Colusa grass	0.00	0.00	0.00	0.00	0.00	0.00	0.00	0.00	345.34/5.03	0.00	345.34/5.03	0.00	345.34/5.03
Fleshy owl's clover	0.00	0.00	0.00	0.00	0.00	0.00	0.00	0.00	345.34/5.03	0.00	345.34/5.03	0.00	345.34/5.03
Greene's tuctoria	0.00	0.00	0.00	0.00	0.00	0.00	0.00	0.00	345.34/5.03	0.00	345.34/5.03	0.00	345.34/5.03
San Joaquin Orcutt grass	0.00	0.00	0.00	0.00	0.00	0.00	0.00	0.00	345.34/5.03	0.00	345.34/5.02	0.00	345.34/5.02
Total	0.00	0.00	0.00	0.00	0.00	0.00	0.00	18.71/0.00	364.86/5.84	0.00	364.86/5.84	0.00	364.86/5.84



### **Impact Summary**

Construction of EINU components include construction of new electrical facilities as well as upgrades to existing power/transmission lines involving activities such as removal of existing structures (e.g., lattice steel towers, wooden power poles, power lines, electrical switchgear) and vegetation removal; handling, storing, hauling, helicopter operations, excavating, and placing of fill. Construction activities are described in further detail in Section 2.4.3, Major Construction Activities, of Appendix 2-D.1: Electrical Interconnections and Network Upgrades, Detailed Project Description). Figures that depict direct impacts associated with each individual EINU component, temporary and permanent impacts within mapped habitat and land cover types, are presented in Appendix A of this memorandum.

The methods used for calculating acreage amounts of impacts to habitats, land cover types, and special-status species within the appropriate RSAs from implementation of EINU construction activities are described in the Methods section of this memorandum. Due to the nature of large-scale GIS mapping, some overlap between estimated construction footprint boundaries, habitat/land cover boundaries and RSAs is unavoidable. Therefore, temporary and permanent calculations for direct impacts initially included minute acreage amounts of impacts to habitats of concern that will be avoided during construction. These areas were identified and acreage amounts were adjusted, as part of the post calculation analyses. Acreage amounts in Tables 2 through 8 reflect these adjustments. For clarity of visual depiction, the figures in Appendix A depict direct impacts only and not the aforementioned adjustments.

#### Direct Impacts to Habitat/Land Cover Types in the Core Habitat Study Area

Tables 2 through 3 below present acreage amounts for direct impacts within the Core Habitat Study Area, including temporary and permanent, to habitat and land cover types associated with construction of EINU components. Tables 2 provides a summary of temporary and permanent, direct impacts associated with construction of Site 6 – El Nido and Site 7 – Wilson, required to support the SR 152 to Road 13, Avenue 21 to Road 13, and SR 152 to Road 11 alternatives. Since there are no permanent impacts associated with the Site 6 – El Nido, Los Banos – Oro Loma – Canal 70 kV Power Line or Oro Loma – Panoche Junction 115 kV Power Line and no temporary impacts associated with the Site 6 – El Nido, El Nido Substation and Site 7 – Wilson, 230 kV Tie-Line, values are not included in Table 3. Table 4 provides a summary of temporary and permanent, direct impacts associated with Site 6 – El Nido and Site 7 – Le Grand Junction/Sandy Mush Road required to support the SR 152 to Road 19 alternative.

#### Impacts to Habitats of Concern

Table 5 and Table 6 below present temporary and permanent direct impacts to habitats of concern within the RSAs for Site 6 – El Nido, Site 7 – Wilson, and Site 7 – Le Grand Junction/Sandy Mush Road, including impacts to special-status plant communities and potential jurisdictional waters.

#### Impacts to Special-Status Species

Table 7 and Table 8 below present temporary and permanent direct impacts to special-status plant and wildlife species for Site 6 – El Nido, Site 7 – Wilson, and Site 7 – Le Grand Junction/Sandy Mush Road.



Table 3 Site 6 - El Nido and Site 7 - Wilson - Temporary and Permanent Direct Impacts

Estimated Acres of Impact							
	Construction Period (Tempor	ary Impacts)		Project Period (P	ermanent Ir	npacts)	
	Site 6 – El Nido		Total	Site 6 – El Nido	Site 7 – W	ilson	Total
	Los Banos – Oro Loma – Canal 70 kV Power Line	Oro Loma – Panoche Junction 115 kV Power Line		El Nido Substation	230 kV Tie-Line	Additional Study Area	
Agricultural Lands							
Fallow Field	4.88	6.63	11.51	0.00	6.95	0.00	6.95
Field Crop	5.01	1.31	6.32	2.54	21.99	30.29	54.82
Inactive Agriculture	1.07	2.71	3.78	0.00	0.00	0.00	0.00
Orchard	5.00	27.56	32.56	0.00	3.17	0.00	3.17
Pasture	2.55	0.00	2.55	0.00	2.85	0.00	2.85
Row Crop	2.91	3.46	6.37	0.00	0.00	0.00	0.00
Vineyard	0.00	1.18	1.18	0.00	0.00	0.00	0.00
Subtotal	21.42	42.85	64.27	2.54	34.96	30.29	67.79
Developed Areas							
Barren	35.42	2.36	37.78	0.00	0.00	0.00	0.00
Commercial/Industrial	6.96	0.87	7.83	0.00	19.04	0.33	19.37
Transportation Corridor	6.68	0.02	6.70	0.00	1.08	0.74	1.82
Urban	0.00	0.00	0.00	0.00	0.00	0.03	0.03
Subtotal	49.06	3.25	52.31	0.00	20.12	1.10	21.22
Natural and Semi Natural Arc	eas						
California Annual Grassland	0.06	0.00	0.06	0.00	0.00	0.00	0.00
Ruderal	2.78	0.32	3.10	0.45	1.08	14.38	15.59
Valley Sink Scrub <sup>1</sup>	4.26	0.00	4.26	0.00	0.00	0.00	0.00
Subtotal	7.10	0.32	7.42	0.45	1.08	14.38	15.59
Other Waters							
Constructed Basin	0.00	0.08	0.08	0.00	0.00	0.00	0.00
Constructed Watercourse	1.02	0.18	1.20	0.00	0.07	0.16	0.54
Subtotal	1.02	0.26	1.28	0.00	0.07	0.16	0.54
Total	78.60	46.68	125.28	2.99	56.23	45.93	105.14

<sup>&</sup>lt;sup>1</sup> Special-status plant community/sensitive natural community.



Table 4 Site 6 – El Nido and Site 7 – Le Grand Junction/Sandy Mush Road Acreage Amounts for Temporary and Permanent Direct Impacts

	Estimated Acres of Impact											
	Construction I	Period (Temporary	Impacts)				Project Perio	d (Permanent Impacts	5)			
	Site 6 – El Nid	0	Site 7 – Le Gr	and Junction/San	dy Mush Road		Site 6 – El Nido	Site 7 – Le Grand Junction/Sandy Mush Road				
	Los Banos – Oro Loma – Canal 70 kV Power Line	Oro Loma – Panoche Junction – 115 kV Power Line	Dutchman Switching Station and 115 kV Tie- Line	Warnerville – Wilson 230 kV Transmission Line	Wilson – Dairyland (idle) 115 kV Power Line	Total	El Nido Substation	Dutchman Switching Station and 115 kV Tie- Line	Total			
Agricultural Lands												
Dairy	0.00	0.00	0.00	0.45	0.34	0.79	0.00	0.00	0.00			
Fallow Field	4.88	6.63	0.00	43.64	2.75	57.90	0.00	0.00	0.00			
Field Crop	5.01	1.31	0.82	38.34	6.31	51.79	2.54	44.47	47.01			
Inactive Agriculture	1.07	2.71	0.00	2.13	0.23	6.14	0.00	0.00	0.00			
Orchard	5.00	27.56	0.00	225.60	8.53	266.69	0.00	0.00	0.00			
Pasture	2.55	0.00	0.00	40.05	0.72	43.32	0.00	0.00	0.00			
Row Crop	2.91	3.46	0.00	0.00	0.09	6.46	0.00	0.00	0.00			
Vineyard	0.00	1.18	0.00	0.00	0.00	1.18	0.00	0.00	0.00			
Subtotal	21.42	42.85	0.82	350.21	18.97	434.27	2.54	44.47	47.01			
Developed Areas												
Barren	35.42	2.36	0.00	3.70	2.64	44.12	0.00	0.00	0.00			
Commercial/Industrial	6.96	0.87	0.00	8.13	0.00	15.96	0.00	0.00	0.00			
Transportation Corridor	6.68	0.02	0.10	2.43	2.80	12.03	0.00	4.02	4.02			
Urban	0.00	0.00	0.00	0.49	0.00	0.49	0.00	0.00	0.00			
Subtotal	49.06	3.25	0.10	14.75	5.44	72.60	0.00	4.02	4.02			



	Estimated Acr	timated Acres of Impact													
	Construction	Period (Temporary	Impacts)				Project Perio	d (Permanent Impacts	s)						
	Site 6 – El Nid	0	Site 7 – Le Gr	and Junction/Sar	idy Mush Road		Site 6 – El Nido	Site 7 – Le Grand Junction/Sandy Mush Road							
	Los Banos – Oro Loma – Canal 70 kV Power Line	Oro Loma – Panoche Junction – 115 kV Power Line	Dutchman Switching Station and 115 kV Tie- Line	Warnerville – Wilson 230 kV Transmission Line	Wilson – Dairyland (idle) 115 kV Power Line	Total	El Nido Substation	Dutchman Switching Station and 115 kV Tie- Line	Total						
Natural and Semi Natural A	reas			·	·										
California Annual Grassland	0.06	0.00	0.50	23.72	0.00	24.28	0.00	0.34	0.34						
Ruderal	2.78	0.32	0.00	11.59	0.94	15.63	0.45	0.00	0.45						
Valley Sink Scrub <sup>1</sup>	4.26	0.00	0.00	0.00	0.00	4.26	0.00	0.00	0.00						
Subtotal	7.10	0.32	0.50	35.31	0.94	44.17	0.45	0.34	0.79						
Aquatic Habitats															
Depressional/Palustrine We	etlands														
Seasonal Wetland <sup>1</sup>	0.00	0.00	0.00	0.08	0.00	0.08	0.00	0.00	0.00						
subtotal	0.00	0.00	0.00	0.08	0.00	0.08	0.00	0.00	0.00						
Other Waters															
Constructed Basin	0.00	0.08	0.00	0.02	0.02	0.12	0.00	0.00	0.00						
Constructed Watercourse	1.02	0.18	0.00	0.14	0.03	1.37	0.00	0.00	0.00						
Subtotal	1.02	0.26	0.00	0.16	0.05	1.49	0.00	0.00	0.00						
Total	78.60	46.68	1.42	400.51	25.40	552.61	2.99	48.83	51.82						

<sup>&</sup>lt;sup>1</sup> Potentially jurisdictional waters <sup>2</sup> Special-status plant community/sensitive natural community.



# Special-Status Plant Community Impacts

Table 5 Acreage Amounts for Direct Temporary and Bisected Indirect Impacts to Special-Status Plant Communities

		Site 6	– El Nido		Si	te 7 – Wils	son	Site 7 – Le	e Grand Juncti	on/Sandy Mush	Road		– Le oad
Land Cover Type	El Nido Substation	Los Banos – Oro Loma – Canal 70 kV Power Line	Oro Loma – Panoche Junction 115 kV Power Line	Total	230 kV Tie-Line	Additional Study Area	Total	Dutchman Switching Station and 115 kV Tie-Line	Warnerville – Wilson 230 kV Transmission Line	Wilson – Dairyland (idle) 115 kV Power Line	Total	Total: Site 6 – El Nido and Site 7 · Wilson	Total: Site 6 – El Nido and Site 7 – Lo Grand Junction/Sandy Mush Road
Vernal Pool	0.00	0.00	0.00	0.00	0.00	0.00	0.00	0.00	0.00	0.00	0.00	0.00	0.00
Bisected indirect Vernal Pool	0.00	0.00	0.00	0.00	0.00	0.00	0.00	0.00	0.00	0.00	0.00	0.00	0.00
Freshwater Marsh	0.00	0.00	0.00	0.00	0.00	0.00	0.00	0.00	0.00	0.00	0.00	0.00	0.00
Mixed Riparian	0.00	0.00	0.00	0.00	0.00	0.00	0.00	0.00	0.00	0.00	0.00	0.00	0.00
Other Riparian	0.00	0.00	0.00	0.00	0.00	0.00	0.00	0.00	0.00	0.00	0.00	0.00	0.00
Seasonal Wetland	0.00	0.00	0.00	0.00	0.00	0.00	0.00	0.00	0.08	0.00	0.08	0.00	0.08
Valley Sink Scrub	0.00	4.26	0.00	4.26	0.00	0.00	0.00	0.00	0.00	0.00	0.00	4.26	4.26
Total	0.00	4.26	0.00	4.26	0.00	0.00	0.00	0.00	0.08	0.08	4.26	4.34	



# Potentially Jurisdictional Waters Impacts

Table 6 Acreage Amounts for Direct and Bisected Indirect Impacts to Aquatic Features

								Compo	onent (acre	s)				
ed			Site 6 –	El Nido		Site	e 7 – Wils	son	Site 7 –	Le Grand Ju Roa	nction/Sandy I ad	Mush	ld Site 7	id Site 7 Sandy
Land Cover Type		El Nido Substation	Los Banos – Oro Loma – Canal 70 kV Power Line	Oro Loma – Panoche Junction 115 kV Power Line	Total	230 kV Tie-Line	Additional Study Area	Total	Dutchman Switching Station and 115 kV Tie- Line	Warnerville – Wilson 230 kV Transmission Line	Wilson – Dairyland (idle) 115 kV Power Line	Total	Total Site 6 – El Nido and Site 7 – Wilson	Total Site 6 – El Nido and Site 7 – Le Grand Junction/ Sandy Mush Road
Wetlands														
	Permanent	0.00	0.00	0.00	0.00	0.00	0.00	0.00	0.00	0.00	0.00	0.00	0.00	0.00
	Temporary	0.00	0.00	0.00	0.00	0.00	0.00	0.00	0.00	0.00	0.00	0.00	0.00	0.00
Vernal Pool	Vernal Pool bisected Indirect	0.00	0.00	0.00	0.00	0.00	0.00	0.00	0.00	0.00	0.00	0.00	0.00	0.00
Seasonal	Permanent	0.00	0.00	0.00	0.00	0.00	0.00	0.00	0.00	0.00	0.00	0.00	0.00	0.00
Wetland	Temporary	0.00	0.00	0.00	0.00	0.00	0.00	0.00	0.00	0.08	0.00	0.08	0.00	0.08
Freshwater	Permanent	0.00	0.00	0.00	0.00	0.00	0.00	0.00	0.00	0.00	0.00	0.00	0.00	0.00
Marsh	Temporary	0.00	0.00	0.00	0.00	0.00	0.00	0.00	0.00	0.00	0.00	0.00	0.00	0.00
Other	Permanent	0.00	0.00	0.00	0.00	0.00	0.00	0.00	0.00	0.00	0.00	0.00	0.00	0.00
Riparian	Temporary	0.00	0.00	0.00	0.00	0.00	0.00	0.00	0.00	0.00	0.00	0.00	0.00	0.00
Mixed	Permanent	0.00	0.00	0.00	0.00	0.00	0.00	0.00	0.00	0.00	0.00	0.00	0.00	0.00
Riparian	Temporary	0.00	0.00	0.00	0.00	0.00	0.00	0.00	0.00	0.00	0.00	0.00	0.00	0.00
Sub Total	Permanent	0.00	0.00	0.00	0.00	0.00	0.00	0.00	0.00	0.00	0.00	0.00	0.00	0.00
Wetlands	Temporary	0.00	0.00	0.00	0.00	0.00	0.00	0.00	0.00	0.08	0.00	0.08	0.00	0.08



								Comp	onent (acres	s)				
be e	,		Site 6 –	El Nido		Site	e 7 – Wils	on	Site 7 – I	Le Grand Jui Roa	nction/Sandy I ad	Mush	d Site 7	d Site 7 Sandy
Land Cover Type		El Nido Substation	Los Banos – Oro Loma – Canal 70 kV Power Line	Oro Loma – Panoche Junction 115 kV Power Line	Total	230 kV Tie-Line	Additional Study Area	Total	Dutchman Switching Station and 115 kV Tie- Line	Warnerville – Wilson 230 kV Transmission Line	Wilson – Dairyland (idle) 115 kV Power Line	Total	Total Site 6 – El Nido and Site 7 – Wilson	Total Site 6 – El Nido and Site – Le Grand Junction/ Sandy Mush Road
Other Waters	of the U.S.		·				·		·	·			İ	
Natural	Permanent	0.00	0.00	0.00	0.00	0.00	0.00	0.00	0.00	0.00	0.00	0.00	0.00	0.00
Watercourse	Temporary	0.00	0.00	0.00	0.00	0.00	0.00	0.00	0.00	0.00	0.00	0.00	0.00	0.00
Constructed	Permanent	0.00	0.00	0.00	0.00	0.00	0.00	0.00	0.00	0.00	0.00	0.00	0.00	0.00
Basin	Temporary	0.00	0.00	0.08	0.08	0.00	0.00	0.00	0.00	0.02	0.02	0.04	0.08	0.12
Constructed	Permanent	0.00	0.00	0.00	0.00	0.07	0.16	0.23	0.00	0.00	0.00	0.00	0.23	0.00
Watercourse	Temporary	0.00	1.02	0.18	1.20	0.00	0.00	0.00	0.00	0.14	0.03	0.17	1.20	1.37
0 14/4	Permanent	0.00	0.00	0.00	0.00	0.00	0.00	0.00	0.00	0.00	0.00	0.00	0.00	0.00
Open Water	Temporary	0.00	0.00	0.00	0.00	0.00	0.00	0.00	0.00	0.00	0.00	0.00	0.00	0.00
Subtotal	Permanent	0.00	0.00	0.00	0.00	0.07	0.16	0.23	0.00	0.00	0.00	0.00	0.23	0.00
Other Waters	Temporary	0.00	1.02	0.26	1.28	0.00	0.00	0.00	0.00	0.16	0.05	0.21	1.28	1.49
Total	Permanent	0.00	0.00	0.00	0.00	0.07	0.16	0.23	0.00	0.00	0.00	0.00	0.23	0.00
TOTAL	Temporary	0.00	1.02	0.26	1.28	0.00	0.00	0.00	0.00	0.24	0.05	0.29	1.28	1.57



# Impacts to Special-Status Species

# Table 7 Acreage of Direct Impact to Special-Status Plant Species within the Limit of Direct Effect for EINU Components

								Com	ponen	t (acres	<b>)</b>				
				Site 6 –	El Nido		Site	7 – Wil	son		Site 7 – I ion/Sand				7 – Le Road
Special-Status Plant Species	Land Cover Type	Impact	El Nido Substation	Los Banos – Oro Loma – Canal 70 kV Power Line	Oro Loma – Panoche Junction 115 kV Power Line	Total	230 kV Tie-Line	Additional Study Area	Total	Dutchman Switching Station and 115 kV Tie-Line	Warnerville – Wilson 230 kV Transmission Line	Wilson – Dairyland (idle) 115 kV Power Line	Total	Total: Site 6 – El Nido and Site 7 – Wilson	Total: Site 6 – El Nido and Site 7 Grand Junction/Sandy Mush R
Hall's tarplant, Munz's tidy-		Permanent	0.00	0.00	0.00	0.00	0.00	0.00	0.00	0.34	0.00	0.00	0.34	0.00	0.34
tips, showy golden madia,		Temporary	0.00	0.06	0.00	0.06	0.00	0.00	0.00	0.50	23.72	0.00	24.22	0.06	24.28
San Joaquin woollythreads, Lemmon's jewelflower, lost Hills crownscale, subtle orache, round-leaved filaree, palmate-bracted bird's- beak, hispid bird's-beak, California alkali grass, recurved larkspur	California Annual Grassland	Subtotal	0.00	0.06	0.00	0.06	0.00	0.00	0.00	0.84	23.72	0.00	24.56	0.06	24.62
Sanford's arrowhead,	Freshwater Marsh, Natural	Permanent	0.00	0.00	0.00	0.00	0.00	0.00	0.00	0.00	0.00	0.00	0.00	0.00	0.00
Peruvian dodder,	Watercourse, Open Water,	Temporary	0.00	0.00	0.00	0.00	0.00	0.00	0.00	0.00	0.08	0.00	0.08	0.00	0.08
BoggsLake hedge-hyssop	Seasonal Wetland	Subtotal	0.00	0.00	0.00	0.00	0.00	0.00	0.00	0.00	0.08	0.00	0.08	0.00	0.08
Hall's tarplant, San		Permanent	0.00	0.00	0.00	0.00	0.00	0.00	0.00	0.00	0.00	0.00	0.00	0.00	0.00
Joaquin woollythreads,	.,	Temporary	0.00	4.26	0.00	4.26	0.00	0.00	0.00	0.00	0.00	0.00	0.00	4.26	4.26
lost Hills crownscale, palmate-bracted bird's- beak	Valley Sink Scrub	Subtotal	0.00	4.26	0.00	4.26	0.00	0.00	0.00	0.00	0.00	0.00	0.00	4.26	4.26
		Total	0.00	4.32	0.00	4.32	0.00	0.00	0.00	0.84	23.80	0.00	24.64	4.32	28.96



Table 8 Acreage of Direct Impact to Special-Status Wildlife Species within the Limit of Direct Effect for EINU Components

			Component (acres)												
ies				Site - 6	El Nido	,	Site	e - 7 Wi	Ison		Le Grand Mush		n/Sandy	7 –	- Le toad
Species Group and Species	Associated Land Cover Type	Effect Type	El Nido Substation	Los Banos – Oro Loma – Canal 70 kV Power Line	Oro Loma – Panoche Junction 115 kV Power Line	Total	230 kV Tie-Line	Additional Study Area	Total	Dutchman Switching Station and 115 kV Tie-Line	Warnerville – Wilson 230 kV Transmission Line	Wilson – Dairyland (idle) 115 kV Power Line	Total	Total Site 6 – El Nido and Site 7 Wilson	Total Site 6 – El Nido and Site 7 – Le Grand Junction/Sandy Mush Road
Invertebrates		'													
Conservancy	VP, SEW	Direct Permanent	0.00	0.00	0.00	0.00	0.00	0.00	0.00	0.00	0.08	0.00	0.08	0.00	0.08
fairy shrimp,		Indirect Bisected	0.00	0.00	0.00	0.00	0.00	0.00	0.00	0.00	0.00	0.00	0.00	0.00	0.00
vernal pool fairy shrimp, and vernal pool															
tadpole shrimp		Total	0.00	0.00	0.00	0.00	0.00	0.00	0.00	0.00	0.08	0.00	0.08	0.00	0.08
Valley	MIR, OTR, PFW with	Direct Permanent	0.00	0.00	0.00	0.00	0.00	0.00	0.00	0.00	0.00	0.00	0.00	0.00	0.00
elderberry	elderberry shrubs	Direct Temporary	0.00	0.00	0.00	0.00	0.00	0.00	0.00	0.00	0.00	0.00	0.00	0.00	0.00
longhorn beetle		Total	0.00	0.00	0.00	0.00	0.00	0.00	0.00	0.00	0.00	0.00	0.00	0.00	0.00
Fish		I - ·								1	1	1		1	
Central Valley	NAW, OTR	Direct	0.00	0.00	0.00	0.00	0.00	0.00	0.00	0.00	0.00	0.00	0.00	0.00	0.00
steelhead		Total	0.00	0.00	0.00	0.00	0.00	0.00	0.00	0.00	0.00	0.00	0.00	0.00	0.00
Hardhead	NAW, OTR	Direct	0.00	0.00	0.00	0.00	0.00	0.00	0.00	0.00	0.00	0.00	0.00	0.00	0.00
A		Total	0.00	0.00	0.00	0.00	0.00	0.00	0.00	0.00	0.00	0.00	0.00	0.00	0.00
Amphibians California tigar	Agustic: EMM ODM	Direct Dermanant	0.00	0.00	0.00	0.00	0.00	0.00	0.00	0.00	0.00	0.00	0.00	0.00	0.00
California tiger salamander	Aquatic: FWM, OPW, SEW, VP	Direct Permanent	0.00	0.00	0.00	0.00	0.00	0.00	0.00	0.00	0.00	0.00	0.00	0.00	0.00
Saidilialiuei	SEVV, VF	Direct Temporary Subtotal	0.00	0.00	0.00	0.00	0.00	0.00	0.00	0.00	0.08	0.00	0.08	0.00	0.08
	Upland: BAR, AGS, MIR,	Direct Permanent	0.45	0.00	0.00	0.45	3.82	0.00	3.82	0.00	0.00	0.00	0.08	4.27	0.08
	OTR, PFW, PAS, RUD	Direct Temporary	0.43	21.60	0.00	22.39	0.00	0.00	0.00	0.00	73.02	4.31	77.33	22.39	99.72
	OTT, 11 W, 1 AO, NOD	Subtotal	0.45	21.60	0.79	22.84	3.82	0.00	3.82	0.00	73.02	4.31	77.67	26.66	100.51
		Total	0.45	21.60	0.79	22.84	3.82	0.00	3.82	0.34	73.10	4.31	77.75	26.66	100.51



			Component (acres)												
ies				Site - 6	El Nido	•	Site	e - 7 Wi	Ison		Le Grand Mush		n/Sandy	7-	' – Le toad
Species Group and Species	Associated Land Cover Type	Effect Type	El Nido Substation	Los Banos – Oro Loma – Canal 70 kV Power Line	Oro Loma – Panoche Junction 115 kV Power Line	Total	230 kV Tie-Line	Additional Study Area	Total	Dutchman Switching Station and 115 kV Tie-Line	Warnerville – Wilson 230 kV Transmission Line	Wilson – Dairyland (idle) 115 kV Power Line	Total	Total Site 6 – El Nido and Site Wilson	Total Site 6 – El Nido and Site 7 – Le Grand Junction/Sandy Mush Road
Western	Aquatic: FWM, OPW,	Direct Permanent	0.00	0.00	0.00	0.00	0.00	0.00	0.00	0.00	0.00	0.00	0.00	0.00	0.00
spadefoot	SEW, VP	Direct Temporary	0.00	0.00	0.00	0.00	0.00	0.00	0.00	0.00	0.08	0.00	0.08	0.00	0.08
	LL.L. J. DAD. ACC. DUD.	Subtotal	0.00	0.00	0.00	0.00	0.00	0.00	0.00	0.00	0.08	0.00	0.08	0.00	0.08
	Upland: BAR, AGS, RUD	Direct Permanent	0.00	0.00	0.00	0.00	0.00	0.00	0.00	0.00	0.00	0.00	0.00	0.00	0.00
	surrounding suitable	Direct Temporary	0.00	0.00	0.00	0.00	0.00	0.00	0.00	0.00	17.16	0.83	17.99	0.00	17.99
	aquatic habitat	Subtotal	0.00	0.00	0.00	0.00	0.00	0.00	0.00	0.00	17.16	0.83	17.99	0.00	17.99
Dantilaa		Total	0.00	0.00	0.00	0.00	0.00	0.00	0.00	0.00	17.24	0.83	18.07	0.00	18.07
Reptiles Western pond	Aguatic: FWM, NAW,	Direct Permanent	0.00	0.00	0.00	0.00	0.00	0.00	0.00	0.00	0.00	0.00	0.00	0.00	0.00
turtle	OPW, PFW, SEW	Direct Temporary	0.00	0.00	0.00	0.00	0.00	0.00	0.00	0.00	0.08	0.00	0.08	0.00	0.08
turtic	OI VV, I I VV, OLVV	Subtotal	0.00	0.00	0.00	0.00	0.00	0.00	0.00	0.00	0.08	0.00	0.08	0.00	0.08
	Upland: AGS, MIR, OTR,	Direct Permanent	0.45	0.00	0.00	0.45	0.00	0.00	0.00	0.34	0.00	0.00	0.34	0.45	0.79
	RUD within 1,300 feet of	Direct Temporary	0.00	1.06	0.00	1.06	0.00	0.00	0.00	0.00	22.55	0.79	23.34	1.06	24.40
	suitable aquatic habitat	Subtotal	0.45	1.06	0.00	1.51	0.00	0.00	0.00	0.34	22.55	0.79	23.68	1.51	25.19
		Total	0.45	1.06	0.00	1.51	0.00	0.00	0.00	0.34	22.63	0.79	23.76	1.51	25.27
Blunt-nosed	BAR, AGS, RUD within	Direct Permanent	0.45	0.00	0.00	0.45	0.00	0.00	0.00	0.00	0.00	0.00	0.00	0.45	0.45
leopard lizard	range	Direct Temporary	0.00	6.66	0.00	6.66	0.00	0.00	0.00	0.00	0.00	3.53	3.53	6.66	10.19
'	Ŭ	Total	0.45	6.66	0.00	7.11	0.00	0.00	0.00	0.00	0.00	3.53	3.53	7.11	10.64
Blainville's	BAR, AGS, RUD within	Direct Permanent	0.45	0.00	0.00	0.45	1.08	14.38	15.46	0.34	0.00	0.00	0.34	15.91	0.79
horned lizard	range	Direct Temporary	0.00	42.53	2.68	45.21	0.00	0.00	0.00	0.50	39.01	0.00	39.51	45.21	84.72
		Total	0.45	42.53	2.68	45.66	1.08	14.38	15.46	0.84	39.01	0.00	39.85	61.12	85.51
Giant garter	Aquatic: FWM, NAW,	Direct Permanent	0.00	0.00	0.00	0.00	0.00	0.00	0.00	0.00	0.00	0.00	0.00	0.00	0.00
snake	OPW, RFW within range	Direct Temporary	0.00	0.00	0.00	0.00	0.00	0.00	0.00	0.00	0.00	0.00	0.00	0.00	0.00
		Subtotal	0.00	0.00	0.00	0.00	0.00	0.00	0.00	0.00	0.00	0.00	0.00	0.00	0.00



									Compo	nent (acr	es)				
ies Se				Site - 6	El Nido	)	Sit	e - 7 Wi	Ison	Site - 7	Le Grand Mush		n/Sandy	7 –	- Le toad
Species Group and Species	Associated Land Cover Type	Effect Type	El Nido Substation	Los Banos – Oro Loma – Canal 70 kV Power Line	Oro Loma – Panoche Junction 115 kV Power Line	Total	230 kV Tie-Line	Additional Study Area	Total	Dutchman Switching Station and 115 kV Tie-Line	Warnerville – Wilson 230 kV Transmission Line	Wilson – Dairyland (idle) 115 kV Power Line	Total	Total Site 6 – El Nido and Site Wilson	Total Site 6 – El Nido and Site 7 – Le Grand Junction/Sandy Mush Road
	Upland: AGS, PAS within	Direct Permanent	0.00	0.00	0.00	0.00	0.00	0.00	0.00	0.00	0.00	0.00	0.00	0.00	0.00
	200 feet of suitable	Direct Temporary	0.00	0.00	0.00	0.00	0.00	0.00	0.00	0.00	5.37	0.09	5.46	0.00	5.46
	aquatic habitat	Subtotal Total	0.00	0.00	0.00	0.00	0.00 <b>0.00</b>	0.00 <b>0.00</b>	0.00	0.00 <b>0.00</b>	5.37 <b>5.37</b>	0.09 <b>0.09</b>	5.46 5.46	0.00 0.00	5.46 5.46
Silvery legless	AGS,VSS	Direct Permanent	0.00	0.00	0.00	0.00	0.00	0.00	0.00	0.00	0.00	0.09	0.34	0.00	0.34
lizard	A00, V00	Direct Temporary	0.00	4.32	0.00	4.32	0.00	0.00	0.00	0.50	23.72	0.00	24.22	4.32	28.54
iizara		Total	0.00	4.32	0.00	4.32	0.00	0.00	0.00	0.84	23.72	0.00	24.56	4.32	28.88
San Joaquin	AGS,VSS	Direct Permanent	0.00	0.00	0.00	0.00	0.00	0.00	0.00	0.00	0.00	0.00	0.00	0.00	0.00
coachwhip		Direct Temporary	0.00	4.32	0.00	4.32	0.00	0.00	0.00	0.00	0.00	0.00	0.00	4.32	4.32
·		Total	0.00	4.32	0.00	4.32	0.00	0.00	0.00	0.00	0.00	0.00	0.00	4.32	4.32
Birds	<u> </u>				•	•					•				
American	Foraging: BAR, AGS, COI,	Direct Permanent	2.99	0.00	0.00	2.99	54.40	45.39	99.79	48.83	0.00	0.00	48.83	102.78	51.82
peregrine	COB, COW, DAI, EUC,	Direct Temporary	0.00	78.60	46.69	125.29	0.00	0.00	0.00	1.42	400.51	25.91	427.84	125.29	553.13
falcon	FAF,FIC, FWM, INA, MIR, NAW, OPW, ORC, OTR, PFW, PAS, RFW, ROC, RUD, SEW, SLO, TRC, URB, URW, VP, VIN	Total	2.99	78.60	46.69	128.28	54.40	45.39	99.79	50.25	400.51	25.91	476.67	228.07	604.95
Bald eagle		Direct Permanent	0.00	0.00	0.00	0.00	0.00	0.00	0.00	0.00	0.00	0.00	0.00	0.00	0.00
-	Nesting: EUC, MIR, OTR,	Direct Temporary	0.00	0.00	0.00	0.00	0.00	0.00	0.00	0.00	0.00	0.00	0.00	0.00	0.00
	PFW	Subtotal	0.00	0.00	0.00	0.00	0.00	0.00	0.00	0.00	0.00	0.00	0.00	0.00	0.00
	Foraging: BAR, AGS,	Direct Permanent	2.99	0.00	0.00	2.99	32.88	0.00	32.88	44.81	0.00	0.00	44.81	35.87	47.80
	FAF, FIC,FWM, INA,	Direct Temporary	0.00	55.17	16.78	71.95	0.00	44.67	44.67	1.33	163.25	13.68	178.26	116.62	250.21
	NAW, OPW, PAS, RFW,	Subtotal	2.99	55.17	16.78	74.94	32.88	44.67	77.55	46.14	163.25	13.68	223.07	152.49	298.01



			Component (acres)													
<u>es</u>				Site - 6	El Nido	•	Sit	e - 7 Wi	Ison		Le Grand Mush		n/Sandy	7 –	' – Le toad	
Species Group and Species	Associated Land Cover Type	Effect Type	El Nido Substation	Los Banos – Oro Loma – Canal 70 kV Power Line	Oro Loma – Panoche Junction 115 kV Power Line	Total	230 kV Tie-Line	Additional Study Area	Total	Dutchman Switching Station and 115 kV Tie-Line	Warnerville – Wilson 230 kV Transmission Line	Wilson – Dairyland (idle) 115 kV Power Line	Total	Total Site 6 – El Nido and Site Wilson	Total Site 6 – El Nido and Site 7 – Le Grand Junction/Sandy Mush Road	
	ROC, RUD, SEW, SLO, VP	Total	2.99	55.17	16.78	74.94	32.88	44.67	77.55	46.14	163.25	13.68	223.07	152.49	298.01	
Golden eagle		Direct Permanent	0.00	0.00	0.00	0.00	0.00	0.00	0.00	0.00	0.00	0.00	0.00	0.00	0.00	
J	Nesting: EUC, MIR, OTR,	Direct Temporary	0.00	0.00	0.00	0.00	0.00	0.00	0.00	0.00	0.00	0.00	0.00	0.00	0.00	
	PFW	Subtotal	0.00	0.00	0.00	0.00	0.00	0.00	0.00	0.00	0.00	0.00	0.00	0.00	0.00	
	Foraging: BAR, AGS,	Direct Permanent	2.99	0.00	0.00	2.99	0.00	0.00	0.00	44.81	0.00	0.00	44.81	2.99	47.80	
	FAF,FIC, FWM, INA, PAS,	Direct Temporary	0.00	55.17	16.78	71.95		44.67	77.55	1.33	163.25	13.68	178.26	149.50	250.21	
	RFW, ROC, RUD, SEW,	Subtotal	2.99	55.17	16.78	74.94		44.67	77.55	46.14	163.25	13.68	223.07	152.49	298.01	
	SLO, VP	Total	2.99	55.17	16.78	74.94	32.88	44.67	77.55	46.14	163.25	13.68	223.07	152.49	298.01	
Swainson's		Direct Permanent	0.00	0.00	0.00	0.00	3.17	0.00	3.17	0.00	0.00	0.00	0.00	3.17	0.00	
hawk	Nesting: EUC, MIR, ORC,	Direct Temporary	0.00	5.00	27.56	32.56	0.00	0.00	0.00	0.00	225.60	8.54	234.14	32.56	266.70	
	OTR	Subtotal	0.00	5.00	27.56	32.56	3.17	0.00	3.17	0.00	225.60	8.54	234.14	35.73	266.70	
	Foraging: BAR, AGS,	Direct Permanent	2.99	0.00	0.00	2.99	32.88	44.67	77.55	44.81	0.00	0.00	44.81	80.54	47.80	
	FAF, FIC, INA, PAS, ROC,	Direct Temporary	0.00	54.69	16.78	71.47	0.00	0.00	0.00	1.33	163.25	13.68	178.26	71.47	249.73	
	RUD, SEW, TRC	Subtotal	2.99	54.69	16.78	74.46	32.88		77.55	46.14	163.25	13.68	223.07	152.01	297.53	
	Nesting/Foraging: TRC	Direct Permanent	0.00	0.00	0.00	0.00	1.08	0.74	1.82	4.02	0.00	0.00	4.02	1.82	4.02	
		Direct Temporary	0.00	6.20	0.02	6.22	0.00	0.00	0.00	0.10	2.43	2.80	5.33	6.22	11.55	
		Subtotal	0.00	6.20	0.02	6.22	1.08	0.74	1.82	4.12	2.43	2.80	9.35	8.04	15.57	
		Total	5.98	125.58	44.36	175.92	37.13		82.54	50.26	391.28	25.02	466.56	258.46	642.48	
Greater sandhill		Direct Permanent	2.99	0.00	0.00	2.99	32.88	44.67	77.55	44.81	0.00	0.00	44.81	80.54	47.80	
crane	FWM, INA, PAS,RFW,	Direct Temporary	0.00	14.86	7.81	22.67	0.00	0.00	0.00	1.32	159.56	11.07	171.95	22.67	194.62	
	ROC, RUD, SEW	Total	2.99	14.86	7.81	25.66			77.55	46.13	159.56	11.07	216.76	103.21	242.42	
Western snowy	Foraging: BAR, AGS,	Direct Permanent	2.99	0.00	0.00	2.99		44.67	77.55	44.81	0.00	0.00	44.81	80.54	47.80	
plover (interior	FAF, FIC, INA, PAS,	Direct Temporary	0.00	50.28	10.17	60.45	0.00	0.00	0.00	1.32	163.17	13.71	178.20	60.45	238.65	



									Compo	nent (acr	es)				
es.				Site - 6	El Nido		Sit	e - 7 <b>W</b> i	Ison		Le Grand Mush		n/Sandy	7 –	' – Le toad
Species Group and Species	Associated Land Cover Type	Effect Type	El Nido Substation	Los Banos – Oro Loma – Canal 70 kV Power Line	Oro Loma – Panoche Junction 115 kV Power Line	Total	230 kV Tie-Line	Additional Study Area	Total	Dutchman Switching Station and 115 kV Tie-Line	Warnerville – Wilson 230 kV Transmission Line	Wilson – Dairyland (idle) 115 kV Power Line	Total		Total Site 6 – El Nido and Site 7 – Le Grand Junction/Sandy Mush Road
population)	RFW, ROC, RUD	Total	2.99	50.28	10.17	63.44	32.88	44.67	77.55	46.13	163.17	13.71	223.01	140.99	286.45
Least Bell's		Direct Permanent	0.00	0.00	0.00	0.00	0.00	0.00	0.00	0.00	0.00	0.00	0.00	0.00	0.00
vireo	N " NID OTD DEW	Direct Temporary	0.00	0.00	0.00	0.00	0.00	0.00	0.00	0.00	0.00	0.00	0.00	0.00	0.00
	Nesting: MIR, OTR, PFW Foraging: FWM, MIR,	Subtotal	0.00	0.00	0.00	0.00	0.00	0.00	0.00	0.00	0.00	0.00	0.00	0.00	0.00
	NAW, OTR, PFW	Direct Permanent	0.00	0.00	0.00	0.00	0.00	0.00	0.00	0.00	0.00	0.00	0.00	0.00	0.00
	INAVV, OTK, PEVV	Direct Temporary Subtotal	0.00	0.00	0.00	0.00	0.00	0.00	0.00	0.00	0.00	0.00	0.00 0.00	0.00	0.00
		Total	0.00	0.00	0.00	0.00	0.00	0.00	0.00	0.00	0.00	0.00	0.00	0.00	0.00
Tricolored		Direct Permanent	0.00	0.00	0.00	0.00	0.07	0.16	0.00	0.00	0.00	0.00	0.00	0.00	0.00
blackbird	Nontings COM NAM	Direct Temporary	0.00	1.02	0.00	1.20	0.00	0.00	0.23	0.00	0.00	0.00	0.00	1.20	1.37
DIACKDITU	Nesting: COW, NAW, OPW	Subtotal	0.00	1.02	0.18	1.20	0.00	0.00	0.00	0.00	0.14	0.03	0.17	1.43	1.37
	Foraging: AGS, DAI, INA,	Direct Permanent	0.00	0.00	0.00	0.00	2.85	0.00	2.85	0.34	0.00	0.00	0.17	2.85	0.34
	MIR, OTR, PAS, VP	Direct Temporary	0.00	3.68	2.71	6.39	0.00	0.00	0.00	0.50	66.35	1.29	68.14	6.39	74.53
	Wiit, 011t, 17t0, VI	Subtotal	0.00	3.68	2.71	6.39	2.85	0.00	2.85	0.84	66.35	1.29	68.48	9.24	74.87
	Nesting/Foraging: FIC,	Direct Permanent	2.54	0.00	0.00	2.54	21.99	30.29	52.28	44.47	0.00	0.00	44.47	54.82	47.01
	FRM, SEW	Direct Temporary	0.00	5.01	1.31	6.32	0.00	0.00	0.00	0.82	38.42	6.31	45.55	6.32	51.87
		Subtotal	2.54	5.01	1.31		21.99	30.29	52.28	45.29	38.42	6.31	90.02	61.14	98.88
		Total	2.54	9.71	4.20		24.91	30.45	55.36	46.13	104.91	7.63	158.67	71.81	175.12
Western	Nesting/Foraging: BAR,	Direct Permanent	0.45	0.00	0.00		27.29	15.64	42.93	4.36	0.00	0.00	4.36	43.38	4.81
burrowing owl	AGS, COI, COW, INA, ORC, RUD, RUR, TRC,	Direct Temporary	0.00	63.29	34.02	97.31	0.00	0.00	0.00	0.60	317.98	15.34	333.92	97.31	431.23
	URB	Total	0.45	63.29	34.02	97.76	27.29	15.64	42.93	4.96	317.98	15.34	338.28	140.69	436.04
Special-status	Nesting/Foraging: BAR,	Direct Permanent	2.99	0.00	0.00	2.99	26.70	45.39	72.09	48.83	0.00	0.00	48.83	75.08	51.82
ground nesting	AGS, FAF, FIC, FWM,	Direct Temporary	0.00	58.45	6.73	65.18	0.00	0.00	0.00	1.42	165.69	13.67	180.78	65.18	245.96



			Component (acres)												
ies ies				Site - 6	El Nido	)	Site	e - 7 <b>W</b> i	Ison	Site - 7	Le Grand Mush		n/Sandy	- 2 -	' – Le toad
Species Group and Species	Associated Land Cover Type	Effect Type	El Nido Substation	Los Banos – Oro Loma – Canal 70 kV Power Line	Oro Loma – Panoche Junction 115 kV Power Line	Total	230 kV Tie-Line	Additional Study Area	Total	Dutchman Switching Station and 115 kV Tie-Line	Warnerville – Wilson 230 kV Transmission Line	Wilson – Dairyland (idle) 115 kV Power Line	Total	Total Site 6 – El Nido and Site Wilson	Total Site 6 – El Nido and Site 7 – Le Grand Junction/Sandy Mush Road
bird species	INA, PAS, RUD, SEW, TRC	Total	2.99	58.45	6.73	68.17	26.70	45.39	72.09	50.25	165.69	13.67	229.61	140.26	297.78
Special-status wading bird/shorebird/ duck species	Nesting: COB, COW, FWM, MIR, NAW, OPW, OTR, PFW, PAS, SEW Foraging: BAR, AGS, COB, COW, FAF, FIC, FWM, INA, MIR, NAW, OPW, OTR, PFW, PAS, RFW, ROC, RUD, SEW, VP	Direct Permanent Direct Temporary  Total	2.99	0.00 55.71	0.00	2.99 72.60		44.83 0.00	77.77	44.81 1.32 46.13	0.00 163.41	0.00 13.71	44.81 178.44 223.25	80.76 72.60 153.36	47.80 251.04 298.84
Special-status tree-nesting	Nesting: EUC, MIR, ORC, OTR, PFW, TRC	Direct Permanent	2.99	0.00	0.00	2.99	37.13	45.41	82.54	48.83	0.00	0.00	48.83	85.53	51.82
bird species	Foraging: AGS, FAF, FIC, FWM, INA, MIR, ORC, OTR, PFW, PAS, ROC, RUD, SEW, TRC	Direct Temporary  Total	0.00 <b>2.99</b>	25.94 <b>25.94</b>		68.14	0.00	0.00 <b>45.41</b>	0.00 82.54	1.42 <b>50.25</b>	387.58 387.58	22.40 <b>22.40</b>	411.40	68.14 153.67	479.54 531.36
Mammals	ID (1 141D 07D	lb: (5	0.00	0.00	0.00		10	45.00	400.00	40.00	0.00	0.00	40.00	100.00	
Pallid bat	Roosting: MIR, OTR, PFW, Foraging: BAR, AGS, COI, COB, COW, DAI, EUC,FAF, FIC, FWM, INA, MIR, NAW, OPW, ORC, OTR, PFW, PAS, ROC, RUD, SEW, TRC,	Direct Permanent Direct Temporary  Total	2.99 0.00 <b>2.99</b>	78.60 78.60		2.99 125.29 128.28	57.40 0.00	0.00	103.33	48.83 1.42 <b>50.25</b>	0.00 400.51 <b>400.51</b>	0.00 25.91 <b>25.91</b>	48.83 427.84 476.67	106.32 125.29 231.61	51.82 553.13 604.95



									Compo	nent (acr	es)				
se.				Site - 6	El Nido	)	Site	e - 7 Wi	Ison	Site - 7	Le Grand Mush		n/Sandy	7 –	– Le toad
Species Group and Species	Associated Land Cover Type	Effect Type	El Nido Substation	Los Banos – Oro Loma – Canal 70 kV Power Line	Oro Loma – Panoche Junction 115 kV Power Line	Total	230 kV Tie-Line	Additional Study Area	Total	Dutchman Switching Station and 115 kV Tie-Line	Warnerville – Wilson 230 kV Transmission Line	Wilson – Dairyland (idle) 115 kV Power Line	Total	Total Site 6 – El Nido and Site Wilson	Total Site 6 – El Nido and Site 7 – Le Grand Junction/Sandy Mush Road
	URB, VP, VIN														
Western red	Roosting: MIR, OTR, PFW	Direct Permanent	2.99	0.00	0.00	2.99	57.40	45.93	103.33	48.83	0.00	0.00	48.83	106.32	51.82
bat	Foraging: BAR, AGS, COI,	Direct Temporary	0.00	78.60	46.69	125.29	0.00	0.00	0.00	1.42	400.51	25.91	427.84	125.29	553.13
	COB, COW, DAI, EUC, FAF, FIC, FWM, INA, MIR, NAW, OPW, ORC, OTR, PFW, PAS, ROC, RUD,														
111 ( )	SEW, TRC, URB, VP, VIN	Total	2.99			128.28			103.33	50.25	400.51	25.91	476.67	231.61	604.95
Western mastiff	Foraging: BAR, AGS, COI,	Direct Permanent	2.99	0.00	0.00	2.99	57.40		103.33	48.83	0.00	0.00	48.83	106.32	51.82
bat	COB, COW, DAI, EUC,	Direct Temporary	0.00	78.60	46.69	125.29	0.00	0.00	0.00	1.42	400.51	25.91	427.84	125.29	553.13
	FAF, FIC, FWM, INA, MIR, NAW, OPW, ORC, OTR, PFW, PAS, ROC, RUD, RUR, SEW, TRC, URB,VP, VIN	Total	2.99	70.00	46.60	420.20	<b>57.40</b>	45.02	402.22	50.25	400.51	25.91	476.67	224 64	C04.05
Townsend's	Roosting/Foraging: MIR,	Direct Permanent	0.00	0.00	0.00	128.28 0.00	0.00	0.00	103.33 0.00	0.00	0.00	0.00	0.00	231.61 0.00	604.95 0.00
big-eared bat	OTR	Direct Permanent	0.00	0.00	0.00	0.00	0.00	0.00	0.00	0.00	0.00	0.00	0.00	0.00	0.00
big-eared bat		Total	0.00	0.00	0.00	0.00	0.00	0.00	0.00	0.00	0.00	0.00	0.00	0.00	0.00
Ringtail	MIR, OTR, PFW	Direct Permanent	0.00	0.00	0.00	0.00	0.00	0.00	0.00	0.00	0.00	0.00	0.00	0.00	0.00
i migtan	, , , , , , , , , , , , , , , , , , ,	Direct Temporary	0.00	0.00	0.00	0.00	0.00	0.00	0.00	0.00	0.00	0.00	0.00	0.00	0.00
		Total	0.00	0.00	0.00	0.00	0.00	0.00	0.00	0.00	0.00	0.00	0.00	0.00	0.00
American	BAR, AGS, INA, MIR,	Direct Permanent	0.45	0.00	0.00	0.45	3.93	14.38	18.31	0.34	0.00	0.00	0.34	18.76	0.79
badger	OTR, PAS, RUD	Direct Temporary	0.00	46.15	5.39	51.54	0.00	0.00	0.00	0.00	81.19	4.54	85.73	51.54	137.27
		Total	0.45	46.15	5.39	51.99	3.93	14.38	18.31	0.34	81.19	4.54	86.07	70.30	138.06



			Component (acres)													
es Se				Site - 6	El Nido		Site	e - 7 Wi	Ison	Site - 7	Le Grand Mush		n/Sandy	7 –	- Le toad	
Species Group and Species	Associated Land Cover Type	Effect Type	El Nido Substation	Los Banos – Oro Loma – Canal 70 kV Power Line	Oro Loma – Panoche Junction 115 kV Power Line	Total	230 kV Tie-Line	Additional Study Area	Total	Dutchman Switching Station and 115 kV Tie-Line	Warnerville – Wilson 230 kV Transmission Line	Wilson – Dairyland (idle) 115 kV Power Line	Total	Total Site 6 – El Nido and Site : Wilson	Total Site 6 – El Nido and Site 7 – Le Grand Junction/Sandy Mush Road	
San Joaquin kit	Denning: COW	Direct Permanent	0.00	0.00	0.00	0.00	0.07	0.16	0.23	0.00	0.00	0.00	0.00	0.23	0.00	
fox	•	Direct Temporary	0.00	0.97	0.00	0.97	0.00	0.00	0.00	0.00	0.85	0.00	0.85	0.97	1.82	
		Subtotal	0.00	0.97	0.00	0.97	0.07	0.16	0.23	0.00	0.85	0.00	0.85	1.20	1.82	
	Denning and Movement:	Direct Permanent	0.00	0.00	0.00	0.00	2.85	0.00	2.85	0.34	0.00	0.00	0.34	2.85	0.34	
	AGS, COW, PAS, RUD	Direct Temporary	0.00	6.86	0.00	6.86	0.00	0.00	0.00	0.50	63.06	0.72	64.28	6.86	71.14	
		Subtotal	0.00	6.86	0.00	6.86	2.85	0.00	2.85	0.84	63.06	0.72	64.62	9.71	71.48	
	Movement: BAR, INA,	Direct Permanent	0.45	0.00	0.00	0.45	4.16	14.38	18.54	0.00	0.00	0.00	0.00	18.99	0.45	
	ORC, ROC, RUD	Direct Temporary	0.00	47.18	36.57	83.75	0.00	0.00	0.00	0.00	243.02	12.45	255.47	83.75	339.22	
		Subtotal	0.45	47.18	36.57	84.20	4.16	14.38	18.54	0.00	243.02	12.45	255.47	102.74	339.67	
		Total	0.45	55.01	36.57	92.03	7.08	14.54	21.62	0.84	306.93	13.17	320.94	113.65	412.97	
Giant Kangaroo	AGS, within species range	Direct Permanent	0.00	0.00	0.00	0.00	0.00	0.00	0.00	0.00	0.00	0.00	0.00	0.00	0.00	
Rat		Direct Temporary	0.00	0.06	0.00	0.06	0.00	0.00	0.00	0.00	0.00	0.00	0.00	0.06	0.06	
		Total	0.00	0.06	0.00	0.06	0.00	0.00	0.00	0.00	0.00	0.00	0.00	0.06	0.06	
Nelson's	AGS,VSS within range	Direct Permanent	0.00	0.00	0.00	0.00	0.00	0.00	0.00	0.00	0.00	0.00	0.00	0.00	0.00	
antelope		Direct Temporary	0.00	4.26	0.00	4.26	0.00	0.00	0.00	0.00	0.00	0.00	0.00	4.26	4.26	
squirrel		Total	0.00	4.26	0.00	4.26	0.00	0.00	0.00	0.00	0.00	0.00	0.00	4.26	4.26	



#### **REFERENCES**

Bolster 1998.

California Department of Fish and Wildlife. (CDFW). 2016. California Natural Diversity Database (CNDDB). Commercial version dated February 28, 2016. Biogeographic Data Branch, Sacramento, CA. (Accessed on August 8, 2016).

#### Authority 2012

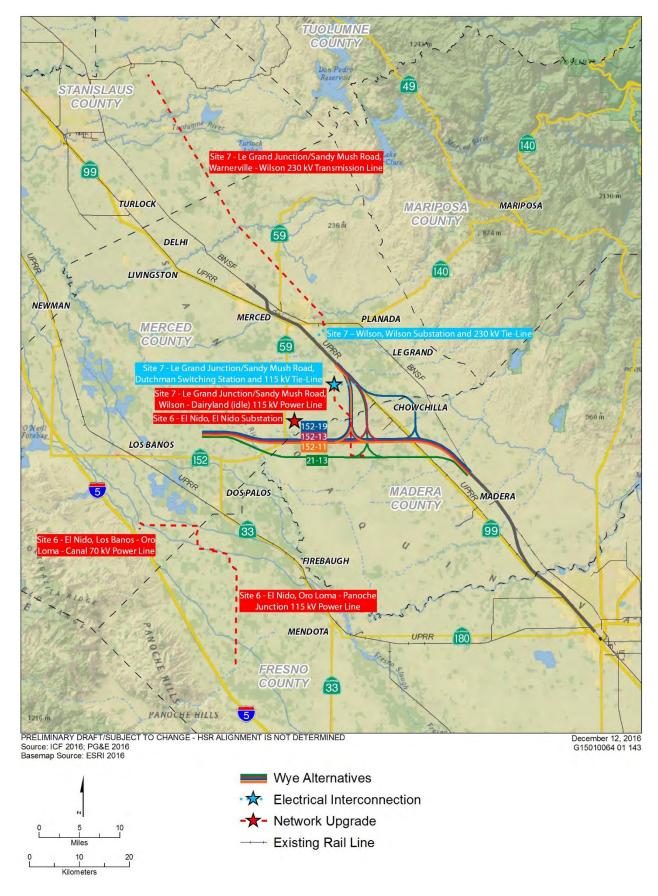
California High-Speed Rail Authority and Federal Railroad Administration (Authority and FRA). [2009]. 2011. Central Valley Biological Resources and Wetlands Survey Plan. San Jose to Merced Section. Merced to Fresno Section. Fresno to Bakersfield Section. Prepared by: URS/HMM/Arup Joint Venture, CH2M Hill, and ICF Jones and Stokes.

#### Authority and FRA 2012

- ——. 2016. Merced to Fresno: Central Valley Wye Biological Resources and Wetlands Technical Report. Sacramento, CA and Washington, D.C. Prepared by ICF International.
- California Native Plant Society (CNPS), Rare Plant Program. 2016. Inventory of Rare and Endangered Plants (online edition, v8-02). Sacramento, CA. Available: http://www.rareplants.cnps.org. Accessed: August 4, 2016.
- Cowardin, L.M., V. Carter, F. Golet, and E. LaRoe. 1979. Classification of Wetlands and Deepwater Habitats of the United States. U.S. Department of the Interior, Fish and Wildlife Service, Northern Prairie Wildlife Research Center Online. Washington, D.C., Jamestown, ND. http://pubs.er.usgs.gov/publication/2000106. Version 04DEC1998.
- Holland, R.F. and C.L. Roye. 1988. *Great Valley Mixed Riparian Habitats and the National Registry of National Landmarks*. Presented at the California Riparian Systems Conference. September 22 24, 1988; Davis, CA
- Holland, Robert F. 1986. Preliminary descriptions of the terrestrial natural communities of California. California Department of Fish and Game, Sacramento, CA.
- Mayer, Kenneth E and William F. Laudenslayer, Jr. 1988. *A Guide to Wildlife Habitats of California*. California Forestry Department.
- Sawyer, J.O., T. Keeler-Wolf, and J.M. Evens. 2009. *A Manual of California Vegetation*, 2<sup>nd</sup> Edition. California Native Plant Society, Sacramento, CA.
- Spencer, W. D., P. Beier, K. Penrod, K. Winters, C. Paulman, H. Rustigian-Romsos, J. Strittholt, M. Parisi, and A. Pettler. 2010. *California Essential Habitat Connectivity Project: A Strategy for Conserving a Connected California*. Prepared for California Department of Transportation, California Department of Fish and Game, and Federal Highways Administration. February. www.wildcalifornia.org/wp-content/uploads/2014/04/CEHC\_Plan\_MASTER\_030210\_3-reduced.pdf.
- United States Fish and Wildlife Service. 2016. U.S. Critical Habitat Data. http://ecos.fws.gov/crithab/(Accessed July 14, 2016).
- Zeiner, D.C., W.F. Laudenslayer, Jr., K.E. Mayer, and M. White, eds. 1990. *California's Wildlife*. Vol. I-III. California Depart. of Fish and Game, Sacramento, California. Updated 2014.

# Appendix A Habitat and Land Cover Types in the Site 6 and 7 Study Area





**Figure 1 Vicinity Map** 



# SITE 6 - El Nido

El Nido Substation






Merced to Fresno Section: Central Valley Wye Electrical Interconnection and Network Upgrades Figure 1 Site 6 - El Nido, El Nido Substation Land Cover



# SITE 6 - El Nido

Los Banos – Oro Loma – Canal 70 kV Power Line and Oro Loma – Panoche Junction 115 kV Power Line







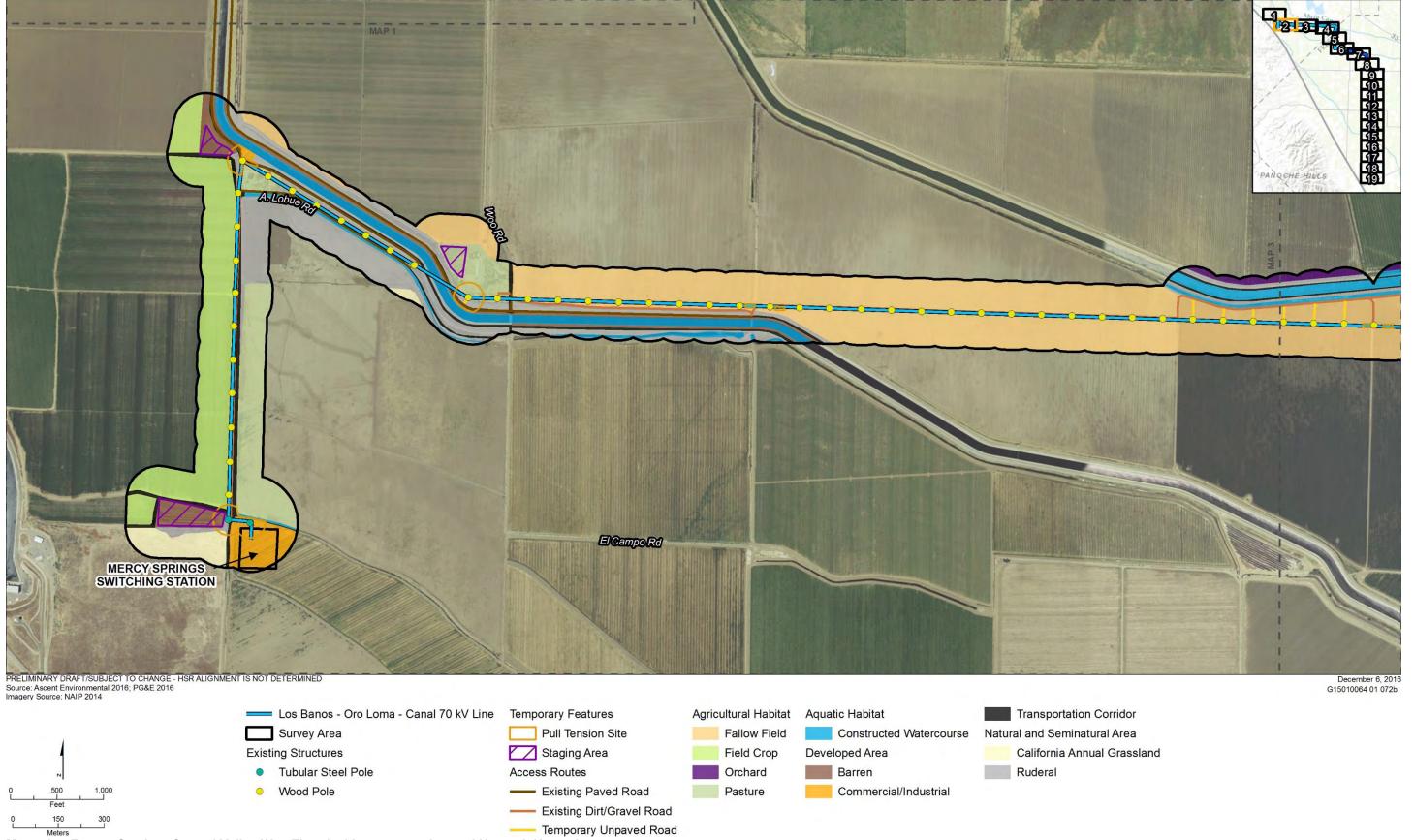
Merced to Fresno Section: Central Valley Wye Electrical Interconnection and Network Upgrades Figure 1 Site 6 – El Nido, Los Banos – Oro Loma – Canal 70 kV Power Line Land Cover

Biological Resources Survey Summary Page | A-5

Existing Paved Road Existing Dirt/Gravel Road

Access Routes

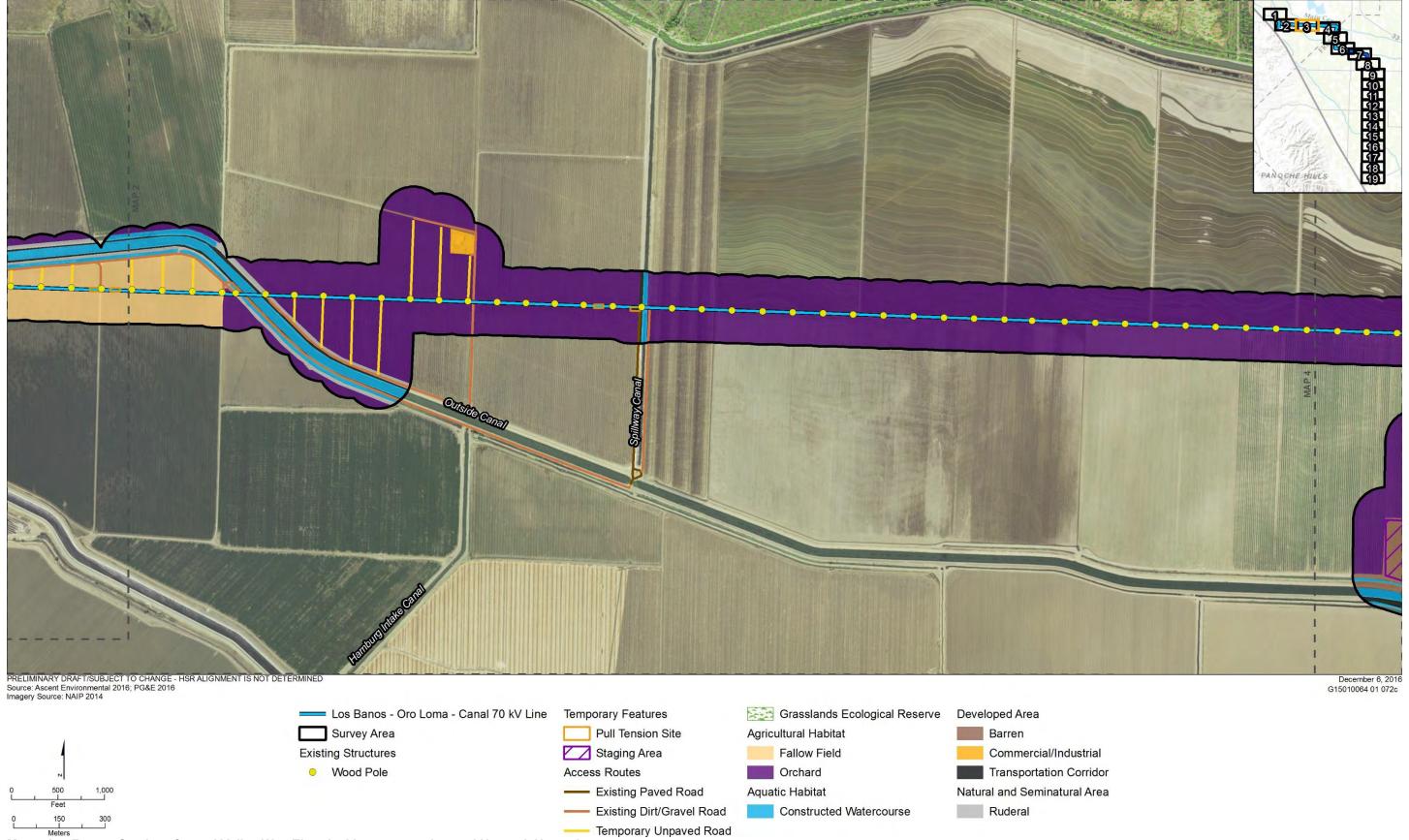




Merced to Fresno Section: Central Valley Wye Electrical Interconnection and Network Upgrades Figure 2 Site 6 – El Nido, Los Banos – Oro Loma – Canal 70 kV Power Line Land Cover

 ${\color{red}{\bf California\ High-Speed\ Rail\ Authority\ Electrical\ Interconnections\ and\ Network\ Upgrades:\ Sites\ 6\ and\ 7}$ 

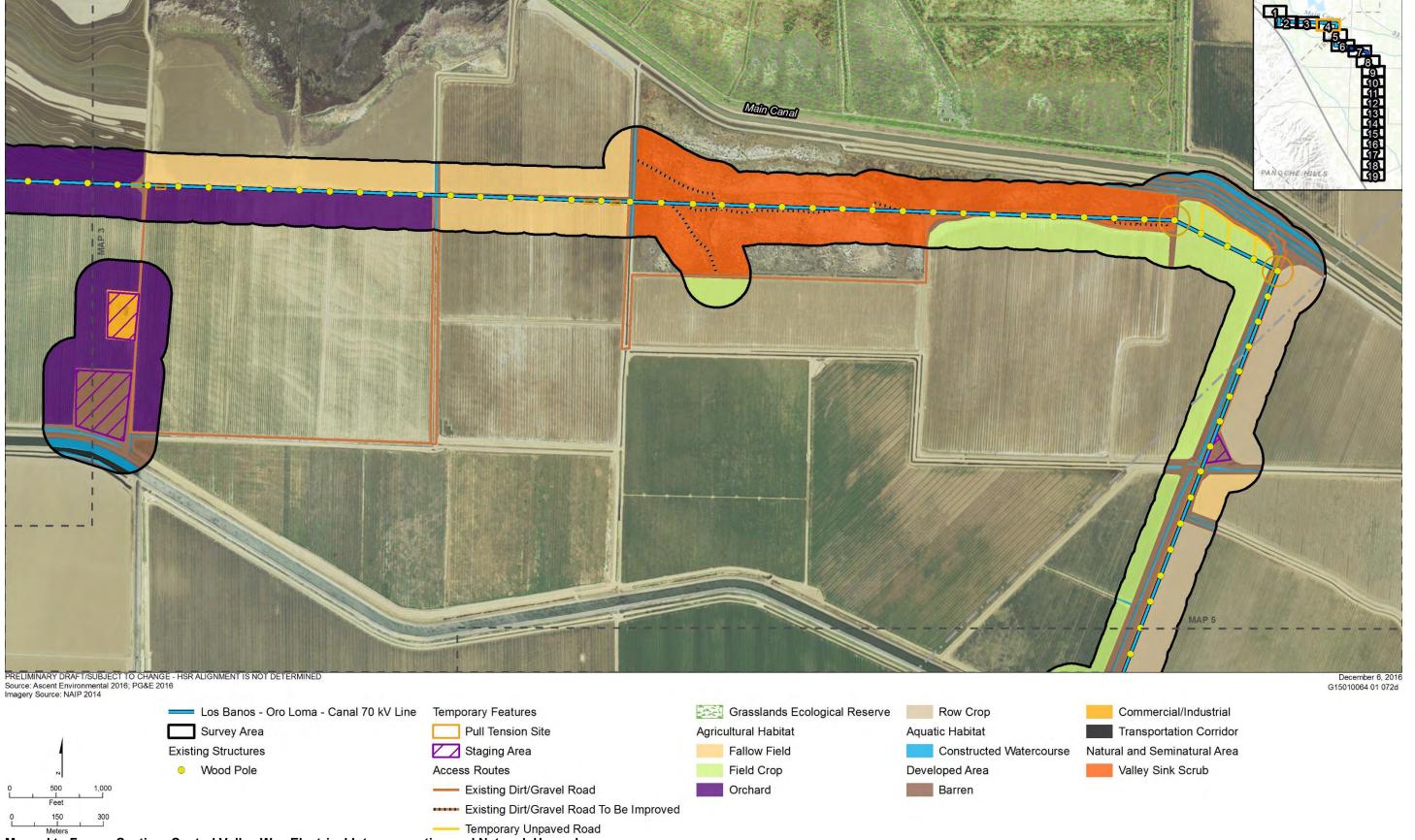




Merced to Fresno Section: Central Valley Wye Electrical Interconnection and Network Upgrades Figure 3 Site 6 – El Nido, Los Banos – Oro Loma – Canal 70 kV Power Line Land Cover

 ${\color{red}{\bf California\ High-Speed\ Rail\ Authority\ Electrical\ Interconnections\ and\ Network\ Upgrades:\ Sites\ 6\ and\ 7}$ 

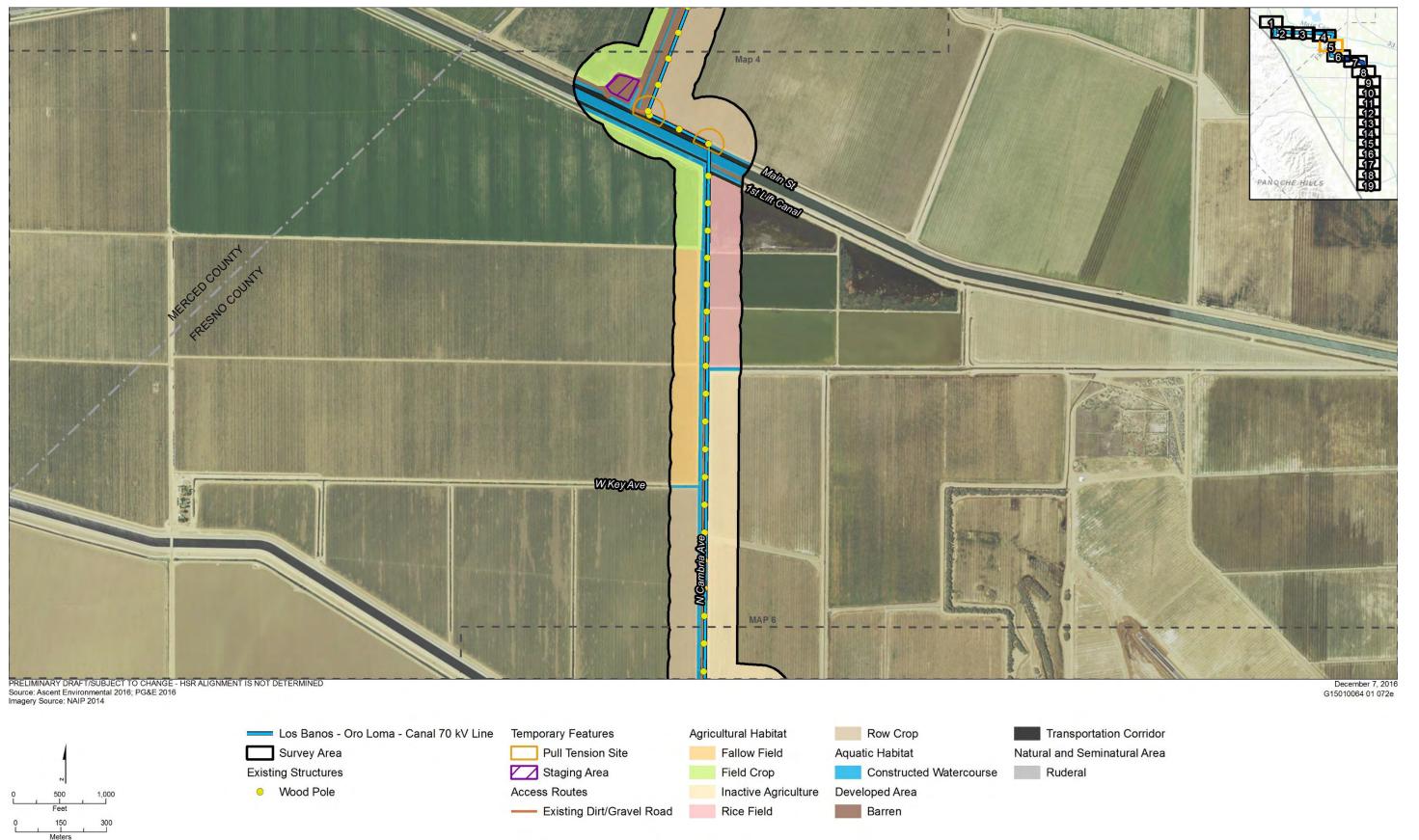




Merced to Fresno Section: Central Valley Wye Electrical Interconnection and Network Upgrades Figure 4 Site 6 – El Nido, Los Banos – Oro Loma – Canal 70 kV Power Line Land Cover

 ${\color{red}{\bf California\ High-Speed\ Rail\ Authority\ Electrical\ Interconnections\ and\ Network\ Upgrades:\ Sites\ 6\ and\ 7}$ 

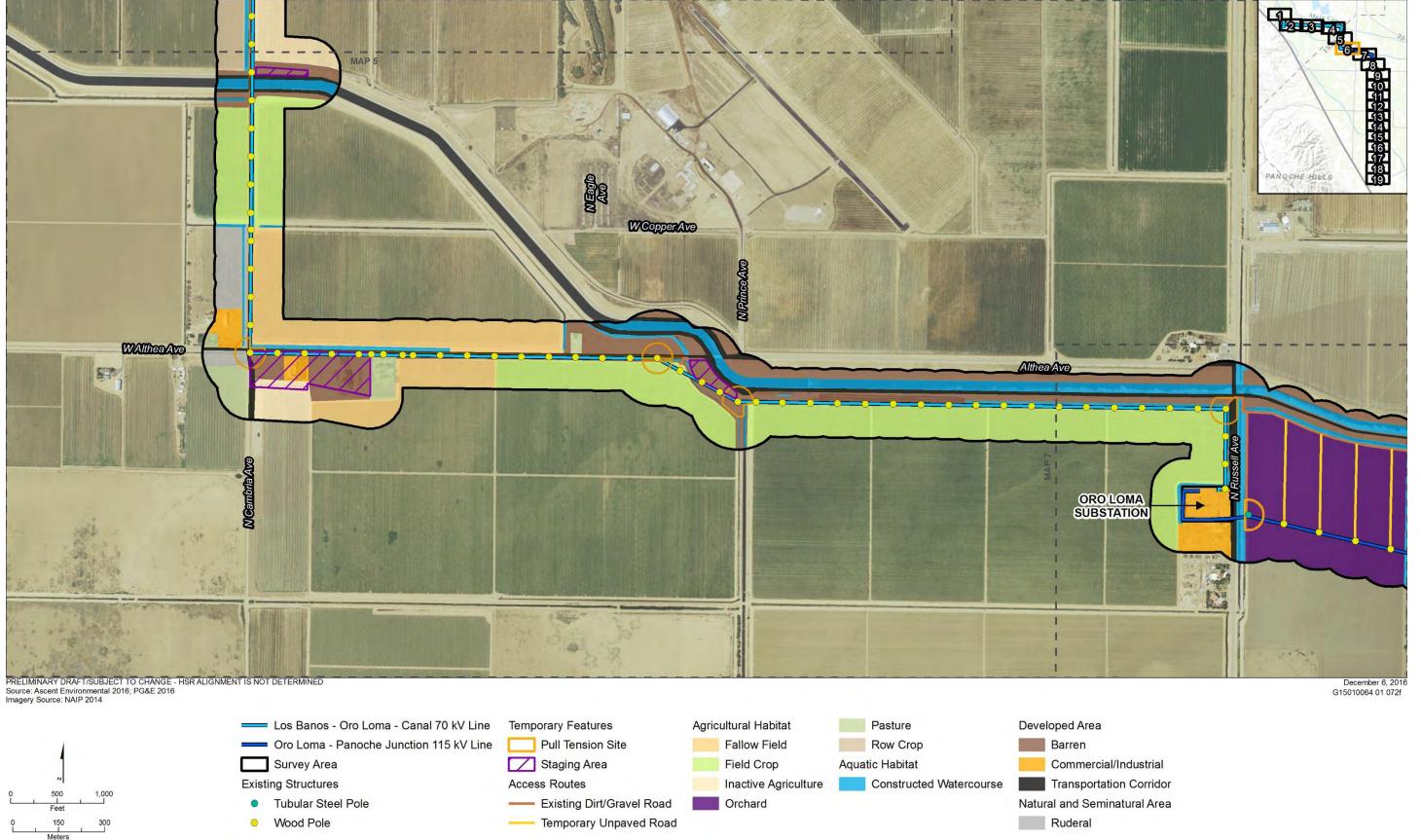




Merced to Fresno Section: Central Valley Wye Electrical Interconnection and Network Upgrades Figure 5 Site 6 – El Nido, Los Banos – Oro Loma – Canal 70 kV Power Line Land Cover

California High-Speed Rail Authority Electrical Interconnections and Network Upgrades: Sites 6 and 7

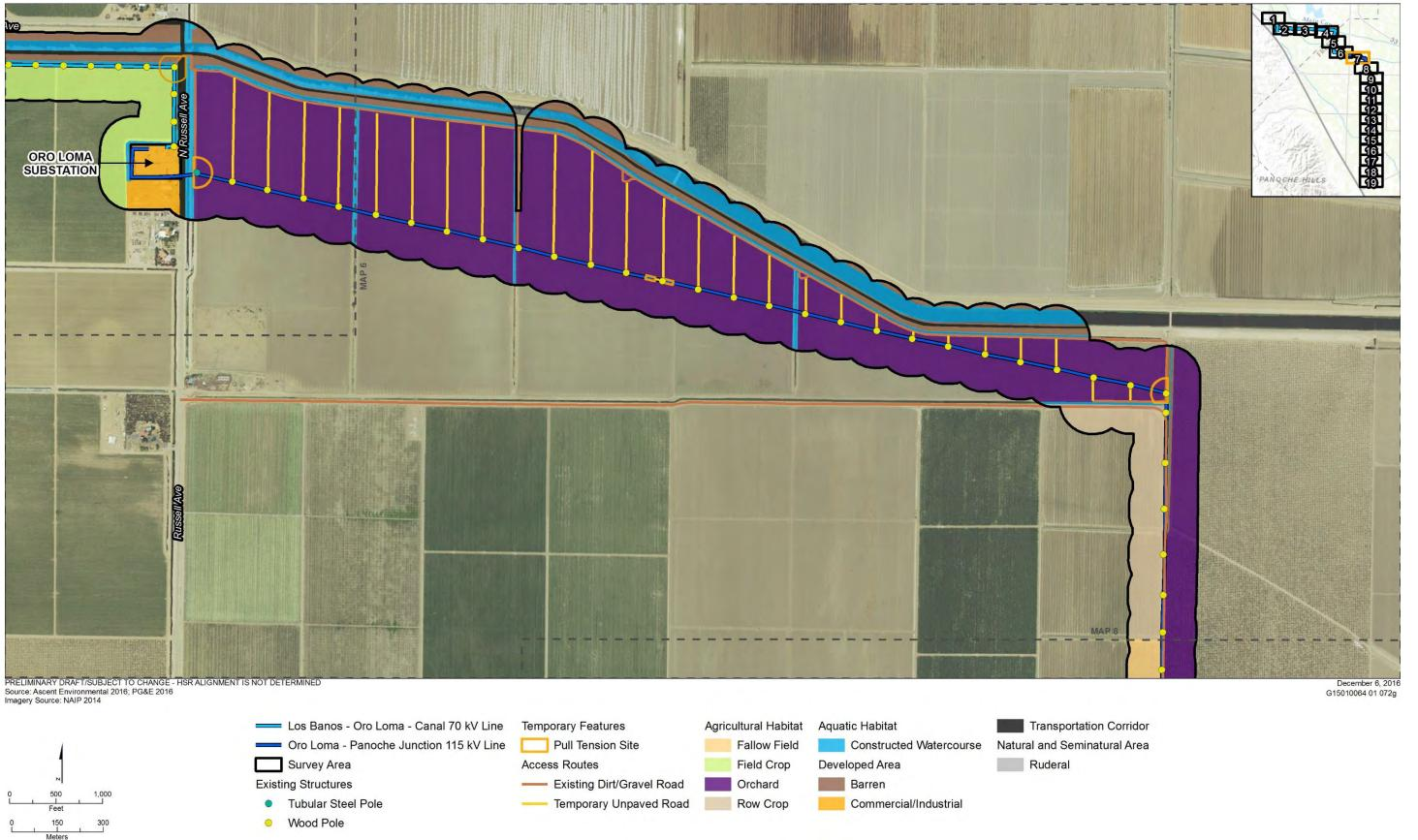




Merced to Fresno Section: Central Valley Wye Electrical Interconnection and Network Upgrades Figure 6 Site 6 – El Nido, Los Banos – Oro Loma – Canal 70 kV Power Line Land Cover

California High-Speed Rail Authority Electrical Interconnections and Network Upgrades: Sites 6 and 7  $\,$ 

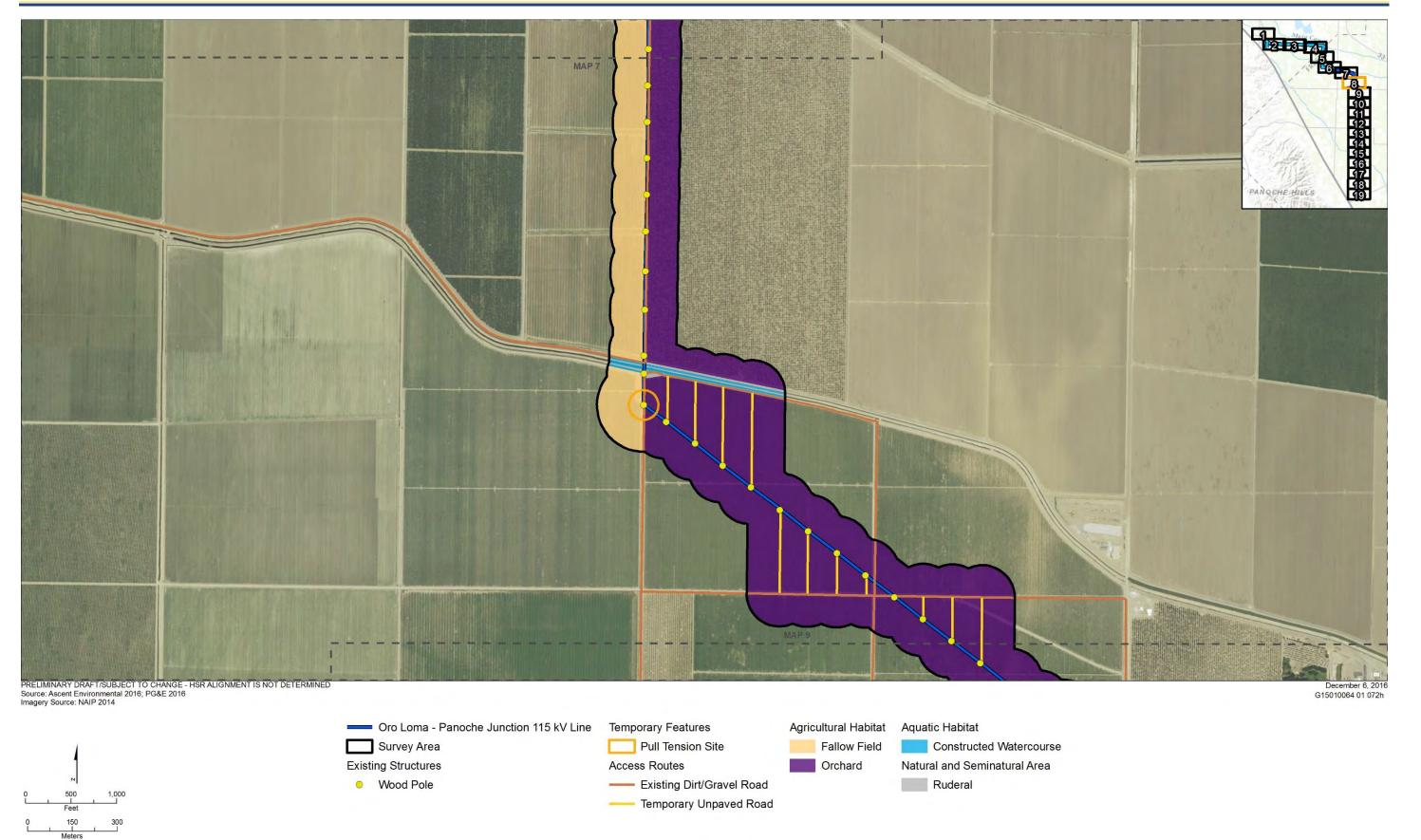




Merced to Fresno Section: Central Valley Wye Electrical Interconnection and Network Upgrades Figure 7 Site 6 – El Nido, Oro Loma – Panoche Junction 115 kV Power Line Land Cover

California High-Speed Rail Authority Electrical Interconnections and Network Upgrades: Sites 6 and 7





Merced to Fresno Section: Central Valley Wye Electrical Interconnection and Network Upgrades Figure 8 Site 6 – El Nido, Oro Loma – Panoche Junction 115 kV Power Line Land Cover

California High-Speed Rail Authority Electrical Interconnections and Network Upgrades: Sites 6 and 7





Merced to Fresno Section: Central Valley Wye Electrical Interconnection and Network Upgrades Figure 9 Site 6 – El Nido, Oro Loma – Panoche Junction 115 kV Power Line Land Cover

California High-Speed Rail Authority Electrical Interconnections and Network Upgrades: Sites 6 and 7





Merced to Fresno Section: Central Valley Wye Electrical Interconnection and Network Upgrades Figure 10 Site 6 – El Nido, Oro Loma – Panoche Junction 115 kV Power Line Land Cover





Merced to Fresno Section: Central Valley Wye Electrical Interconnection and Network Upgrades Figure 11 Site 6 – El Nido, Oro Loma – Panoche Junction 115 kV Power Line Land Cover

California High-Speed Rail Authority Electrical Interconnections and Network Upgrades: Sites 6 and 7






Merced to Fresno Section: Central Valley Wye Electrical Interconnection and Network Upgrades Figure 12 Site 6 – El Nido, Oro Loma – Panoche Junction 115 kV Power Line Land Cover

California High-Speed Rail Authority Electrical Interconnections and Network Upgrades: Sites 6 and 7






Merced to Fresno Section: Central Valley Wye Electrical Interconnection and Network Upgrades Figure 13 Site 6 – El Nido, Oro Loma – Panoche Junction 115 kV Power Line Land Cover

 ${\color{red}{\bf California\ High-Speed\ Rail\ Authority\ Electrical\ Interconnections\ and\ Network\ Upgrades:\ Sites\ 6\ and\ 7}$ 

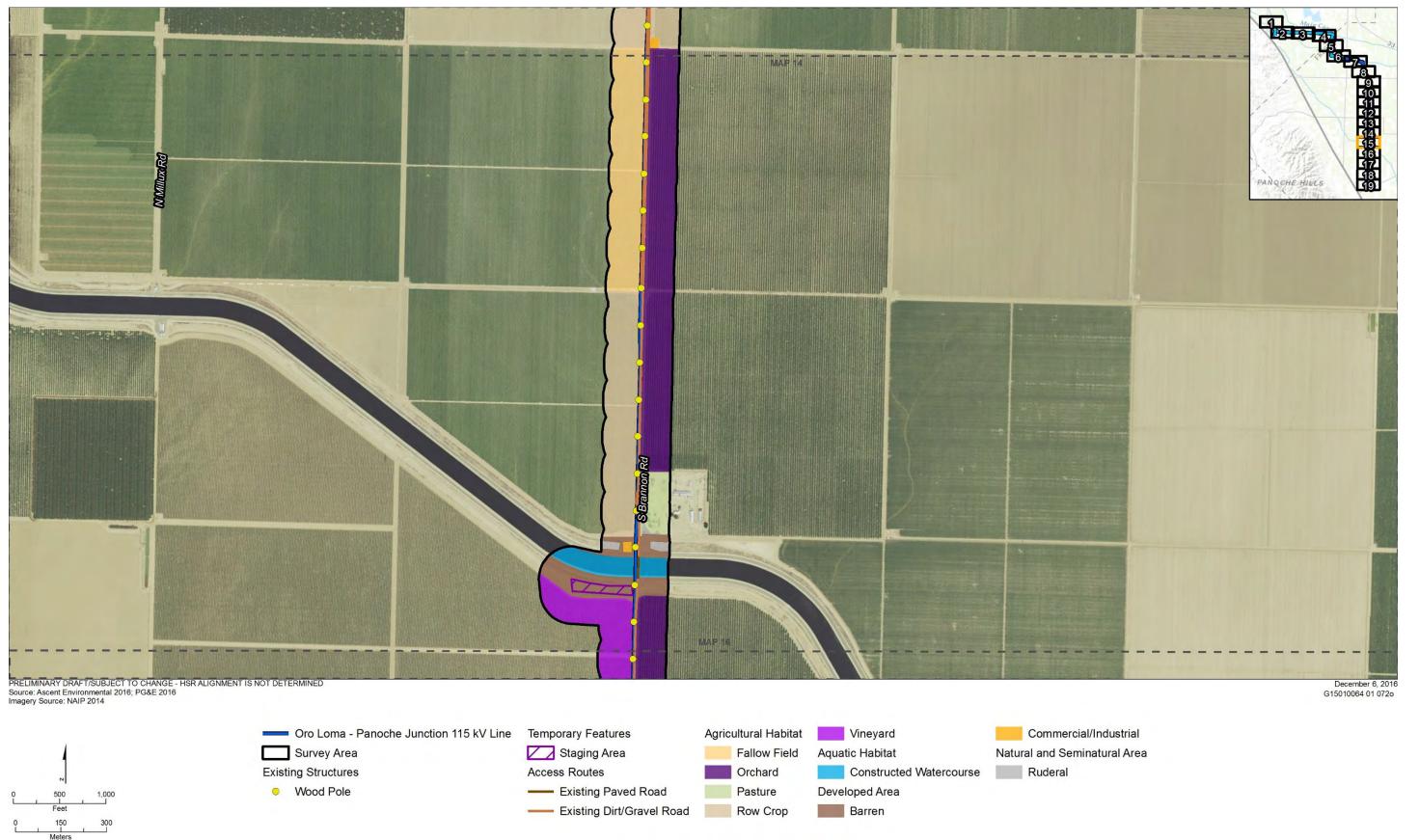




Merced to Fresno Section: Central Valley Wye Electrical Interconnection and Network Upgrades Figure 14 Site 6 – El Nido, Oro Loma – Panoche Junction 115 kV Power Line Land Cover

California High-Speed Rail Authority Electrical Interconnections and Network Upgrades: Sites 6 and 7





Merced to Fresno Section: Central Valley Wye Electrical Interconnection and Network Upgrades Figure 15 Site 6 – El Nido, Oro Loma – Panoche Junction 115 kV Power Line Land Cover

 ${\color{red}{\bf California\ High-Speed\ Rail\ Authority\ Electrical\ Interconnections\ and\ Network\ Upgrades:\ Sites\ 6\ and\ 7}$ 





Merced to Fresno Section: Central Valley Wye Electrical Interconnection and Network Upgrades Figure 16 Site 6 – El Nido, Oro Loma – Panoche Junction 115 kV Power Line Land Cover

 ${\color{red}{\bf California\ High-Speed\ Rail\ Authority\ Electrical\ Interconnections\ and\ Network\ Upgrades:\ Sites\ 6\ and\ 7}$ 

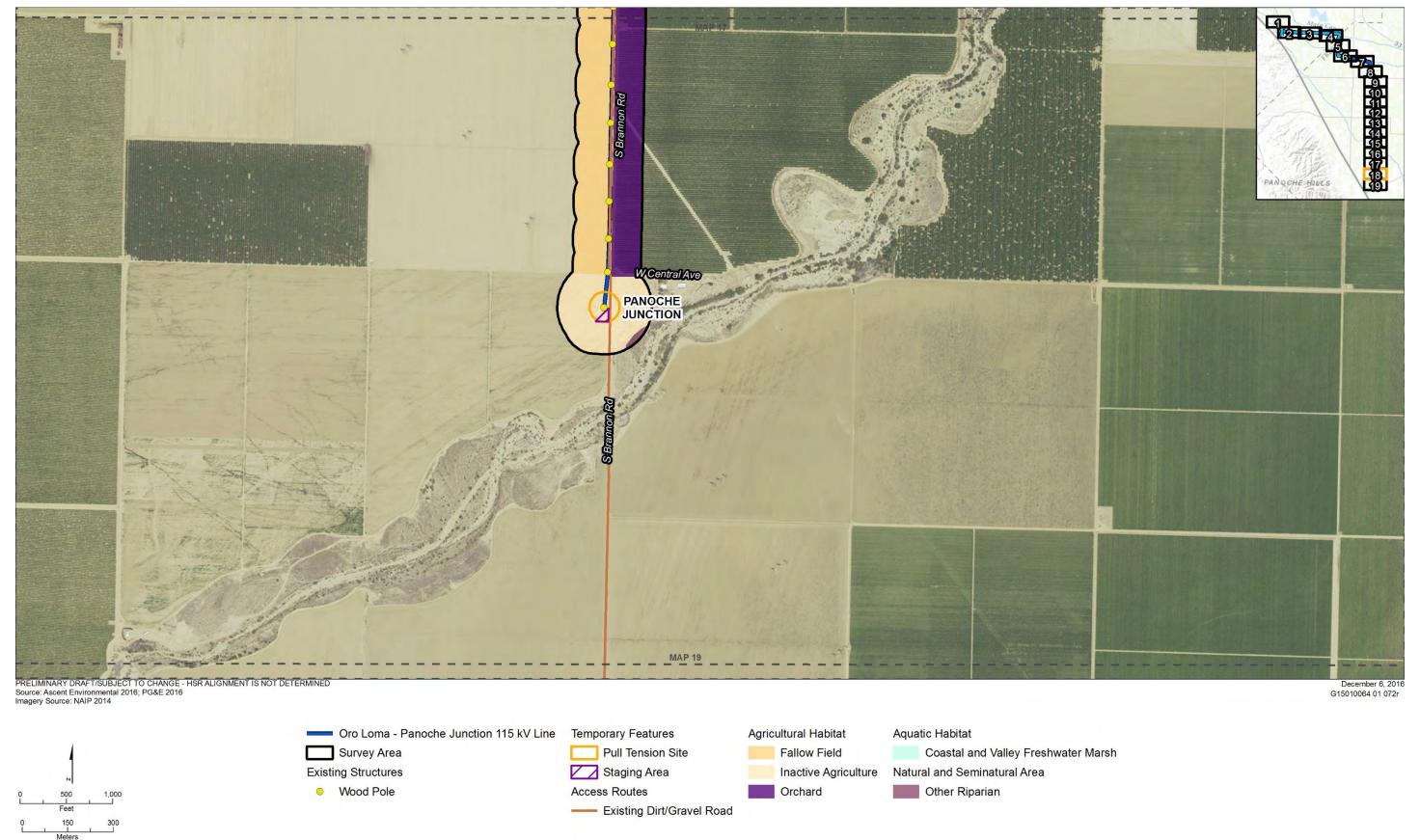




Merced to Fresno Section: Central Valley Wye Electrical Interconnection and Network Upgrades Figure 17 Site 6 – El Nido, Oro Loma – Panoche Junction 115 kV Power Line Land Cover


California High-Speed Rail Authority Electrical Interconnections and Network Upgrades: Sites 6 and 7






Merced to Fresno Section: Central Valley Wye Electrical Interconnection and Network Upgrades Figure 18 Site 6 – El Nido, Oro Loma – Panoche Junction 115 kV Power Line Land Cover





PRELIMINARY DRAFT/SUBJECT TO CHANGE - HSR ALIGNMENT IS NOT DETERMINED Source: Ascent Environmental 2016; PG&E 2016 Imagery Source: NAIP 2014

August 8, 2016 G15010064 01 072s



Existing Dirt/Gravel Road

Access Routes

Merced to Fresno Section: Central Valley Wye Electrical Interconnection and Network Upgrades Figure 19 Site 6 – El Nido, Oro Loma – Panoche Junction 115 kV Power Line Land Cover

California High-Speed Rail Authority Electrical Interconnections and Network Upgrades: Sites 6 and 7



This page intentionally left blank

California High-Speed Rail Authority Electrical Interconnections and Network Upgrades: Sites 6 and 7



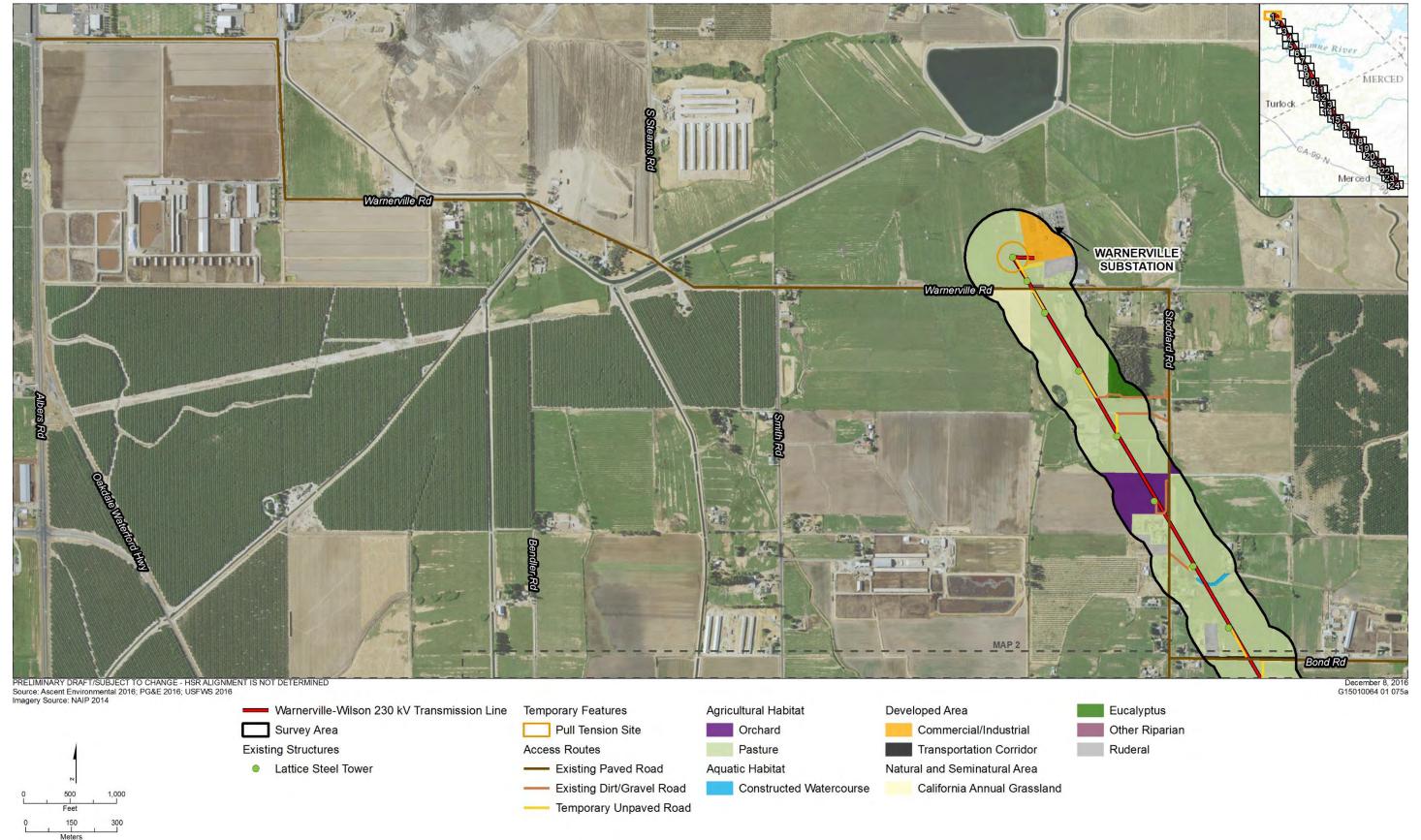
## SITE 7 – Le Grand Junction/Sandy Mush Road

Warnerville - Wilson 230 kV Transmission Line



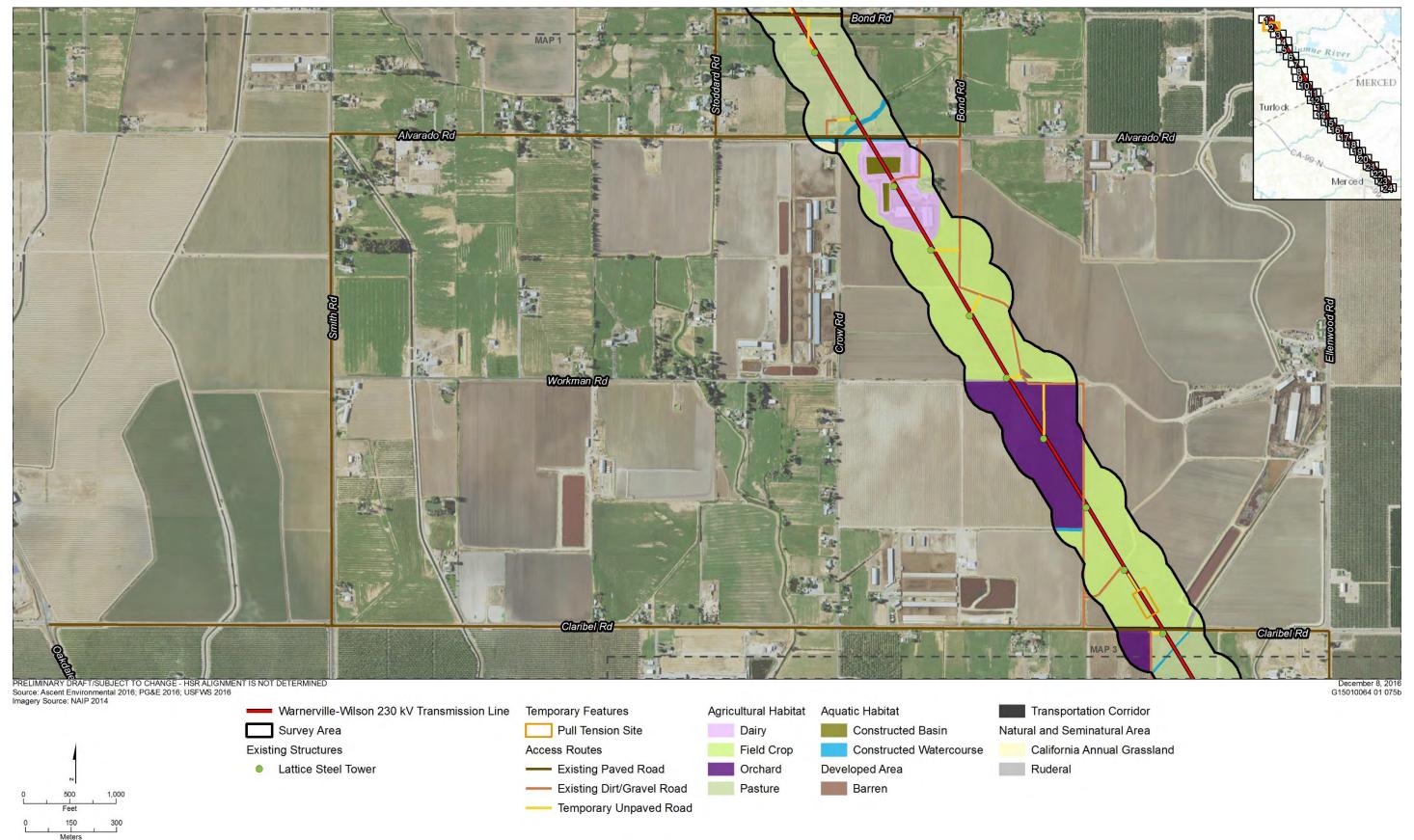
## This page intentionally left blank





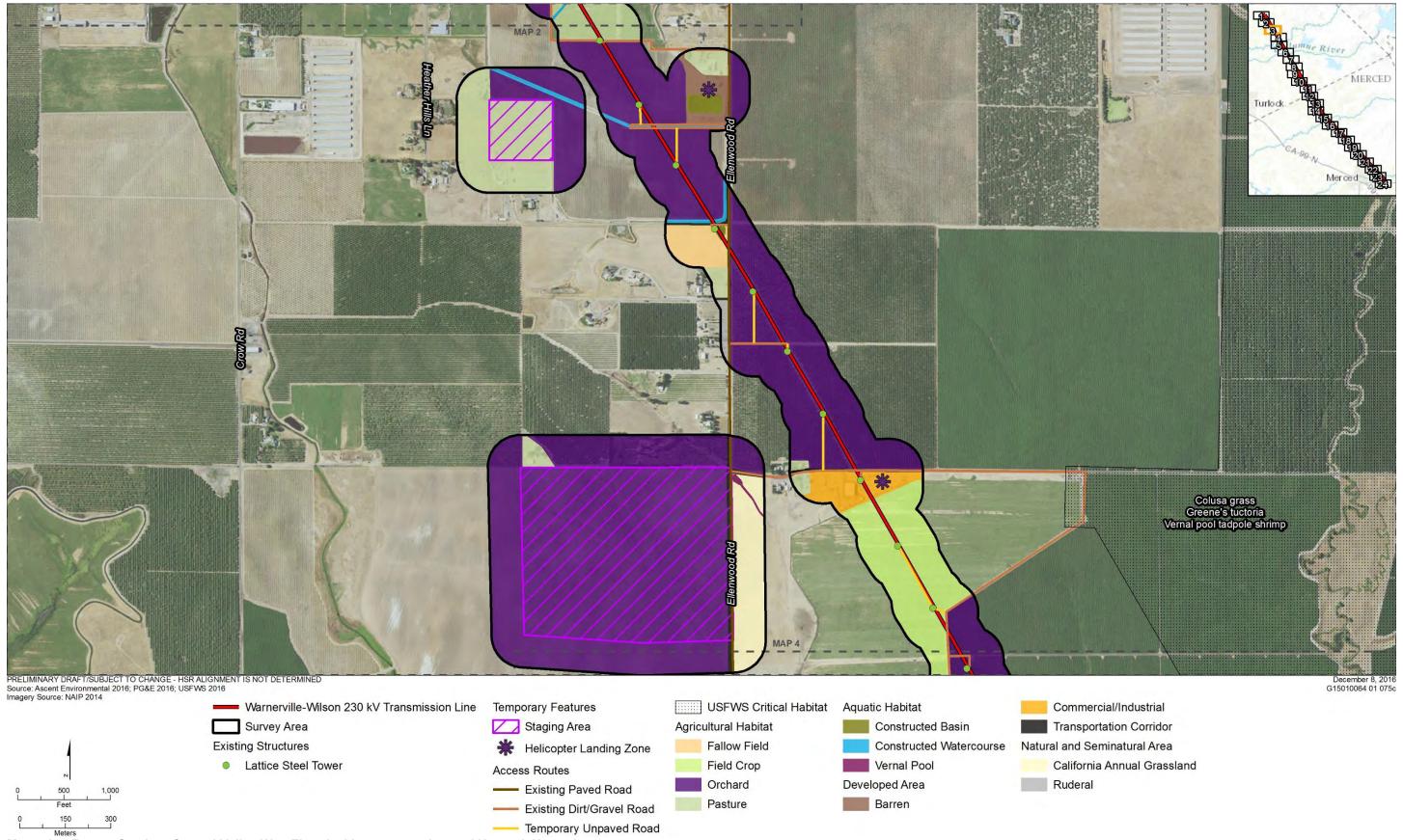
Merced to Fresno Section: Central Valley Wye Electrical Interconnection and Network Upgrades
Figure 1 Site 7 – Le Grand Junction/Sandy Mush Road, Warnerville – Wilson 230 kV Transmission Line Land Cover





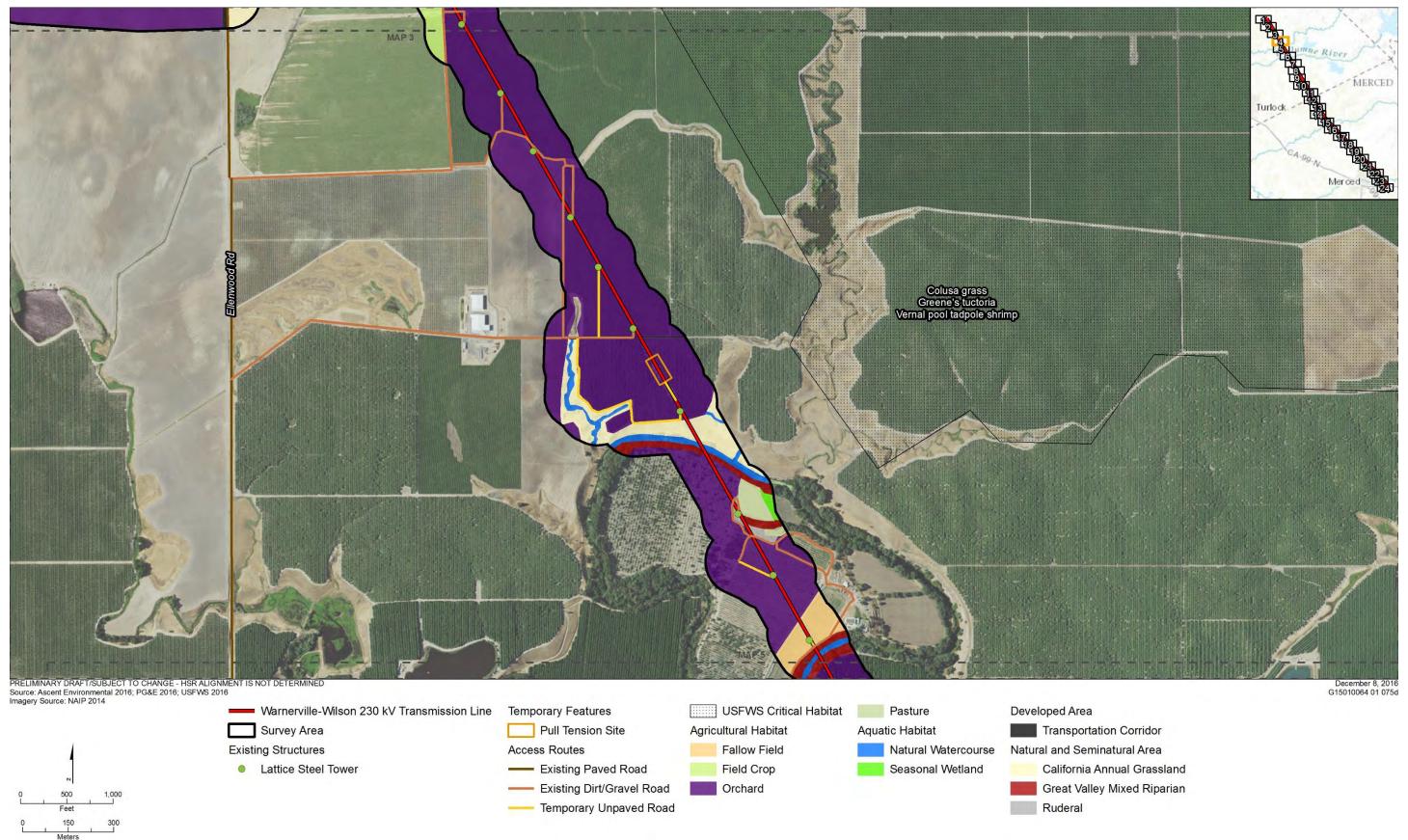
Merced to Fresno Section: Central Valley Wye Electrical Interconnection and Network Upgrades
Figure 2 Site 7 – Le Grand Junction/Sandy Mush Road, Warnerville – Wilson 230 kV Transmission Line Land Cover





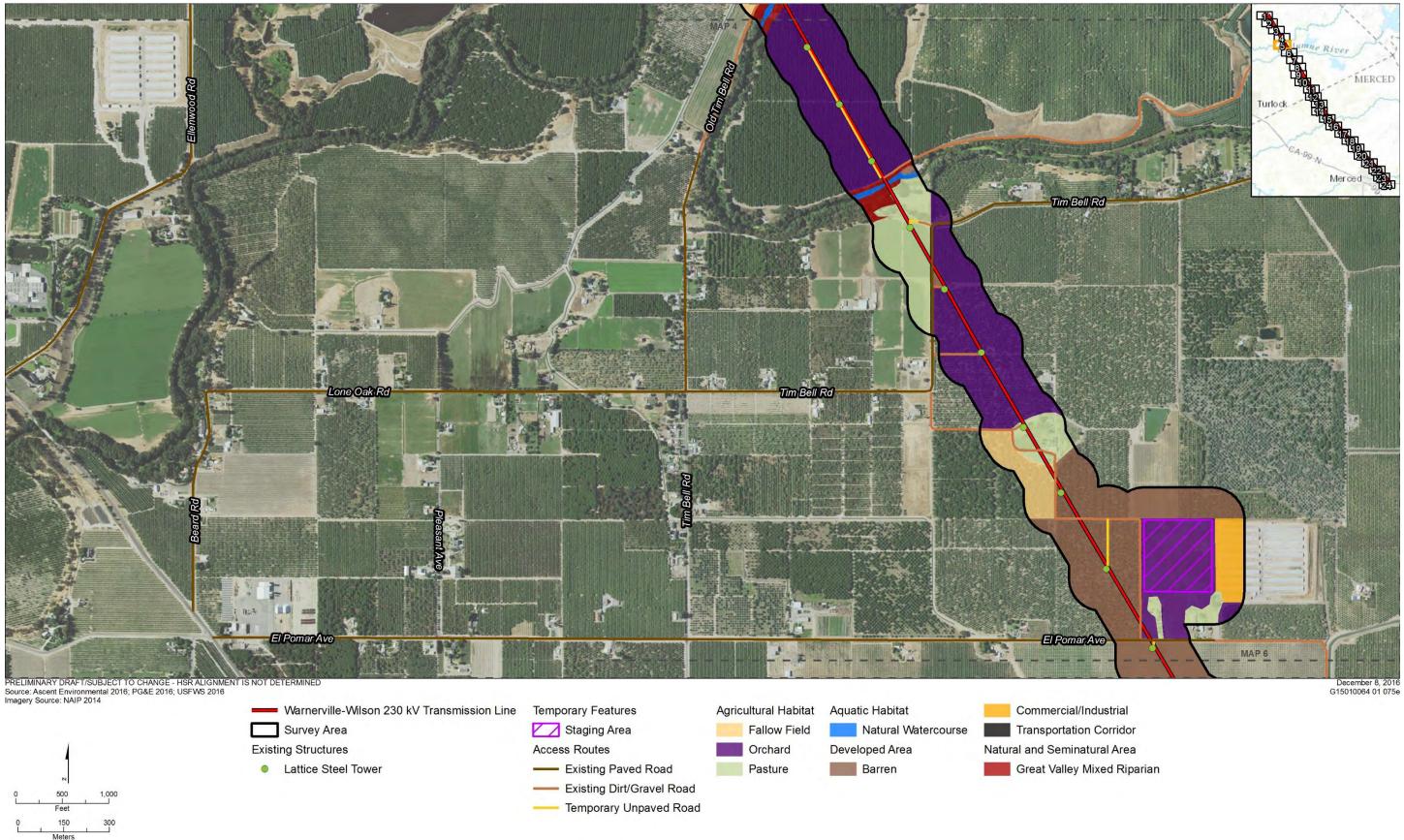
Merced to Fresno Section: Central Valley Wye Electrical Interconnection and Network Upgrades
Figure 3 Site 7 – Le Grand Junction/Sandy Mush Road, Warnerville – Wilson 230 kV Transmission Line Land Cover





Merced to Fresno Section: Central Valley Wye Electrical Interconnection and Network Upgrades
Figure 4 Site 7 – Le Grand Junction/Sandy Mush Road, Warnerville – Wilson 230 kV Transmission Line Land Cover

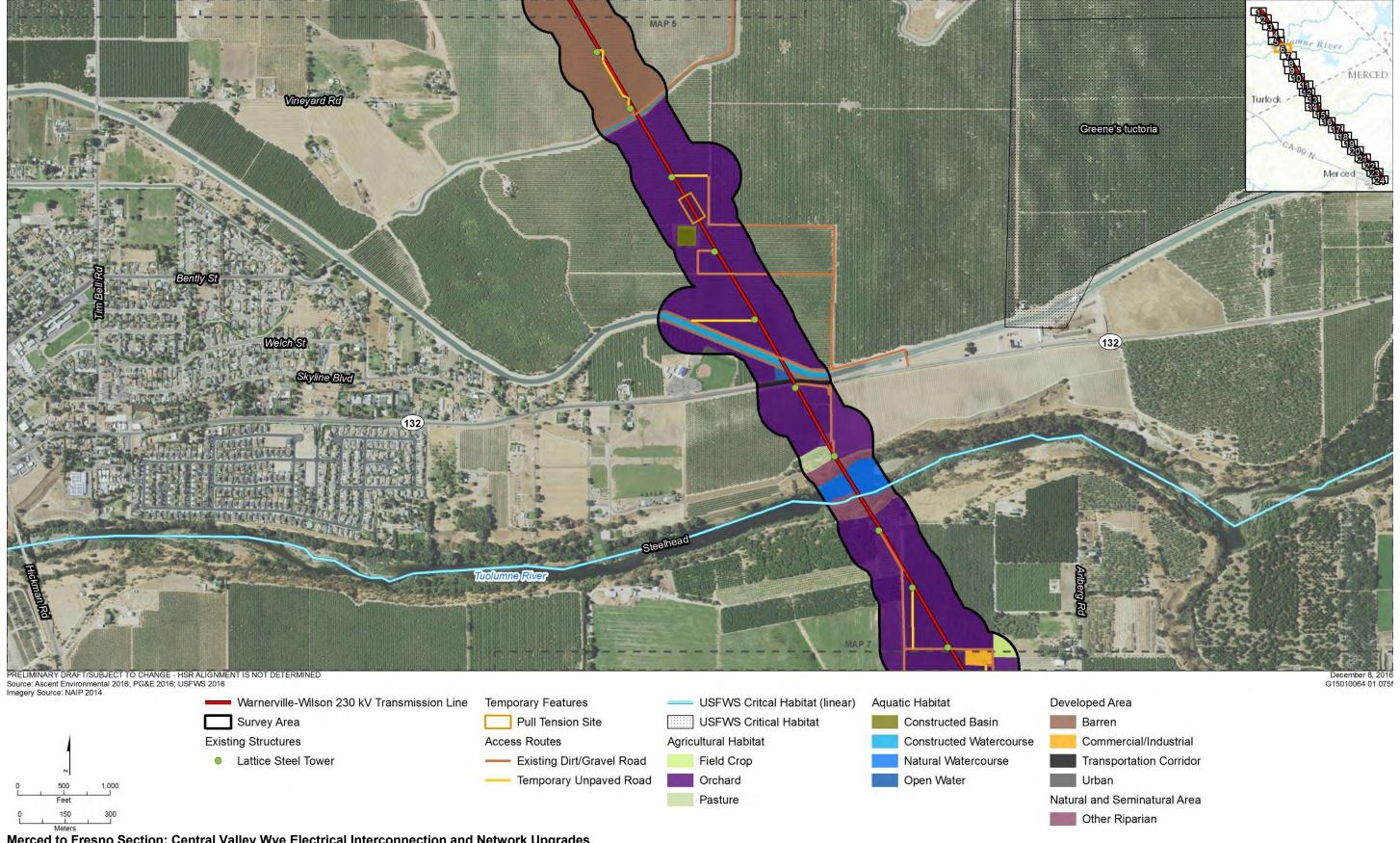




Merced to Fresno Section: Central Valley Wye Electrical Interconnection and Network Upgrades
Figure 5 Site 7 – Le Grand Junction/Sandy Mush Road, Warnerville – Wilson 230 kV Transmission Line Land Cover

California High-Speed Rail Authority Electrical Interconnections and Network Upgrades: Sites 6 and 7

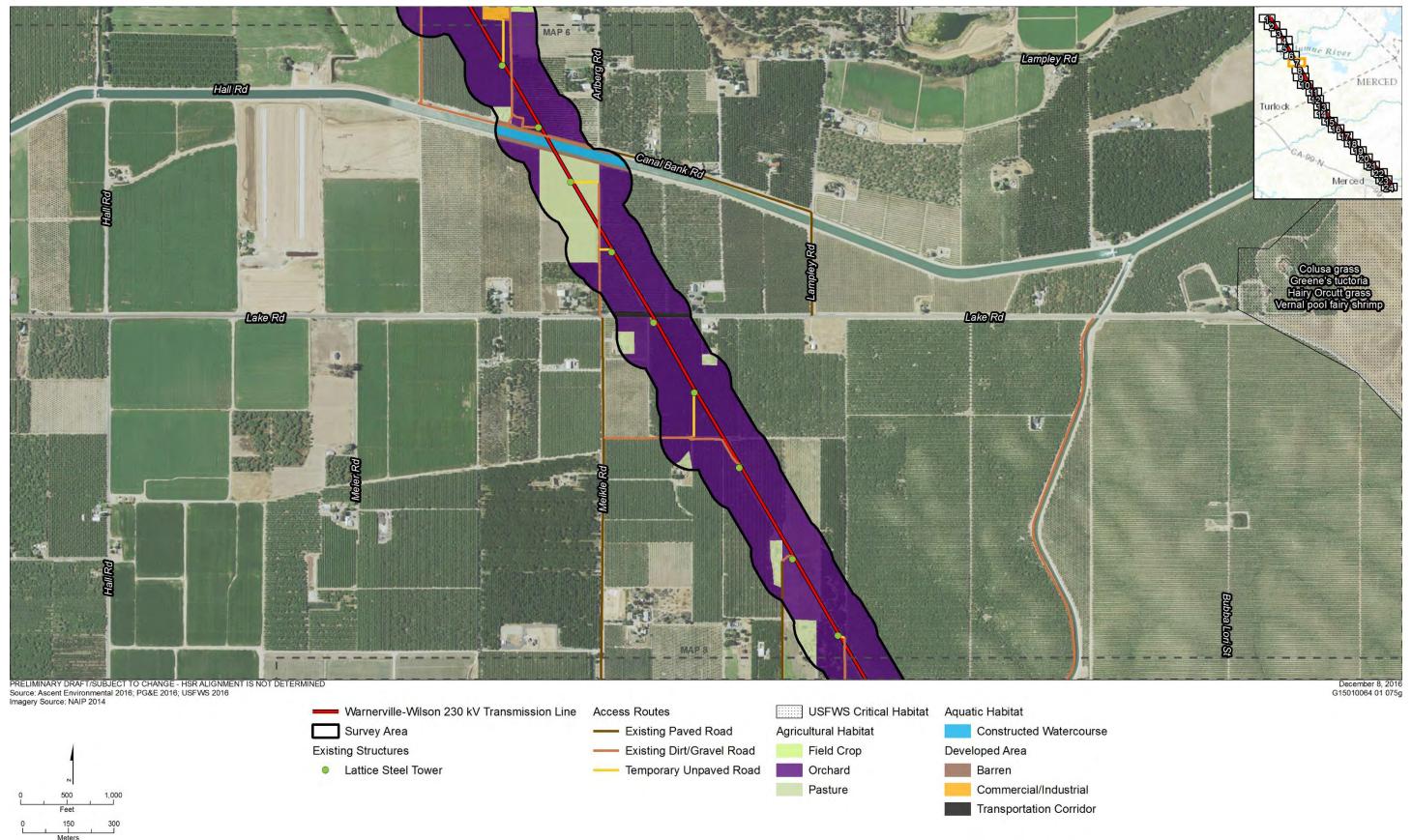




Merced to Fresno Section: Central Valley Wye Electrical Interconnection and Network Upgrades
Figure 6 Site 7 – Le Grand Junction/Sandy Mush Road, Warnerville – Wilson 230 kV Transmission Line Land Cover

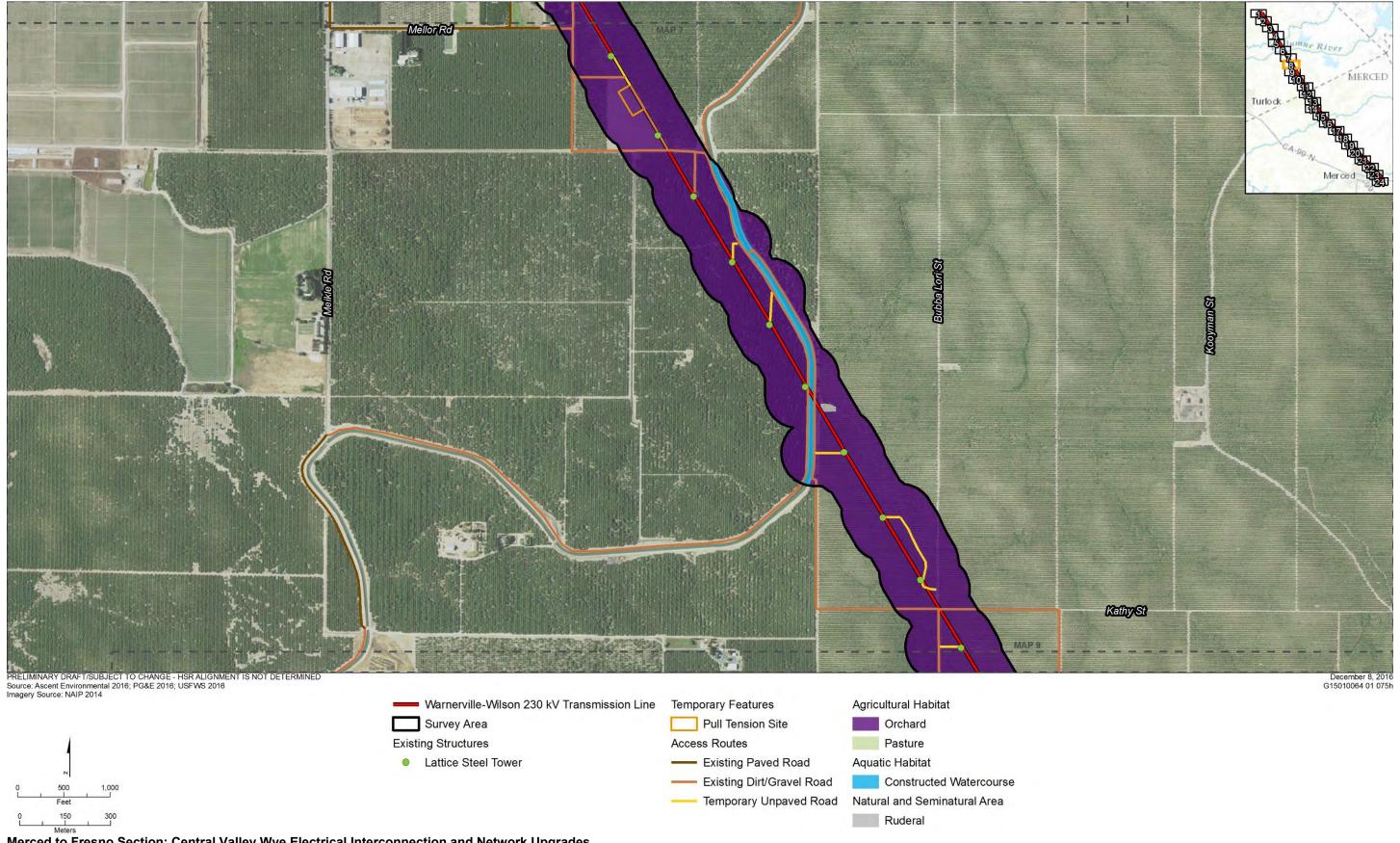
California High-Speed Rail Authority Electrical Interconnections and Network Upgrades: Sites 6 and 7





Merced to Fresno Section: Central Valley Wye Electrical Interconnection and Network Upgrades
Figure 7 Site 7 – Le Grand Junction/Sandy Mush Road, Warnerville – Wilson 230 kV Transmission Line Land Cover

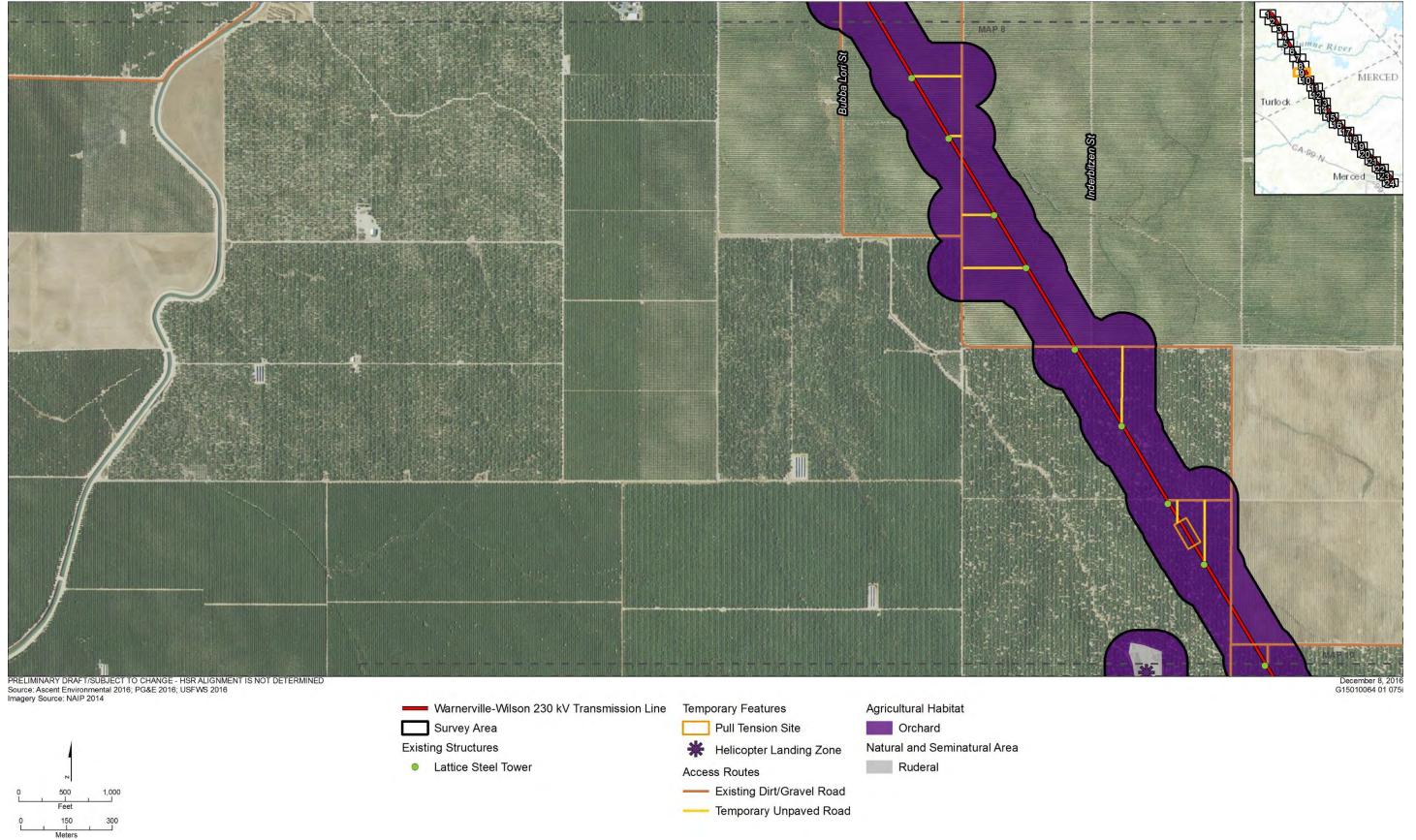




Merced to Fresno Section: Central Valley Wye Electrical Interconnection and Network Upgrades
Figure 8 Site 7 – Le Grand Junction/Sandy Mush Road, Warnerville – Wilson 230 kV Transmission Line Land Cover

 ${\color{red}{\bf California\ High-Speed\ Rail\ Authority\ Electrical\ Interconnections\ and\ Network\ Upgrades:\ Sites\ 6\ and\ 7}$ 

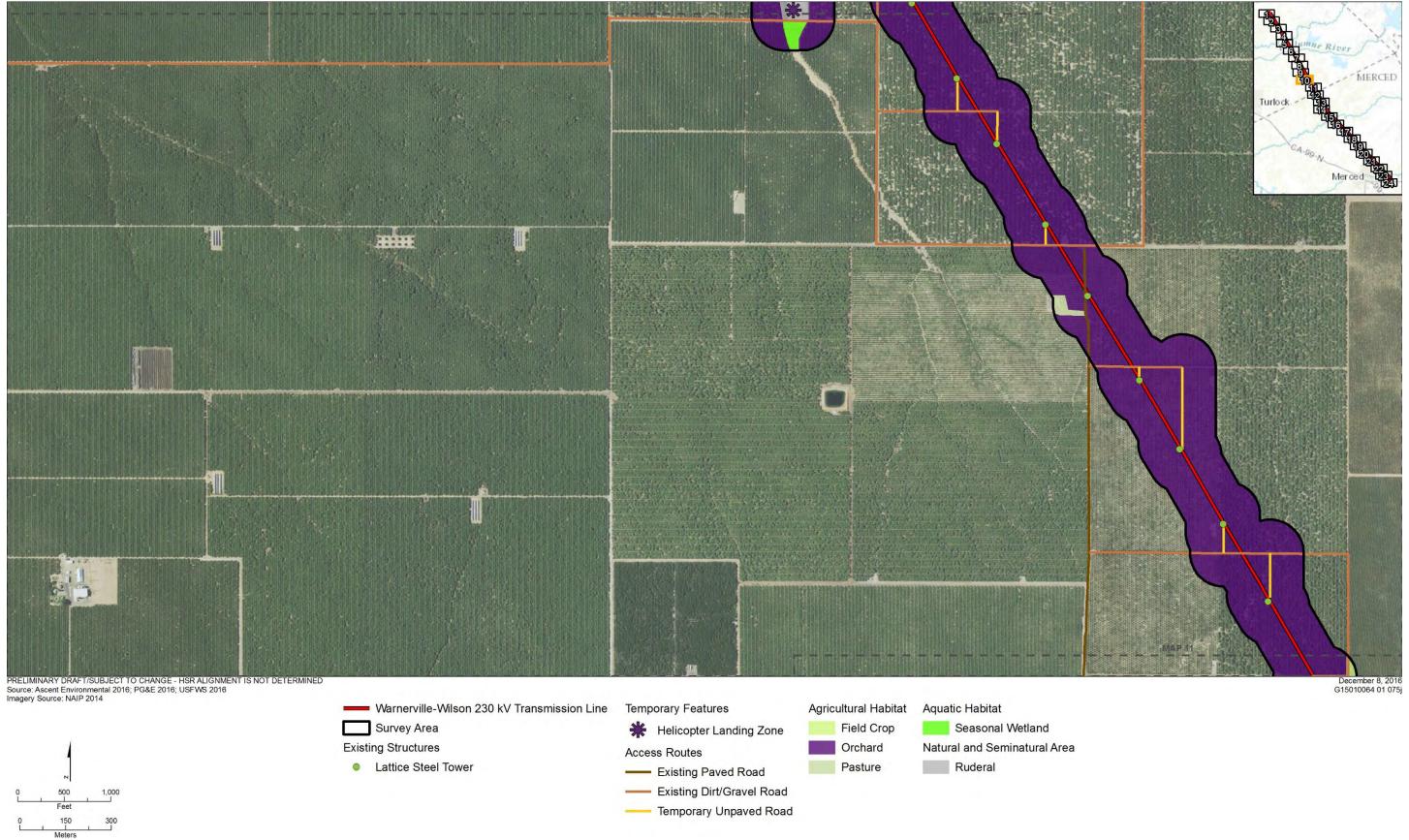




Merced to Fresno Section: Central Valley Wye Electrical Interconnection and Network Upgrades
Figure 9 Site 7 – Le Grand Junction/Sandy Mush Road, Warnerville – Wilson 230 kV Transmission Line Land Cover

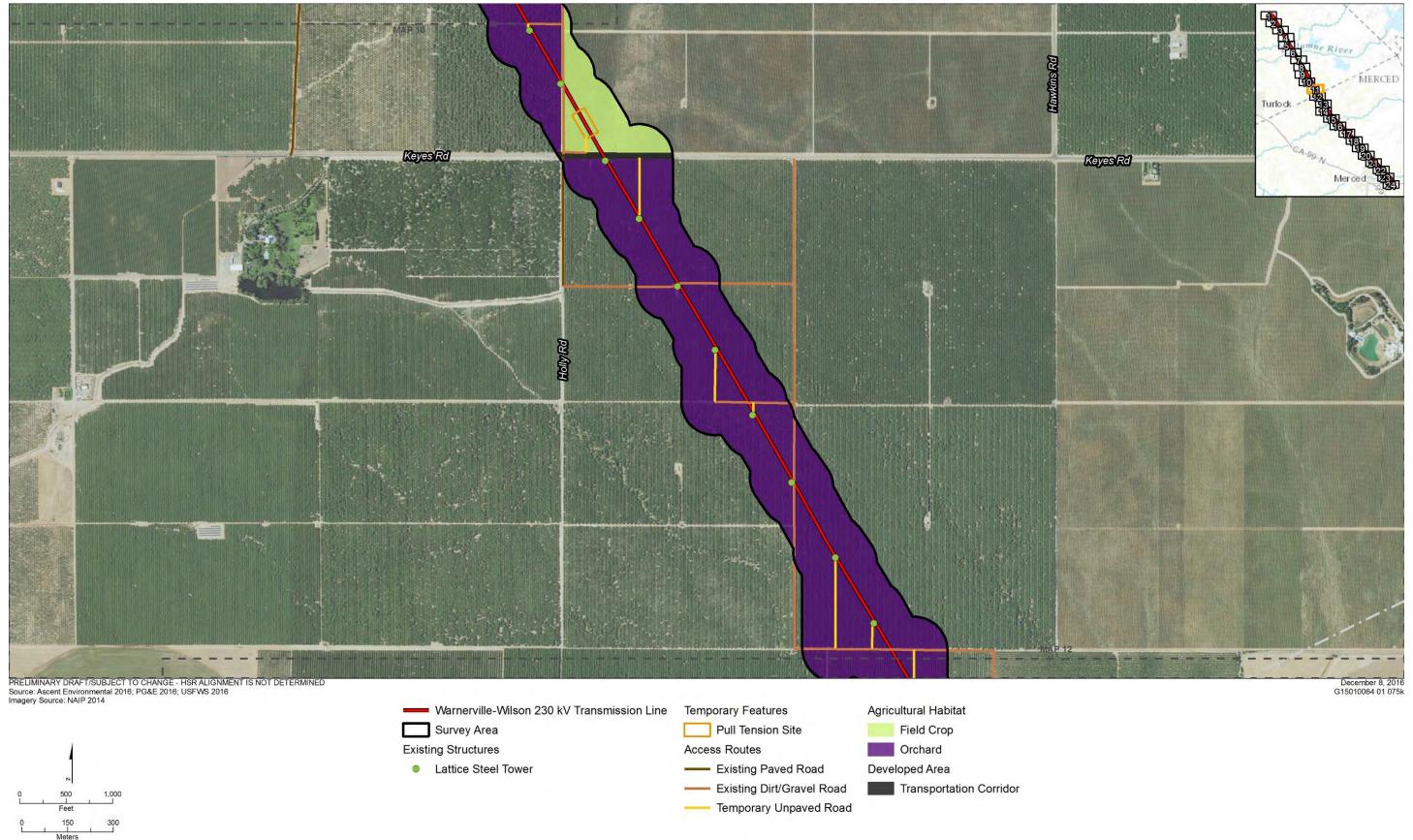
 ${\color{red}{\bf California\ High-Speed\ Rail\ Authority\ Electrical\ Interconnections\ and\ Network\ Upgrades:\ Sites\ 6\ and\ 7}$ 





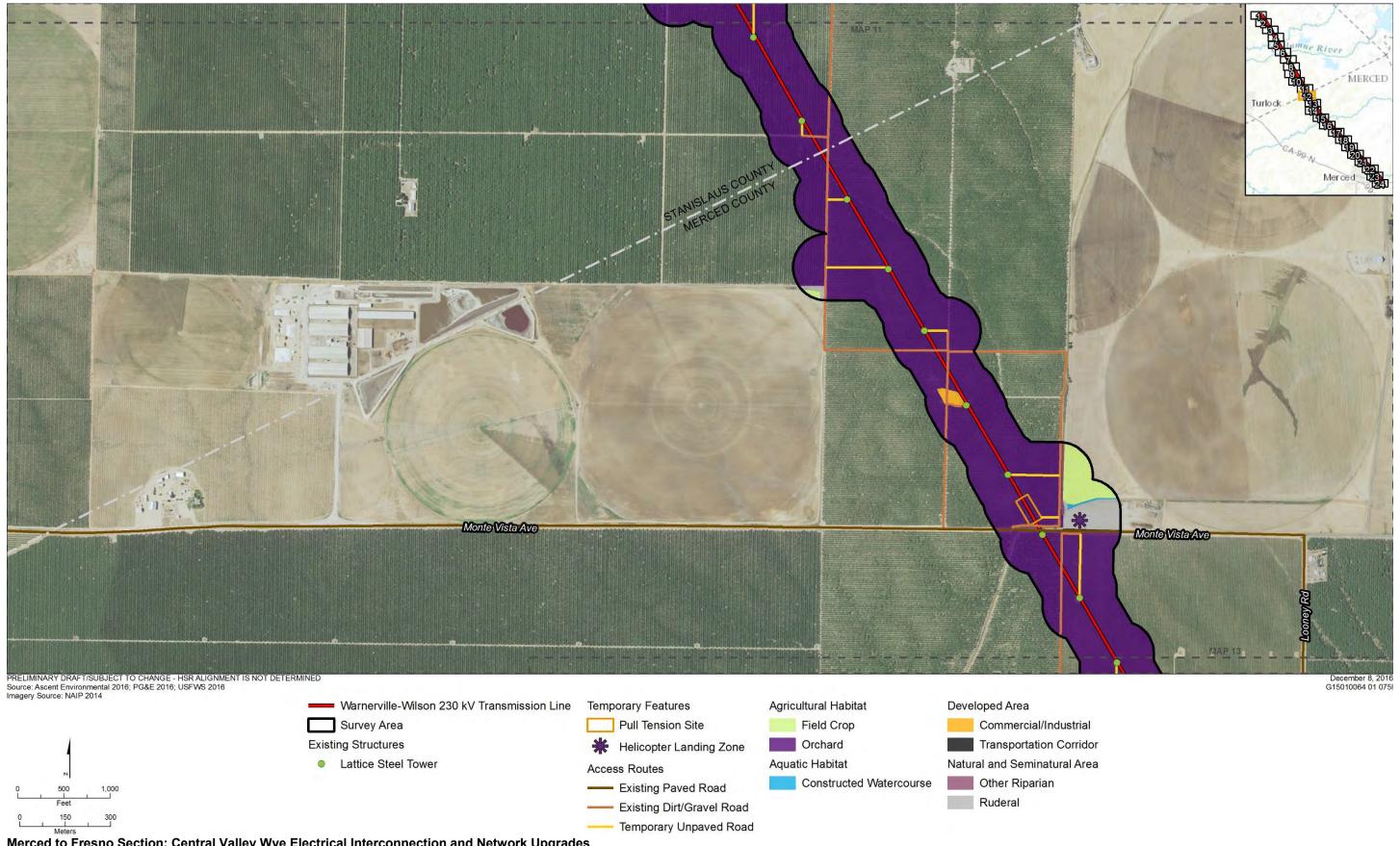
Merced to Fresno Section: Central Valley Wye Electrical Interconnection and Network Upgrades
Figure 10 Site 7 – Le Grand Junction/Sandy Mush Road, Warnerville – Wilson 230 kV Transmission Line Land Cover





Merced to Fresno Section: Central Valley Wye Electrical Interconnection and Network Upgrades
Figure 11 Site 7 – Le Grand Junction/Sandy Mush Road, Warnerville – Wilson 230 kV Transmission Line Land Cover

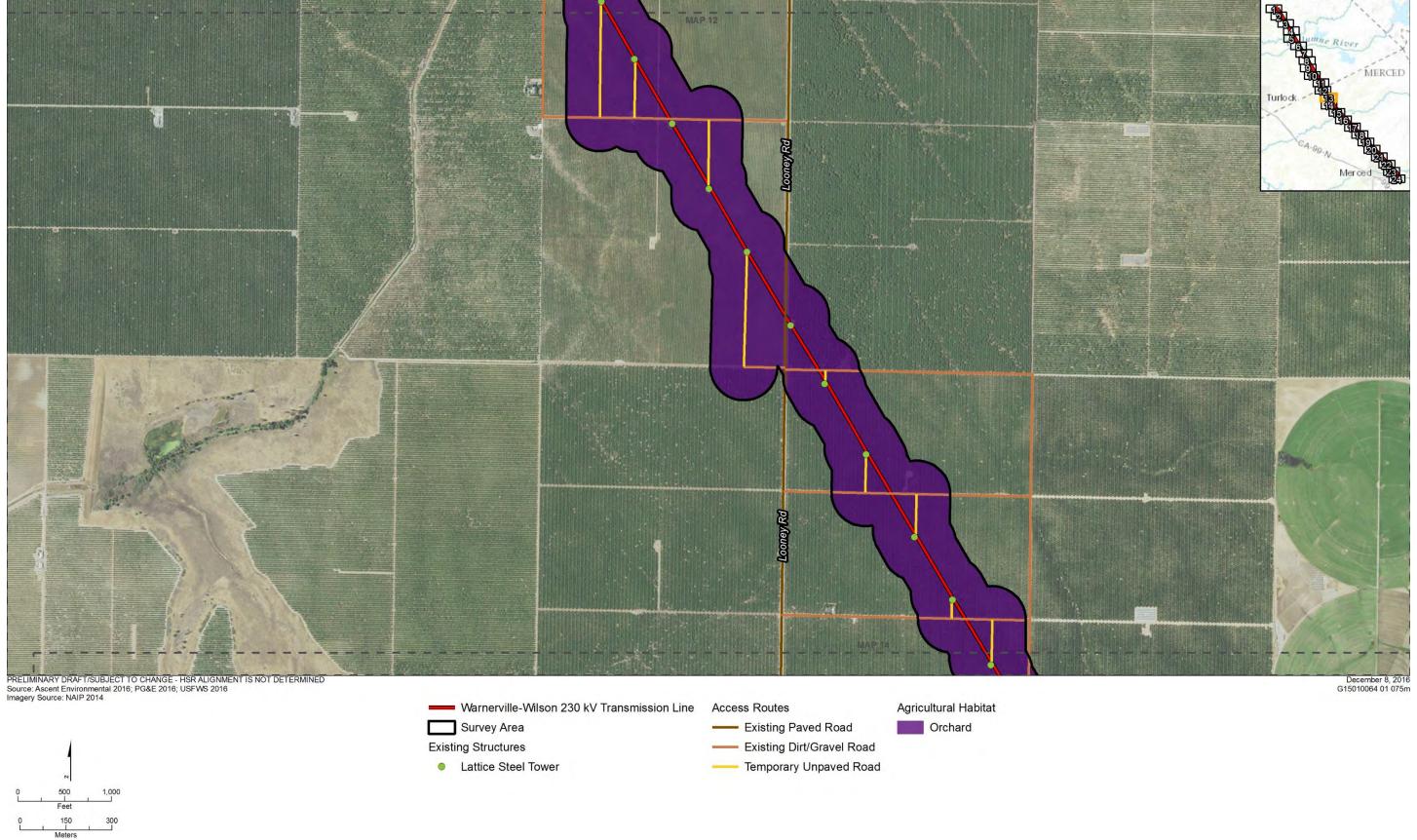




Merced to Fresno Section: Central Valley Wye Electrical Interconnection and Network Upgrades
Figure 12 Site 7 – Le Grand Junction/Sandy Mush Road, Warnerville – Wilson 230 kV Transmission Line Land Cover

 ${\color{red}{\bf California\ High-Speed\ Rail\ Authority\ Electrical\ Interconnections\ and\ Network\ Upgrades:\ Sites\ 6\ and\ 7}$ 

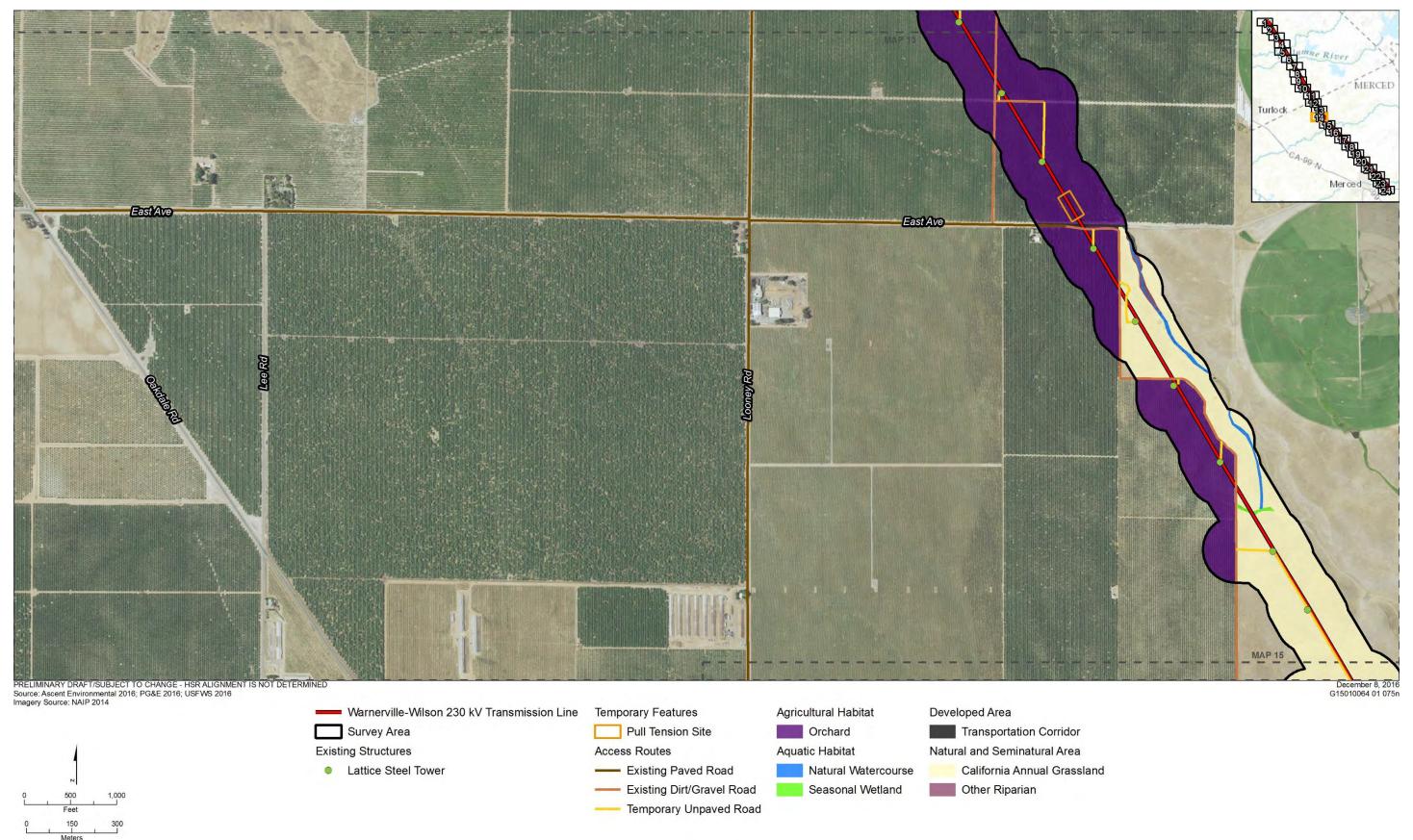




Merced to Fresno Section: Central Valley Wye Electrical Interconnection and Network Upgrades
Figure 13 Site 7 – Le Grand Junction/Sandy Mush Road, Warnerville – Wilson 230 kV Transmission Line Land Cover

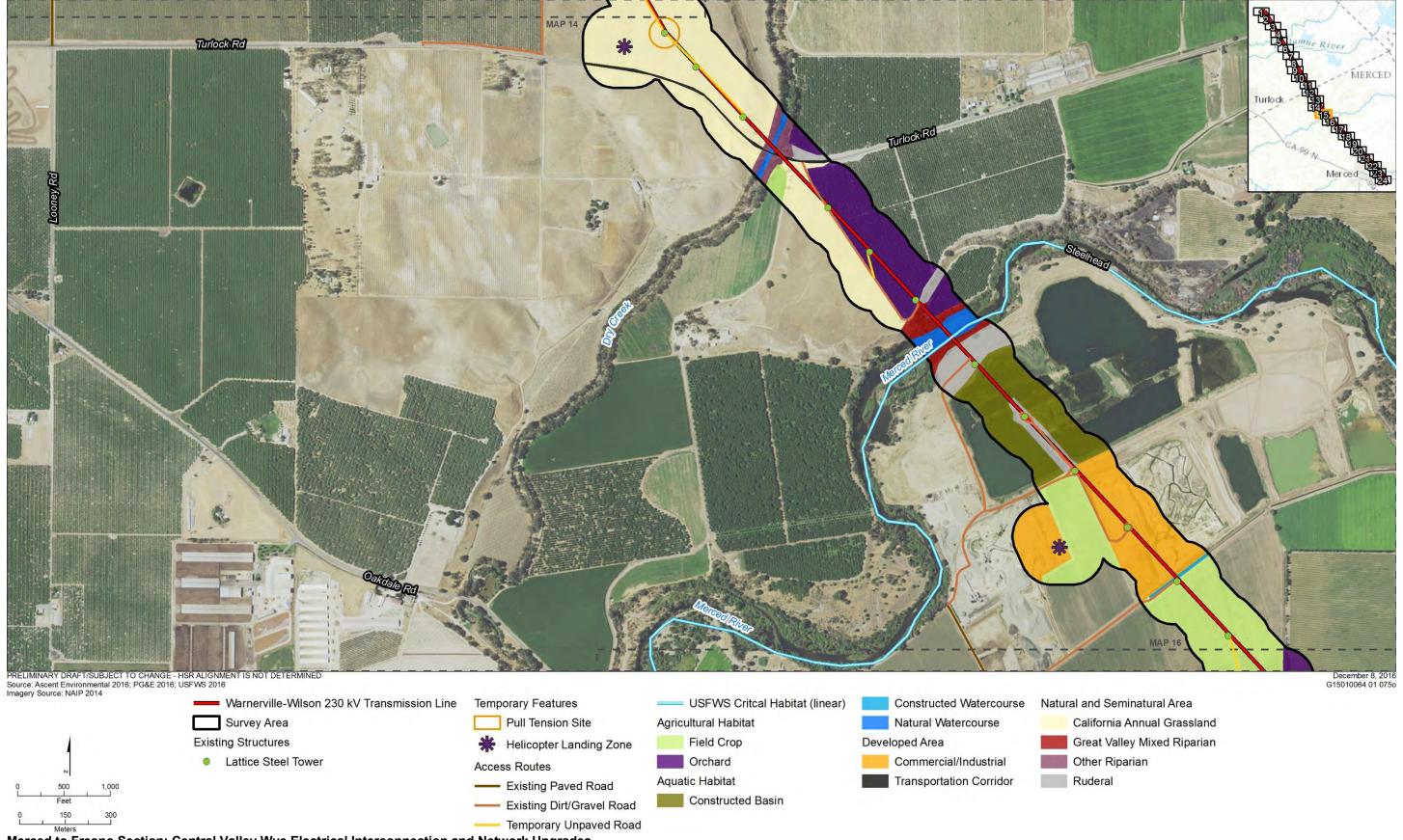
 ${\color{red}{\bf California\ High-Speed\ Rail\ Authority\ Electrical\ Interconnections\ and\ Network\ Upgrades:\ Sites\ 6\ and\ 7}$ 





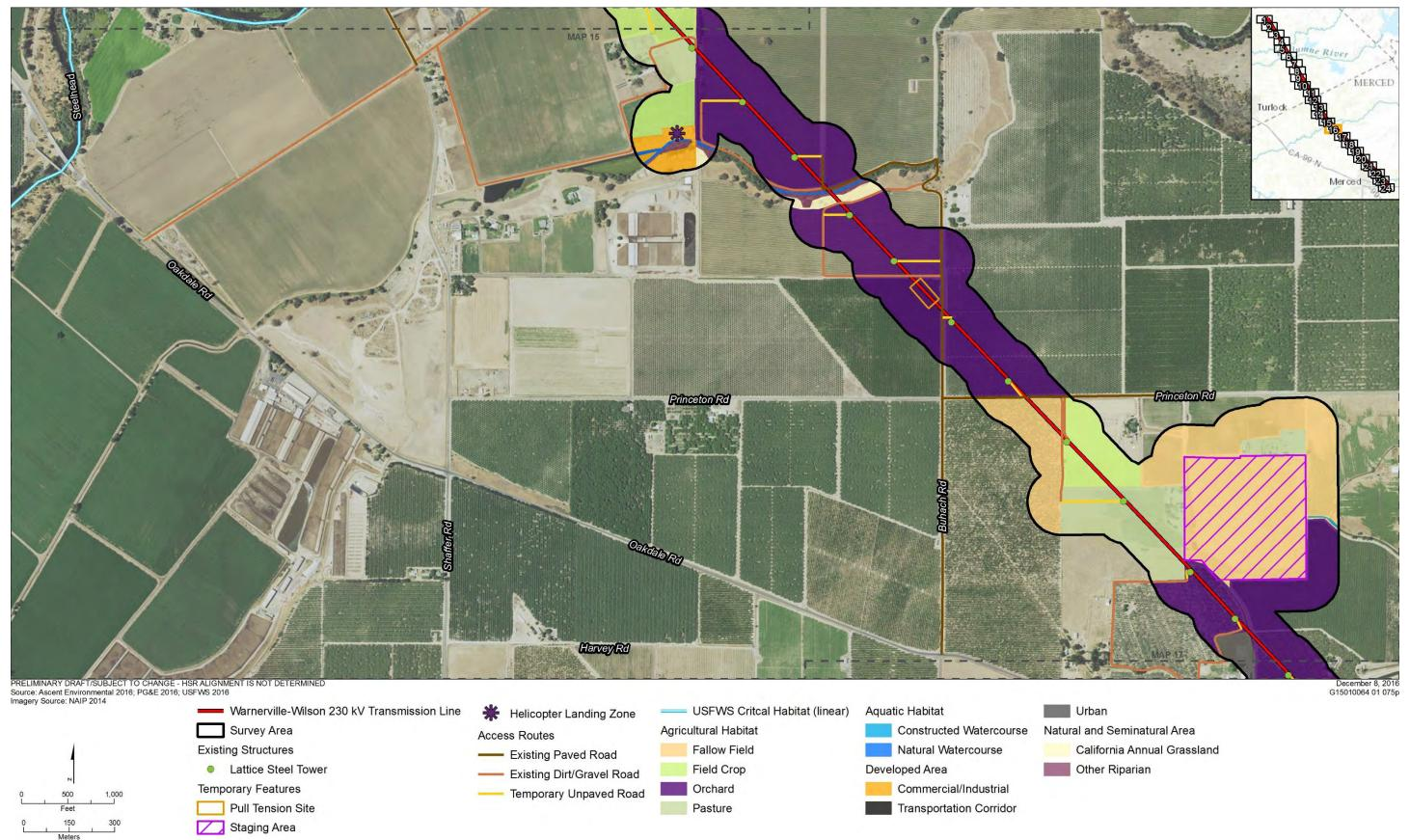
Merced to Fresno Section: Central Valley Wye Electrical Interconnection and Network Upgrades
Figure 14 Site 7 – Le Grand Junction/Sandy Mush Road, Warnerville – Wilson 230 kV Transmission Line Land Cover





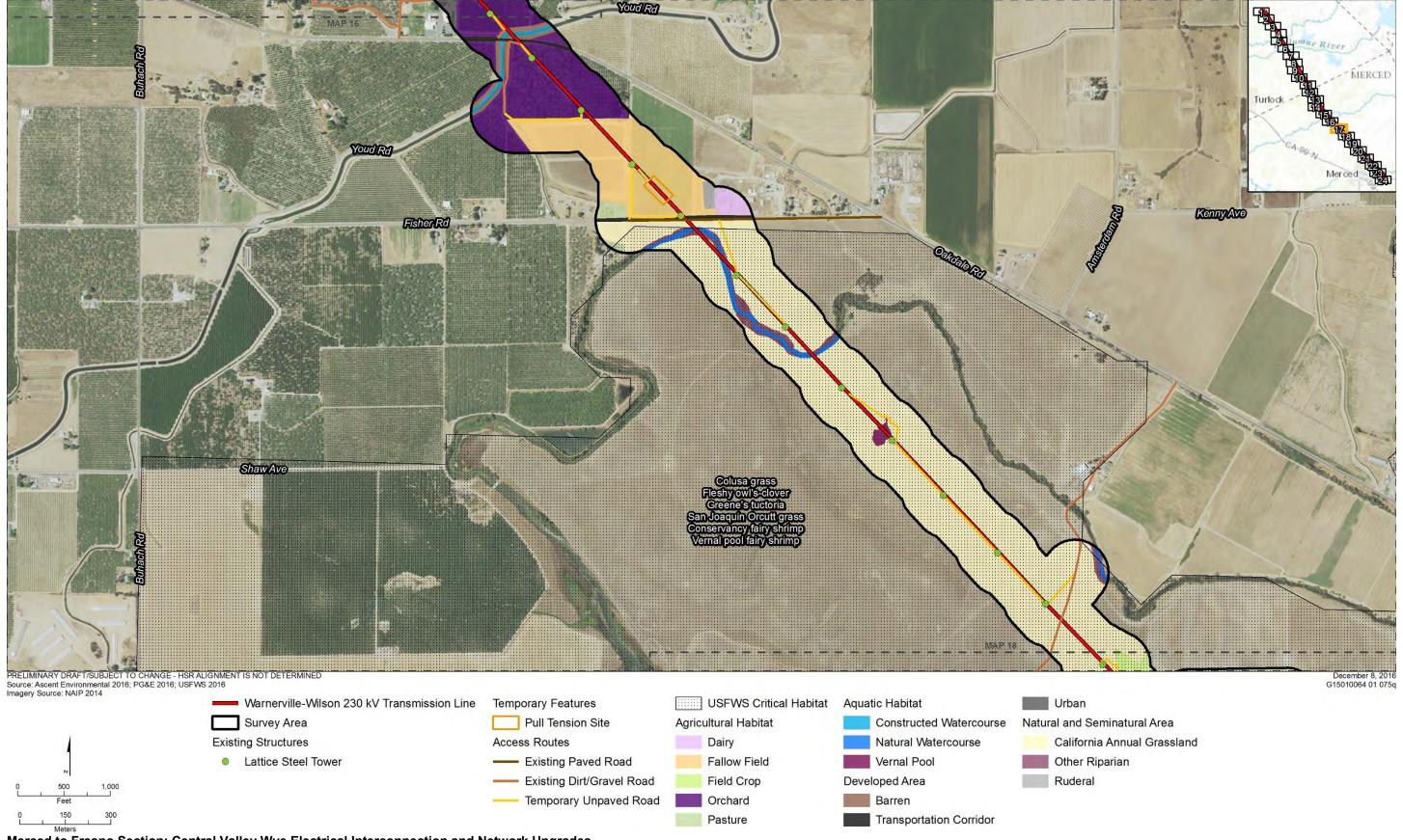
Merced to Fresno Section: Central Valley Wye Electrical Interconnection and Network Upgrades
Figure 15 Site 7 – Le Grand Junction/Sandy Mush Road, Warnerville – Wilson 230 kV Transmission Line Land Cover





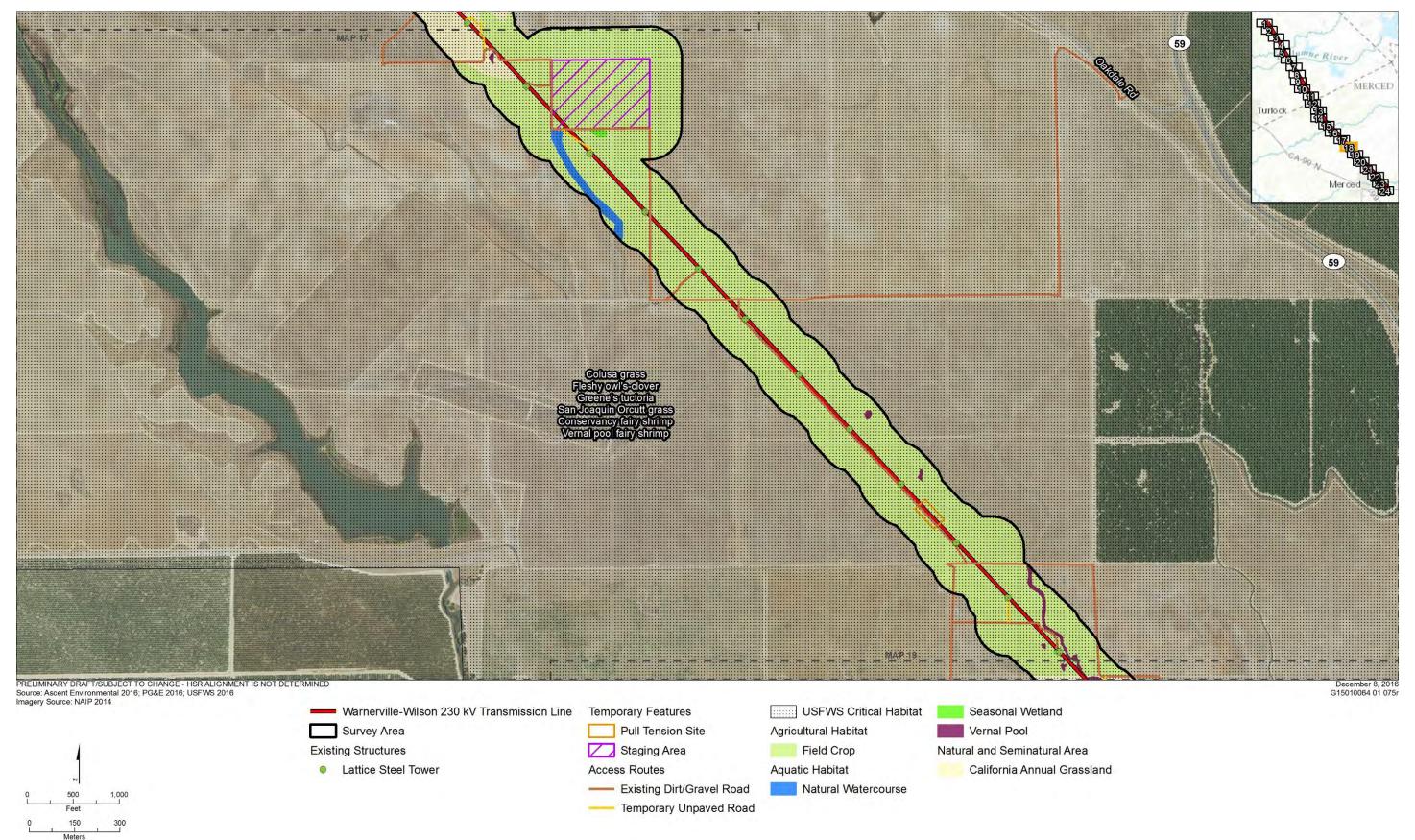
Merced to Fresno Section: Central Valley Wye Electrical Interconnection and Network Upgrades
Figure 16 Site 7 – Le Grand Junction/Sandy Mush Road, Warnerville – Wilson 230 kV Transmission Line Land Cover





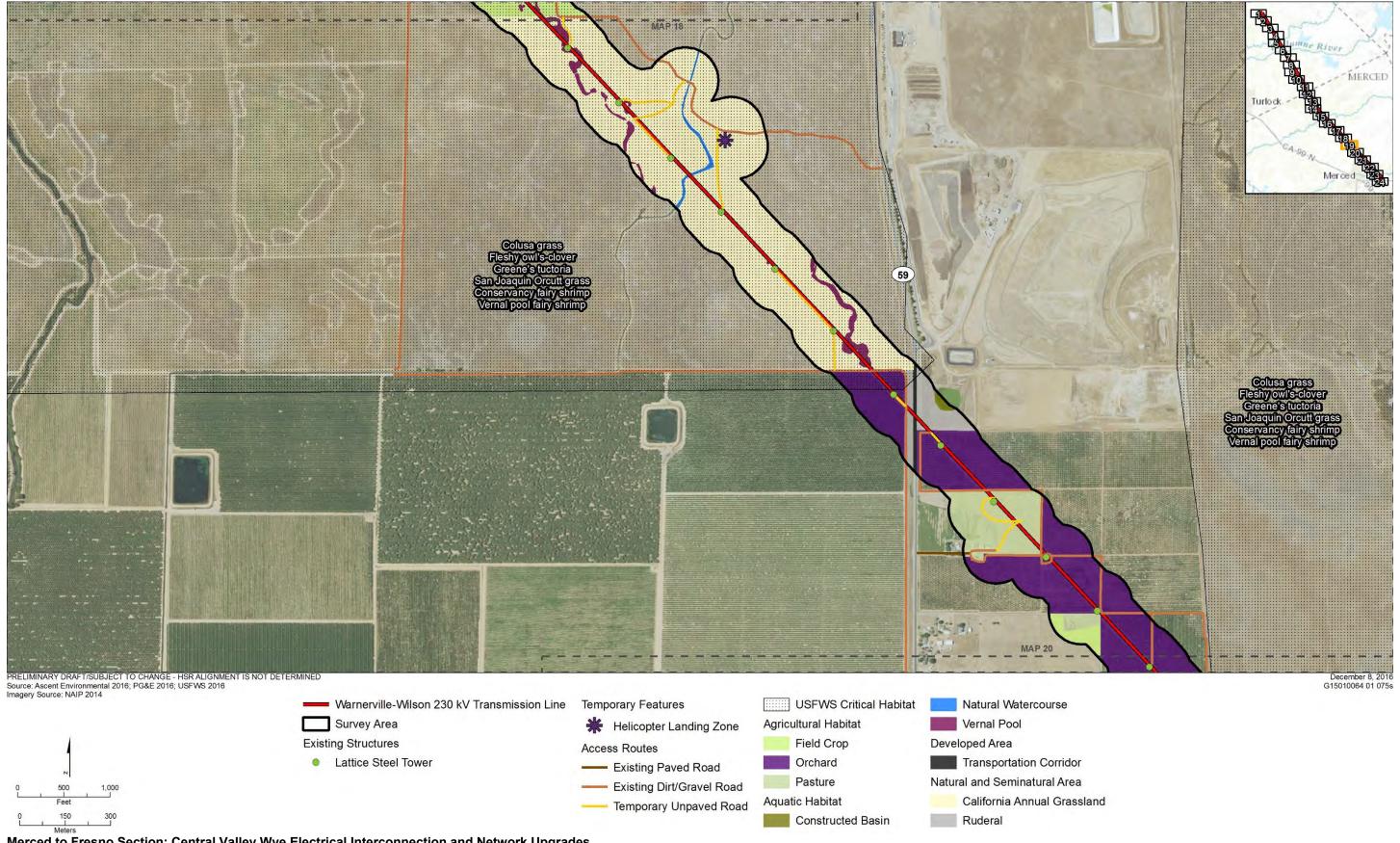
Merced to Fresno Section: Central Valley Wye Electrical Interconnection and Network Upgrades
Figure 17 Site 7 – Le Grand Junction/Sandy Mush Road, Warnerville – Wilson 230 kV Transmission Line Land Cover





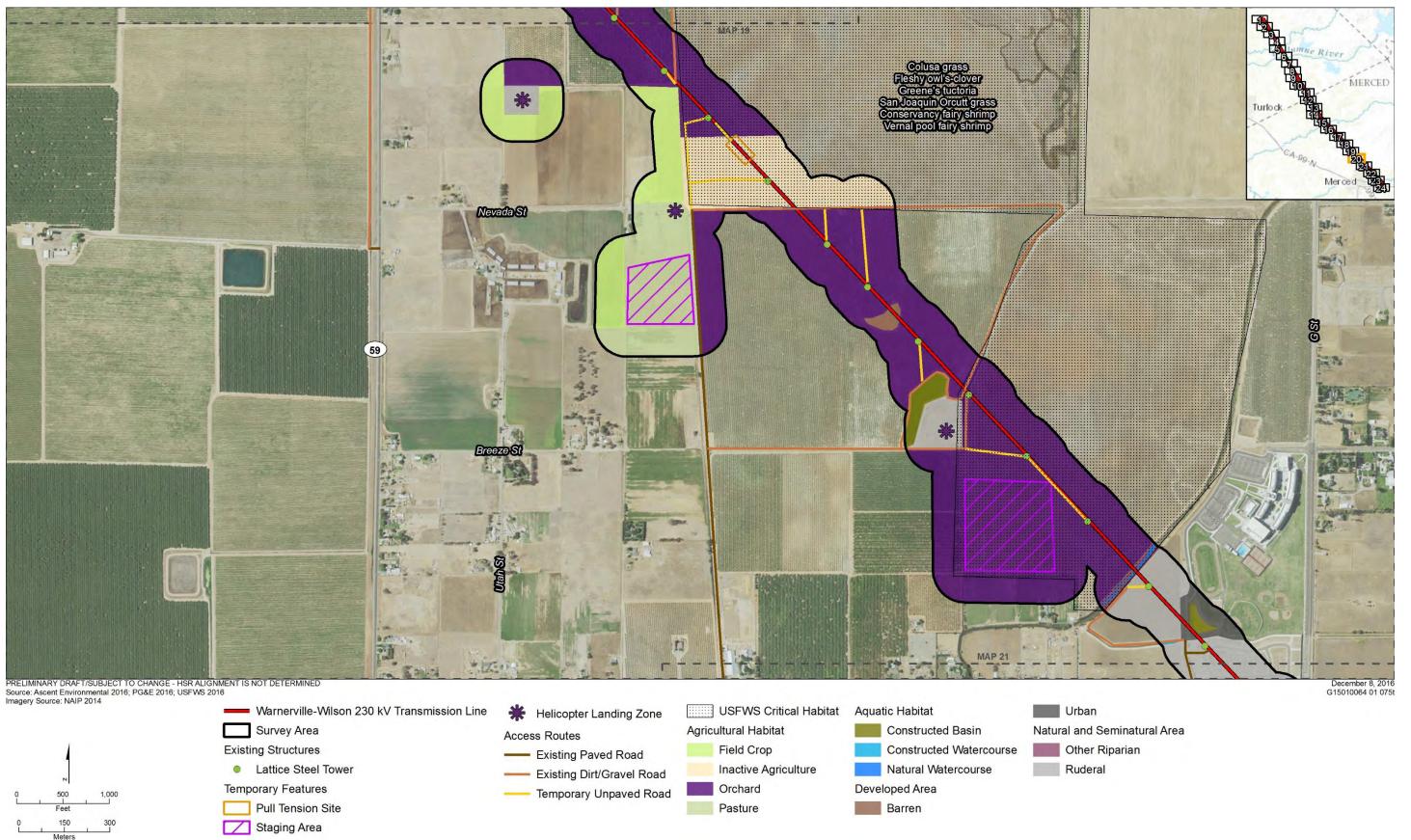
Merced to Fresno Section: Central Valley Wye Electrical Interconnection and Network Upgrades
Figure 18 Site 7 – Le Grand Junction/Sandy Mush Road, Warnerville – Wilson 230 kV Transmission Line Land Cover





Merced to Fresno Section: Central Valley Wye Electrical Interconnection and Network Upgrades
Figure 19 Site 7 – Le Grand Junction/Sandy Mush Road, Warnerville – Wilson 230 kV Transmission Line Land Cover

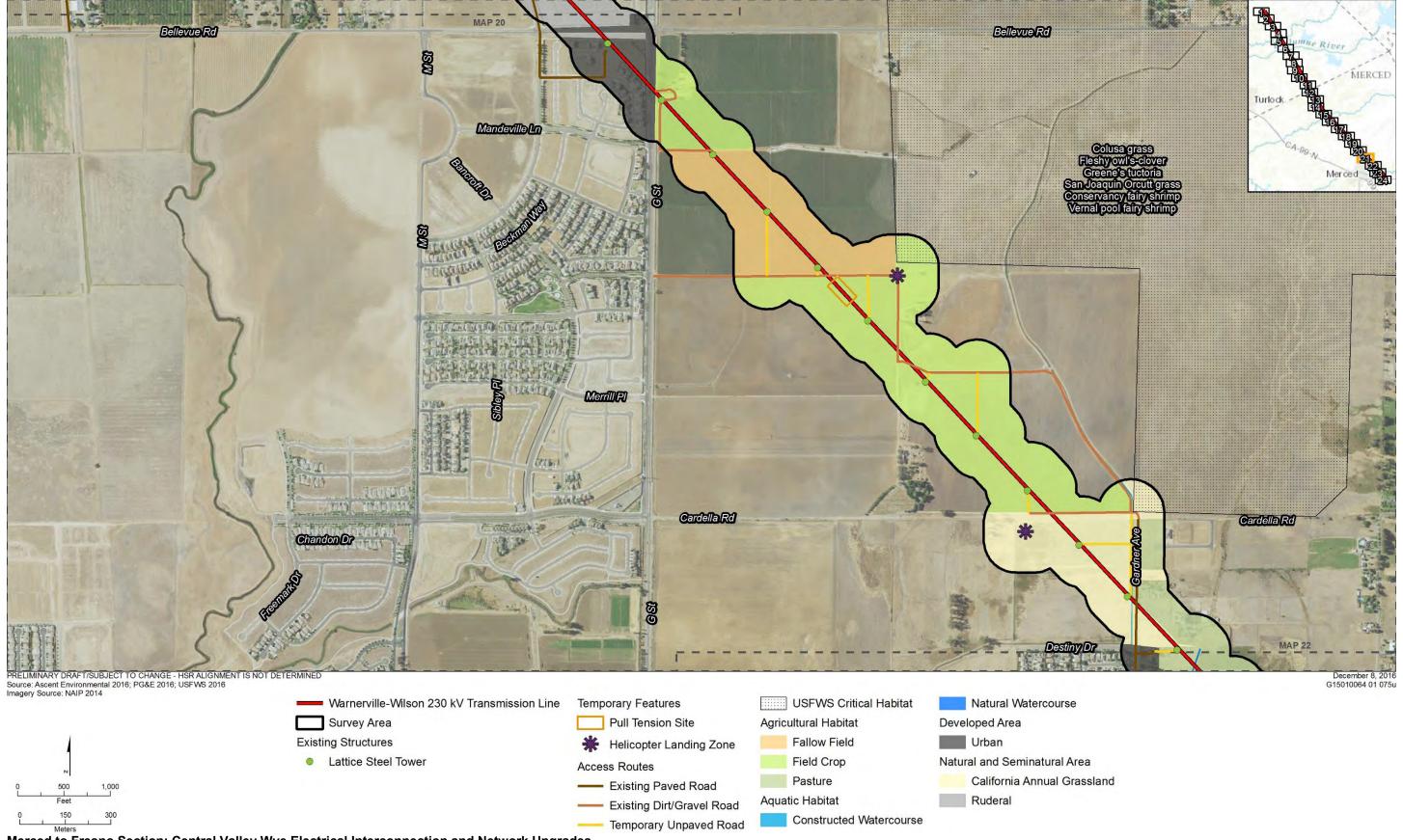




Merced to Fresno Section: Central Valley Wye Electrical Interconnection and Network Upgrades
Figure 20 Site 7 – Le Grand Junction/Sandy Mush Road, Warnerville – Wilson 230 kV Transmission Line Land Cover

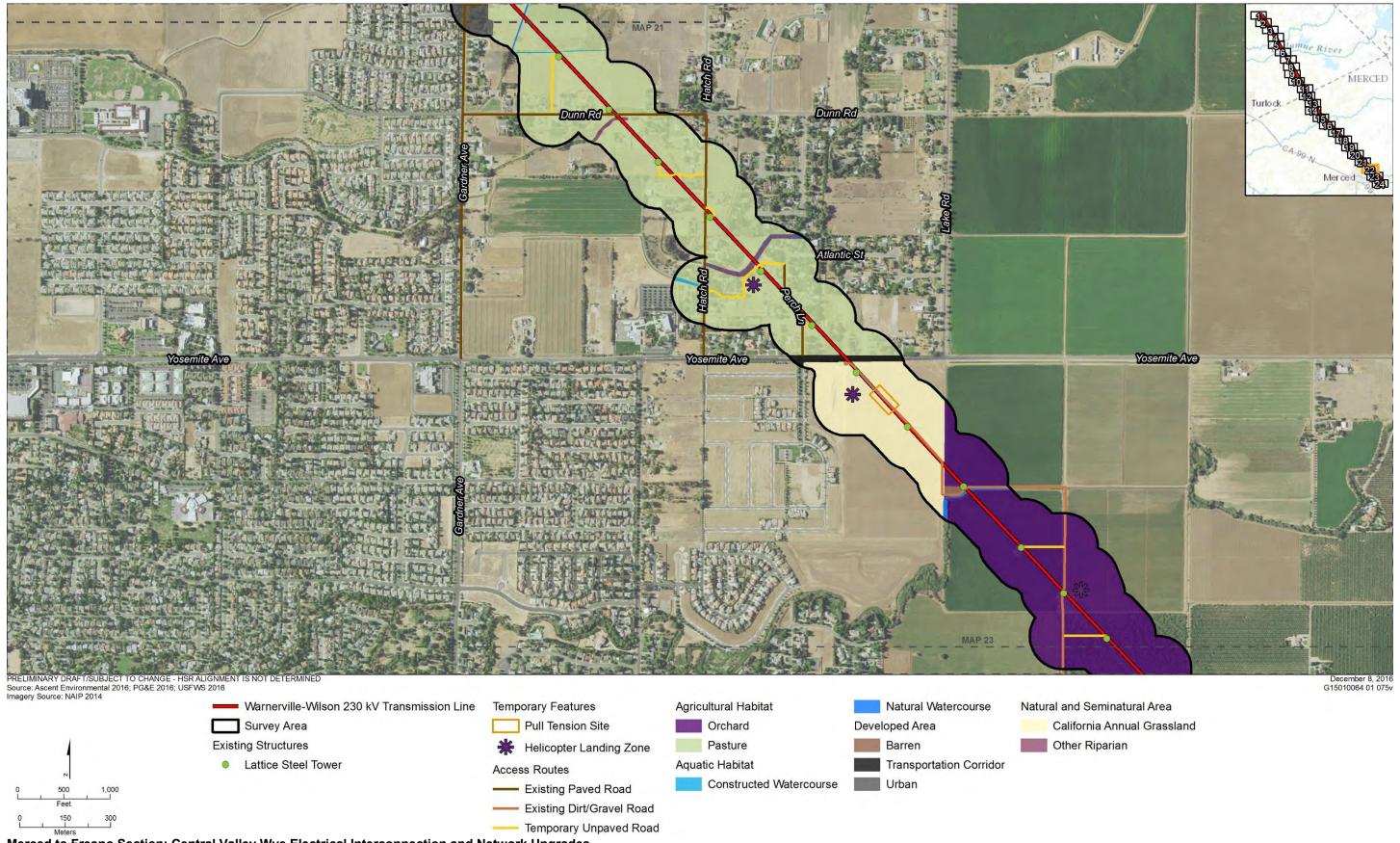
 $\underline{\hbox{California High-Speed Rail Authority Electrical Interconnections and Network Upgrades: Sites 6 and 7}\\$ 





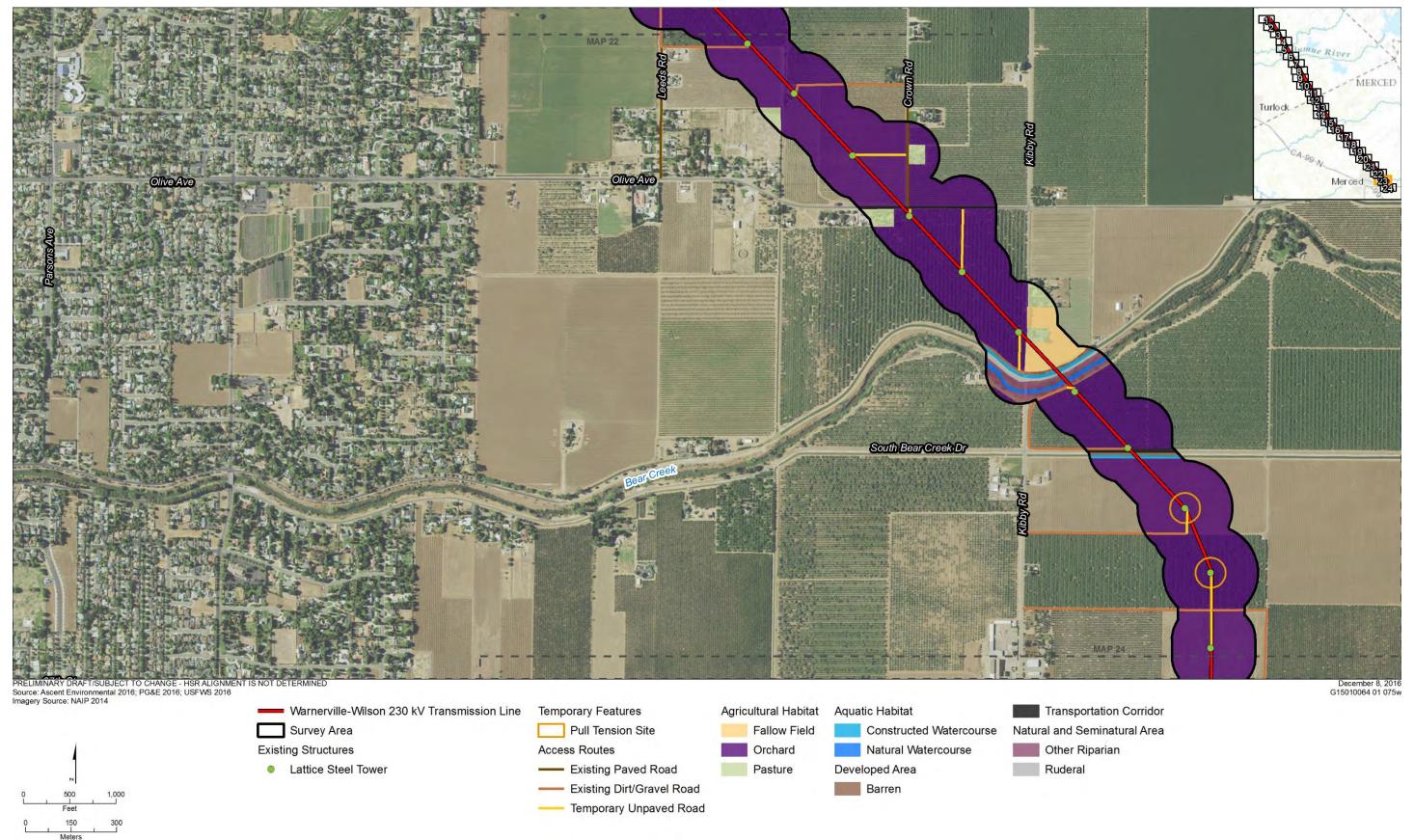
Merced to Fresno Section: Central Valley Wye Electrical Interconnection and Network Upgrades
Figure 21 Site 7 – Le Grand Junction/Sandy Mush Road, Warnerville – Wilson 230 kV Transmission Line Land Cover





Merced to Fresno Section: Central Valley Wye Electrical Interconnection and Network Upgrades
Figure 22 Site 7 – Le Grand Junction/Sandy Mush Road, Warnerville – Wilson 230 kV Transmission Line Land Cover

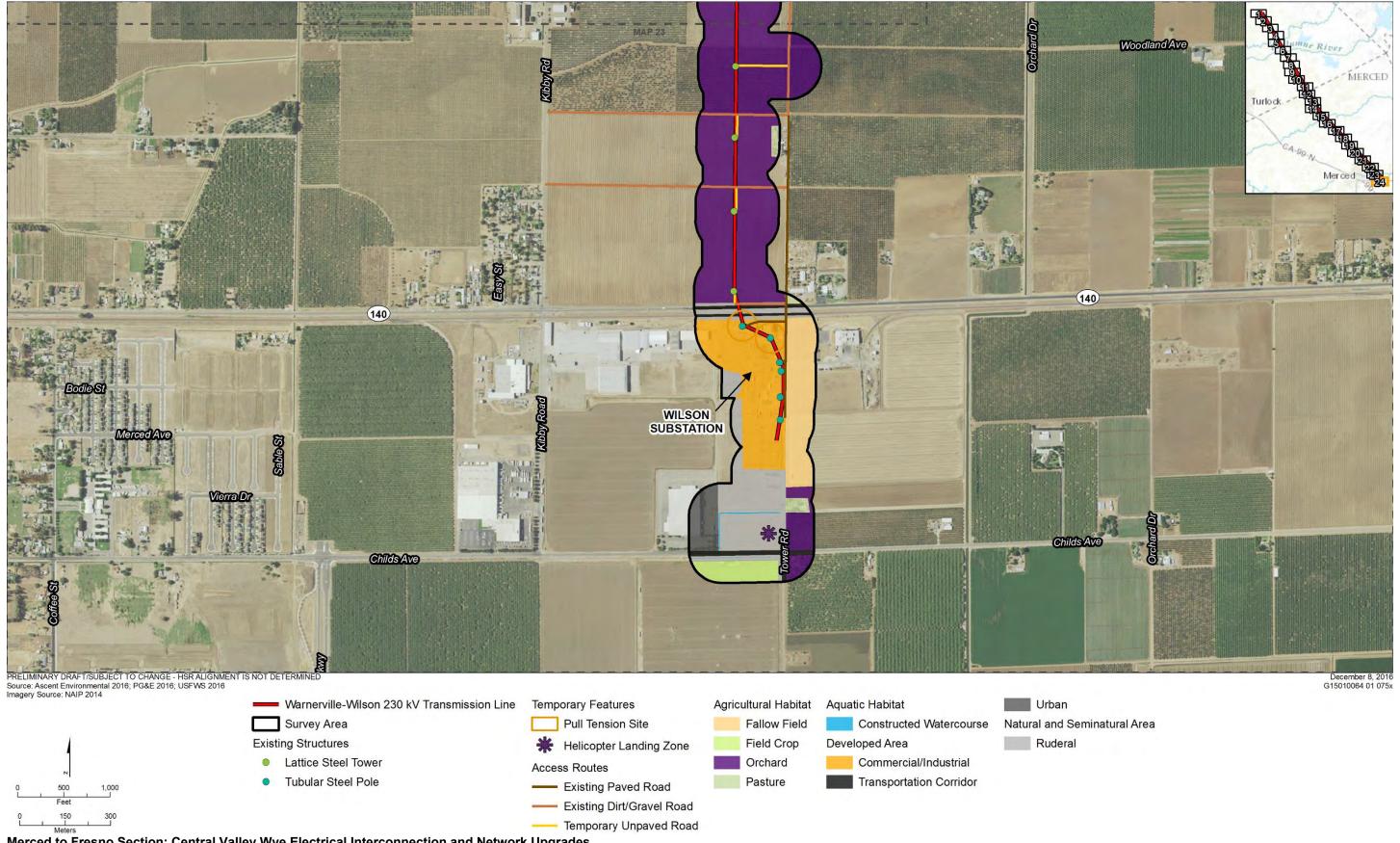




Merced to Fresno Section: Central Valley Wye Electrical Interconnection and Network Upgrades
Figure 23 Site 7 – Le Grand Junction/Sandy Mush Road, Warnerville – Wilson 230 kV Transmission Line Land Cover

 ${\color{red}{\bf California\ High-Speed\ Rail\ Authority\ Electrical\ Interconnections\ and\ Network\ Upgrades:\ Sites\ 6\ and\ 7}$ 





Merced to Fresno Section: Central Valley Wye Electrical Interconnection and Network Upgrades
Figure 24 Site 7 – Le Grand Junction/Sandy Mush Road, Warnerville – Wilson 230 kV Transmission Line Land Cover



## SITE 7 – Le Grand Junction/Sandy Mush Road

Dutchman Switching Station, 115 kV Tie-Line, and Wilson – Dairyland (idle) 115 kV Power Line



#### This page intentionally left blank





Merced to Fresno Section: Central Valley Wye Electrical Interconnection and Network Upgrades
Figure 1 Site 7 – Le Grand Junction/Sandy Mush Road, Dutchman Switching Station, 115 kV Tie-Line, and Wilson – Dairyland (idle) 115 kV Power Line Land Cover

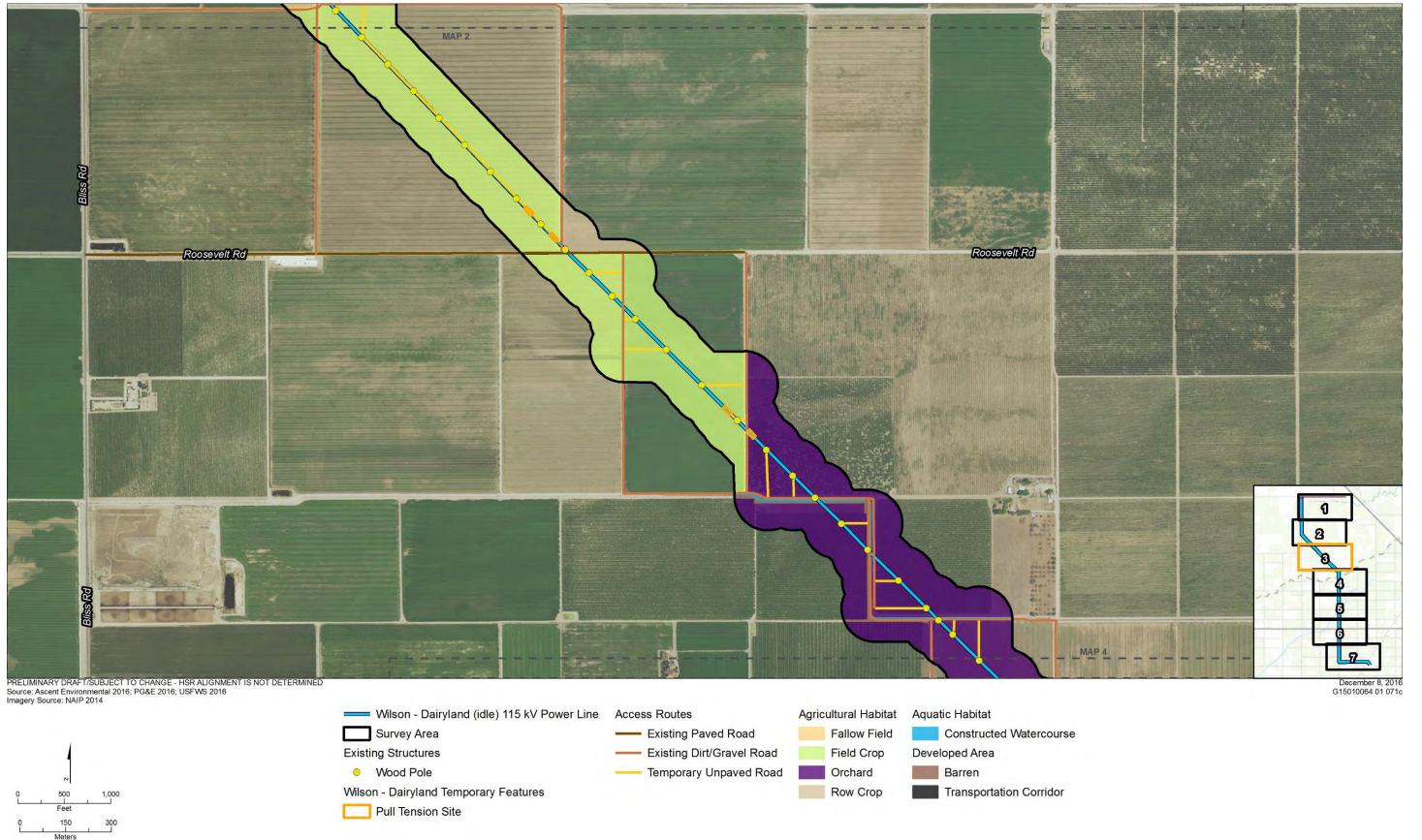




Merced to Fresno Section: Central Valley Wye Electrical Interconnection and Network Upgrades
Figure 2 Site 7 – Le Grand Junction/Sandy Mush Road, Wilson – Dairyland (idle) 115 kV Power Line Land Cover

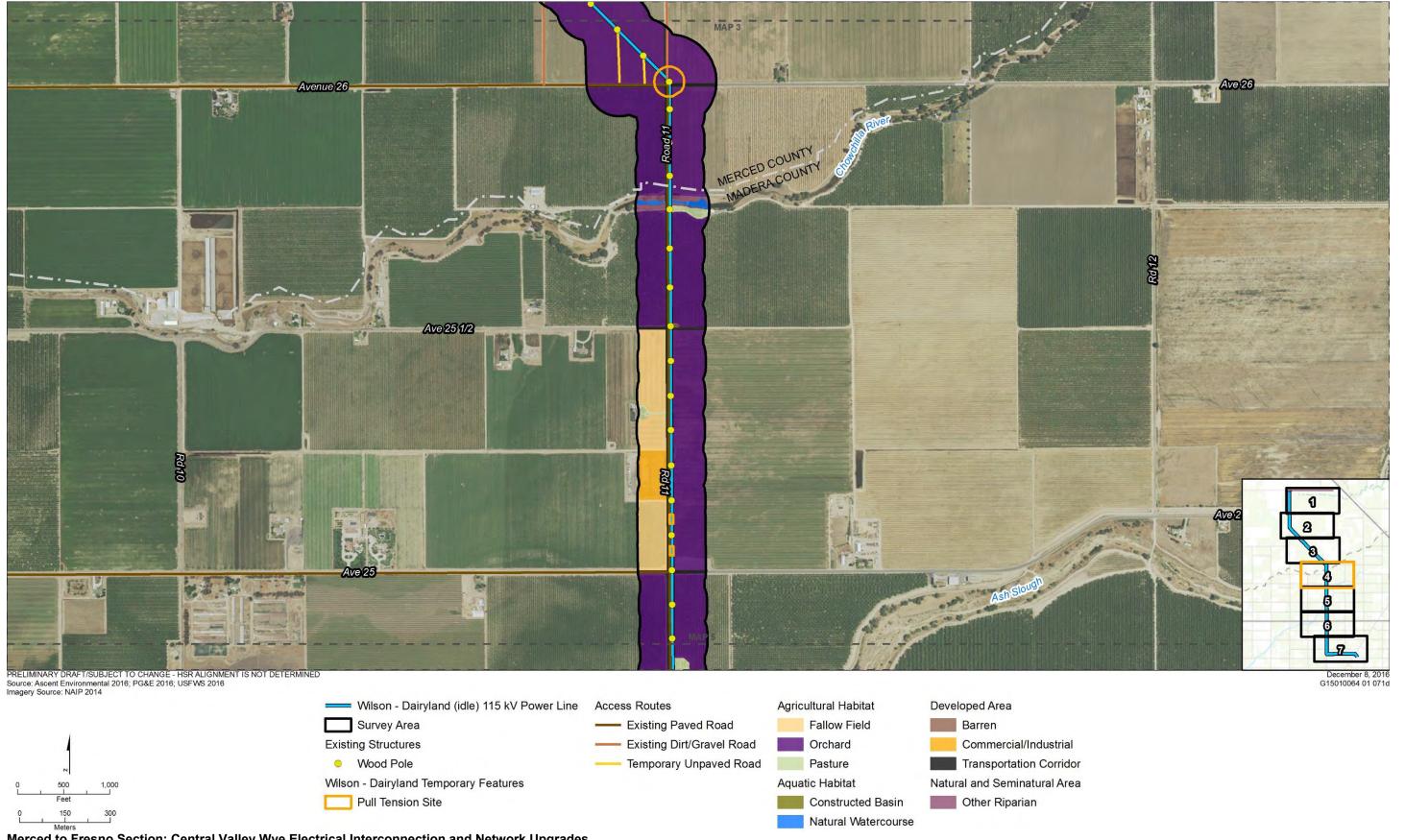
 ${\color{red}{\bf California\ High-Speed\ Rail\ Authority\ Electrical\ Interconnections\ and\ Network\ Upgrades:\ Sites\ 6\ and\ 7}$ 





Merced to Fresno Section: Central Valley Wye Electrical Interconnection and Network Upgrades
Figure 3 Site 7 – Le Grand Junction/Sandy Mush Road, Wilson – Dairyland (idle) 115 kV Power Line Land Cover

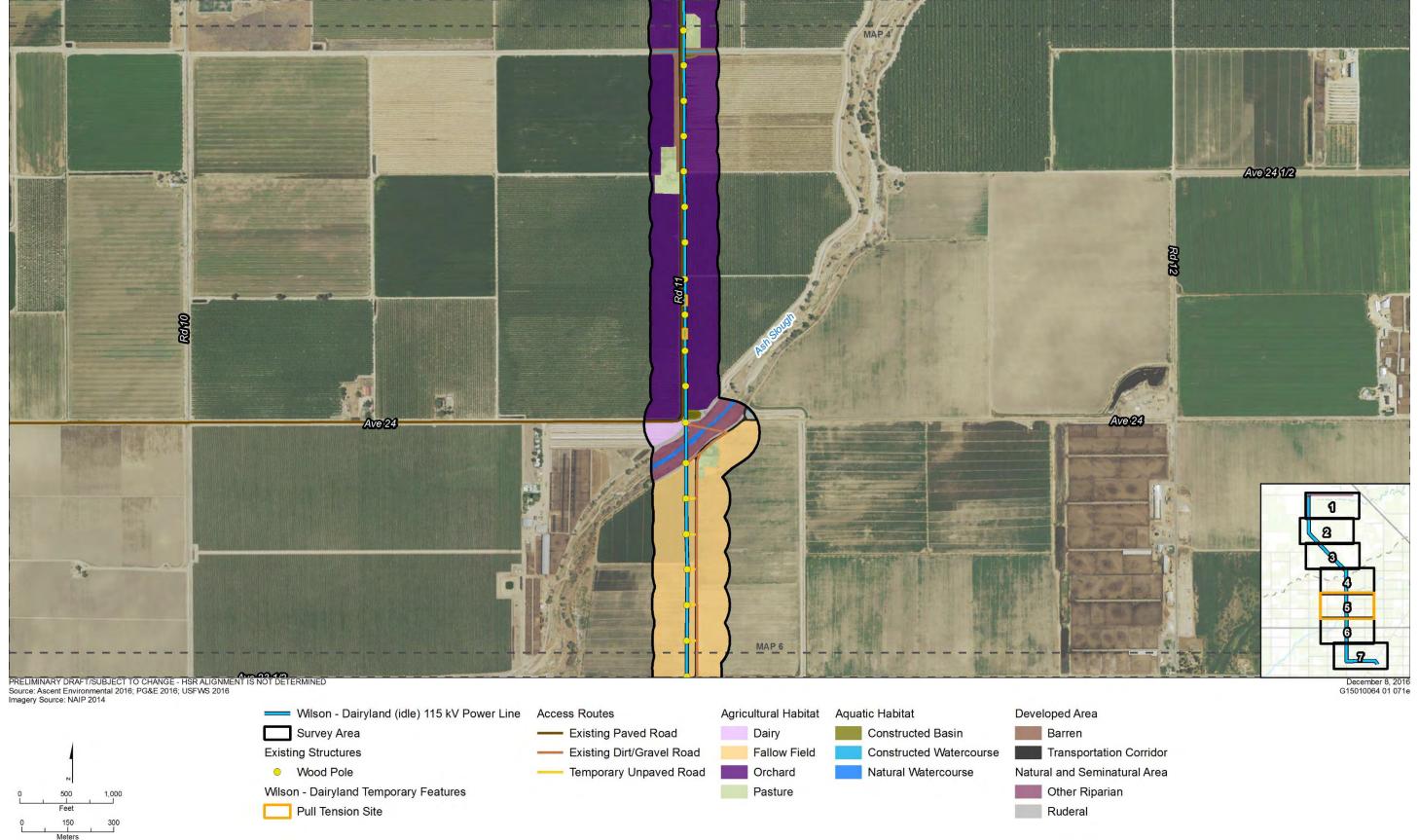




Merced to Fresno Section: Central Valley Wye Electrical Interconnection and Network Upgrades
Figure 4 Site 7 – Le Grand Junction/Sandy Mush Road, Wilson – Dairyland (idle) 115 kV Power Line Land Cover

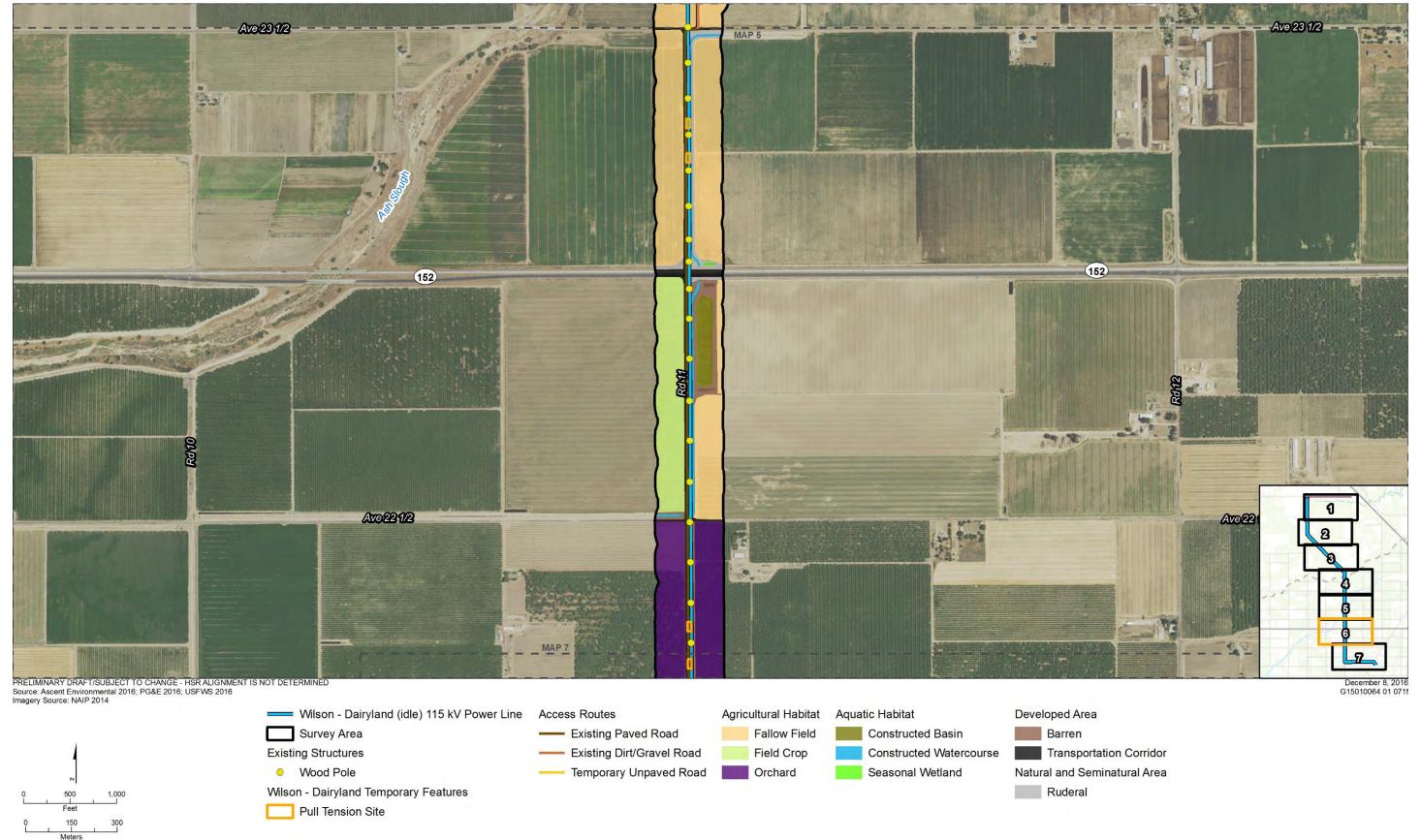
 ${\color{red}{\bf California\ High-Speed\ Rail\ Authority\ Electrical\ Interconnections\ and\ Network\ Upgrades:\ Sites\ 6\ and\ 7}$ 





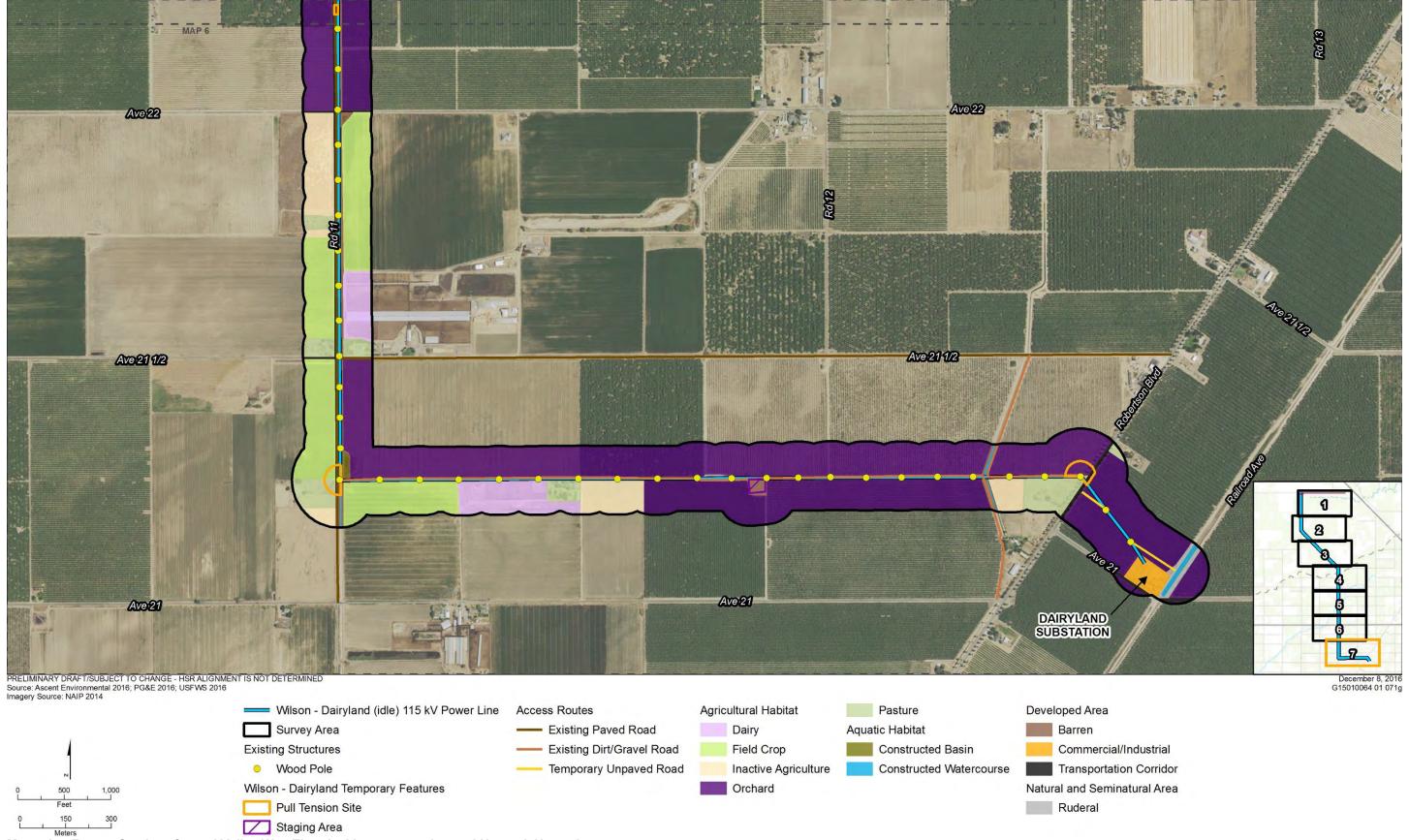
Merced to Fresno Section: Central Valley Wye Electrical Interconnection and Network Upgrades
Figure 5 Site 7 – Le Grand Junction/Sandy Mush Road, Wilson – Dairyland (idle) 115 kV Power Line Land Cover





Merced to Fresno Section: Central Valley Wye Electrical Interconnection and Network Upgrades
Figure 6 Site 7 – Le Grand Junction/Sandy Mush Road, Wilson – Dairyland (idle) 115 kV Power Line Land Cover





Merced to Fresno Section: Central Valley Wye Electrical Interconnection and Network Upgrades
Figure 7 Site 7 – Le Grand Junction/Sandy Mush Road, Wilson – Dairyland (idle) 115 kV Power Line Land Cover

 ${\color{red}{\bf California\ High-Speed\ Rail\ Authority\ Electrical\ Interconnections\ and\ Network\ Upgrades:\ Sites\ 6\ and\ 7}$ 



This page intentionally left blank

California High-Speed Rail Authority Electrical Interconnections and Network Upgrades: Sites 6 and 7



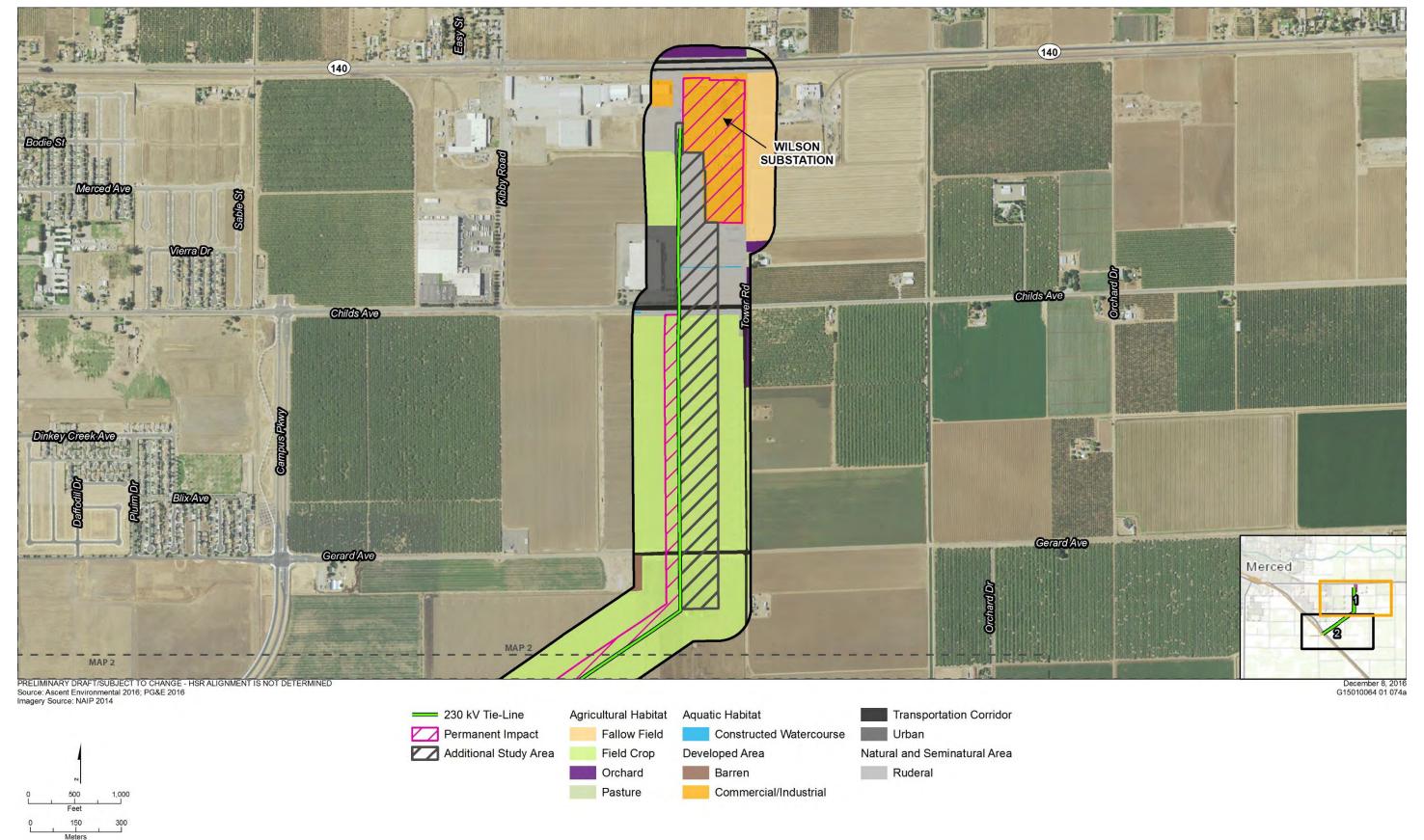
### SITE 7 - Wilson

Wilson Substation and 230 kV Tie-Line



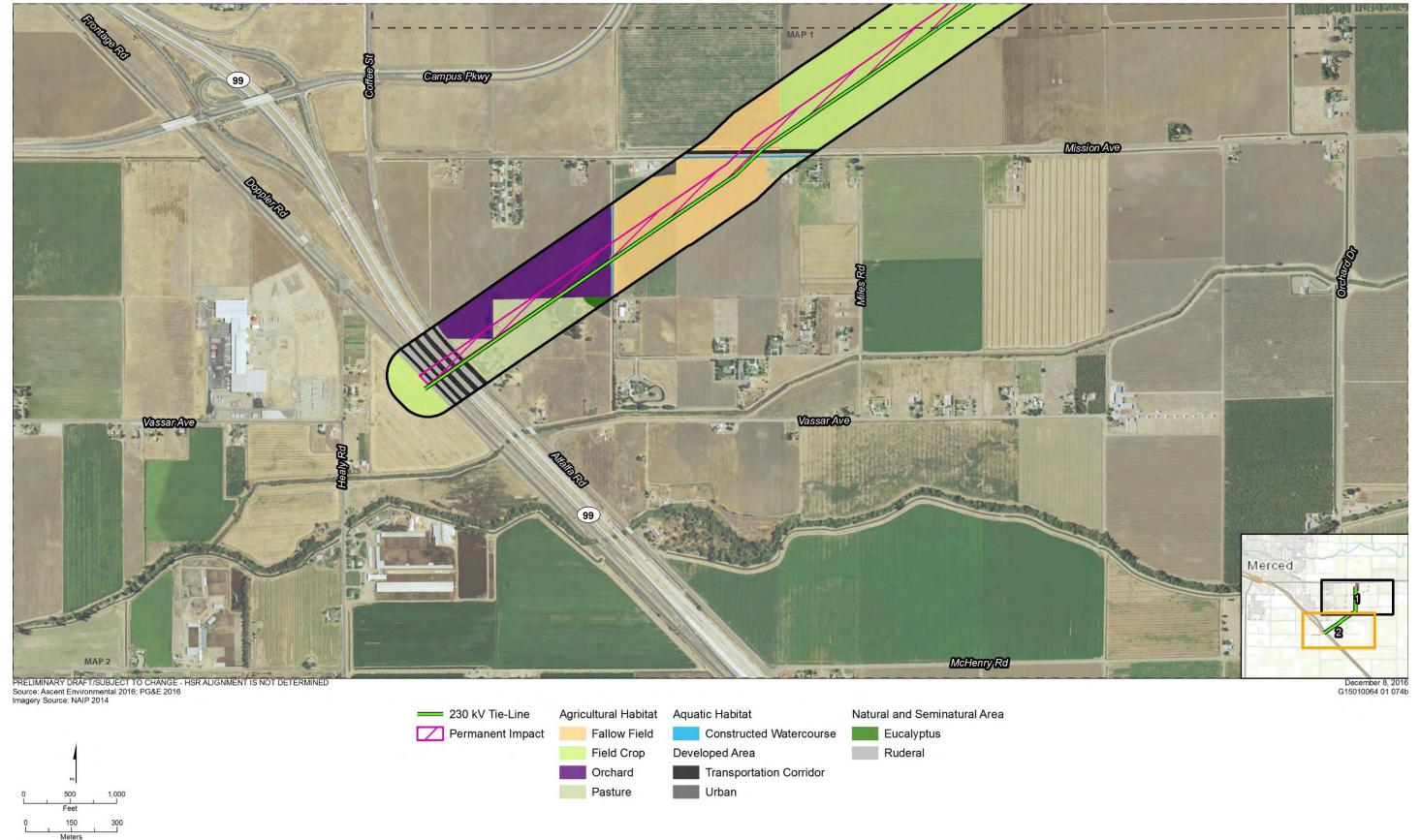
#### This page intentionally left blank





Merced to Fresno Section: Central Valley Wye Electrical Interconnection and Network Upgrades Figure 1 Site 7 – Wilson, Wilson Substation and 230 kV Tie-Line Land Cover





Merced to Fresno Section: Central Valley Wye Electrical Interconnection and Network Upgrades Figure 2 Site 7 – Wilson, 230 kV Tie-Line Land Cover

# Appendix B Special-status Plant and Wildlife Species Tables

Table B-1: Special-status Plants with the Potential to Occur in the Site 6 and 7 Study Area

Common Name	Federal	State		Potential to Occur <sup>4</sup>				
Scientific Name	ific Name Status¹ \$	Status <sup>2</sup>		Site 6 – El Nido	Site 7 – Wilson	Site 7 – Le Grand Junction/Sandy Mush Road		
Alismataceae	<u> </u>				'			
Sagittaria sanfordii Sanford's arrowhead	_	_	1B.2	Moderate: Potentially suitable freshwater marsh habitats are present in the special-status plant study area. CNDDB reports one occurrence within 10 miles of the project footprint (CDFW 2016).	Unlikely: No potentially suitable freshwater marsh habitat within the special-status plant study area.	Moderate: Potentially suitable freshwater marsh habitats are present in the special-status plant study area. CNDDB reports 2 occurrences within 10 miles of the project footprint (CDFW 2016).		
Apiaceae								
Eryngium racemosum Delta button-celery	_	Е	1B.1	Unlikely: No potentially suitable riparian habitat within the special-status plant study area.	Unlikely: No potentially suitable riparian habitat within the special-status plant study area.	High: Potentially suitable riparian habitats are present in the special-status plant study area. CNDDB reports 2 occurrences within 10 miles of the project footprint (CDFW 2016).		
Eryngium spinosepalum Spiny-sepaled button- celery	_	_	1B.2	Unlikely: No potentially suitable vernal pool habitat present in the plant study area. CNDDB reports no extant occurrences within 10 miles of the project footprint (CDFW 2016).	Unlikely: No potentially suitable vernal pool or California annual grassland habitat within the special-status plant study area.	High: Potentially suitable vernal pool and California annual grassland habitat within the special-status plant study area and 17 presumed extant CNDDB reported occurrences within 10 miles of the project footprint.		
Asteraceae								
Calycadenia hooveri Hoover's calycadenia	_	_	1B.3	Unlikely: Potentially suitable California annual grassland habitat is present in the special-status plant study area. However, CNDDB reports no extant occurrences within 10 miles of the project footprint (CDFW 2016).	Unlikely: No potentially suitable California annual grassland habitat within the special-status plant study area.	High: Potentially suitable California annual grassland habitat within the special-status plant study area and 9 presumed extant CNDDB reported occurrences within 10 miles of the project footprint.		

Common Name	Federal	State	CNPS <sup>3</sup>	Potential to Occur <sup>4</sup>				
Scientific Name Status <sup>1</sup>	Status¹	Status <sup>2</sup>		Site 6 – El Nido	Site 7 – Wilson	Site 7 – Le Grand Junction/Sandy Mush Road		
Deinandra halliana Hall's tarplant	_	_	1B.1	High: Potentially suitable California annual grassland and valley sink scrub habitat within the special-status plant study area and 3 presumed extant CNDDB reported occurrences within 10 miles of the project footprint.	Unlikely: No potentially suitable California annual grassland or valley sink scrub habitat within the special-status plant study area.	Unlikely: Potentially suitable California annual grassland is present in the special-status plant study area, however CNDDB reports no extant occurrences within 10 miles of the project footprint (CDFW 2016).		
Lagophylla dichotoma Forked hare-leaf	_	_	1B.1	Unlikely: Potentially suitable California annual grassland habitat is present in the special-status plant study area. However, CNDDB reports no extant occurrences within 10 miles of the project footprint (CDFW 2016).	Unlikely: No potentially suitable California annual grassland habitat within the special-status plant study area.	Moderate: Potentially suitable California annual grassland habitat within the special-status plant study area and 3 historic (1938 or older) presumed extant CNDDB reported occurrences within 10 miles of the project footprint.		
Layia heterotricha Pale-yellow layia	_	_	1B.1	Unlikely: Potentially suitable California annual grassland habitat within the special-status plant study area and one presumed extant CNDDB reported occurrence within 10 miles of the project footprint, however project footprint is below species elevational range 300-1705 meters.	Unlikely: No potentially suitable California annual grassland habitat within the special-status plant study area.	Unlikely: Potentially suitable California annual grassland habitat is present in the special-status plant study area, however CNDDB reports no extant occurrences within 10 miles of the project footprint (CDFW 2016).		
Layia munzii Munz's tidy-tips	-	_	1B.2	High: Potentially suitable California annual grassland habitat within the special-status plant study area and 3 presumed extant CNDDB reported occurrences within 10 miles of the project footprint.	Unlikely: No potentially suitable California annual grassland habitat within the special-status plant study area.	Unlikely: Potentially suitable California annual grassland habitat is present in the special-status plant study area, however CNDDB reports no extant occurrences within 10 miles of the project footprint (CDFW 2016).		
Madia radiata Showy golden madia	_	_	1B.1	High: Potentially suitable California annual grassland habitat within the special-status plant study area and 4 presumed extant CNDDB reported occurrences within 10 miles of the project footprint.	Unlikely: No potentially suitable California annual grassland habitat within the special-status plant study area.	Unlikely: Potentially suitable California annual grassland habitat is present in the special-status plant study area, however CNDDB reports no extant occurrences within 10 miles of the project footprint (CDFW 2016).		

Common Name	Federal	State	CNPS <sup>3</sup>	Potential to Occur <sup>4</sup>				
Scientific Name	Status <sup>1</sup>	Status <sup>2</sup>		Site 6 – El Nido	Site 7 – Wilson	Site 7 – Le Grand Junction/Sandy Mush Road		
Monolopia congdonii San Joaquin woollythreads	E	_	1B.2	High: Potentially suitable California annual grassland and valley sink scrub habitat within the special-status plant study area and 5 presumed extant CNDDB reported occurrences within 10 miles of the project footprint.	Unlikely: No potentially suitable California annual grassland or valley sink scrub habitat within the special-status plant study area.	Unlikely: Potentially suitable California annual grassland is present in the special-status plant study area, however CNDDB reports no extant occurrences within 10 miles of the project footprint (CDFW 2016).		
Pseudobahia bahiifolia Hartweg's golden sunburst	E	Е	1B.1	Unlikely: Potentially suitable California annual grassland habitat is present in the special-status plant study area. However, CNDDB reports no extant occurrences within 10 miles of the project footprint (CDFW 2016).	Unlikely: No potentially suitable California annual grassland habitat within the special-status plant study area.	Moderate: Potentially suitable California annual grassland habitat within the special-status plant study area and 2 presumed extant CNDDB reported occurrences within 10 miles of the project footprint.		
Senecio aphanactis Chaparral ragwort	_	_	2B.2	Low: Marginally suitable valley sink scrub habitat is present within the special-status plant study area and 1 presumed extant CNDDB reported occurrences within 10 miles of the project footprint.	Unlikely: No potentially suitable habitat within the special-status plant study area.	Unlikely: No potentially suitable habitat is present in the special-status plant study area. CNDDB reports no extant occurrences within 10 miles of the project footprint (CDFW 2016).		
Boraginaceae		·	*					
Cryptantha hooveri Hoover's cryptantha	_	_	1A	Unlikely: Potentially suitable California annual grassland habitat is present in the special-status plant study area. However, CNDDB reports no extant occurrences within 10 miles of the project footprint (CDFW 2016). This species is presumed to be extirpated from California (Authority and FRA 2012)	Unlikely: No potentially suitable California annual grassland habitat within the special-status plant study area. This species is presumed to be extirpated from California (Authority and FRA 2012)	Unlikely: Potentially suitable California annual grassland habitat is present in the special-status plant study area. CNDDB reports 2 presumed extant, historical (1939) occurrences within 10 miles of the project footprint (CDFW 2016). This species is presumed to be extirpated from California (Authority and FRA 2012)		

Common Name	Federal	State	CNPS <sup>3</sup>	Potential to Occur <sup>4</sup>				
Scientific Name	Status <sup>1</sup>	Status <sup>2</sup>		Site 6 – El Nido	Site 7 – Wilson	Site 7 – Le Grand Junction/Sandy Mush Road		
Phacelia ciliata var. opaca Merced phacelia	_	_	3.2	Unlikely: Potentially suitable California annual grassland habitat is present in the special-status plant study area. However, CNDDB reports no extant occurrences within 10 miles of the project footprint (CDFW 2016).	Unlikely: No potentially suitable California annual grassland habitat within the special-status plant study area.	High: Potentially suitable California annual grassland habitat within the special-status plant study area and 7 presumed extant CNDDB reported occurrences within 10 miles of the project footprint.		
Brassicaceae			•					
Caulanthus lemmonii Lemmon's jewelflower	_	_	1B.2	Moderate: Potentially suitable California annual grassland habitat within the special-status plant study area and 2 presumed extant CNDDB reported occurrences within 10 miles of the project footprint.	Unlikely: No potentially suitable California annual grassland habitat within the special-status plant study area.	Unlikely: Potentially suitable California annual grassland habitat is present in the special-status plant study area. However, CNDDB reports no extant occurrences within 10 miles of the project footprint (CDFW 2016).		
Lepidium jaredii ssp. album Panoche pepper-grass	_	_	1B.2	Unlikely: Potentially suitable California annual grassland present in the special-status plant study area CNDDB reports 10 presumed extant occurrences within 10 miles of the project footprint (CDFW 2016). However, the project footprint is below the elevational range of the species, 185-275 meters.	Unlikely: No potentially suitable coastal scrub habitat within the special-status plant study area.	Unlikely: Potentially suitable California annual grassland habitat present in the special-status plant study area, no CNDDB reported occurrences within 10 miles of the project footprint (CDFW 2016).		
Streptanthus insignis ssp. Iyonii Arburua Ranch jewelflower	_	_	1B.2	Unlikely: No Potentially suitable costal scrub present in the special-status plant study area CNDDB reports 5 extant occurrences within 10 miles of the project footprint (CDFW 2016), the project footprint is below the elevational range of the species, 230-855 meters.	No Potential: No potentially suitable coastal scrub habitat within the special-status plant study area, and the project footprint is below the elevational range of the species, 230-855 meters.	Unlikely: No potentially suitable coast scrub habitat present in the special-status plant study area, no CNDDB reported occurrences within 10 miles of the project footprint (CDFW 2016).		

Common Name	Federal	State		Potential to Occur <sup>4</sup>		
Scientific Name	Status <sup>1</sup>	Status <sup>2</sup>		Site 6 – El Nido	Site 7 – Wilson	Site 7 – Le Grand Junction/Sandy Mush Road
Campanulaceae						
Downingia pusilla Dwarf downingia	_	_	2B.2	Unlikely: Potentially suitable California annual grassland habitat is present in the special-status plant study area. However, CNDDB reports no extant occurrences within 10 miles of the project footprint (CDFW 2016).	Unlikely: No potentially suitable California annual grassland or vernal pool habitat within the special-status plant study area.	High: Potentially suitable vernal pool and California annual grassland habitat within the special-status plant study area and 8 extant CNDDB reported occurrences within 10 miles of the project footprint.
Legenere limosa Legenere	_	_	1B.1	Unlikely: No potentially suitable vernal pool habitat within the special-status plant study area.	Unlikely: No potentially suitable vernal pool habitat within the special-status plant study area.	Unlikely: Potentially suitable vernal pool habitat is present in the special-status plant study area. However, CNDDB reports only one extirpated occurrence within 10 miles of the project footprint (CDFW 2016). This location and all extant records in the CNDDB are north of the project footprint.
Chenopodiaceae						
Atriplex cordulata var. cordulata Heartscale	_	_	1B.2	Unlikely: Potentially suitable valley sink scrub habitat within the special-status plant study area for the Los Banos – Oro Loma – Canal 70 kV Power Line area; however, there are no extant CNDDB reported occurrences within 10 miles of the project footprint. There are extant CNDDB occurrences within 10 miles of the EL Nido Substation project footprint; however, there is no suitable habitat at that location.	Unlikely: No potentially suitable valleys sink scrub or California annual grassland within the special-status plant study area.	High: Potentially suitable California annual grassland habitat within the special-status plant study area and five extant CNDDB reported occurrences within 10 miles of the project footprint.
Atriplex coronata var. vallicola Lost Hills crownscale	_	_	1B.2	High: Potentially suitable California annual grassland and valley sink scrub habitat within the special-status plant study area and 8 extant CNDDB reported occurrences within 10 miles of the project footprint.	Unlikely: No potentially suitable valley sink scrub California annual grassland or vernal pool habitat within the special-status plant study area.	Unlikely: Potentially suitable California annual grassland habitat is present in the special-status plant study area. However, CNDDB reports no extant occurrences within 10 miles of the project footprint (CDFW 2016).

Common Name	Federal	State Status <sup>2</sup>	CNPS <sup>3</sup>	Potential to Occur <sup>4</sup>		
Scientific Name St	Status <sup>1</sup>			Site 6 – El Nido	Site 7 – Wilson	Site 7 – Le Grand Junction/Sandy Mush Road
Atriplex minuscula Lesser saltscale	_	_	1B.1	Unlikely: Potentially suitable California annual grassland and valley sink scrub habitat is present in the special-status plant study area. However, CNDDB reports no extant occurrences within 10 miles of the project footprint (CDFW 2016).	Unlikely: No potentially suitable valleys sink scrub or California annual grassland within the special-status plant study area.	High: Potentially suitable California annual grassland habitat within the special-status plant study area and five extant CNDDB reported occurrences within 10 miles of the project footprint.
Atriplex persistens Vernal pool smallscale	_	_	1B.2	Unlikely: No potentially suitable vernal pool habitat within the special-status plant study area.	Unlikely: No potentially suitable vernal pool habitat within the special-status plant study area.	High: Potentially suitable vernal pool habitat is present in the special-status plant study area. CNDDB reports three presumably extant occurrences within 10 miles of the project footprint (CDFW 2016).
Atriplex subtilis Subtle orache	_	_	1B.2	High: Potentially suitable California annual grassland habitat within the special-status plant study area and one extant CNDDB reported occurrence within 10 miles of the project footprint.	Unlikely: No potentially suitable California annual grassland within the special-status plant study area.	Unlikely: Potentially suitable California annual grassland habitat is present in the special-status plant study area. CNDDB reports no extant occurrences within 10 miles of the project footprint (CDFW 2016).
Convolvulaceae						
Cuscuta obtusiflora var. glandulosa Peruvian dodder	_	_	2B.2	Unlikely: Potentially suitable freshwater marsh habitat within the special-status plant study area; however, no CNDDB reported occurrences within 10 miles of the project footprint.	Unlikely: No potentially suitable freshwater marsh habitat within the special-status plant study area.	Moderate: Potentially suitable freshwater marsh habitat is present in the special-status plant study area. CNDDB reports one presumed extant historic (1948) occurrence within 10 miles of the project footprint (CDFW 2016).
Euphorbiaceae						
Euphorbia hooveri Hoover's spurge	Т	_	1B.2	Unlikely: No potentially suitable vernal pool habitat within the special-status plant study area.	Unlikely: No potentially suitable vernal pool habitat within the special-status plant study area.	High: Potentially suitable vernal pool habitat is present in the special-status plant study area. CNDDB reports two occurrences within 10 miles of the project footprint (CDFW 2016).

Common Name	Federal	State	CNPS <sup>3</sup>	Potential to Occur⁴		
Scientific Name	Status <sup>1</sup>	Status <sup>2</sup>		Site 6 – El Nido	Site 7 – Wilson	Site 7 – Le Grand Junction/Sandy Mush Road
Geraniaceae	·	_	<u>'</u>	•	·	
California macrophylla Round-leaved filaree	_	_	1B.2	High: Potentially suitable California annual grassland habitat within the special-status plant study area and 4 CNDDB reported occurrences within 10 miles of the project footprint.	Unlikely: No potentially suitable California annual grassland within the special-status plant study area.	Moderate: Potentially suitable California annual grassland habitats are present in the special-status plant study area. CNDDB reports one presumed extant historical (1915) occurrence within 10 miles of the project footprint (CDFW 2016).
Lamiaceae						
Monardella leucocephala Merced monardella	_	_	1A	Unlikely: Potentially suitable California annual grassland habitat within the special-status plant study area; however, no CNDDB reported occurrences within 10 miles of the project footprint.	Unlikely: No potentially suitable California annual grassland within the special-status plant study area.	Unlikely: Potentially suitable California annual grassland habitat is present in the special-status plant study area. However, CNDDB reports no extant occurrences within 10 miles of the project footprint (CDFW 2016), and the species is presumed to be extirpated in California (Authority and FRA 2012)
Malvaceae						
Sidalcea keckii Keck's checkerbloom	Е	_	1B.1	Unlikely: Potentially suitable California annual grassland habitat within the special-status plant study area; however, no CNDDB reported occurrences within 10 miles of the project footprint.	Unlikely: No potentially suitable California annual grassland within the special-status plant study area.	High: Potentially suitable California annual grassland habitat is present in the special-status plant study area. CNDDB reports one occurrence within 10 miles of the project footprint (CDFW 2016).
Onagraceae						
Clarkia rostrata Beaked clarkia	_	_	1B.3	Unlikely: Potentially suitable California annual grassland habitat within the special-status plant study area; however, no CNDDB reported occurrences within 10 miles of the project footprint.	Unlikely: No potentially suitable California annual grassland within the special-status plant study area.	High: Potentially suitable California annual grassland habitat is present in the special-status plant study area. CNDDB reports 9 occurrences within 10 miles of the project footprint (CDFW 2016).

Common Name	Federal	State	CNPS <sup>3</sup>	Potential to Occur <sup>4</sup>		
Scientific Name Status <sup>1</sup>	Status <sup>2</sup>		Site 6 – El Nido	Site 7 – Wilson	Site 7 – Le Grand Junction/Sandy Mush Road	
Orobanchaceae	·					
Castilleja campestris subsp. Succulenta Succulent owl's-clover	Т	E	1B.2	Unlikely: No potentially suitable vernal pool habitat within the special-status plant study area.	Unlikely: No potentially suitable vernal pool habitat within the special-status plant study area.	High: Potentially suitable vernal pool habitats are present in the special-status plant study area. CNDDB reports 56 extant occurrences within 10 miles of the project footprint (CDFW 2016).
Chloropyron palmatum palmate-bracted bird's-beak	E	Е	1B.1	High: Potentially suitable valley sink scrub habitat within the special-status plant study area and 3 CNDDB reported occurrences within 10 miles of the project footprint.	Unlikely: No potentially suitable California annual grassland within the special-status plant study area.	Unlikely: Potentially suitable California annual grassland habitat within the special-status plant study area; however, no CNDDB reported occurrences within 10 miles of the project footprint.
Chloropyron molle subsp. hispidum Hispid bird's-beak	_	_	1B.1	High: Potentially suitable California annual grassland habitat within the special-status plant study area and 9 CNDDB reported occurrences within 10 miles of the project footprint.	Unlikely: No potentially suitable California annual grassland within the special-status plant study area.	Unlikely: Potentially suitable California annual grassland habitat within the special-status plant study area; however, no CNDDB reported occurrences within 10 miles of the project footprint
Plantaginaceae		•	*			
Gratiola heterosepala Boggs Lake hedge-hyssop	_	Е	1B.2	Unlikely: Potentially suitable freshwater marsh habitat within the special-status plant study area; however, no CNDDB reported occurrences within 10 miles of the project footprint.	Unlikely: No potentially suitable freshwater marsh habitat within the special-status plant study area.	High: Potentially suitable vernal pool and freshwater marsh habitats are present in the special-status plant study area. CNDDB reports one extant occurrence within 10 miles of the project footprint (CDFW 2016).
Poaceae		*	•			
Agrostis hendersonii Henderson's bent grass	_	_	3.2	Unlikely: Potentially suitable California annual grassland habitat within the special-status plant study area; however, no CNDDB reported occurrences within 10 miles of the project footprint.	Unlikely: No potentially suitable California annual grassland or vernal pool habitat within the special-status plant study area.	High: Potentially suitable vernal pool habitats are present in the special-status plant study area. CNDDB reports 4 extant occurrences within 10 miles of the project footprint (CDFW 2016).

Common Name	Federal	State	CNPS <sup>3</sup>	Potential to Occur <sup>4</sup>				
Scientific Name Status <sup>1</sup>	Status <sup>1</sup>	Status <sup>2</sup>		Site 6 – El Nido	Site 7 – Wilson	Site 7 – Le Grand Junction/Sandy Mush Road		
Neostapfia colusana Colusa grass	Т	Е	1B.1	Unlikely: No potentially suitable vernal pool habitat within the special-status plant study area.	Unlikely: No potentially suitable vernal pool habitat within the special-status plant study area.	High: Potentially suitable vernal pool habitats are present in the special-status plant study area. CNDDB reports 33 extant occurrences within 10 miles of the project footprint (CDFW 2016).		
Orcuttia inaequalis San Joaquin Valley Orcutt grass	T	Е	1B.1	Unlikely: No potentially suitable vernal pool habitat within the special-status plant study area and no CNDDB reported occurrences within 10 miles of the project footprint.	Unlikely: No potentially suitable vernal pool habitat within the special-status plant study area.	High: Potentially suitable vernal pool habitats are present in the special-status plant study area. CNDDB reports 18 extant occurrences within 10 miles of the project footprint (CDFW 2016).		
Orcuttia pilosa Hairy orcutt grass	T	Е	1B.1	Unlikely: No potentially suitable vernal pool habitat within the special-status plant study area and no CNDDB reported occurrences within 10 miles of the project footprint.	Unlikely: No potentially suitable vernal pool habitat within the special-status plant study area.	High: Potentially suitable vernal pool habitats are present in the special-status plant study area. CNDDB reports one extant and 7 extirpated occurrences within 10 miles of the project footprint (CDFW 2016).		
Puccinellia simplex California alkali grass	_	-	1B.2	High: Potentially suitable valley sink scrub habitat is present in the special-status plant study area of the Los Banos – Oro Loma – Canal 70 kV Power Line. CNDDB reports 2 extant occurrences within 10 miles of the project footprint (CDFW 2016). No potential suitable California annual grassland or vernal pool habitat in the El Nido substation project footprint which is within 10 miles of a CNDDB reported occurrence (CDFW 2016).	Unlikely: No potentially suitable habitat within the special-status plant study area.	Unlikely: California annual grassland and vernal pool habitat is present; however, this species requires alkaline sinks and flats, and alkaline soil conditions, which are not present along this section of the study area.		
Tuctoria greenei Greene's tuctoria	E	_	1B.1	Unlikely: No potentially suitable vernal pool habitat within the special-status plant study area and no CNDDB reported occurrences within 10 miles of the project footprint.	Unlikely: No potentially suitable vernal pool habitat within the special-status plant study area.	High: Potentially suitable vernal pool habitats are present in the special-status plant study area. CNDDB reports 9 extant occurrences within 10 miles of the project footprint (CDFW 2016).		

Common Name	Federal	State	CNPS <sup>3</sup>	Potential to Occur <sup>4</sup>		
Scientific Name Status <sup>1</sup>	Status <sup>2</sup>		Site 6 – El Nido	Site 7 – Wilson	Site 7 – Le Grand Junction/Sandy Mush Road	
Polemoniaceae	_			·		`
Navarretia myersii ssp. myersii Pincushion navarretia	_	_	1B.1	Unlikely: No potentially suitable vernal pool habitat within the special-status plant study area and no CNDDB reported occurrences within 10 miles of the project footprint.	Unlikely: No potentially suitable vernal pool habitat within the special-status plant study area.	High: Potentially suitable vernal pool habitats are present in the special-status plant study area. CNDDB reports 4 extant occurrences within 10 miles of the project footprint (CDFW 2016).
Navarretia nigelliformis subsp. radians Shining navarretia	_	_	1B.2	Unlikely: Potentially suitable California annual grassland habitat within the special-status plant study area and no CNDDB reported occurrences within 10 miles of the project footprint.	Unlikely: No potentially suitable California annual grassland or vernal pool habitat within the special-status plant study area.	High: Potentially suitable California annual grassland and vernal pool habitats are present in the special-status plant study area. CNDDB reports 29 extant occurrences within 10 miles of the project footprint (CDFW 2016).
Navarretia prostrata Prostrate vernal pool navarretia	_	_	1B.1	Unlikely: No potentially suitable mesic, alkaline grassland habitat is present within the special-status plant study area.	Unlikely: No potentially suitable California annual grassland or vernal pool habitat within the special-status plant study area.	Unlikely: Potentially suitable California annual grassland habitat within the special-status plant study area and no CNDDB reported occurrences within 10 miles of the project footprint.
Polygonaceae						
Eriogonum temblorense Temblor buckwheat	_	_	1B.2	Unlikely: Potentially suitable California annual grassland present in the special-status plant study area CNDDB reports one extant occurrence within 10 miles of the project footprint (CDFW 2016). However, the project footprint is below the elevational range of the species, 300-1000 meters.	Unlikely: No potentially suitable California annual grassland habitat within the special-status plant study area.	Unlikely: Potentially suitable California annual grassland present in the special-status plant study area; however, there are no CNDDB reported occurrences within 10 miles of the project footprint (CDFW 2016). The project footprint is below the elevational range of the species, 300-1000 meters.

Common Name	Federal	State	CNPS <sup>3</sup>	Potential to Occur <sup>4</sup>				
Scientific Name Status		Status <sup>2</sup>		Site 6 – El Nido		Site 7 – Wilson	Site 7 – Le Grand Junction/Sandy Mush Road	
Ranunculaceae						•		
Delphinium recurvatum Recurved larkspur	_	_	1B.2	High: Potentially suitable Cal annual grassland and valley habitats are present in the sp status plant study area. CND eight extant occurrences with miles of the project footprint 2016).	sink scrub ecial- DB reports nin 10	Unlikely: No potentially suitable California annual grassland or valley sink scrub habitat within the special-status plant study area.	High: Potentially suitable California annual grassland habitats are present in the special-status plant study area. CNDDB reports nine extant occurrences within 3 miles of the project footprint (CDFW 2016).	
Notes:					California	Rare Plant Ranks <sup>3</sup> :		
Federal Status1:							gered in California and elsewhere (protected	
E Endangered (legally prote	ected by ESA	.)			under	CEQA, but not legally protected ur	nder ESA or CESA)	
T Threatened (legally prote	cted by ESA)	)				species considered rare or endang cted under CEQA, but not legally p	gered in California but more common elsewhere rotected under ESA or CESA)	
State Status <sup>2</sup> :					3 Plants about which more information is needed - A Review List (generally not protected under CEQA, not legally protected under ESA or CESA)			
E Endangered (legally prote	ected by CES	A)						
Potential to Occur <sup>4</sup>					4 Plants of Limited Distribution - A Watch List (generally not protected under CEQA, not			
	e; occurrence	es present v	within 10 r	miles of RSA; habitat present in				
RSA Moderate: RSA is on margin	of anadiaa w	ando and a		nrecent within 10 miles of	Threat Ra	nks		
RSA, or RSA is in species rar			ccurrences	s present within 10 miles of		usly threatened in California (over mediacy of threat)	80% of occurrences threatened / high degree	
occurrences present within 10 miles of RSA; habitat present in RSA						,		
Low: RSA is in species range in RSA	ow: RSA is in species range; no occurrences present within 10 miles of RSA; habitat present				0.2-Moderately threatened in California (20-80% occurrences threatened / moderate degree and immediacy of threat)			
None: RSA is outside of spec	ies range or	no habitat	present in	RSA	0.3-Not very threatened in California (less than 20% of occurrences threatened $/$ low			
RSA = Resource study area					_	e and immediacy of threat or no co California Natural Diversity Databa	•	

Source: Authority and FRA 2012, CDFW 2016, CNPS 2016

 ${\it California\ High-Speed\ Rail\ Authority\ Electrical\ Interconnections\ and\ Network\ Upgrades:\ Sites\ 6\ and\ 7}$ 

Table B-2: Special-Status Animal Species with Potential to Occur in the Special-Status Animal Study Area by Component

Common Name	Scientific Name	Federal	State	Potential to Occur <sup>3</sup>		
				Site 6 – El Nido	Site 7 – Wilson	Site 7 – Le Grand Junction/Sandy
Invertebrates						
Conservancy fairy shrimp	Branchinecta conservatio	E	_	Unlikely: No potentially suitable vernal pool habitat within the special-status animal study area.	Unlikely: No potentially suitable vernal pool habitat within the special-status animal study area.	High: Potentially suitable vernal pool habitats are present in the special-status animal study area. CNDDB reports 8 extant occurrences within 10 miles of the project footprint (CDFW 2016).
Longhorn fairy shrimp	Branchinecta longiantenna	E	_	Unlikely: No potentially suitable vernal pool habitat within the special-status animal study area.	Unlikely: No potentially suitable vernal pool habitat within the special-status animal study area.	Unlikely: Potentially suitable vernal pool habitats are present in the special-status animal study area; however, CNDDB reports no extant occurrences within 10 miles of the project footprint (CDFW 2016), and the project footprint is outside of the known range of the species.
Vernal pool fairy shrimp	Branchinecta lynchi	Т	_	Unlikely: No potentially suitable vernal pool habitat within the special-status animal study area.	Unlikely: No potentially suitable vernal pool habitat within the special-status animal study area.	High: Potentially suitable vernal pool habitats are present in the special-status animal study area. CNDDB reports 145 extant occurrences within 10 miles of the project footprint (CDFW 2016).
Valley elderberry longhorn beetle	Desmocerus californicus dimorphus	Т	_	Unlikely: No potentially suitable riparian habitat within the special-status animal study area.	Unlikely: No potentially suitable riparian habitat within the special-status animal study area.	Moderate: Potentially suitable riparian habitats are present in the special-status animal study area, although presence of elderberry plants is unknown. CNDDB reports 11 extant occurrences within 10 miles of the project footprint (CDFW 2016).
Vernal pool tadpole shrimp	Lepidurus packardi	E	_	Unlikely: No potentially suitable vernal pool habitat within the special-status animal study area.	Unlikely: No potentially suitable vernal pool habitat within the special-status animal study area.	High: Potentially suitable vernal pool habitats are present in the special-status animal study area. CNDDB reports 38 extant occurrences within 10 miles of the project footprint (CDFW 2016).

Common Name	Scientific Name	Federal	State Status <sup>2</sup>	Potential to Occur <sup>3</sup>		
		Status¹		Site 6 – El Nido	Site 7 – Wilson	Site 7 – Le Grand Junction/Sandy Mush Road
Fish	•	•	•	<u>'</u>	<u>'</u>	
Steelhead - Central Valley DPS	Oncorhynchus mykiss irideus	T	_	Unlikely: No potentially suitable natural watercourse habitat within the special-status animal study area.	Unlikely: No potentially suitable natural watercourse habitat within the special-status animal study area.	High: Potentially suitable natural watercourse habitats are present in the special-status animal study area. CNDDB reports 4 extant occurrences within 10 miles of the project footprint (CDFW 2016).
Hardhead	Mylopharodon conocephalus	_	SSC	Unlikely: No potentially suitable natural watercourse habitat within the special-status animal study area.	Unlikely: No potentially suitable natural watercourse habitat within the special-status animal study area.	High: Potentially suitable natural watercourse habitats are present in the special-status animal study area. CNDDB reports 8 extant occurrences within 10 miles of the project footprint (CDFW 2016).
Amphibian						
California tiger salamander	Ambystoma californiense	Т	Т	Unlikely: No potentially suitable seasonal wetland or vernal poolbreeding habitat within the specialstatus animal study area.	Unlikely: No potentially suitable seasonal wetland or vernal pool-breeding habitat within the special-status animal study area.	High: Potentially suitable seasonal wetland and vernal pool breeding habitats and associated upland habitats are present in the special-status animal study area. CNDDB reports 63 extant occurrences within 10 miles of the project footprint (CDFW 2016).
Foothill yellow- legged frog	Rana boylii	_	SSC	Unlikely: No potentially suitable natural watercourse habitat within the special-status animal study area. CNDDB reports one extant occurrence within 10 miles of the project footprint (CDFW 2016).	Unlikely: No potentially suitable natural watercourse habitat within the special-status animal study area.	Unlikely: Potentially suitable natural watercourse habitats are present in the special-status animal study area. However, CNDDB reports no extant occurrences within 10 miles of the project footprint (CDFW 2016), and the project footprint is outside of the known range of the species (Zeiner et al. 1990).

Common Name	Scientific Name		State Status <sup>2</sup>	Potential to Occur <sup>3</sup>		
		Status <sup>1</sup>		Site 6 – El Nido	Site 7 – Wilson	Site 7 – Le Grand Junction/Sandy Mush Road
California red- legged frog	Rana draytonii	Т	SSC	Low: Potentially suitable freshwater marsh habitat within the special-status animal study area. CNDDB reports 4 extant occurrences within 10 miles of the project footprint (CDFW 2016). However, freshwater marsh habitat in the RSA is greater than 10 miles from these known occurrences and the project is outside of the known range of the species.	Unlikely: No potentially suitable natural watercourse habitat within the special-status animal study area.	Unlikely: Potentially suitable freshwater marsh present in the special-status animal study area. However, CNDDB reports no extant occurrences within 10 miles of the project footprint (CDFW 2016).
Western spadefoot	Spea hammondii	_	SSC	Unlikely: No potentially suitable seasonal wetland or vernal pool breeding habitat or associated upland habitat within the special-status animal study area.	Unlikely: No potentially suitable seasonal wetland or vernal pool breeding or associated upland habitat within the special-status animal study area.	High: Potentially suitable seasonal wetland and vernal pool habitats and associated upland habitats are present in the special-status animal study area. CNDDB reports 22 extant occurrences within 10 miles of the project footprint (CDFW 2016).
Reptiles			•			
Western pond turtle	Actinemys marmorata	_	SSC	Moderate: Potentially suitable constructed watercourse habitat and small freshwater marsh (0.01 acres) in the Panoche area are present in the special-status animal study area; however, these constructed watercourses and lack vegetative cover or suitable basking sites. CNDDB reports 7 extant occurrences within 10 miles of the project footprint (CDFW 2016).	Unlikely: Potentially suitable constructed watercourse habitat within the special-status animal study area; however, these watercourses have no vegetative cover or suitable basking sites. CNDDB reports one extant occurrence within 10 miles of the project footprint (CDFW 2016).	High: Potentially suitable freshwater marsh, natural watercourse and constructed watercourse and associated upland habitat within the special-status animal study area. CNDDB reports 9 extant occurrences within 10 miles of the project footprint (CDFW 2016).

Common Name	Scientific Name	Federal		Potential to Occur <sup>3</sup>		
		Status <sup>1</sup>		Site 6 – El Nido	Site 7 – Wilson	Site 7 – Le Grand Junction/Sandy Mush Road
Silvery legless lizard	Anniella pulchra	_	SSC	High: Potentially suitable habitats with sparse vegetative cover are present in the special-status animal study area (e.g., valley sink scrub, California annual grassland, pasture, fallow field). CNDDB reports one extant occurrence within 10 miles of the project footprint (CDFW 2016).	Unlikely: Potentially suitable habitats with sparse vegetative cover are present in the special-status animal study area (e.g., pasture); however, CNDDB reports no extant occurrences within 10 miles of the project footprint (CDFW 2016).	High: Potentially suitable habitats with sparse vegetative cover are present in the special-status animal study area (e.g., California annual grassland, pasture, fallow field). CNDDB reports one extant occurrence within 10 miles of the project footprint (CDFW 2016).
Blunt-nosed leopard lizard	Gambelia sila	Е	Е	High: Potentially suitable habitats with sparse vegetative cover are present in the special-status animal study area (e.g., valley sink scrub). CNDDB reports 14 extant occurrences within 10 miles of the project footprint (CDFW 2016).	Unlikely: Potentially suitable valley sink scrub habitats with sparse vegetative cover are not present in the special-status animal study area. CNDDB reports no extant occurrences within 10 miles of the project footprint (CDFW 2016).	Moderate: No potentially suitable valley sink scrub habitat is present in special-status animal study area, although other habitats with sparse vegetative cover are present in the special-status animal study area (e.g., California annual grassland, pasture, fallow field), and CNDDB reports 7 extant occurrences within 10 miles of the project footprint (CDFW 2016).
San Joaquin coachwhip	Masticophis flagellum ruddocki	_	SSC	High: Potentially suitable California annual grassland and valley sink scrub habitats are present in the special-status animal study area. CNDDB reports 13 extant occurrences within 10 miles of the project footprint (CDFW 2016).	Unlikely: Potentially suitable California annual grassland and valley sink scrub habitats are not present in the special-status animal study area. CNDDB reports no extant occurrences within 10 miles of the project footprint (CDFW 2016).	Unlikely: Potentially suitable California annual grassland habitat is present in special-status animal study area, although CNDDB reports no extant occurrences within 10 miles of the project footprint (CDFW 2016).

Common Name	Scientific Name	Federal	State	Potential to Occur <sup>3</sup>		
		Status <sup>1</sup>	Status <sup>2</sup>	Site 6 – El Nido	Site 7 – Wilson	Site 7 – Le Grand Junction/Sandy Mush Road
Coast horned lizard	Phrynosoma blainvillii	_	SSC	High: Potentially suitable California annual grassland and valley sink scrub habitats are present in the special-status animal study area. CNDDB reports one extant occurrence within 10 miles of the project footprint (CDFW 2016).	Unlikely: Potentially suitable California annual grassland and valley sink scrub habitats are not present in the special-status animal study area. CNDDB reports no extant occurrences within 10 miles of the project footprint (CDFW 2016).	Unlikely: Potentially suitable California annual grassland habitat is present in special-status animal study area, although CNDDB reports no extant occurrences within 10 miles of the project footprint (CDFW 2016).
giant garter snake	Thamnophis gigas	Т	Т	Moderate: Potentially suitable constructed watercourse habitat, rice fields and small freshwater marsh (0.01 acres) in the Panoche area are present in the special-status animal study area; however, the constructed watercourses and lack vegetative cover. CNDDB reports 11 extant occurrences within 10 miles of the project footprint (CDFW 2016).	Unlikely: Potentially suitable constructed watercourse habitat within the special-status animal study area; however, these watercourses have no vegetative cover or suitable basking sites. CNDDB reports one historic (1908) possibly extirpated occurrence within 10 miles of the project footprint (CDFW 2016).	Low: Potentially suitable freshwater marsh, natural watercourse and constructed watercourse and associated upland habitat within the special-status animal study area; however, CNDDB reports one historic (1908) possibly extirpated occurrence within 10 miles of the project footprint (CDFW 2016).
Birds	<u>'</u>	1	•	!	<u> </u>	
Accipitriformes						
Golden eagle (nesting and wintering)	Aquila chrysaetos	BGEPA	FP	High: Potentially moderately suitable foraging (e.g., California annual grassland and pasture) habitat is present in the special-status animal study area. CNDDB reports 2 occurrences within 10 miles of the project footprint (CDFW 2016).	Moderate: Potentially moderately suitable foraging (e.g., pasture) habitat is present in the special-status animal study area. CNDDB reports no occurrences within 10 miles of the project footprint (CDFW 2016).	Moderate: Potentially moderately suitable foraging (e.g., California annual grassland and pasture) habitat is present in the special-status animal study area. CNDDB reports no occurrences within 10 miles of the project footprint (CDFW 2016).

Common Name	Scientific Name	Federal	State	Potential to Occur <sup>3</sup>		
		Status <sup>1</sup>	Status <sup>2</sup>	Site 6 – El Nido	Site 7 – Wilson	Site 7 – Le Grand Junction/Sandy Mush Road
Swainson's hawk (nesting)	Buteo swainsoni	_	Т	High: Potentially suitable foraging (e.g., row crops and pasture) habitat is present in the special-status animal study area. May also nest in adjacent trees. CNDDB reports 36 occurrences within 10 miles of the project footprint (CDFW 2016).	High: Potentially suitable foraging (e.g., field crops, row crops, pasture) habitat is present in the special-status animal study area. May also nest in adjacent trees. CNDDB reports 19 occurrences within 10 miles of the project footprint (CDFW 2016).	High: Potentially suitable foraging (e.g., California annual grassland, row crops and pasture) habitat, as well as suitable riparian habitat for nesting are present in the special-status animal study area. CNDDB reports 52 occurrences within 10 miles of the project footprint (CDFW 2016). In addition, the species was observed in the study area during field surveys on April 14, 2016.
Northern harrier (nesting)	Circus cyaneus	_	SSC	High: Potentially suitable foraging (e.g., California annual grassland, freshwater marsh row crops and pasture) habitat and potentially suitable nesting habitat (California annual grasslands, freshwater marsh) are present in the special-status animal study area. CNDDB reports 2 occurrences within 10 miles of the project footprint (CDFW 2016).	Moderate: Potentially moderately suitable foraging (e.g., field crops, row crops, pasture) habitat is present in the special-status animal study area. CNDDB reports one occurrence within 10 miles of the project footprint (CDFW 2016).	High: Potentially suitable foraging (e.g., California annual grassland, vernal pool field crops, row crops and pasture) habitat, as well as suitable riparian, and California annual grassland habitat for nesting are present in the special-status animal study area. CNDDB reports one occurrence within 10 miles of the project footprint (CDFW 2016).
White-tailed kite (nesting)	Elanus leucurus	_	FP	High: Potentially suitable foraging (e.g., row crops and pasture) habitat is present in the special-status animal study area. May also nest in adjacent trees. CNDDB reports no occurrences within 10 miles of the project footprint (CDFW 2016).	High: Potentially suitable foraging (e.g., field crops, row crops, pasture) habitat is present in the special-status animal study area. May also nest in adjacent trees. CNDDB reports no occurrences within 10 miles of the project footprint (CDFW 2016).	High: Potentially suitable foraging (e.g., California annual grassland, row crops and pasture) habitat, as well as suitable riparian habitat for nesting are present in the special-status animal study area. CNDDB reports no occurrences within 10 miles of the project footprint (CDFW 2016).

Common Name	Scientific Name	Federal	State	Potential to Occur <sup>3</sup>		
		Status <sup>1</sup>	Status <sup>2</sup>	Site 6 – El Nido	Site 7 – Wilson	Site 7 – Le Grand Junction/Sandy Mush Road
Bald eagle (nesting and wintering)	Haliaeetus leucocephalus	BGEPA	FP	Unlikely: No potentially suitable riverine or riparian habitat within the special-status animal study area.	Unlikely: No potentially suitable riverine or riparian habitat within the special-status animal study area.	High: Potentially suitable natural watercourse and riparian habitats are present in the special-status animal study area. CNDDB reports 2 occurrences within 10 miles of the project footprint (CDFW 2016).
Anseriformes						
Redhead (nesting)	Aythya americana	_	SSC	Moderate: A small (0.01 acre) freshwater marsh in the Panoche area and constructed basin habitat within the special-status animal study area.	Unlikely: No potentially suitable freshwater marsh or constructed basin habitat within the special-status animal study area.	High: Potentially suitable natural watercourse constructed basin and freshwater marsh habitats are present in the special-status animal study area.
Barrow's goldeneye (nesting)	Bucephala islandica	_	SSC	Moderate: A small (0.01 acre) freshwater marsh in the Panoche area and constructed basin habitat within the special-status animal study area.	Unlikely: No potentially suitable freshwater marsh or constructed basin habitat within the special-status animal study area.	High: Potentially suitable natural watercourse constructed basin and freshwater marsh habitats are present in the special-status animal study area.
Fulvous whistling- duck (nesting)	Dendrocygna bicolor	_	SSC	Moderate: A small (0.01 acre) freshwater marsh in the Panoche area and constructed basin habitat within the special-status animal study area.	Unlikely: No potentially suitable freshwater marsh or constructed basin habitat within the special-status animal study area.	High: Potentially suitable natural watercourse constructed basin and freshwater marsh habitats are present in the special-status animal study area.
harlequin duck (nesting)	Histrionicus	_	SSC	Unlikely: No potentially suitable freshwater marsh or constructed basin habitat within the special-status animal study area. The habitat study area is beyond the known range for this species.	Unlikely: No potentially suitable freshwater marsh or constructed basin habitat within the special-status animal study area. The habitat study area is beyond the known range for this species.	Unlikely: No potentially suitable freshwater marsh or constructed basin habitat within the special-status animal study area. The habitat study area is beyond the known range for this species.

Common Name	Scientific Name	Federal	State	Potential to Occur <sup>3</sup>		
		Status <sup>1</sup>	Status <sup>2</sup>	Site 6 – El Nido	Site 7 – Wilson	Site 7 – Le Grand Junction/Sandy Mush Road
Apodiformes						
Costa's hummingbird (nesting)	Calypte costae	BCC	_	Moderate: Potentially suitable agricultural and natural land cover types are present in the special-status animal study area.	Moderate: Potentially suitable agricultural and natural land cover types are present in the special-status animal study area.	Moderate: Potentially suitable agricultural and natural land cover types are present in the special-status animal study area.
Cathartiformes		·				
California Condor	Gymnogyps californianus	E	Е	Unlikely: The RSA is outside of the known range of this species and CNDDB reports no occurrences within 10 miles of the project footprint (CDFW 2016).	Unlikely: The RSA is outside of the known range of this species and CNDDB reports no occurrences within 10 miles of the project footprint (CDFW 2016).	Unlikely: The RSA is outside of the known range of this species and CNDDB reports no occurrences within 10 miles of the project footprint (CDFW 2016).
Charadriiformes						
Red knot (migrating)	Calidris canutus	BCC	_	Moderate: A small (0.01 acre) freshwater marsh in the Panoche area and constructed basin foraging habitat within the special-status animal study area.	Unlikely: No potentially suitable freshwater marsh or constructed basin habitat within the special-status animal study area.	High: Potentially suitable constructed basin, vernal pool and seasonal wetland foraging habitats are present in the special-status animal study area.
Snowy plover (nesting)	Charadrius alexandrinus	Т	SSC	Moderate: A small (0.01 acre) freshwater marsh in the Panoche area and constructed basin habitat within the special-status animal study area.	Unlikely: No potentially suitable freshwater marsh or constructed basin habitat within the special-status animal study area.	High: Potentially suitable constructed basin, vernal pool and seasonal wetland habitats are present in the special-status animal study area.
Mountain plover (migrating)	Charadrius montanus	BCC	SSC	Moderate: Potentially suitable California annual grassland and agricultural foraging habitats are present in the special-status animal study area.	Moderate: Potentially suitable California annual grassland and agricultural foraging habitats are present in the special-status animal study area.	High: Potentially suitable California annual grassland and agricultural foraging habitats are present in the special-status animal study area.

Common Name	Scientific Name	Federal		Potential to Occur <sup>3</sup>		
		Status <sup>1</sup>		Site 6 – El Nido	Site 7 – Wilson	Site 7 – Le Grand Junction/Sandy Mush Road
black tern (nesting)	Chlidonias niger	_	SSC	Moderate: A small (0.01 acre) freshwater marsh in the Panoche area and constructed basin habitat within the special-status animal study area.	Unlikely: No potentially suitable freshwater marsh or constructed basin habitat within the special-status animal study area.	Moderate: Potentially moderately suitable constructed basin and freshwater marsh habitats are present in the special-status animal study area.
Short-billed dowitcher (migrating)	Limnodromus griseus	BCC	_	Unlikely: A small (0.01 acre) freshwater marsh in the Panoche area and constructed basin foraging habitat within the special-status animal study area; however, this freshwater marsh habitat is outside of the species known range.	Unlikely: No potentially suitable seasonal wetland, vernal pool or constructed basin habitat within the special-status animal study area.	Unlikely: Potentially suitable constructed basin, vernal pool and seasonal wetland foraging habitats are present in the special-status animal study area; however, this freshwater marsh habitat is outside of the species known range.
Marbled godwit (migrating)	Limosa fedoa	BCC	_	Low: A small (0.01 acre) freshwater marsh in the Panoche area and constructed basin foraging habitat within the special-status animal study area; however, this freshwater marsh is just over 10 miles from the known range of the species.	Unlikely: No potentially suitable seasonal wetland, vernal pool or constructed basin habitat within the special-status animal study area.	High: Potentially suitable constructed basin, vernal pool and seasonal wetland foraging habitats are present in the special-status animal study area.
Long-billed curlew (migrating)	Numenius americanus	BCC	_	Moderate: A small (0.01 acre) freshwater marsh in the Panoche area, as well as California annual grassland, agricultural and constructed basin foraging habitat within the special-status animal study area.	Unlikely: No potentially suitable seasonal wetland, vernal pool or constructed basin habitat within the special-status animal study area.	High: Potentially suitable constructed basin, vernal pool and seasonal wetland foraging habitats are present in the special-status animal study area.

Common Name	Scientific Name	Federal	State Status <sup>2</sup>	Potential to Occur <sup>3</sup>		
		Status <sup>1</sup>		Site 6 – El Nido	Site 7 – Wilson	Site 7 – Le Grand Junction/Sandy Mush Road
Whimbrel (migrating)	Numenius phaepus	ВСС	_	Moderate: A small (0.01 acre) freshwater marsh in the Panoche area, as well as California annual grassland, agricultural and constructed basin habitat within the special-status animal study area.	Unlikely: No potentially suitable seasonal wetland, vernal pool or constructed basin habitat within the special-status animal study area.	High: Potentially suitable constructed basin, vernal pool and seasonal wetland foraging habitats are present in the special-status animal study area. In addition, the species was observed in the study area during field surveys on April 14, 2016.
Cuculiformes						
Western yellow- billed cuckoo (nesting)	Coccyzus americanus occidentalis	Т	E	Unlikely: No potentially suitable riparian habitat within the special-status animal study area.	Unlikely: No potentially suitable riparian habitat within the special-status animal study area.	Low: Potentially suitable riparian habitat within the special-status animal study area; however, the project footprint is outside of the current range of this species (Authority and FRA 2012).
Falconiformes	•	'	,			
Prairie falcon (nesting)	Falco columbarius	BCC	_	Unlikely: No potentially suitable cliffs for nesting habitat within the special-status animal study area. CNDDB reports 9 occurrences within 10 miles of the project footprint (CDFW 2016).	Unlikely: No potentially suitable cliffs for nesting habitat within the special-status animal study area.	Unlikely: No potentially suitable cliffs for nesting habitat within the special-status animal study area.
American peregrine falcon (nesting)	Falco peregrinus	BCC	FP	Unlikely: No potentially suitable riparian habitat within the special-status animal study area.	Unlikely: No potentially suitable riparian habitat within the special-status animal study area.	Moderate: Potentially suitable riparian habitat within the special-status animal study area. CNDDB reports no occurrences within 10 miles of the project footprint (CDFW 2016).
Gruiformes						
Lesser sandhill crane (wintering)	Antigone canadensis	_	SSC	Moderate: A small (0.01 acre) freshwater marsh in the Panoche area, as well as California annual grassland, pasture and constructed basin habitat within the special-status animal study area.	Moderate: Potentially suitable pasture habitat within the special-status animal study area.	High: Potentially suitable habitat (e.g., constructed basin, California annual grassland, pasture, vernal pool and seasonal wetland) are present in the special-status animal study area.

Common Name	Scientific Name	Federal	State	Potential to Occur <sup>3</sup>		
		Status <sup>1</sup>	Status <sup>2</sup>	Site 6 – El Nido	Site 7 – Wilson	Site 7 – Le Grand Junction/Sandy Mush Road
Greater sandhill crane (wintering)	Antigone Canadensis tabida	_	Т	Moderate: A small (0.01 acre) freshwater marsh in the Panoche area, as well as California annual grassland, pasture and constructed basin habitat within the special-status animal study area.	Moderate: Potentially suitable pasture habitat within the special-status animal study area.	High: Potentially suitable habitat (e.g., constructed basin, California annual grassland, pasture, vernal pool and seasonal wetland) are present in the special-status animal study area.
Yellow rail	Coturnicops noveboracensis	_	SSC	Unlikely: A small (0.01 acre) freshwater marsh in the Panoche area and constructed basin habitat within the special-status animal study area; however, project footprint presumed to be outside of species range (Shuford and Gardali 2008), one historic (1911) CNDDB record within 10 miles of project footprint (CDFW 2016).	Unlikely: No potentially suitable freshwater marsh or constructed basin habitat within the special-status animal study area.	Unlikely: Potentially suitable freshwater marsh and constructed basin habitat within the special-status animal study area; however, project footprint presumed to be outside of species range (Shuford and Gardali 2008).
Passeriformes	1					1
Tricolored blackbird (nesting colony)	Agelaius tricolor	BCC	SSC	High: Potentially suitable habitat (e.g., constructed basin, California annual grassland, pasture, freshwater marsh, field crops) are present in the special-status animal study area. CNDDB reports 18 occurrences within 10 miles of the project footprint (CDFW 2016).	High: Potentially suitable habitat (e.g., pasture, field crops) are present in the special-status animal study area. CNDDB reports 12 occurrences within 10 miles of the project footprint (CDFW 2016).	High: Potentially suitable habitat (e.g., constructed basin, California annual grassland, pasture, vernal pool, seasonal wetland, and field crops) are present in the special-status animal study area. CNDDB reports 20 occurrences within 10 miles of the project footprint (CDFW 2016).
Grasshopper sparrow (nesting)	Ammodramus savannarum	_	SSC	Moderate: Potentially suitable California annual grassland, and pasture habitat is present in the special-status animal study area.	Moderate: Potentially suitable pasture habitat is present in the special-status animal study area.	Moderate: Potentially suitable California annual grassland, and pasture habitat is present in the special-status animal study area.

Common Name	Scientific Name	Federal	State Status <sup>2</sup>	Potential to Occur <sup>3</sup>		
		Status <sup>1</sup>		Site 6 – El Nido	Site 7 – Wilson	Site 7 – Le Grand Junction/Sandy Mush Road
Lawrence's goldfinch (nesting)	Carduelis lawrencei	BCC	_	Moderate: Potentially suitable agricultural and natural land cover types are present in the special-status animal study area.	Moderate: Potentially suitable agricultural and natural land cover types are present in the special-status animal study area.	Moderate: Potentially suitable agricultural and natural land cover types are present in the special-status animal study area.
Yellow-breasted chat (nesting)	Icteria virens	_	SSC	Unlikely: No potentially suitable riparian habitat within the special-status animal study area.	Unlikely: No potentially suitable riparian habitat within the special-status animal study area.	High: Potentially suitable riparian habitat within the special-status animal study area. CNDDB reports 2 occurrences within 10 miles of the project footprint (CDFW 2016).
Loggerhead shrike (nesting)	Lanius Iudovicianus	BCC	SSC	Moderate: Potentially suitable California annual grassland, field crop, row crop, and pasture habitat is present in the special-status animal study area.	Moderate: Potentially suitable pasture and field crop habitat is present in the special-status animal study area.	Moderate: Potentially suitable California annual grassland, field crop, row crop, and pasture habitat is present in the special-status animal study area.
Song sparrow ("Modesto" population)	Melospiza melodia	_	SSC	Moderate: Potentially suitable habitat (e.g., constructed basin, freshwater marsh) are present in the special-status animal study area.	Unlikely: No potentially suitable freshwater marsh, constructed basin, or riparian habitat within the special-status animal study area.	Moderate: Potentially suitable habitat (e.g., constructed basin, vernal pool and seasonal wetland) are present in the special-status animal study area.
Yellow-billed magpie (nesting & communal roosts)	Pica nuttalli	BCC	_	Moderate: Potentially suitable habitat (e.g., constructed basin, freshwater marsh) are present in the special-status animal study area.	Unlikely: No potentially suitable freshwater marsh, constructed basin, natural watercourse or riparian habitat within the special-status animal study area.	Moderate: Potentially suitable habitat (e.g., constructed basin, natural watercourse, riparian and freshwater marsh) are present in the special-status animal study area.
Spotted towhee	Pipilo maculates	BCC	_	Unlikely: No potentially suitable riparian habitat within the special-status animal study area.	Unlikely: No potentially suitable riparian habitat within the special-status animal study area.	Moderate: Potentially suitable riparian habitat is present in the special-status animal study area.

Common Name	Scientific Name	Federal	State	Potential to Occur <sup>3</sup>		
		Status <sup>1</sup>	Status <sup>2</sup>	Site 6 – El Nido	Site 7 – Wilson	Site 7 – Le Grand Junction/Sandy Mush Road
Oregon vesper Sparrow (wintering)	Pooecetes gramineus affinis	_	SSC	Moderate: Potentially suitable California annual grassland, field crop, row crop, and pasture habitat is present in the special-status animal study area.	Moderate: Potentially suitable pasture and field crop habitat is present in the special-status animal study area.	Moderate: Potentially suitable California annual grassland, field crop, row crop, and pasture habitat is present in the special-status animal study area.
Purple martin (nesting)	Progne subis	_	SSC	Unlikely: No potentially suitable riparian habitat within the special-status animal study area.	Unlikely: No potentially suitable riparian habitat within the special-status animal study area.	Moderate: Potentially suitable riparian habitat within the special-status animal study area.
Yellow warbler (nesting)	Setophaga petechia	_	SSC	Unlikely: No potentially suitable riparian habitat within the special-status animal study area.	Unlikely: No potentially suitable riparian habitat within the special-status animal study area.	Moderate: Potentially suitable riparian habitat within the special-status animal study area.
Least Bell's vireo (nesting)	Vireo bellii pusillus	Е	Е	Unlikely: No potentially suitable riparian habitat within the special-status animal study area.	Unlikely: No potentially suitable riparian habitat within the special-status animal study area.	Moderate: Potentially suitable riparian habitat within the special-status animal study area.
Yellow-headed blackbird (nesting)	Xanthocephalus xanthocephalus	_	SSC	Moderate: Potentially suitable California annual grassland, field crop, and pasture habitat is present in the special-status animal study area.	Moderate: Potentially suitable pasture and field crop habitat is present in the special-status animal study area.	Moderate: Potentially suitable California annual grassland, vernal pool, seasonal wetland, field crop, and pasture habitat is present in the special-status animal study area.
Pelecaniformes		•	-	<u>'</u>		1
Least bittern (nesting)	Ixbrychus exilis	_	SSC	Moderate: A small (0.01 acre) freshwater marsh in the Panoche area, as well as constructed basin habitat within the special-status animal study area.	Unlikely: No potentially suitable, natural watercourse, riparian, constructed basin or freshwater marsh habitat within the special-status animal study area.	Moderate: Potentially suitable, natural watercourse, riparian, constructed and freshwater marsh habitat within the special-status animal study area.

Common Name	Scientific Name	Federal Status <sup>1</sup>	State Status <sup>2</sup>	Potential to Occur <sup>3</sup>			
				Site 6 – El Nido	Site 7 – Wilson	Site 7 – Le Grand Junction/Sandy Mush Road	
American white pelican (nesting colony)	Pelecanus erythrorhynchos	_	SSC	Moderate: A small (0.01 acre) freshwater marsh in the Panoche area, as well as constructed basin habitat within the special-status animal study area.	Unlikely: No potentially suitable, natural watercourse, riparian, constructed basin or freshwater marsh habitat within the special-status animal study area.	Moderate: Potentially suitable, natural watercourse, riparian, constructed and freshwater marsh habitat within the special-status animal study area.	
Piciformes	•		•				
Lewis's woodpecker (nesting)	Melanerpes lewis	ВСС	_	Unlikely: No potentially suitable open forest and woodland habitat occurs within the special-status animal study area.	Unlikely: No potentially suitable open forest and woodland habitat occurs within the special-status animal study area.	Unlikely: No potentially suitable open forest and woodland habitat occurs within the special-status animal study area.	
Nuttall's woodpecker	Picoides nuttallii	BCC	_	Unlikely: No potentially suitable oak woodland habitat occurs within the special-status animal study area.	Unlikely: No potentially suitable oak woodland habitat occurs within the special-status animal study area.	Moderate: Potentially suitable riparian habitat occurs within the special-status animal study area.	
Strigiformes		•					
Short-eared owl (nesting)	Asio flammeus	_	SSC	Moderate: Potentially suitable California annual grassland, field crop, and pasture habitat is present in the special-status animal study area. CNDDB reports one occurrence within 10 miles of the project footprint (CDFW 2016).	Moderate: Potentially suitable pasture and field crop habitat is present in the special-status animal study area.	Moderate: Potentially suitable California annual grassland, vernal pool, seasonal wetland, field crop, and pasture habitat is present in the special-status animal study area.	
Long-eared owl (nesting)	Asio otus	_	SSC	Moderate: Potentially suitable California annual grassland, field crop, orchard and pasture habitat is present in the special-status animal study area.	Moderate: Potentially suitable pasture, orchard and field crop habitat is present in the special-status animal study area.	Moderate: Potentially suitable California annual grassland, vernal pool, seasonal wetland, field crop, orchard, riparian and pasture habitat is present in the special-status animal study area.	

Common Name	Scientific Name	Federal Status <sup>1</sup>	State Status <sup>2</sup>	Potential to Occur <sup>3</sup>			
				Site 6 – El Nido	Site 7 – Wilson	Site 7 – Le Grand Junction/Sandy Mush Road	
Western burrowing owl (burrowing sites)	Athene cunicularia	ВСС	SSC	Moderate: Potentially suitable California annual grassland, field crop, ruderal and pasture habitat is present in the special-status animal study area. CNDDB reports 11 occurrences within 10 miles of the project footprint (CDFW 2016).	Moderate: Potentially suitable pasture, ruderal and field crop habitat is present in the special-status animal study area. CNDDB reports 2 occurrences within 10 miles of the project footprint (CDFW 2016).	Moderate: Potentially suitable California annual grassland, field crop, ruderal, and pasture habitat is present in the special-status animal study area. CNDDB reports 14 occurrences within 10 miles of the project footprint (CDFW 2016).	
Mammals							
Nelson's antelope squirrel	Ammospermophilus nelsoni	_	Т	High: Potentially suitable California annual grassland, and valley sink scrub habitat is present in the special-status animal study area. CNDDB reports 21 occurrences within 10 miles of the project footprint (CDFW 2016).	Unlikely: No potentially suitable California annual grassland or valley sink scrub habitat is present in the special-status animal study area.	Unlikely: Potentially suitable California annual grassland, habitat is present in the special-status animal study area. However, CNDDB reports no occurrences within 10 miles of the project footprint (CDFW 2016).	
Pallid bat	Antrozous pallidus	_	SSC	High: Potentially suitable California annual grassland and agricultural habitat is present in the special-status animal study area. CNDDB reports one occurrence within 10 miles of the project footprint (CDFW 2016).	Moderate: Potentially suitable agricultural habitat is present in the special-status animal study area.	High: Potentially suitable riparian, California annual grassland, and agricultural habitat is present in the special-status animal study area. CNDDB reports 7 occurrences within 10 miles of the project footprint (CDFW 2016).	
Ringtail	Bassariscus astutus	_	FP	Unlikely: No potentially suitable riparian habitat is present in the special-status animal study area.	Unlikely: No potentially suitable riparian habitat is present in the special-status animal study area.	Moderate: There is potentially suitable riparian habitat in the special-status animal study area. CNDDB reports no occurrences within 10 miles of the project footprint (CDFW 2016).	
Townsend's big- eared bat	Corynorhinus townsendii	_	SSC	Unlikely: No potentially suitable woodland (Bolster 1998) or riparian habitat is present in the special-status animal study area.	Unlikely: No potentially suitable woodland (Bolster 1998) or riparian habitat is present in the special-status animal study area.	Moderate: Potentially suitable riparian habitat is present in the special-status animal study area. CNDDB reports 2 occurrences within 10 miles of the project footprint (CDFW 2016).	

Common Name	Scientific Name	Federal Status <sup>1</sup>	State Status <sup>2</sup>	Potential to Occur <sup>3</sup>			
				Site 6 – El Nido	Site 7 – Wilson	Site 7 – Le Grand Junction/Sandy Mush Road	
Giant kangaroo rat	Dipodomys ingens	Е	E	High: Potentially suitable California annual grassland, and valley sink scrub habitat is present in the special-status animal study area. CNDDB reports 17 occurrences within 10 miles of the project footprint (CDFW 2016).	Unlikely: No potentially suitable California annual grassland or valley sink scrub habitat is present in the special-status animal study area.	Unlikely: Potentially suitable California annual grassland, habitat is present in the special-status animal study area. However, CNDDB reports no occurrences within 10 miles of the project footprint (CDFW 2016).	
Fresno kangaroo rat	Dipodomys nitratoides exilis	Е	E	Unlikely: Potentially suitable California annual grassland, and valley sink scrub habitat is present in the special-status animal study area. However, CNDDB reports no occurrences within 10 miles of the project footprint (CDFW 2016) and the project is outside of the known range of the species.	Unlikely: No potentially suitable California annual grassland or valley sink scrub habitat is present in the special-status animal study area.	Unlikely: Potentially suitable California annual grassland, habitat is present in the special-status animal study area. However, CNDDB reports no occurrences within 10 miles of the project footprint (CDFW 2016) and the project is outside of the known range of the species.	
Western mastiff bat	Eumops perotis californicus	_	SSC	High: Potentially suitable California annual grassland and ruderal habitat is present in the special-status animal study area. CNDDB reports one occurrence within 10 miles of the project footprint (CDFW 2016).	Moderate: Potentially suitable ruderal habitat is present in the special-status animal study area. CNDDB reports one occurrence within 10 miles of the project footprint (CDFW 2016).	High: Potentially suitable riparian, ruderal, and California annual grassland habitat is present in the special-status animal study area. CNDDB reports 7 occurrences within 10 miles of the project footprint (CDFW 2016).	
Western red bat	Lasiurus blossevillii	_	SSC	High: Potentially suitable commercial/industrial, residential and agricultural habitat is present in the special-status animal study area. CNDDB reports one occurrence within 10 miles of the project footprint (CDFW 2016).	Moderate: Potentially suitable commercial/industrial, residential and agricultural habitat is present in the special-status animal study area.	High: Potentially suitable riparian, commercial/industrial, residential and agricultural habitat is present in the special-status animal study area. CNDDB reports 6 occurrences within 10 miles of the project footprint (CDFW 2016).	

Common Name	Scientific Name	Federal Status <sup>1</sup>	State Status <sup>2</sup>	Potential to Occur <sup>3</sup>			
				Site 6 – El Nido	Site 7 – Wilson	Site 7 – Le Grand Junction/Sandy Mush Road	
American badger	Taxidea taxus	_	SSC	High: Potentially suitable California annual grassland and pasture habitat is present in the special-status animal study area. CNDDB reports 5 occurrences within 10 miles of the project footprint (CDFW 2016).	High: Potentially suitable pasture, habitat is present in the special-status animal study area. CNDDB reports one occurrence within 10 miles of the project footprint (CDFW 2016).	High: Potentially suitable California annual grassland, riparian, and pasture habitat is present in the special-status animal study area. CNDDB reports 2 occurrences within 10 miles of the project footprint (CDFW 2016).	
San Joaquin kit fox	Vulpes macrotis mutica	E	Т	Moderate: Potentially suitable California annual grassland and pasture habitat is present in the special-status animal study area. CNDDB reports 31 occurrences within 10 miles of the project footprint (CDFW 2016).	Moderate: Potentially suitable pasture habitat is present in the special-status animal study area. CNDDB reports 3 occurrences within 10 miles of the project footprint (CDFW 2016).	Moderate: Potentially suitable California annual grassland and pasture habitat is present in the special-status animal study area. CNDDB reports 8 occurrences within 10 miles of the project footprint (CDFW 2016).	

Notes:

Federal Status<sup>1</sup>

C(E) = Candidate for Endangered listing status

C(T) = Candidate for Threatened listing status

C(T/E) = Candidate for Threatened or Endangered listing status

SC = Special Concern

E = Endangered

T = Threatened

BGEPA = Protected under the Bald and Golden Eagle Protection Act

BCC = Birds of Conservation Concern designated by the U.S. Fish and Wildlife Service.

State Status<sup>2</sup>

E = Endangered

T = Threatened

CT = Candidate for Threatened listing status

SSC = California Species of Special Concern designated by the California Department of Fish and Game.

FP = Fully Protected species designated by the California Department of Fish and Game.

CDFW = California Department of Fish and Game

CNDDB = California Natural Diversity Database

RSA = Resource study area

USFWS = U.S. Fish and Wildlife Service

Potential to Occur<sup>3</sup>

High: RSA is in species range; occurrences present within 10 miles of RSA; habitat present in

Moderate: RSA is on margin of species range and occurrences present within 10 miles of RSA, or RSA is in species range and only historic

occurrences present within 10 miles of RSA; habitat present in RSA

Low: RSA is in species range; no occurrences present within 10 miles of RSA; habitat present in RSA

Unlikely: RSA is outside of species range or no habitat present in RSA

RSA = Resource study area

Source: Zeiner et al.,1990.

California High-Speed Rail Authority Electrical Interconnections and Network Upgrades: Sites 6 and 7

Biological Resources Survey Summary