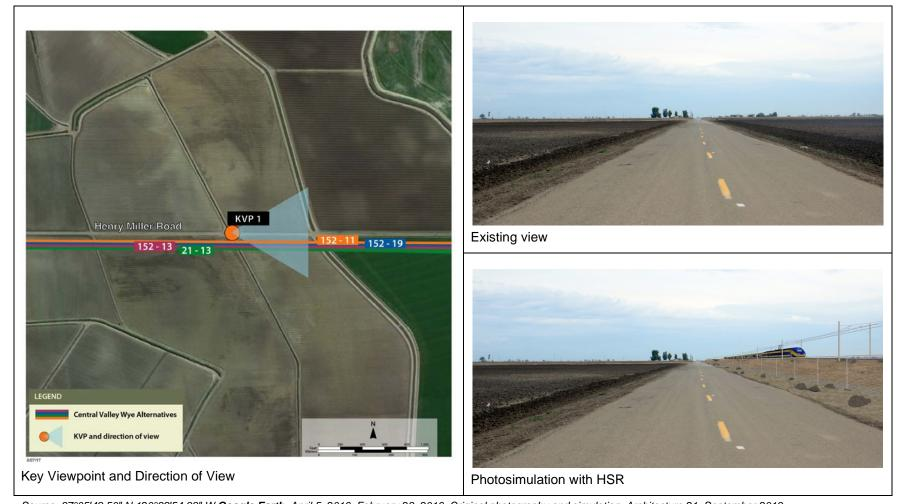


APPENDIX 3.16-B: AESTHETICS AND VISUAL QUALITY KEY VIEWPOINTS




This appendix provides an aerial map locating each Key Viewpoint analyzed in the Aesthetics and Visual Resources Technical Report and images depicting the existing view and a photosimulation of the same view with the Central Valley Wye alternatives.



Source: 37°05'48.50" N 120°39'54.88" W Google Earth. April 5, 2016. February 23, 2016. Original photography and simulation, Architecture 21, September 2013

Figure B-1 KVP#1 – Henry Miller Road, SR 152 (North) to Road 13, SR 152 (North) to Road 19, and SR 152 (North) to Road 11 Wye Alternative

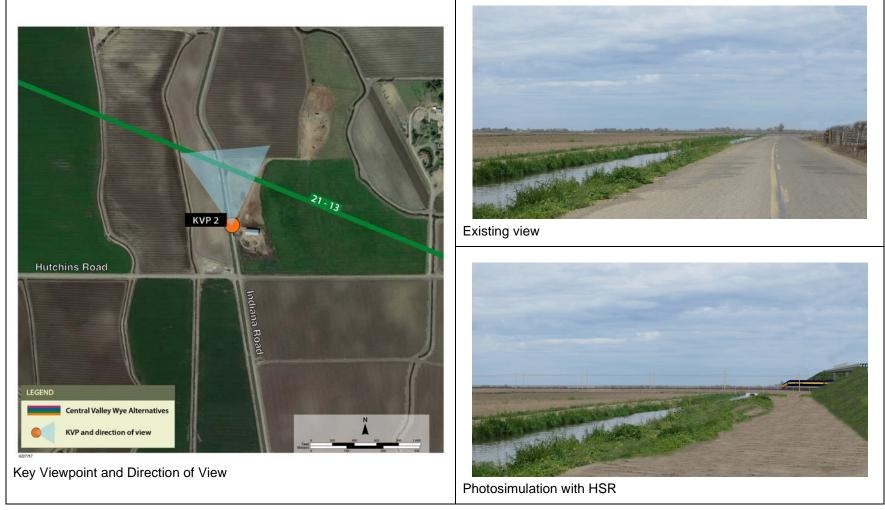




Source: 37°05'48.50" N 120°39'54.88" W Google Earth. April 5, 2015. February 23, 2016. Original photography and simulation, Architecture 21, September 2013

Figure B-2 KVP#1 - Henry Miller Road, Avenue 21 to Road Wye Alternative

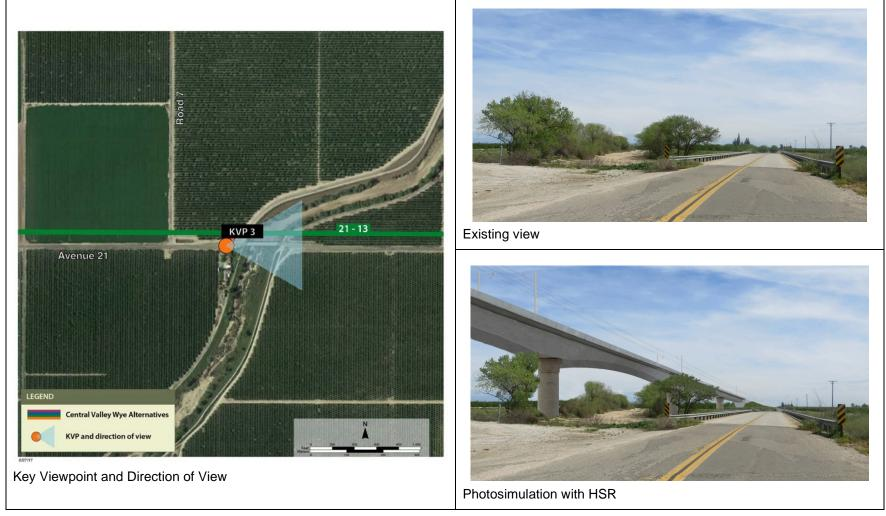




Source: 37°05'00.53" N 120°36'02.22" W Google Earth. April 5, 2015. February 23, 2016. Original photography and simulation, Architecture 21, September 2013

Figure B-3 KVP#2 – Indiana Road, Avenue 21 to Road 13 Wye Alternative





Source: 37°03'14.18" N 120°25'00.45" W Google Earth. March 18, 2015. February 23, 2016. Original photography and simulation, Architecture 21, September 2013

Figure B-4 KVP#3 – Avenue 21 near Road 7, Avenue 21 to Road 13 Wye Alternative







Existing view



Photosimulation with HSR

Source: 37°09'28.28" N 120°16'33.80" W Google Earth. March 18, 2015. February 23, 2016. Original photography and simulation, Architecture 21, September 2013

Figure B-5 KVP#4 - South Minturn Road, SR 152 (North) to Road 19 Wye Alternative





Key Viewpoint and Direction of View



Existing view



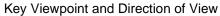
Photosimulation with HSR

Source: 37°05'17.92" N 120°11'37.67" W Google Earth. March 18, 2015. February 23, 2016. Original photography and simulation, Architecture 21, September 2013

Figure B-6 KVP#5 - Road 19 1/2, SR 152 (North) to Road 13, SR 152 (North) to Road 19, and SR 152 (North) to Road 11 Wye Alternatives









Existing view

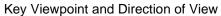


Source: 37°05'04.76" N 120°11'43.15" W Google Earth. March 18, 2015. February 23, 2016. Original photography and simulation, Architecture 21, September 2013

Figure B-7 KVP#6 – Avenue 23 near Road 19 1/2, SR 152 (North) to Road 13 and SR 152 (North) to Road 11 Wye Alternatives










Existing view



Source: 37°05'04.76" N 120°11'43.15" W Google Earth. March 18, 2015. February 23, 2016. Original photography and simulation, Architecture 21, September 2013

Figure B-8 KVP#6 - Avenue 23 near Road 19 1/2, SR 152 (North) to Road 19 Wye Alternative

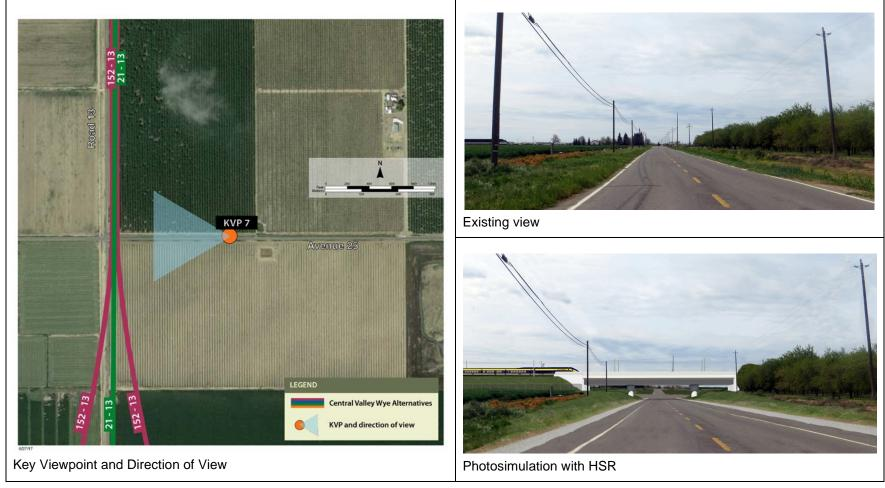




Source: 37°06'50.81" N 120°18'22.86" W Google Earth. March 18, 2015. February 23, 2016. Original photography and simulation, Architecture 21, September 2013

Figure B-9 KVP#7 – Avenue 25 near Road 13, SR 152 (North) to Road 13 Wye Alternative

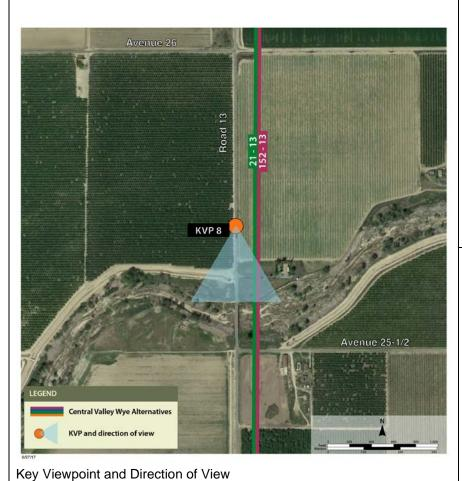




Source: 37°06'50.81" N 120°18'22.86" W Google Earth. March 18, 2015. February 23, 2016. Original photography and simulation, Architecture 21, September 2013

Figure B-10 KVP#7 – Avenue 25 near Road 13, Avenue 21 to Road 13 Wye Alternative







Existing view



Photosimulation with HSR

Source: 37°07'23.96" N 120°18'39.42" W Google Earth. March 18, 2015. February 23, 2016. Original photography and simulation, Architecture 21, September 2013

Figure B-11 KVP#8 -Road 13 near Avenue 25 1/2, SR 152 (North) to Road 13 Wye Alternative







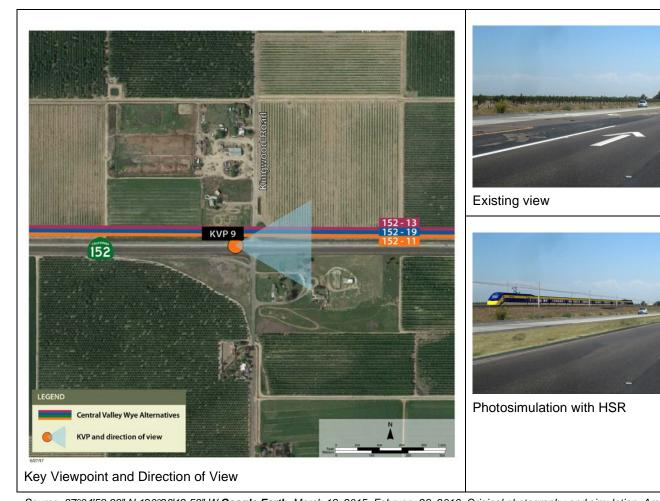
Key Viewpoint and Direction of View

Photosimulation with HSR

Source: 37°07′23.96″ N 120°18′39.42″ W Google Earth. March 18, 2015. February 23, 2016. Original photography and simulation, Architecture 21, September 2013

Figure B-12 KVP#8 – Road 13 near Avenue 25 1/2, Avenue 21 to Road 13 Wye Alternative





Source: 37°04'58.33" N 120°26'12.53" W Google Earth. March 18, 2015. February 23, 2016. Original photography and simulation, Architecture 21, September 2013

Figure B-13 KVP#9 – SR 152 at Kingwood Road, SR 152 (North) to Road 13, SR 152 (North) to Road 19, and SR 152 (North) to Road 11

Wye Alternatives







Existing view



Photosimulation with HSR

Source: 37°05′06.81″ N 120°13′32.14″ W Google Earth. March 18, 2015. February 23, 2016. Original photography and simulation, Architecture 21, September 2013

Figure B-14 KVP#10 - SR 152 near Road 17 1/2, SR 152 (North) to Road 13 and SR 152 (North) to Road 11 Wye Alternatives







Existing view




Key Viewpoint and Direction of View

Source: 37°05'06.81" N 120°13'32.14" W Google Earth. March 18, 2015. February 23, 2016. Original photography and simulation, Architecture 21, September 2013

Figure B-15 KVP#10 – SR 152 near Road 17 1/2, SR 152 (North) to Road 19 Wye Alternative






Source: 37°12'50.14" N 120°21'48.20" W **Google Earth**. March 18, 2015. February 23, 2016. **Google Streetview** @37.2133787,-120.3637331,3a,75y,174.36h,85.52t Simulation, Architecture 21, February 2016

Figure B-16 KVP#11 – SR 99 near Ranch Road, SR 152 (North) to Road 13, SR 152 (North) to Road 19, and Avenue 21 to Road 13 Wye Alternatives

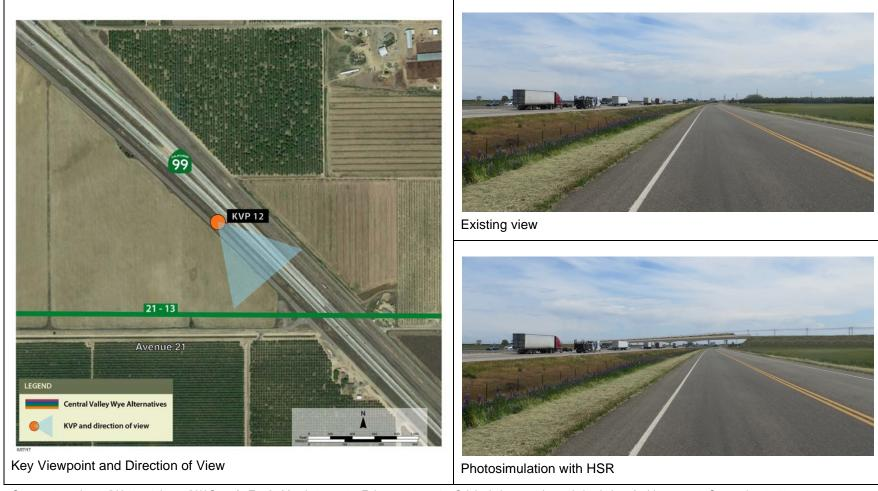




Source: 37°12'50.14" N 120°21'48.20" W Google Earth. March 18, 2015. February 23, 2016. Google Streetview @37.2133787,-120.3637331,3a,75y,174.36h,85.52t Simulation, Architecture 21, February 2016

Figure B-17 KVP#11 – SR 99 near Ranch Road, SR 152 (North) to Road 11 Wye Alternative





Source: 37°03'20.20" N 120°10'28.63" W Google Earth. March 18, 2015. February 23, 2016. Original photography and simulation, Architecture 21, September 2013

Figure B-18 KVP#12 – SR 99 near Avenue 21, Avenue 21 to Road 13 Wye Alternative







Existing view

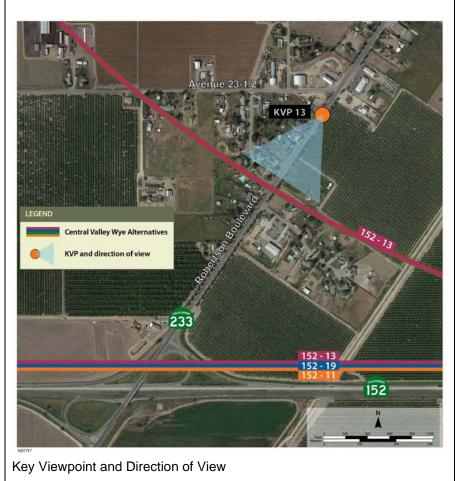


Photosimulation with HSR

Source: 37°05′15.93″ N 120°17′38.18″ W Google Earth. March 18, 2015. February 23, 2016. Original photography and simulation, Architecture 21, September 2013

Figure B-19 KVP#13 - Robertson Boulevard, SR 152 (North) to Road 13 Wye Alternative







Existing view

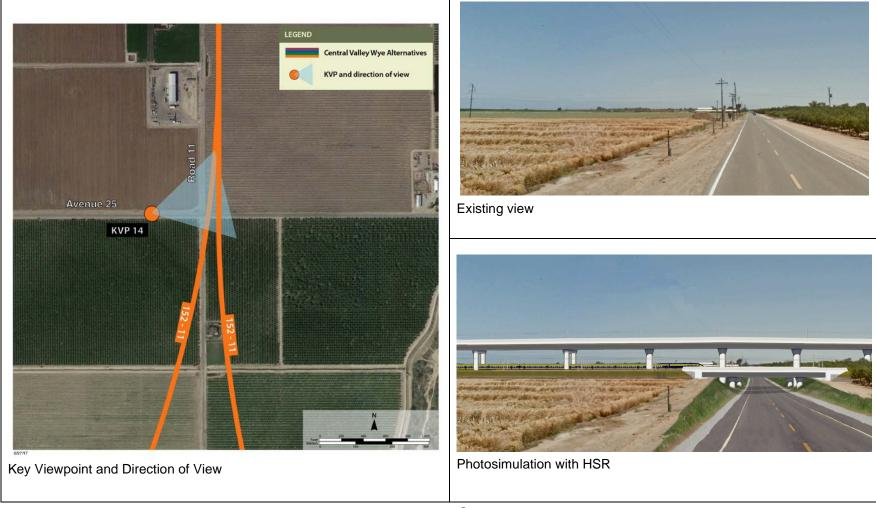


Photosimulation with HSR

Source: 37°05′15.93" N 120°17′38.18" W Google Earth. March 18, 2015. February 23, 2016. Original photography and simulation, Architecture 21, September 2013

Figure B-20 KVP#13 - Robertson Boulevard, SR 152 (North) to Road 19 and SR 152 (North) to Road 11 Wye Alternatives





Source: 37°06'39.02" N 120°21'00.80" W Google Earth. March 18, 2015. July 8, 2016. Source: @37.1126873,-120.3492013. Google Streetview, June 2013. July 7, 2016. Simulation, Architecture 21, July 2016

Figure B-21 KVP #14 - Avenue 25 near Road 11, SR 152 (North) to Road 11 Wye Alternative