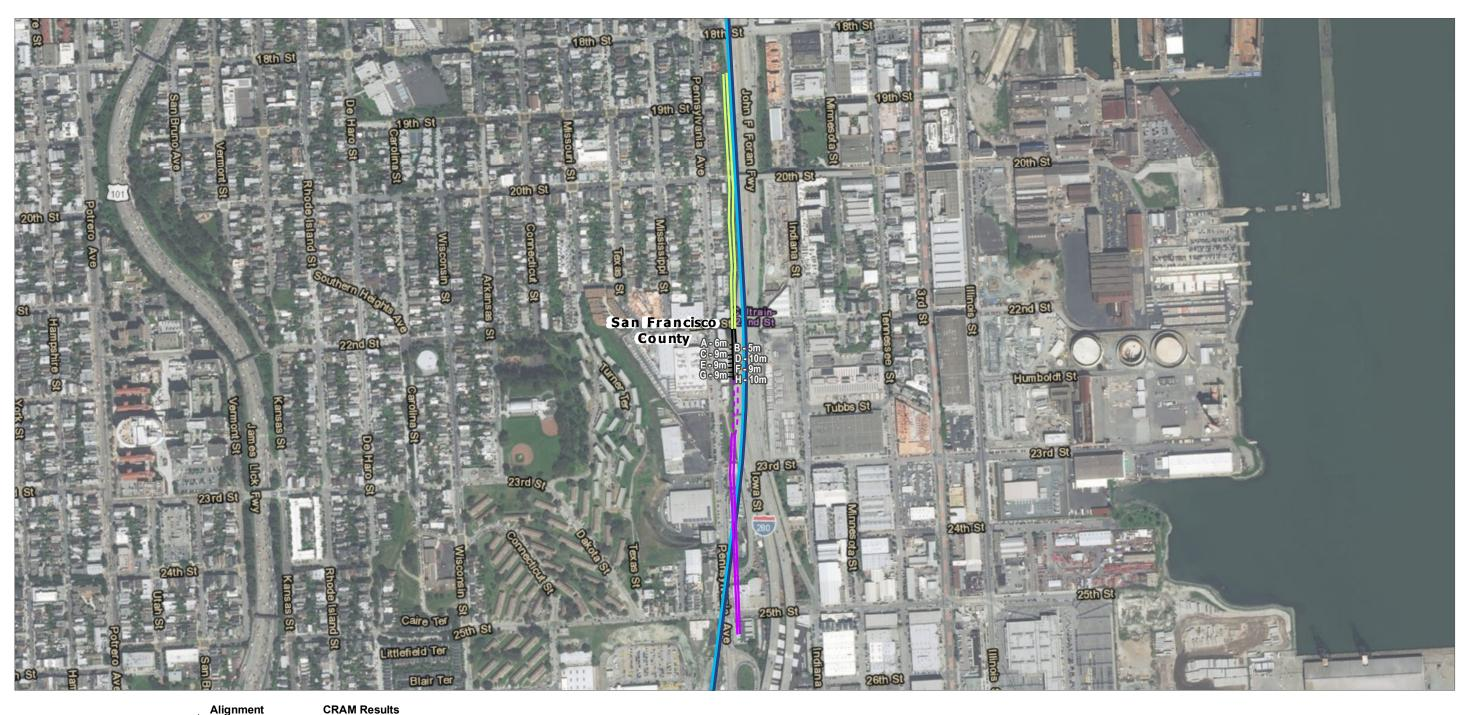


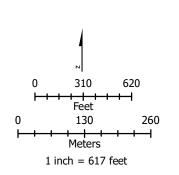
APPENDIX B: MAPS OF ASSESSMENT AREAS

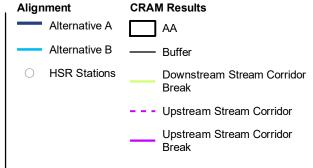














Appendix B CRAM Survey Results AA01_CW-02946

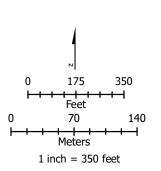
Notes:
1. Base Map Source: ICF; ESRI; 2019


Field Survey Dates: September 2019

California High-Speed Rail Authority Project Environmental Document











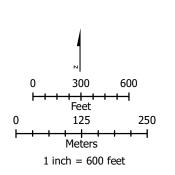
Appendix B CRAM Survey Results AA02_FEM-02962

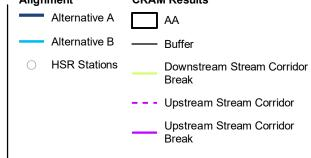
Notes:
1. Base Map Source: ICF; ESRI; 2019

Field Survey Dates: September 2019











Appendix B CRAM Survey Results AA03_CW-02862

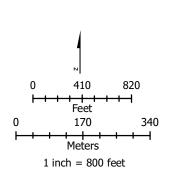
Notes:
1. Base Map Source: ICF; ESRI; 2019


Field Survey Dates: September 2019

California High-Speed Rail Authority Project Environmental Document











Appendix B CRAM Survey Results AA04_FEM-01594

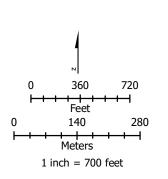
Notes:
1. Base Map Source: ICF; ESRI; 2019

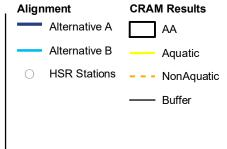
Field Survey Dates: September 2019

California High-Speed Rail Authority Project Environmental Document









an Francisco Hayward PLEASANTON Fremont


Appendix B CRAM Survey Results AA05_FEM-03037


Notes:
1. Base Map Source: ICF; ESRI; 2019 Field Survey Dates: September 2019

California High-Speed Rail Authority Project Environmental Document











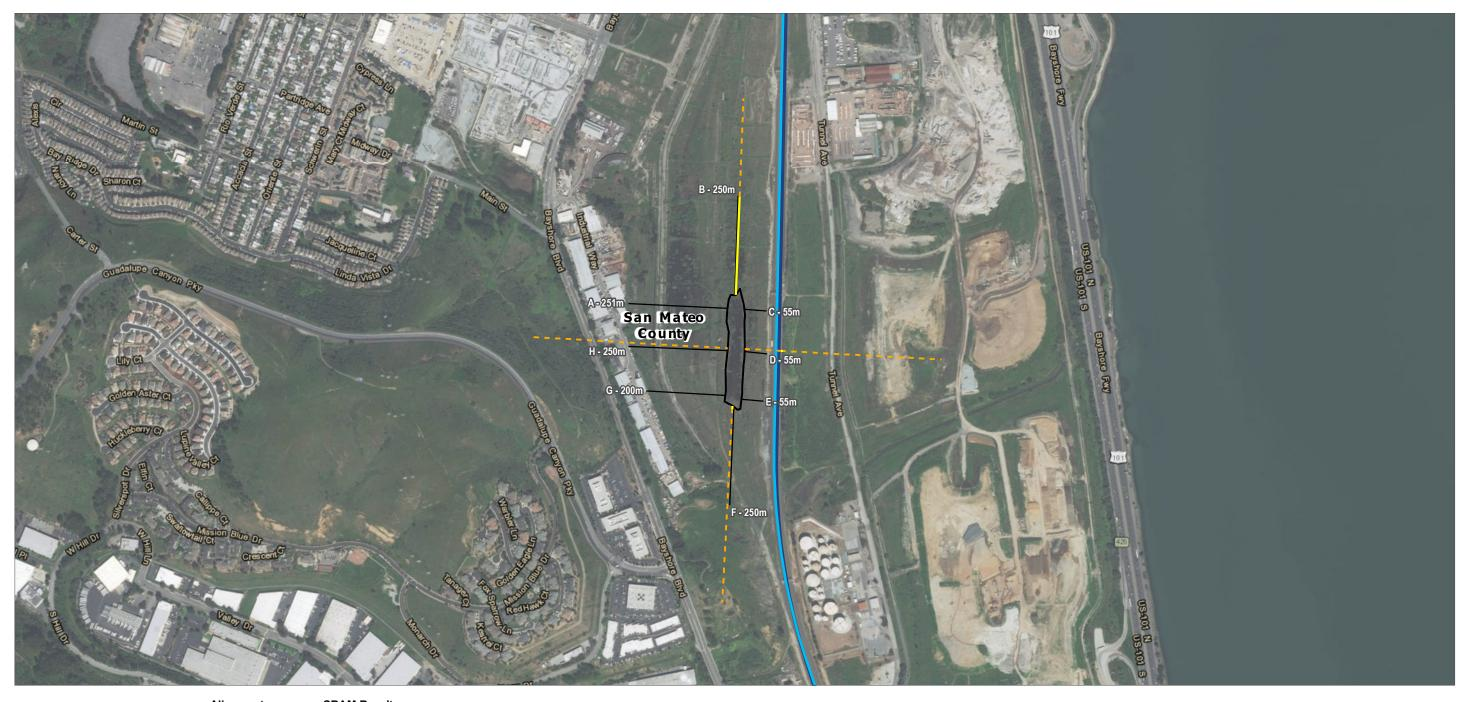
Appendix B CRAM Survey Results AA06_FEM-03043

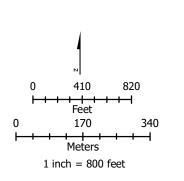
Notes:
1. Base Map Source: ICF; ESRI; 2019


Field Survey Dates: September 2019

California High-Speed Rail Authority Project Environmental Document









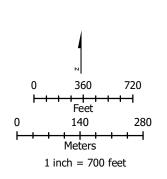



Appendix B CRAM Survey Results AA07_FEM-02975

Notes:
1. Base Map Source: ICF; ESRI; 2019 Field Survey Dates: September 2019











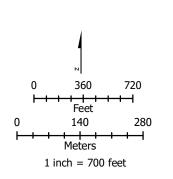
Appendix B CRAM Survey Results AA08_FEM-02978


Notes:
1. Base Map Source: ICF; ESRI; 2019

Field Survey Dates: September 2019











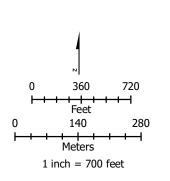
Appendix B CRAM Survey Results AA09_SSW-02983


Notes:
1. Base Map Source: ICF; ESRI; 2019

Field Survey Dates: September 2019











Appendix B CRAM Survey Results AA10_SSW-02955

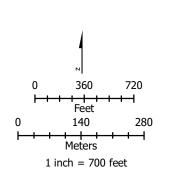
Notes:
1. Base Map Source: ICF; ESRI; 2019

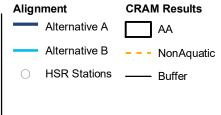
Field Survey Dates: September 2019

California High-Speed Rail Authority Project Environmental Document









DALY CITY UTH SAN FRANCISCO Pacifica DALY CITY UTH SAN FRANCISCO Pacifica UNION CITY Fremont SAN LEASTRO VALLE Half Moon Bay PALSO ALL SAN LEASTRO VALLE HALF MAN CASTRO VALLE LIVERIM LIVERIM LIVERIM LIVERIM LIVERIM LIVERIM SAN LEASTRO VALLE HALF MAN CASTRO VALLE SAN LEASTRO VALLE LIVERIM CONTROL SAN LEASTRO LIVERIM LIVERIM

Appendix B CRAM Survey Results AA11_FEM-03116

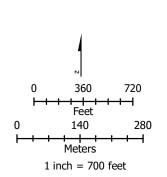
Notes:
1. Base Map Source: ICF; ESRI; 2019


Field Survey Dates: September 2019

California High-Speed Rail Authority Project Environmental Document











Appendix B CRAM Survey Results AA12_SSW-03960

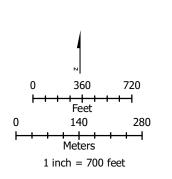
Notes:
1. Base Map Source: ICF; ESRI; 2019

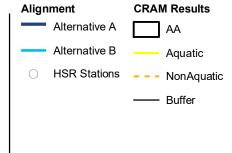
Field Survey Dates: September 2019

California High-Speed Rail Authority Project Environmental Document











Appendix B CRAM Survey Results AA13_CW-02846

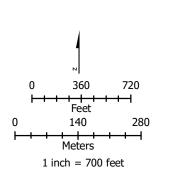
Notes:
1. Base Map Source: ICF; ESRI; 2019

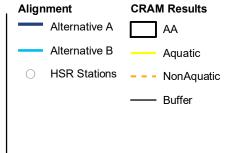
Field Survey Dates: September 2019

California High-Speed Rail Authority Project Environmental Document











Appendix B CRAM Survey Results AA14_CB-03129

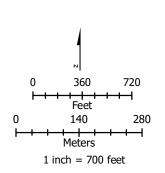
Notes:
1. Base Map Source: ICF; ESRI; 2019


Field Survey Dates: September 2019

California High-Speed Rail Authority Project Environmental Document









an Francisco Hayward PLEASANTON Fremont Field Survey Dates: September 2019

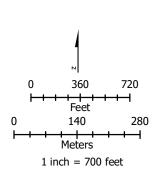
Appendix B CRAM Survey Results AA15_CB-03128


Notes:
1. Base Map Source: ICF; ESRI; 2019

California High-Speed Rail Authority Project Environmental Document











Appendix B CRAM Survey Results AA16_FEM-02972

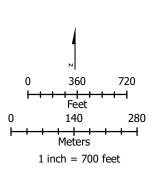
Notes:
1. Base Map Source: ICF; ESRI; 2019

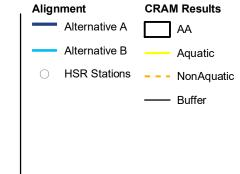
Field Survey Dates: September 2019

California High-Speed Rail Authority Project Environmental Document











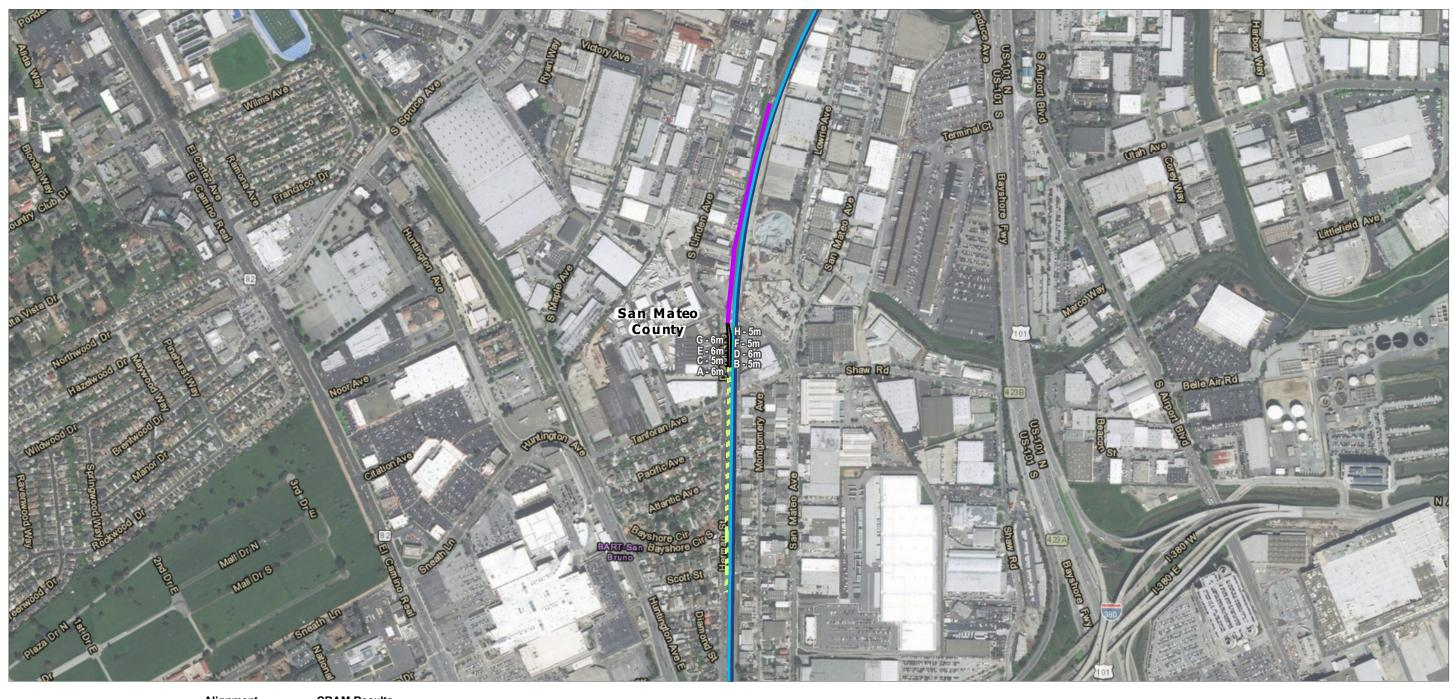
Appendix B CRAM Survey Results AA17_SEW-03891

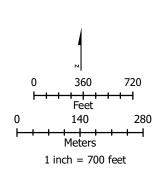
Notes:
1. Base Map Source: ICF; ESRI; 2019

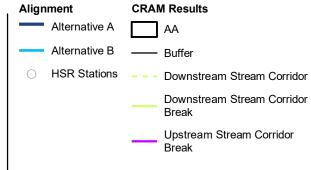
Field Survey Dates: September 2019

California High-Speed Rail Authority Project Environmental Document











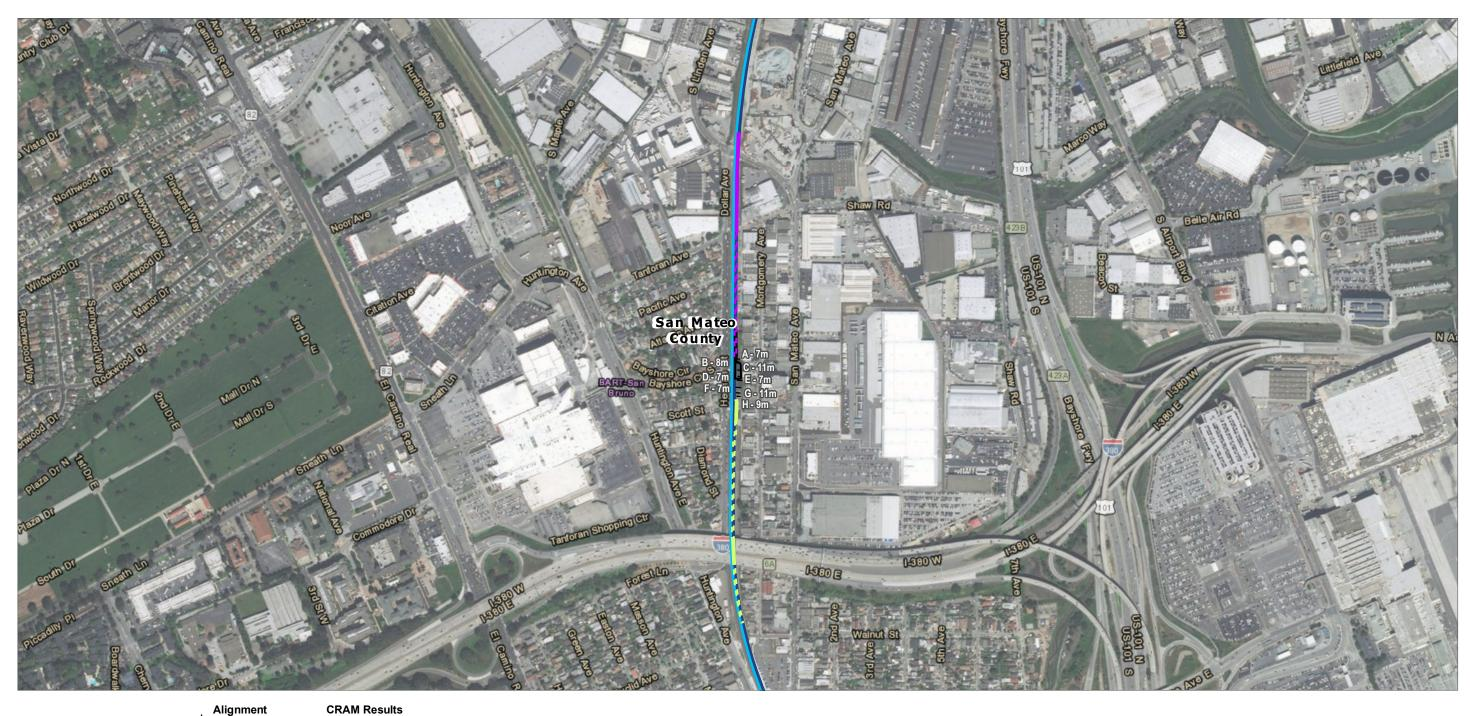
Appendix B CRAM Survey Results AA18_CW-02939

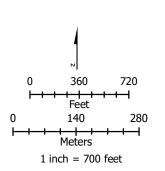
Notes:
1. Base Map Source: ICF; ESRI; 2019


Field Survey Dates: September 2019

California High-Speed Rail Authority Project Environmental Document











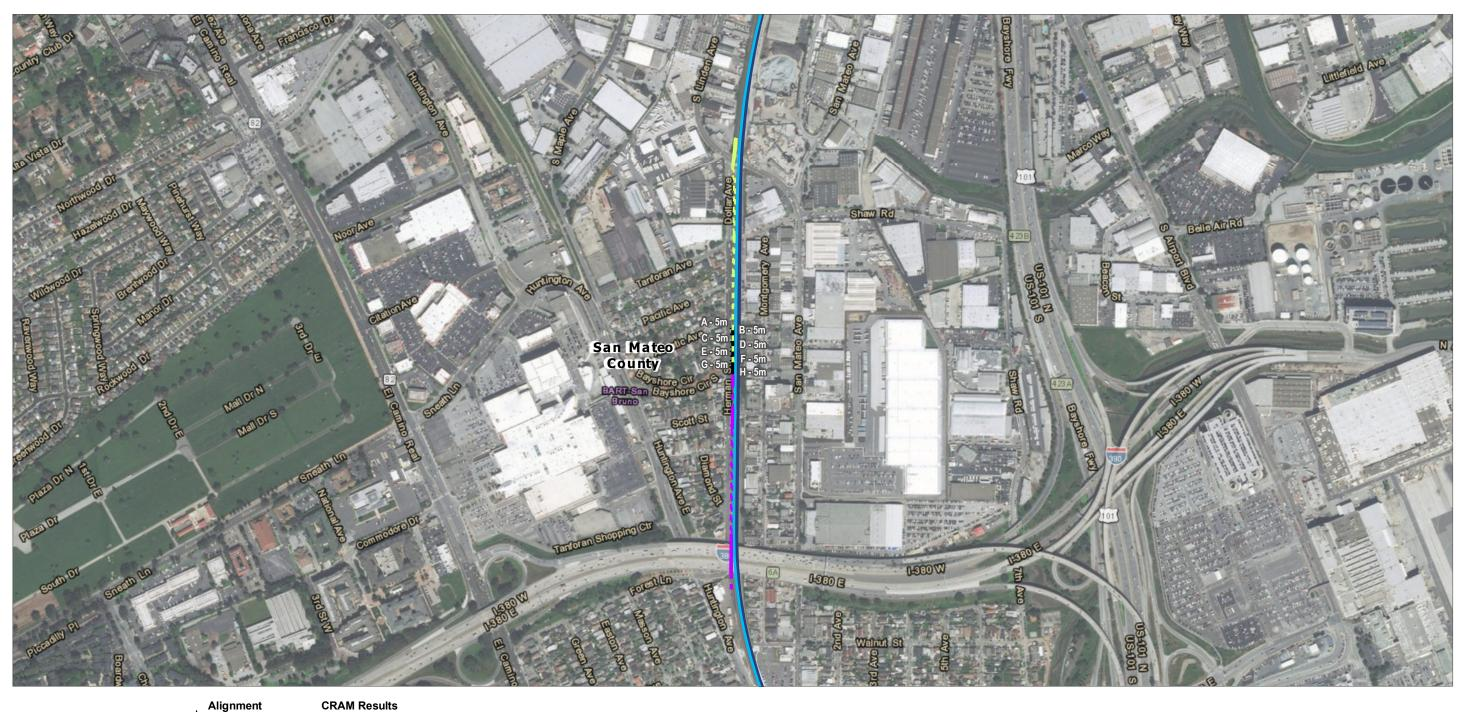
Appendix B CRAM Survey Results AA19_CW-02864

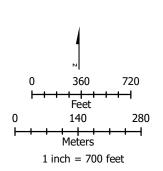
Notes:
1. Base Map Source: ICF; ESRI; 2019


Field Survey Dates: September 2019

California High-Speed Rail Authority Project Environmental Document











Appendix B CRAM Survey Results AA20_CW-02863

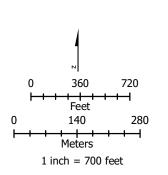
Notes:
1. Base Map Source: ICF; ESRI; 2019


Field Survey Dates: September 2019

California High-Speed Rail Authority Project Environmental Document











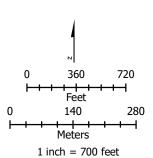
Appendix B CRAM Survey Results AA21_CW-02944


Notes:
1. Base Map Source: ICF; ESRI; 2019
Field Survey Dates: September 2019

California High-Speed Rail Authority Project Environmental Document











Appendix B CRAM Survey Results AA22_CW-02848

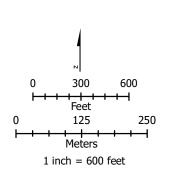
Notes:
1. Base Map Source: ICF; ESRI; 2019


Field Survey Dates: September 2019

California High-Speed Rail Authority Project Environmental Document











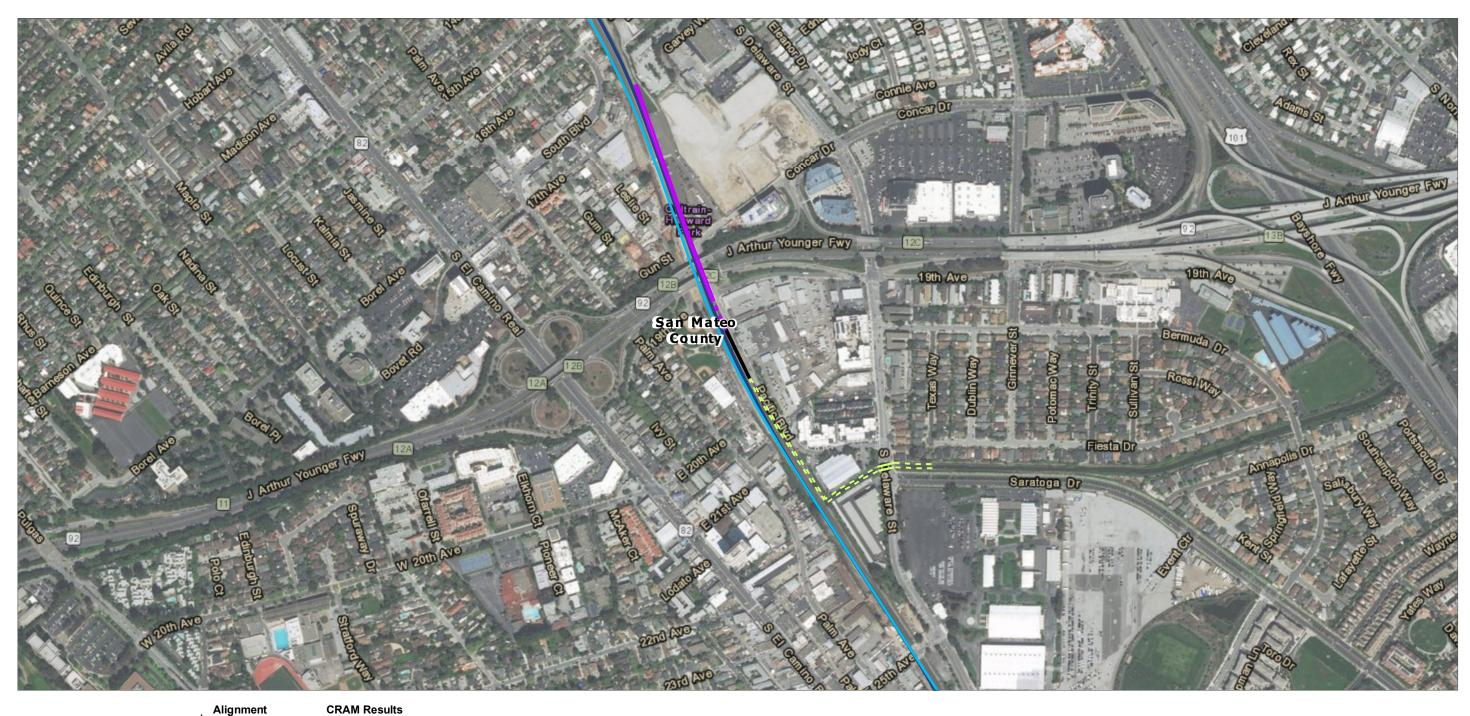
Appendix B CRAM Survey Results AA23_CW-02869

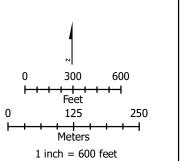
Notes:
1. Base Map Source: ICF; ESRI; 2019


Field Survey Dates: September 2019

California High-Speed Rail Authority Project Environmental Document











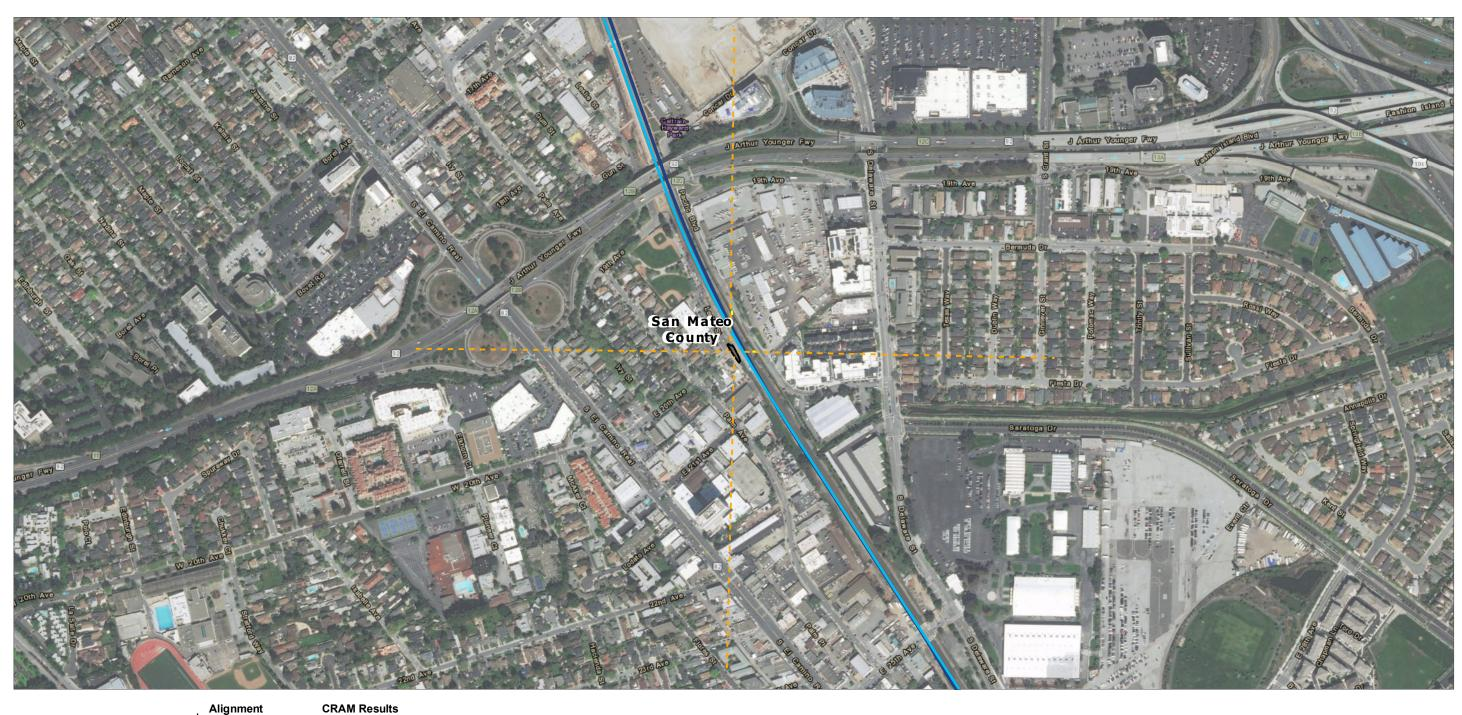
Appendix B CRAM Survey Results AA24_CW-02906

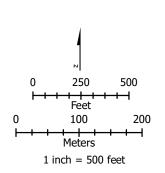
Notes:
1. Base Map Source: ICF; ESRI; 2019


Field Survey Dates: September 2019

California High-Speed Rail Authority Project Environmental Document









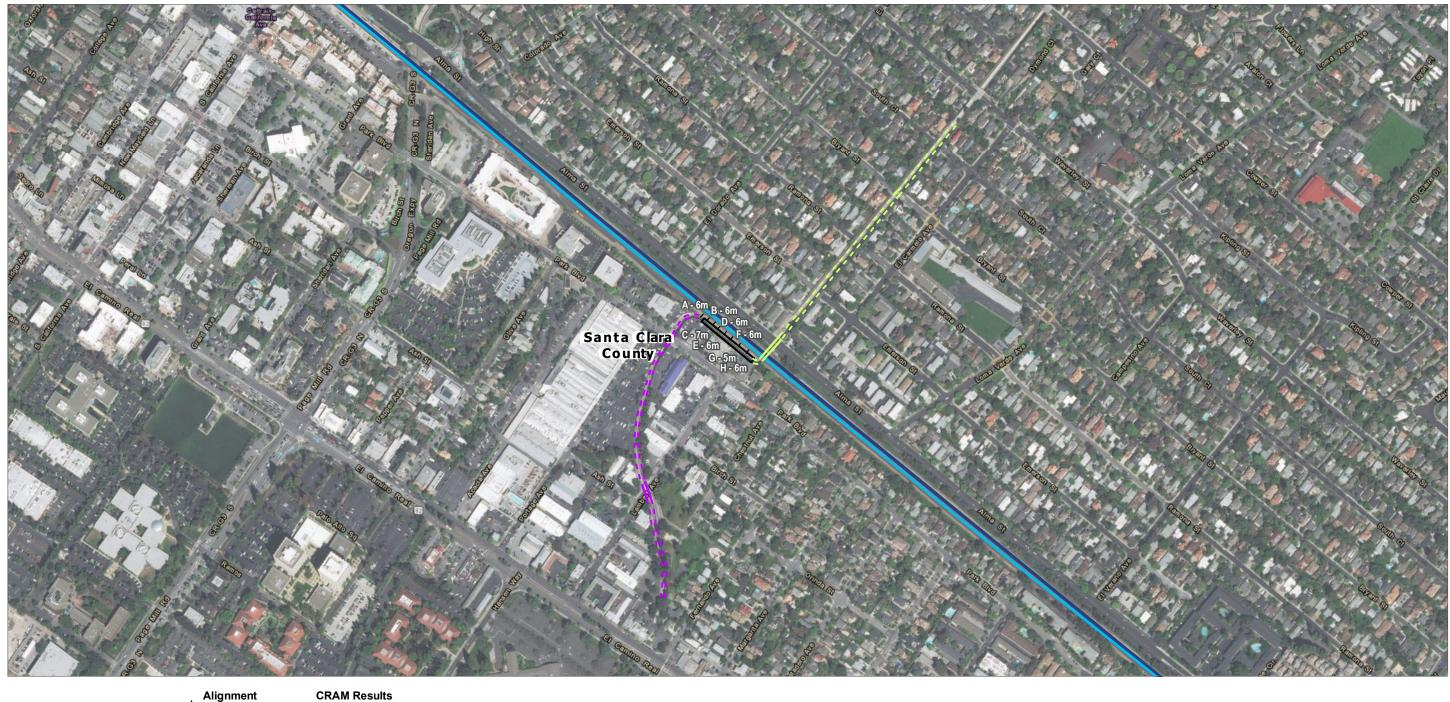


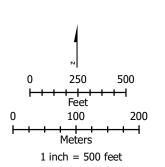
Appendix B CRAM Survey Results AA25_FEM-02969


Notes:
1. Base Map Source: ICF; ESRI; 2019 Field Survey Dates: September 2019

California High-Speed Rail Authority Project Environmental Document











Appendix B CRAM Survey Results AA26_CW-02912

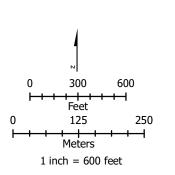
Notes:
1. Base Map Source: ICF; ESRI; 2019


Field Survey Dates: September 2019

California High-Speed Rail Authority Project Environmental Document











Appendix B CRAM Survey Results AA27_FEM-02966

Notes:
1. Base Map Source: ICF; ESRI; 2019 Field Survey Dates: September 2019